

PROVINCE OF THE NORTHERN CAPE

PROFENSI YA KAPA-BOKONE



DIE PROVINSIE NOORD-KAAP

IPHONDO LOMNTLA-KAPA

EXTRAORDINARY • BUITENGEWONE

**Provincial Gazette
Kasete ya Profensi**

**iGazethi YePhondo
Provinsiale Koerant**

Selling Price • Verkoopprys: **R1,50**
Other countries • Buitelands: **R1,95**


Vol. 7

KIMBERLEY, 11 MAY 2000
MEI

No. 482

Johannesburg Bar Library

We all have the power to prevent AIDS



Prevention is the cure

**AIDS
HELPUNE**

0800 012 322

DEPARTMENT OF HEALTH

CONTENTS • INHOUD*No.**Page
No. Gazette
No.***GENERAL NOTICE • ALGEMENE KENNISGEWING**

51	Local Government: Municipal Structures Act (117/1998): Municipal Demarcation Board: Delimitation of municipal wards: Municipality: NC062	3	482
51	Wet op Plaaslike Regering: Munisipale Strukture (117/1998): Munisipale Afbakeningsraad: Afbakening van munisipale wyke: Munisipaliteit: NC062	5	482

GENERAL NOTICE ALGEMENE KENNISGEWING

NOTICE 51 OF 2000

**MUNICIPAL DEMARCATION BOARD
DELIMITATION OF MUNICIPAL WARDS IN TERMS OF THE LOCAL GOVERNMENT:
MUNICIPAL STRUCTURES ACT, 1998
MUNICIPALITY : NC062**

In terms of item 5 of Schedule 1 of the Local Government: Municipal Structures Act, 1998 (Act No.117 of 1998) the Municipal Demarcation Board hereby publishes its delimitation of wards for the above-mentioned municipality. Particulars of the delimitation are listed in the Schedule.

Any person aggrieved by a delimitation may within 14 days of publication of this notice submit objections in writing to:

The Municipal Demarcation Board

Private Bag X28

Hatfield

0028

Fax: 012-3422480

E-mail: msmdb@mweb.co.za or rwmdb@mweb.co.za or hnmdb@mweb.co.za

SCHEDULE

In terms of section 18(3) of the Local Government: Municipal Structures Act, 1998 (Act 117 of 1998) the MEC for local government has determined that the municipal council consists of 17 councillors. After having consulted the Independent Electoral Commission, The Municipal Demarcation Board has delimited the municipality into 9 wards in terms of Schedule 1 of the Act.

The number of registered voters in each ward does not vary by more than fifteen percent from the norm. The norm was determined by dividing the total number of voters on the municipal segment of the national common voters roll, namely 22197 voters on 31 March 2000, by the number of wards in the municipality.

Map No. 1 indicating the outer boundary of Ward 1, consists of 2264 voters and comprises the following :

- Voting District 65820023 consisting of 2021 registered voters
- Voting District 65820045 consisting of 243 registered voters

Map No. 2 indicating the outer boundary of Ward 2, consists of 2163 voters and comprises the following :

- Voting District 65820012 consisting of 2163 registered voters

Map No. 3 indicating the outer boundary of Ward 3, consists of 2687 voters and comprises the following :

- Voting District 65850037 consisting of 194 registered voters
- Voting District 65720011 consisting of 2131 registered voters
- Voting District 65820034 consisting of 174 registered voters
- Voting District 65850059 consisting of 164 registered voters
- Portion of Voting District 65870051 consisting of 1 registered voters
- Voting District 65860038 consisting of 23 registered voters

Map No. 4 indicating the outer boundary of Ward 4, consists of 2760 voters and comprises the following :

- Voting District 65870017 consisting of 1266 registered voters
- Voting District 65870028 consisting of 773 registered voters
- Voting District 65870040 consisting of 316 registered voters
- Voting District 65870039 consisting of 210 registered voters
- Portion of Voting District 65870062 consisting of 195 registered voters

Map No. 5 indicating the outer boundary of Ward 5, consists of 2507 voters and comprises the following :

- Voting District 65840025 consisting of 1095 registered voters
- Voting District 65860049 consisting of 18 registered voters
- Voting District 65810033 consisting of 783 registered voters
- Portion of Voting District 65810011 consisting of 611 registered voters

Map No. 6 indicating the outer boundary of Ward 6, consists of 2384 voters and comprises the following :

- Voting District 65750014 consisting of 1741 registered voters
- Voting District 65750025 consisting of 543 registered voters
- Portion of Voting District 65870062 consisting of 100 registered voters

Map No. 7 indicating the outer boundary of Ward 7, consists of 2781 voters and comprises the following :

- Voting District 65720022 consisting of 161 registered voters
- Voting District 65770016 consisting of 2620 registered voters

Map No. 8 indicating the outer boundary of Ward 8, consists of 2160 voters and comprises the following :

- Voting District 65810022 consisting of 1629 registered voters
- Portion of Voting District 65870051 consisting of 531 registered voters

Map No. 9 indicating the outer boundary of Ward 9, consists of 2491 voters and comprises the following :

- Portion of Voting District 65810011 consisting of 2491 registered voters

KENNISGEWING 51 VAN 2000

**MUNISIPALE AFBAKENINGSRAAD
AFBAKENING VAN MUNISIPALE WYKE INGEVOLGE DIE WET OP PLAASLIKE
REGERING: MUNISIPALE STRUKTURE, 1998**

MUNISIPALITEIT : NC062

Ingevolge Item 5 van Bylae 1 van die Wet op Plaaslike Regering: Munisipale Strukture, 1998 (Wet No. 117 van 1998) publiseer die Munisipale Afbakeningsraad hiermee sy afbakening van wyke vir die bogenaaemde munisipaliteit. Besonderhede van die wyke is gelys in die Skedule.

Enige persoon wat gegrief is deur 'n afbakening kan binne 14 dae na publikasie van hierdie kennisgewing skriftelike besware voorlê aan:

Die Munisipale Afbakeningsraad

Privaatsak X28

HATFIELD

0028

Faks: 012-3422480

E-pos: msmdb@mweb.co.za of rwmdb@mweb.co.za of hmdmb@mweb.co.za

SKEDULE

Ingevolge artikel 18(3) van die Wet op Plaaslike Regering: Munisipale Strukture, 1998 (Wet 117 van 1998) het die LUR vir plaaslike regering bepaal dat die munisipale raad bestaan uit 17 raadslede. Na oorlegpleging met die Onafhanklike Verkiesingskommissie het die Munisipale Afbakeningsraad die munisipaliteit in 9 wyke afgebaken ingevolge Bylae 1 van die Wet.

Die getal geregistreerde kiesers in elke wyk, wyk nie meer as vyftien persent van die norm af nie. Die norm is bepaal deur die getal geregistreerde kiesers op die munisipale segment van die nasionale gemeenskaplike kieserslys, naamlik 22197 kiesers op 31 Maart 2000, deur die getal wyke in die munisipaliteit te deel.

Kaart No. 1 dui die buitengrense van Wyk 1, aan waarin 2264 kiesers is en wat bestaan uit:

- Stemdistrib 65820023 met 2021 geregistreerde kiesers
- Stemdistrib 65820045 met 243 geregistreerde kiesers

Kaart No. 2 dui die buitengrense van Wyk 2, aan waarin 2163 kiesers is en wat bestaan uit:

- Stemdistrib 65820012 met 2163 geregistreerde kiesers

Kaart No. 3 dui die buitengrense van Wyk 3, aan waarin 2687 kiesers is en wat bestaan uit:

- Stemdistrib 65850037 met 194 geregistreerde kiesers
- Stemdistrib 65720011 met 2131 geregistreerde kiesers
- Stemdistrib 65820034 met 174 geregistreerde kiesers
- Stemdistrib 65850059 met 164 geregistreerde kiesers
- 'n Gedeelte van Stemdistrib 65870051 met 1 geregistreerde kiesers
- Stemdistrib 65860038 met 23 geregistreerde kiesers

Kaart No. 4 dui die buitengrense van Wyk 4, aan waarin 2760 kiesers is en wat bestaan uit:

- Stemdistrib 65870017 met 1266 geregistreerde kiesers
- Stemdistrib 65870028 met 773 geregistreerde kiesers
- Stemdistrib 65870040 met 316 geregistreerde kiesers
- Stemdistrib 65870039 met 210 geregistreerde kiesers
- 'n Gedeelte van Stemdistrib 65870062 met 195 geregistreerde kiesers

Kaart No. 5 dui die buitengrense van Wyk 5, aan waarin 2507 kiesers is en wat bestaan uit:

- Stemdistrib 65840025 met 1095 geregistreerde kiesers
- Stemdistrib 65860049 met 18 geregistreerde kiesers
- Stemdistrib 65810033 met 783 geregistreerde kiesers
- 'n Gedeelte van Stemdistrib 65810011 met 611 geregistreerde kiesers

Kaart No. 6 dui die buitengrense van Wyk 6, aan waarin 2384 kiesers is en wat bestaan uit:

- Stemdistrik 65750014 met 1741 geregistreerde kiesers
- Stemdistrik 65750025 met 543 geregistreerde kiesers
- 'n Gedeelte van Stemdistrik 65870062 met 100 geregistreerde kiesers

Kaart No. 7 dui die buitengrense van Wyk 7, aan waarin 2781 kiesers is en wat bestaan uit:

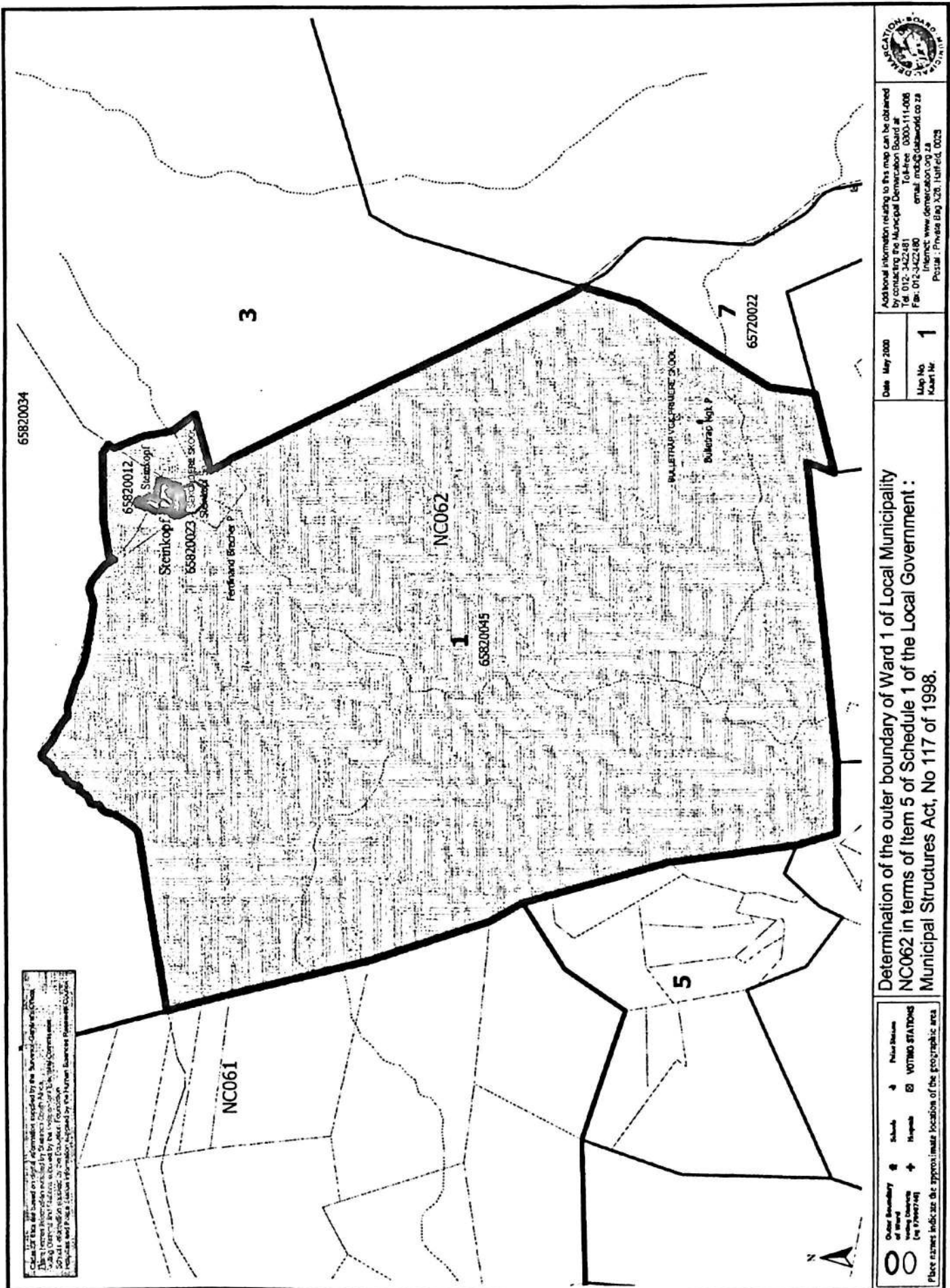
- Stemdistrik 65720022 met 161 geregistreerde kiesers
- Stemdistrik 65770016 met 2620 geregistreerde kiesers

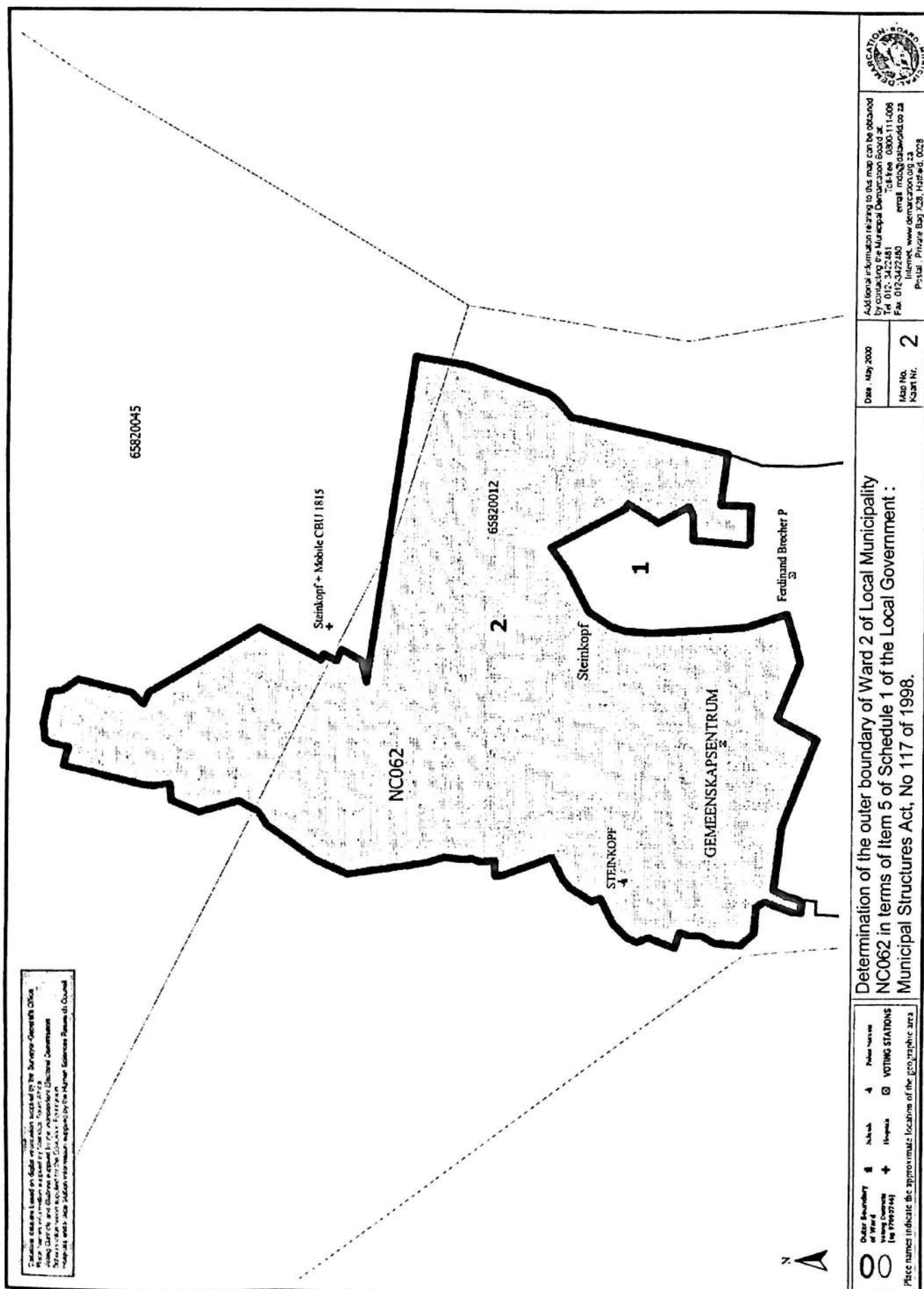
Kaart No. 8 dui die buitengrense van Wyk 8, aan waarin 2160 kiesers is en wat bestaan uit:

- Stemdistrik 65810022 met 1629 geregistreerde kiesers
- 'n Gedeelte van Stemdistrik 65870051 met 531 geregistreerde kiesers

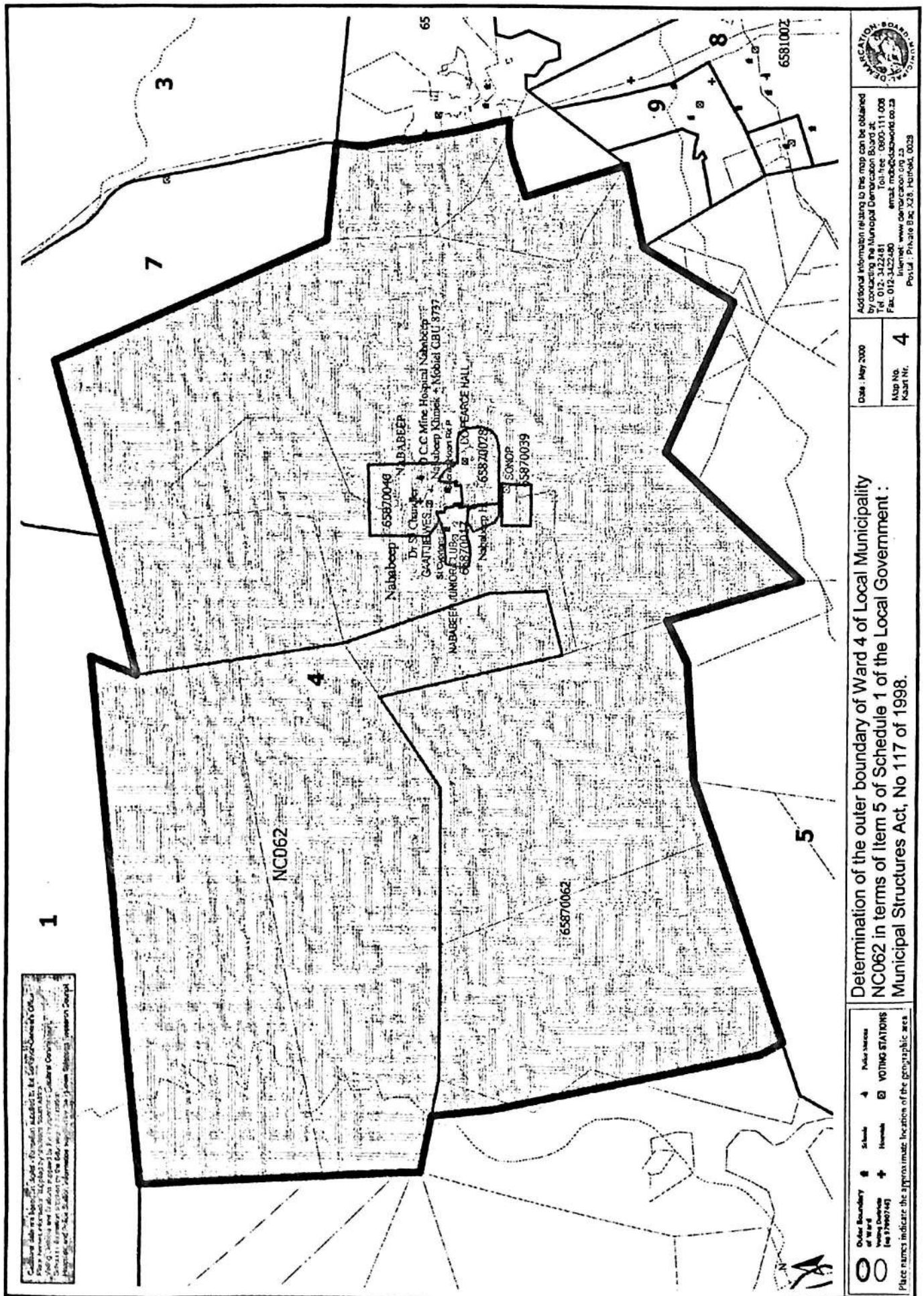
Kaart No. 9 dui die buitengrense van Wyk 9, aan waarin 2491 kiesers is en wat bestaan uit:

- 'n Gedeelte van Stemdistrik 65810011 met 2491 geregistreerde kiesers









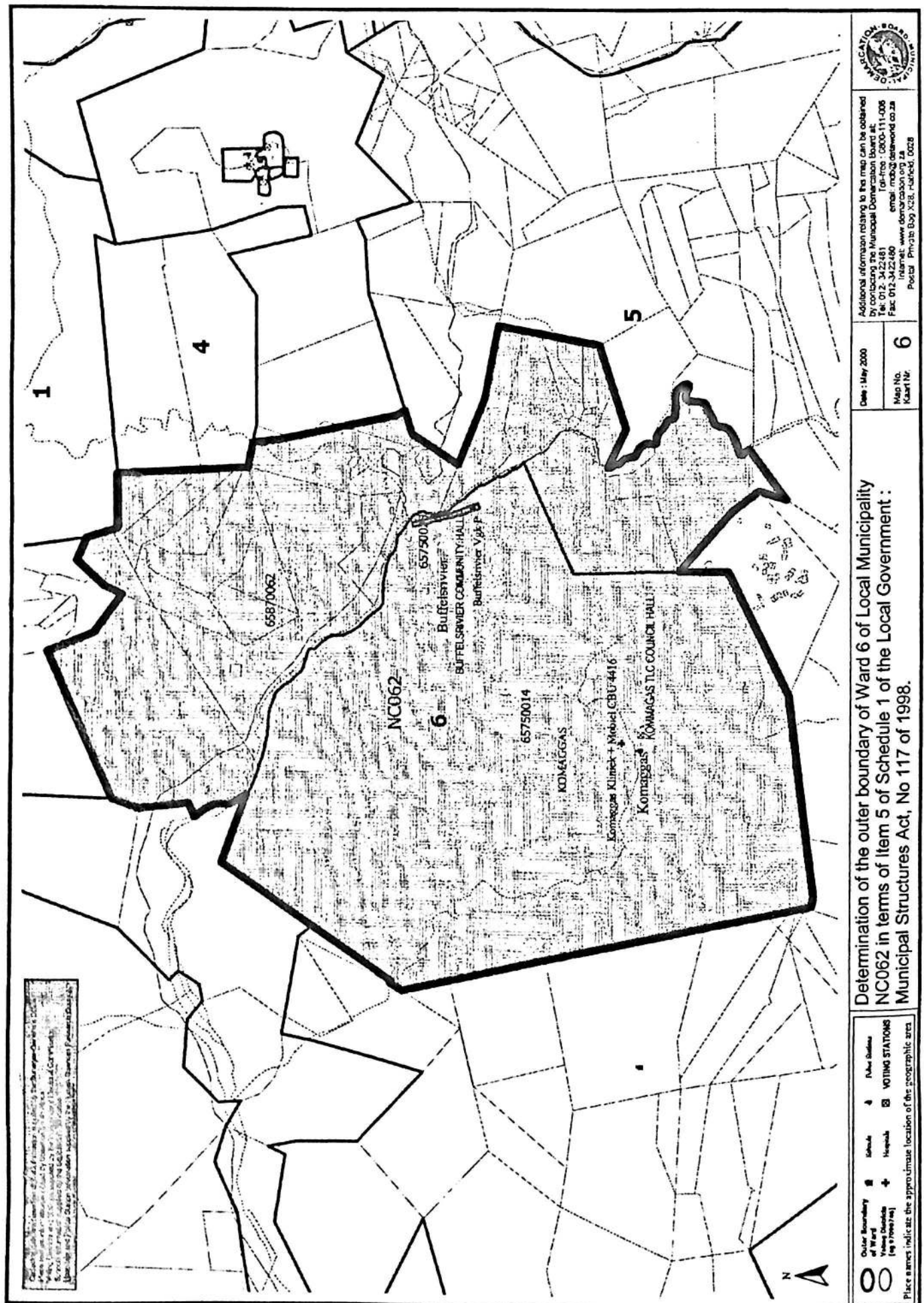


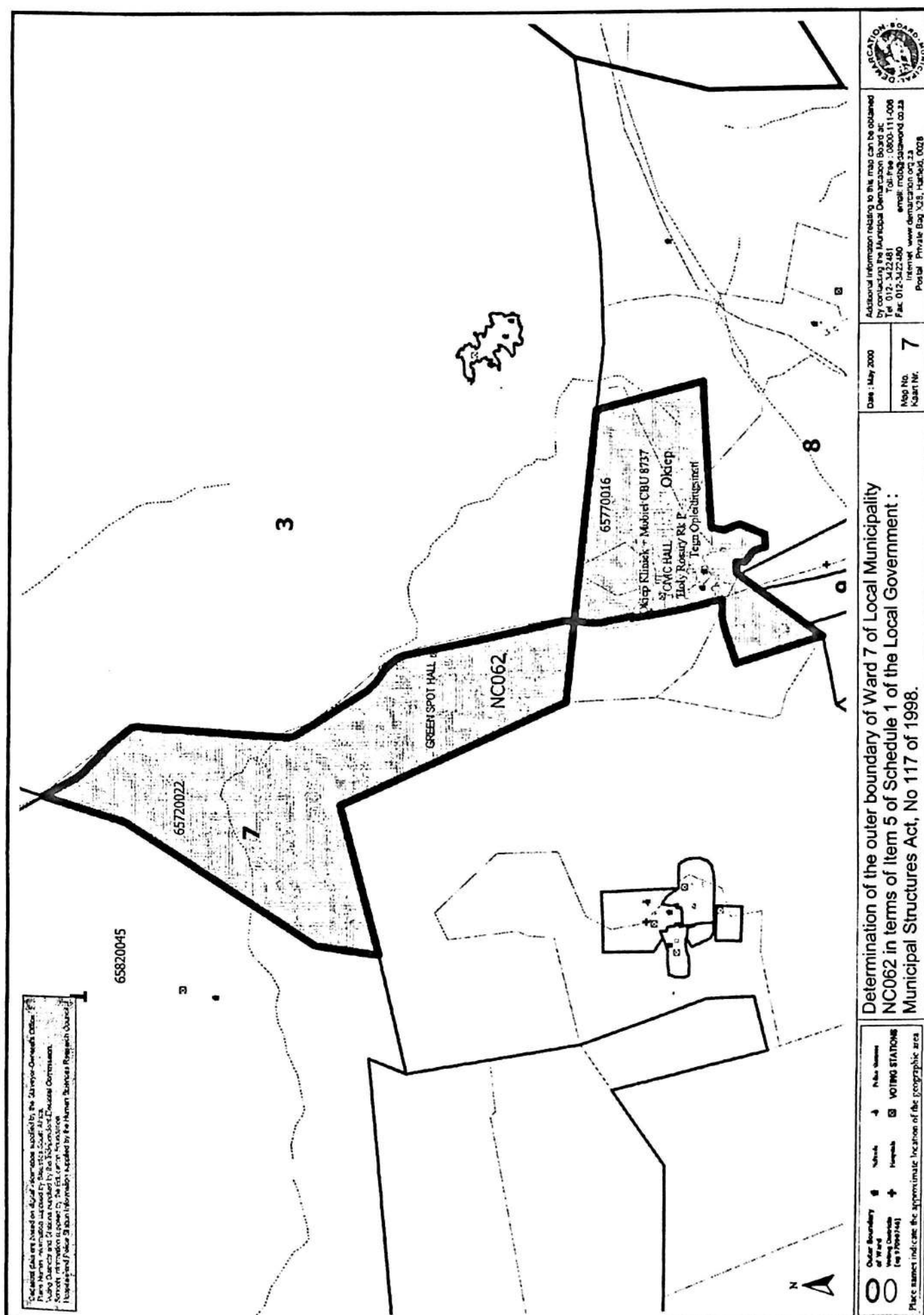
Date : May 2000
Map No.
Kant Nr

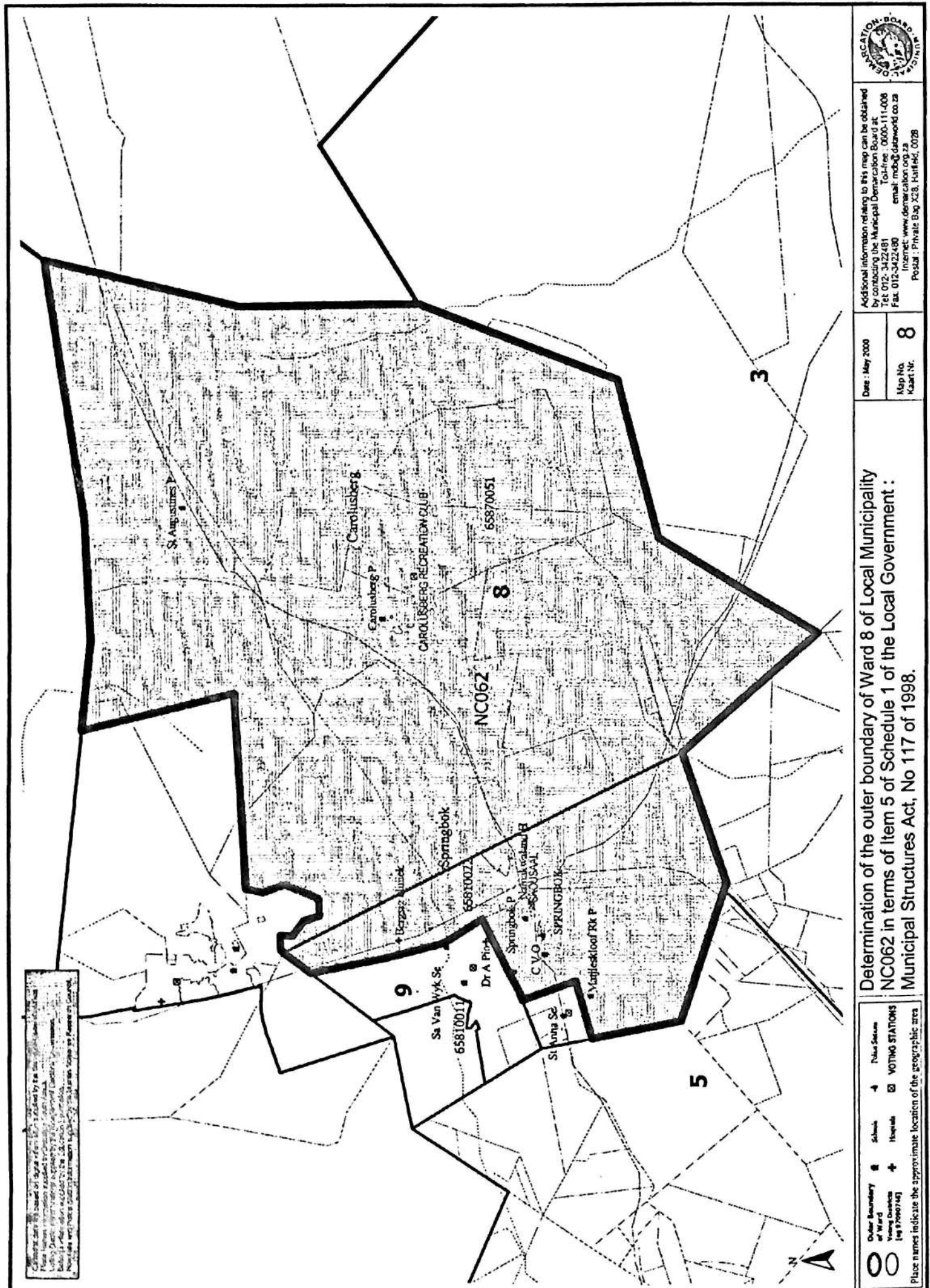
Determination of the outer boundary of Ward 5 of Local Municipality NC062 in terms of Item 5 of Schedule 1 of the Local Government : Municipal Structures Act, No 117 of 1998.

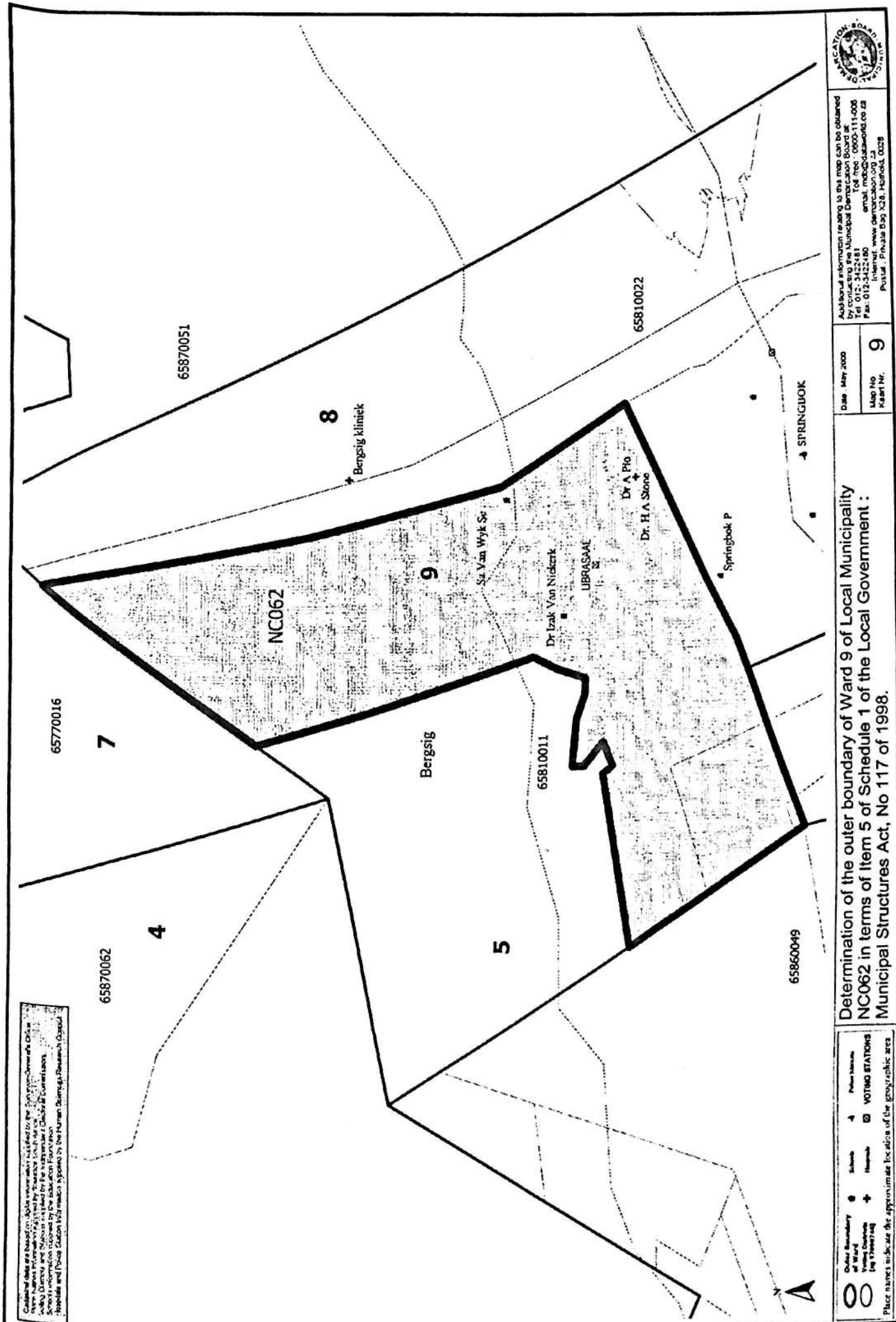
	Outer Boundary of Ward		Schools	-	Pollin Stations
	Voting District (see Table 7)		Hospitals		VOTING STATIONS

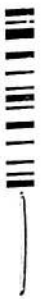
Place marker indicate the approximate location of the geographic area











Printed by and obtainable from the Government Printer, Bosman Street, Private Bag X85, Pretoria, 0001. Tel: (012) 334-4507, 334-4511, 334-4509, 334-4515
Also available at the **Provincial Legislature: Northern Cape**, Private Bag X5066, Provincial Building, Chapel Street, Kimberley, 8300.

Tel. (direct line): (053) 830-9041 or (053) 830-9222. Fax: (053) 833-1605

Gedruk deur en verkrygbaar by die Staatsdrukker, Bosmanstraat, Privaat Sak X85, Pretoria, 0001. Tel: (012) 334-4507, 334-4511, 334-4509, 334-4515

Ook verkrygbaar by die **Provinsiale Wetgewer: Noord-Kaap**, Privaat Sak X5066, Provinsiale Gebou, Chapelstraat, Kimberley, 8300.

Tel. (direkte lyn): (053) 830-9041 or (053) 830-9222. Faks: (053) 833-1605