

PROVINCE OF THE NORTHERN CAPE

PROFENSI YA KAPA-BOKONE



DIE PROVINSIE NOORD-KAAP

IPHONDO LOMNTLA-KAPA

EXTRAORDINARY • BUITENGEWONE

**Provincial Gazette
Kasete ya Profensi**

**iGazethi YePhondo
Provinsiale Koerant**

Selling Price • Verkoopprijs: R1,50
Other countries • Buitelands: R1,95

Vol. 7


**KIMBERLEY, 11 MAY 2000
MEI**

No. 481

Johannesburg Public Library

We all have the power to prevent AIDS

AIDS
affects
us all



A
new
struggle

Prevention is the cure

**AIDS
HELPLINE**

0800 012 322

DEPARTMENT OF HEALTH

CONTENTS • INHOUD*No.**Page
No. Gazette
No.***GENERAL NOTICE • ALGEMENE KENNISGEWING**

50	Local Government: Municipal Structures Act (117/1998): Municipal Demarcation Board: Delimitation of municipal wards: Municipality: NC064	3	481
50	Wet op Plaaslike Regering: Munisipale Strukture (117/1998): Munisipale Afbakeningsraad: Afbakening van munisipale wyke: Munisipaliteit: NC064	5	481

GENERAL NOTICE ALGEMENE KENNISGEWING

NOTICE 50 OF 2000

MUNICIPAL DEMARCATION BOARD DELIMITATION OF MUNICIPAL WARDS IN TERMS OF THE LOCAL GOVERNMENT: MUNICIPAL STRUCTURES ACT, 1998 MUNICIPALITY : NC064

In terms of item 5 of Schedule 1 of the Local Government: Municipal Structures Act, 1998 (Act No.117 of 1998) the Municipal Demarcation Board hereby publishes its delimitation of wards for the above-mentioned municipality. Particulars of the delimitation are listed in the Schedule.

Any person aggrieved by a delimitation may within 14 days of publication of this notice submit objections in writing to:

The Municipal Demarcation Board
Private Bag X28
Hatfield
0028

Fax: 012-3422480

E-mail: msmdb@mweb.co.za or rwmdb@mweb.co.za or hmdmb@mweb.co.za

SCHEDULE

In terms of section 18(3) of the Local Government: Municipal Structures Act, 1998 (Act 117 of 1998) the MEC for local government has determined that the municipal council consists of 7 councillors. After having consulted the Independent Electoral Commission, The Municipal Demarcation Board has delimited the municipality into 4 wards in terms of Schedule 1 of the Act.

The number of registered voters in each ward does not vary by more than fifteen percent from the norm. The norm was determined by dividing the total number of voters on the municipal segment of the national common voters roll, namely 5146 voters on 31 March 2000, by the number of wards in the municipality.

Map No. 1 indicating the outer boundary of Ward 1, consists of 1219 voters and comprises the following :

- Voting District 65860049 consisting of 70 registered voters
- Voting District 65740013 consisting of 437 registered voters
- Voting District 65840036 consisting of 86 registered voters
- Voting District 65850026 consisting of 185 registered voters
- Voting District 65850048 consisting of 441 registered voters

Map No. 2 indicating the outer boundary of Ward 2, consists of 1260 voters and comprises the following :

- Voting District 65730012 consisting of 801 registered voters
- Voting District 65860027 consisting of 305 registered voters
- Voting District 65860050 consisting of 154 registered voters

Map No. 3 indicating the outer boundary of Ward 3, consists of 1453 voters and comprises the following :

- Voting District 65760015 consisting of 995 registered voters
- Voting District 65760048 consisting of 233 registered voters
- Voting District 65760059 consisting of 0 registered voters
- Voting District 65760060 consisting of 0 registered voters
- Voting District 65760105 consisting of 225 registered voters

Map No. 4 indicating the outer boundary of Ward 4, consists of 1214 voters and comprises the following :

- Voting District 65860016 consisting of 42 registered voters
- Voting District 65860038 consisting of 0 registered voters
- Voting District 65760026 consisting of 589 registered voters
- Voting District 65760037 consisting of 583 registered voters
- Voting District 65760071 consisting of 0 registered voters
- Voting District 65760082 consisting of 0 registered voters
- Voting District 65760093 consisting of 0 registered voters

KENNISGEWING 50 VAN 2000

**MUNISIPALE AFBAKENINGSRAAD
AFBAKENING VAN MUNISIPALE WYKE INGEVOLGE DIE WET OP PLAASLIKE
REGERING: MUNISIPALE STRUTURE, 1998**

MUNISIPALITEIT : NC064

Ingevolge Item 5 van Bylae 1 van die Wet op Plaaslike Regering: Munisipale Strukture, 1998 (Wet No. 117 van 1998) publiseer die Munisipale Afbakeningsraad hiermee sy afbakening van wyke vir die bogenaaamde munisipaliteit. Besonderhede van die wyke is gelys in die Skedule.

Enige persoon wat gegrief is deur 'n afbakening kan binne 14 dae na publikasie van hierdie kennisgewing skriftelike besware voorlê aan:

Die Munisipale Afbakeningsraad

Privaatsak X28

HATFIELD

0028

Faks: 012-3422480

E-pos: msmbd@mweb.co.za of rwmdb@mweb.co.za of hmbd@mweb.co.za

SKEDULE

Ingevolge artikel 18(3) van die Wet op Plaaslike Regering: Munisipale Strukture, 1998 (Wet 117 van 1998) het die LUR vir plaaslike regering bepaal dat die munisipale raad bestaan uit 7 raadslede. Na oorlegpleging met die Onafhanklike Verkiesingskommissie het die Munisipale Afbakeningsraad die munisipaliteit in 4 wyke afgebaken ingevolge Bylae 1 van die Wet.

Die getal geregistreerde kiesers in elke wyk, wyk nie meer as vyftien persent van die norm af nie. Die norm is bepaal deur die getal geregistreerde kiesers op die munisipale segment van die nasionale gemeenskaplike kieserslys, naamlik 5146 kiesers op 31 Maart 2000, deur die getal wyke in die munisipaliteit te deel.

Kaart No. 1 dui die buitengrense van Wyk 1, aan waarin 1219 kiesers is en wat bestaan uit:

- Stemdistrik 65860049 met 70 geregistreerde kiesers
- Stemdistrik 65740013 met 437 geregistreerde kiesers
- Stemdistrik 65840036 met 86 geregistreerde kiesers
- Stemdistrik 65850026 met 185 geregistreerde kiesers
- Stemdistrik 65850048 met 441 geregistreerde kiesers

Kaart No. 2 dui die buitengrense van Wyk 2, aan waarin 1260 kiesers is en wat bestaan uit:

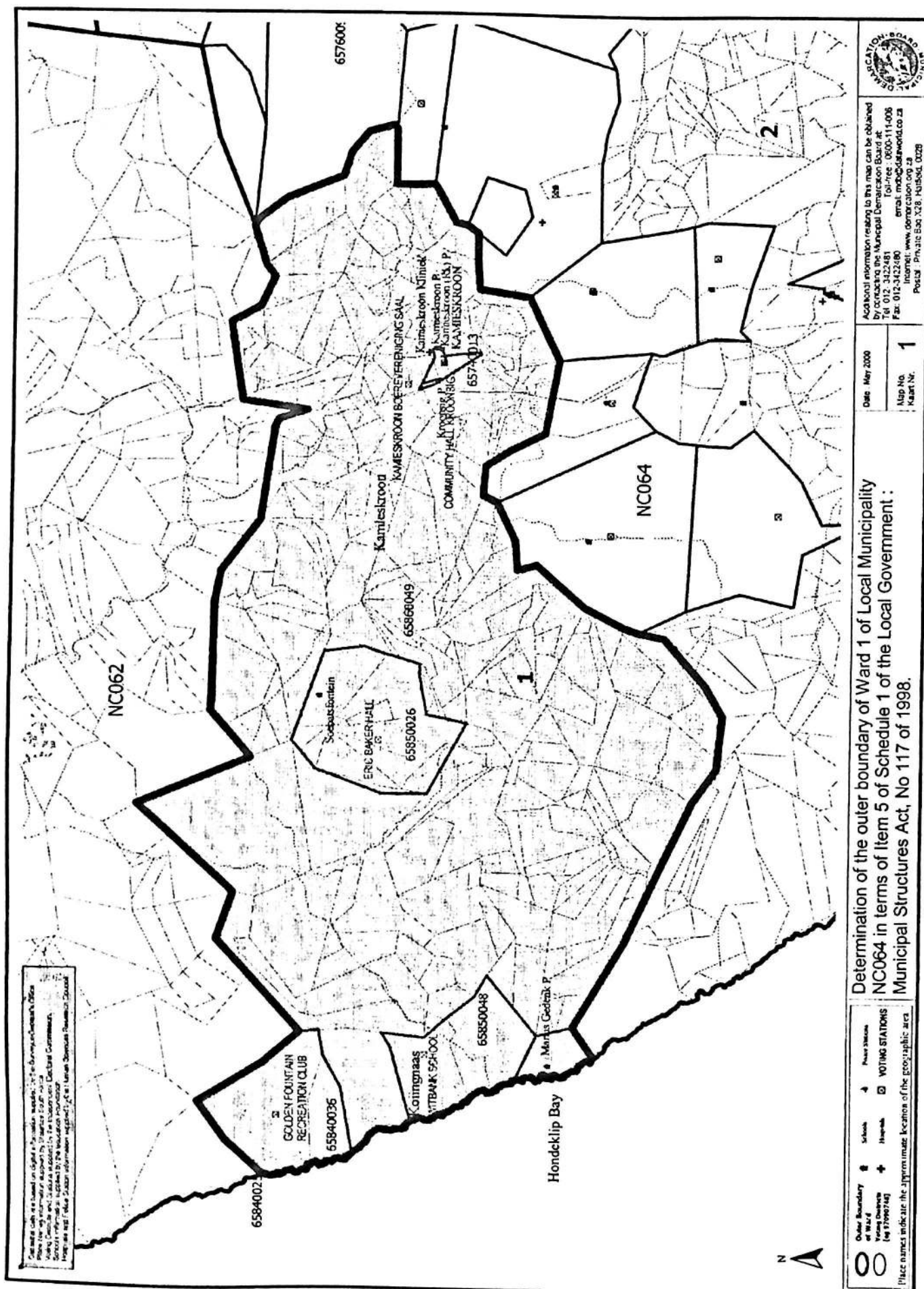
- Stemdistrik 65730012 met 801 geregistreerde kiesers
- Stemdistrik 65860027 met 305 geregistreerde kiesers
- Stemdistrik 65860050 met 154 geregistreerde kiesers

Kaart No. 3 dui die buitengrense van Wyk 3, aan waarin 1453 kiesers is en wat bestaan uit:

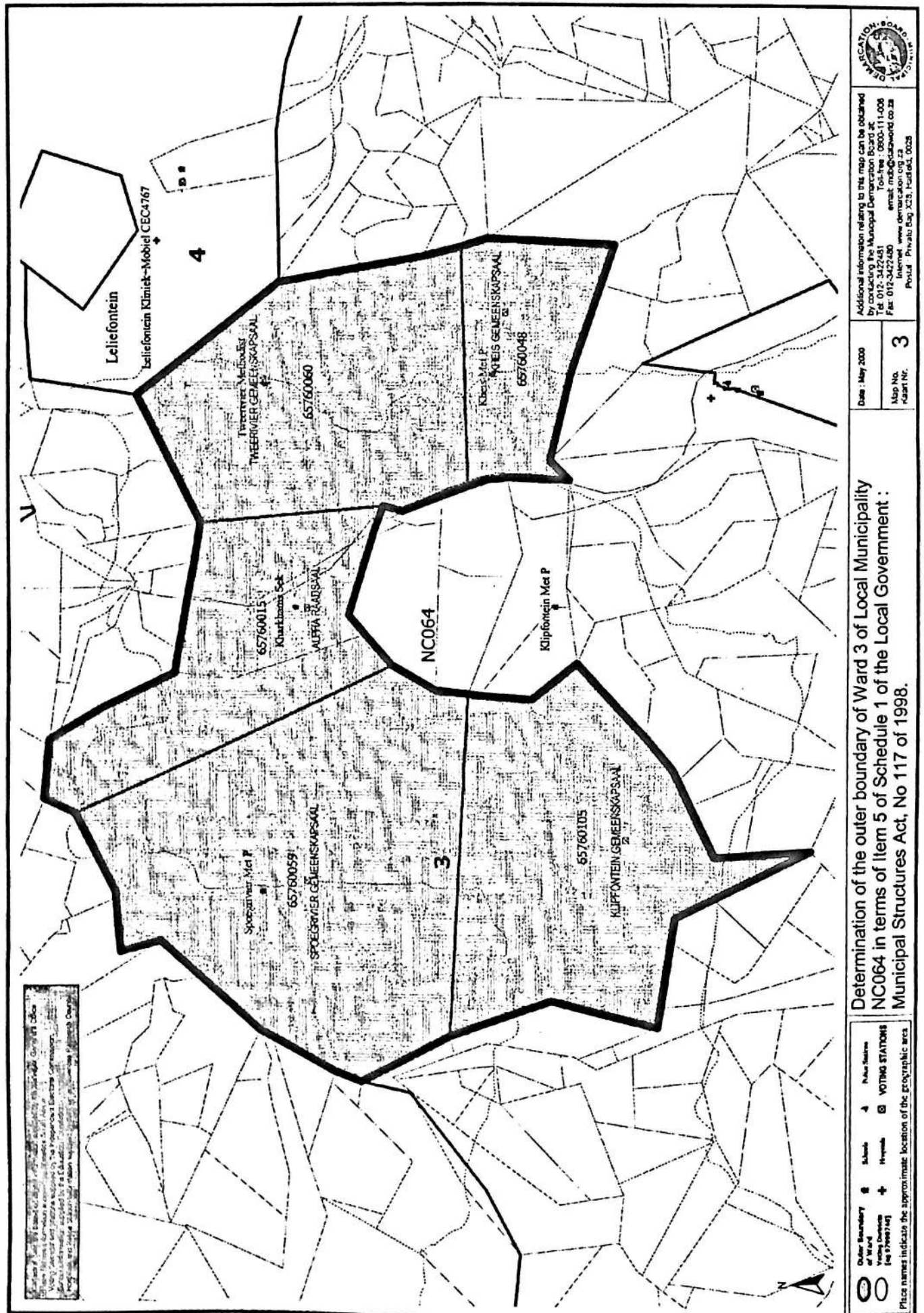
- Stemdistrik 65760015 met 995 geregistreerde kiesers
- Stemdistrik 65760048 met 233 geregistreerde kiesers
- Stemdistrik 65760059 met 0 geregistreerde kiesers
- Stemdistrik 65760060 met 0 geregistreerde kiesers
- Stemdistrik 65760105 met 225 geregistreerde kiesers

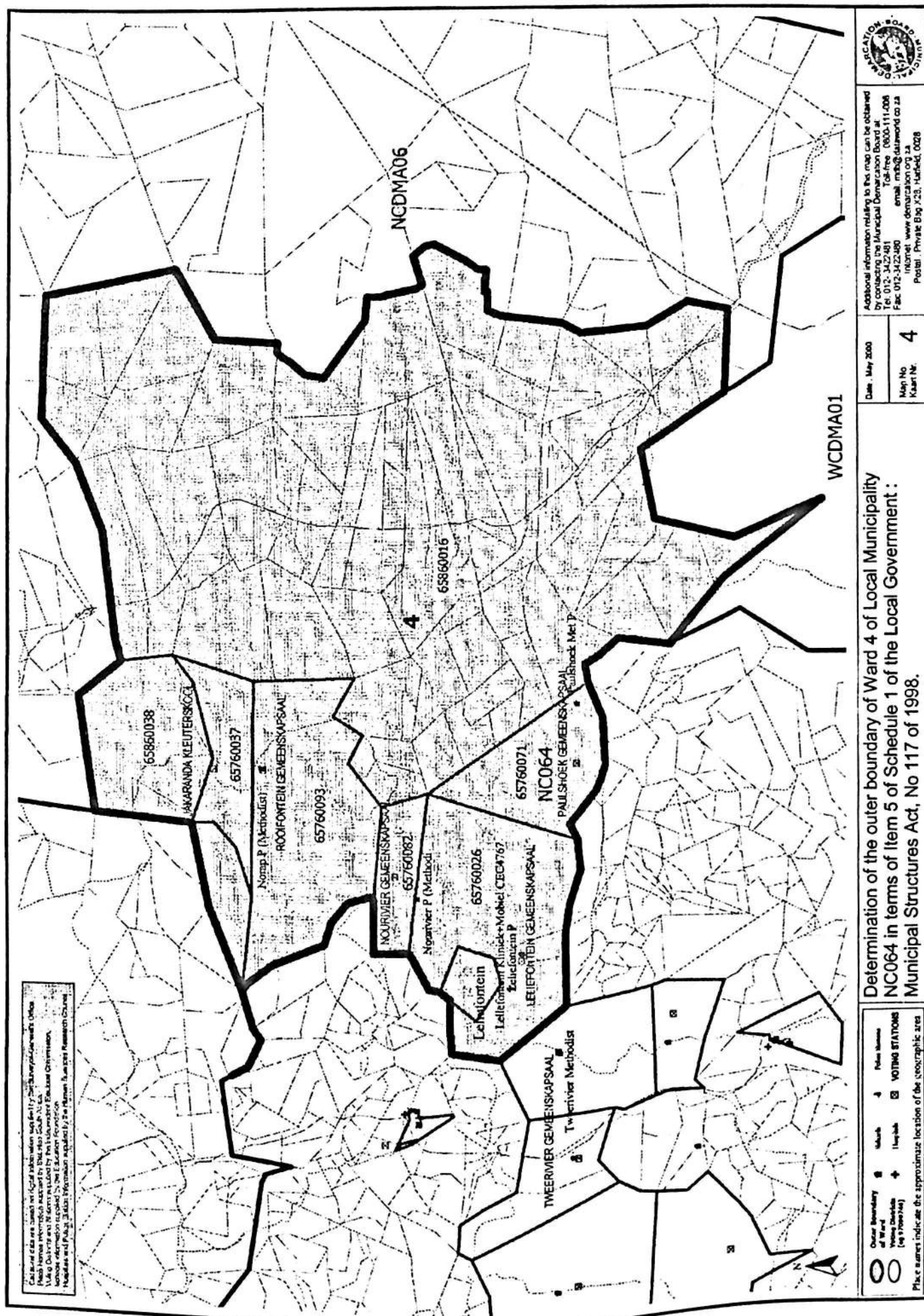
Kaart No. 4 dui die buitengrense van Wyk 4, aan waarin 1214 kiesers is en wat bestaan uit:

- Stemdistrik 65860016 met 42 geregistreerde kiesers
- Stemdistrik 65860038 met 0 geregistreerde kiesers
- Stemdistrik 65760026 met 589 geregistreerde kiesers
- Stemdistrik 65760037 met 583 geregistreerde kiesers
- Stemdistrik 65760071 met 0 geregistreerde kiesers
- Stemdistrik 65760082 met 0 geregistreerde kiesers
- Stemdistrik 65760093 met 0 geregistreerde kiesers









Printed by and obtainable from the Government Printer, Bosman Street, Private Bag X85, Pretoria, 0001. Tel: (012) 334-4507, 334-4511, 334-4509, 334-4515
Also available at the **Provincial Legislature: Northern Cape**, Private Bag X5066, Provincial Building, Chapel Street, Kimberley, 8300.

Tel. (direct line): (053) 830-9041 or (053) 830-9222. Fax: (053) 833-1605

Gedruk deur en verkrygbaar by die Staatsdrukker, Bosmanstraat, Privaat Sak X85, Pretoria, 0001. Tel: (012) 334-4507, 334-4511, 334-4509, 334-4515
Ook verkrygbaar by die **Provinsiale Wetgewer: Noord-Kaap**, Privaat Sak X5066, Provinsiale Gebou, Chapelstraat, Kimberley, 8300.

Tel. (direkte lyn): (053) 830-9041 or (053) 830-9222. Faks: (053) 833-1605