

PROVINCE OF THE NORTHERN CAPE

PROFENSI YA KAPA-BOKONE



DIE PROVINSIE NOORD-KAAP

IPHONDO LOMNTLA-KAPA

EXTRAORDINARY • BUITENGEWONE

**Provincial Gazette
Kasete ya Profensi**

**iGazethi YePhondo
Provinsiale Koerant**


Selling Price • Verkoopprys: R1,50
Other countries • Buitelands: R1,95

Vol. 7

**KIMBERLEY, 11 MAY 2000
MEI**

No. 470

We all have the power to prevent AIDS



Prevention is the cure

**AIDS
HELPLINE**

0800 012 322

DEPARTMENT OF HEALTH

CONTENTS • INHOUD

<i>No.</i>		<i>Page No.</i>	<i>Gazette No.</i>
GENERAL NOTICE • ALGEMENE KENNISGEWING			
39	Local Government: Municipal Structures Act (117/1998): Municipal Demarcation Board: Delimitation of municipal wards: Municipality: NC092	3	470
39	Wet op Plaaslike Regering: Munisipale Strukture (117/1998): Munisipale Afbakeningsraad: Afbakening van munisipale wyke: Munisipaliteit: NC092	5	470

GENERAL NOTICE ALGEMENE KENNISGEWING

NOTICE 39 OF 2000

**MUNICIPAL DEMARCATION BOARD
DELIMITATION OF MUNICIPAL WARDS IN TERMS OF THE LOCAL GOVERNMENT:
MUNICIPAL STRUCTURES ACT, 1998
MUNICIPALITY : NC092**

In terms of item 5 of Schedule 1 of the Local Government: Municipal Structures Act, 1998 (Act No. 117 of 1998) the Municipal Demarcation Board hereby publishes its delimitation of wards for the above-mentioned municipality. Particulars of the delimitation are listed in the Schedule.

Any person aggrieved by a delimitation may within 14 days of publication of this notice submit objections in writing to:

The Municipal Demarcation Board
Private Bag X28
Hatfield
0028

Fax: 012-3422480

E-mail: msmdb@mweb.co.za or rwmdb@mweb.co.za or hmsmdb@mweb.co.za

SCHEDULE

In terms of section 18(3) of the Local Government: Municipal Structures Act, 1998 (Act 117 of 1998) the MEC for local government has determined that the municipal council consists of 13 councillors. After having consulted the Independent Electoral Commission, The Municipal Demarcation Board has delimited the municipality into 7 wards in terms of Schedule 1 of the Act.

The number of registered voters in each ward does not vary by more than fifteen percent from the norm. The norm was determined by dividing the total number of voters on the municipal segment of the national common voters roll, namely 19340 voters on 31 March 2000, by the number of wards in the municipality.

Map No. 1 indicating the outer boundary of Ward 1, consists of 2600 voters and comprises the following :

- Voting District 65370012 consisting of 2600 registered voters

Map No. 2 indicating the outer boundary of Ward 2, consists of 2846 voters and comprises the following :

- Voting District 65370023 consisting of 1810 registered voters
- Voting District 65370045 consisting of 1036 registered voters

Map No. 3 indicating the outer boundary of Ward 3, consists of 2999 voters and comprises the following :

- Voting District 65530166 consisting of 387 registered voters
- Voting District 65370034 consisting of 1008 registered voters
- Voting District 65370056 consisting of 595 registered voters
- Portion of Voting District 65390036 consisting of 1009 registered voters

Map No. 4 indicating the outer boundary of Ward 4, consists of 2956 voters and comprises the following :

- Voting District 65480014 consisting of 729 registered voters
- Voting District 65480025 consisting of 1427 registered voters
- Portion of Voting District 65530122 consisting of 800 registered voters

Map No. 5 indicating the outer boundary of Ward 5, consists of 2426 voters and comprises the following :

- Voting District 65530111 consisting of 714 registered voters
- Voting District 65530155 consisting of 218 registered voters
- Voting District 65530201 consisting of 304 registered voters
- Portion of Voting District 65530122 consisting of 1190 registered voters

Map No. 6 indicating the outer boundary of Ward 6, consists of 2413 voters and comprises the following :

- Voting District 65530144 consisting of 47 registered voters
- Voting District 65390025 consisting of 921 registered voters
- Voting District 65510018 consisting of 768 registered voters
- Portion of Voting District 65390014 consisting of 506 registered voters
- Voting District 65530100 consisting of 71 registered voters
- Portion of Voting District 65390036 consisting of 100 registered voters

Map No. 7 indicating the outer boundary of Ward 7, consists of 3100 voters and comprises the following :

- Portion of Voting District 65390014 consisting of 3100 registered voters

KENNISGEWING 39 VAN 2000

**MUNISIPALE AFBAKENINGSRAAD
AFBAKENING VAN MUNISIPALE WYKE INGEVOLGE DIE WET OP PLAASLIKE
REGERING: MUNISIPALE STRUKTURE, 1998**

MUNISIPALITEIT : NC092

Ingevolge Item 5 van Bylae 1 van die Wet op Plaaslike Regering: Munisipale Strukture, 1998 (Wet No. 117 van 1998) publiseer die Munisipale Afbakeningsraad hiermee sy afbakening van wyke vir die bogenaaamde munisipaliteit. Besonderhede van die wyke is gelys in die Skedule.

Enige persoon wat gegrief is deur 'n afbakening kan binne 14 dae na publikasie van hierdie kennisgewing skriftelike besware voorlê aan:

Die Munisipale Afbakeningsraad

Privaatsak X28

HATFIELD

0028

Faks: 012-3422480

E-pos: msmbd@mweb.co.za of rwmdb@mweb.co.za of hmdmb@mweb.co.za

SKEDULE

Ingevolge artikel 18(3) van die Wet op Plaaslike Regering: Munisipale Strukture, 1998 (Wet 117 van 1998) het die LUR vir plaaslike regering bepaal dat die munisipale raad bestaan uit 13 raadslede. Na oorlegpleging met die Onafhanklike Verkiesingskommissie het die Munisipale Afbakeningsraad die munisipaliteit in 7 wyke afgebaken ingevolge Bylae 1 van die Wet.

Die getal geregistreerde kiesers in elke wyk, wyk nie meer as vyftien persent van die norm af nie. Die norm is bepaal deur die getal geregistreerde kiesers op die munisipale segment van die nasionale gemeenskaplike kieserslys, naamlik 19340 kiesers op 31 Maart 2000, deur die getal wyke in die munisipaliteit te deel.

Kaart No. 1 dui die buitengrense van Wyk 1, aan waarin 2600 kiesers is en wat bestaan uit:

- Stemdistrrik 65370012 met 2600 geregistreerde kiesers

Kaart No. 2 dui die buitengrense van Wyk 2, aan waarin 2846 kiesers is en wat bestaan uit:

- Stemdistrrik 65370023 met 1810 geregistreerde kiesers
- Stemdistrrik 65370045 met 1036 geregistreerde kiesers

Kaart No. 3 dui die buitengrense van Wyk 3, aan waarin 2999 kiesers is en wat bestaan uit:

- Stemdistrrik 65530166 met 387 geregistreerde kiesers
- Stemdistrrik 65370034 met 1008 geregistreerde kiesers
- Stemdistrrik 65370056 met 595 geregistreerde kiesers
- 'n Gedeelte van Stemdistrrik 65390036 met 1009 geregistreerde kiesers

Kaart No. 4 dui die buitengrense van Wyk 4, aan waarin 2956 kiesers is en wat bestaan uit:

- Stemdistrrik 65480014 met 729 geregistreerde kiesers
- Stemdistrrik 65480025 met 1427 geregistreerde kiesers
- 'n Gedeelte van Stemdistrrik 65530122 met 800 geregistreerde kiesers

Kaart No. 5 dui die buitengrense van Wyk 5, aan waarin 2426 kiesers is en wat bestaan uit:

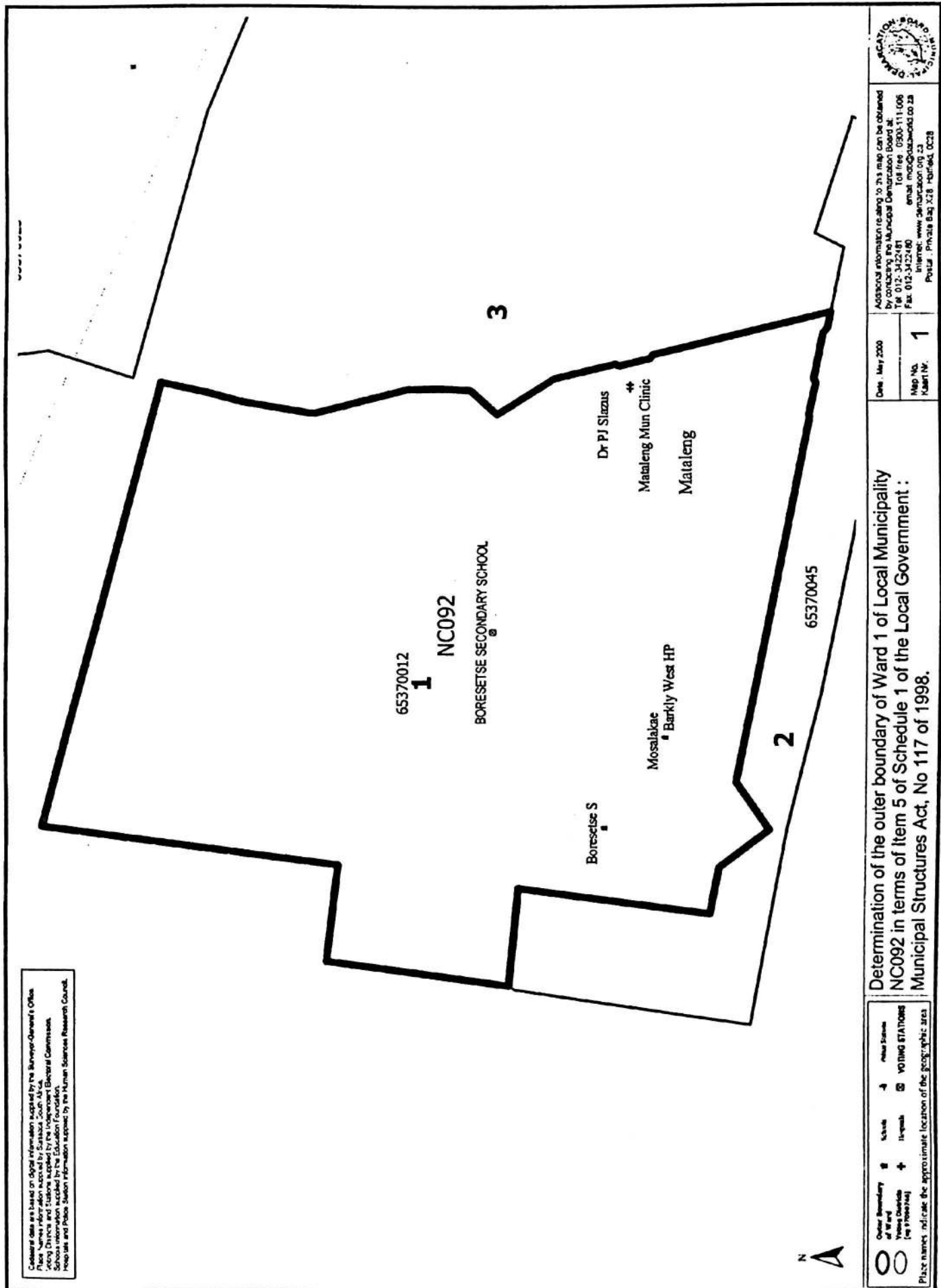
- Stemdistrrik 65530111 met 714 geregistreerde kiesers
- Stemdistrrik 65530155 met 218 geregistreerde kiesers
- Stemdistrrik 65530201 met 304 geregistreerde kiesers
- 'n Gedeelte van Stemdistrrik 65530122 met 1190 geregistreerde kiesers

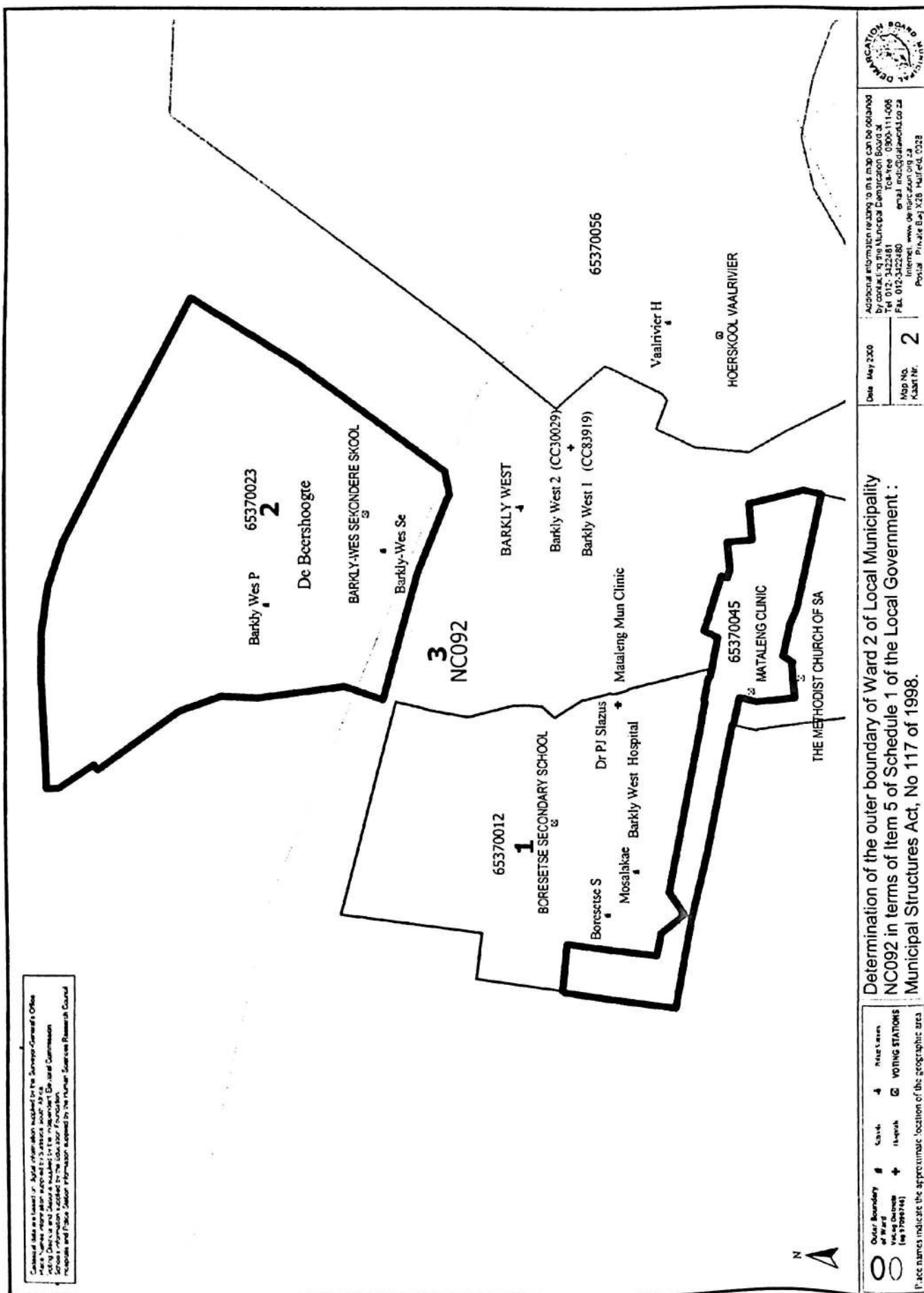
Kaart No. 6 dui die buitegrense van Wyk 6, aan waarin 2413 kiesers is en wat bestaan uit:

- Stemdistrik 65530144 met 47 geregistreerde kiesers
- Stemdistrik 65390025 met 921 geregistreerde kiesers
- Stemdistrik 65510018 met 768 geregistreerde kiesers
- 'n Gedeelte van Stemdistrik 65390014 met 506 geregistreerde kiesers
- Stemdistrik 65530100 met 71 geregistreerde kiesers
- 'n Gedeelte van Stemdistrik 65390036 met 100 geregistreerde kiesers

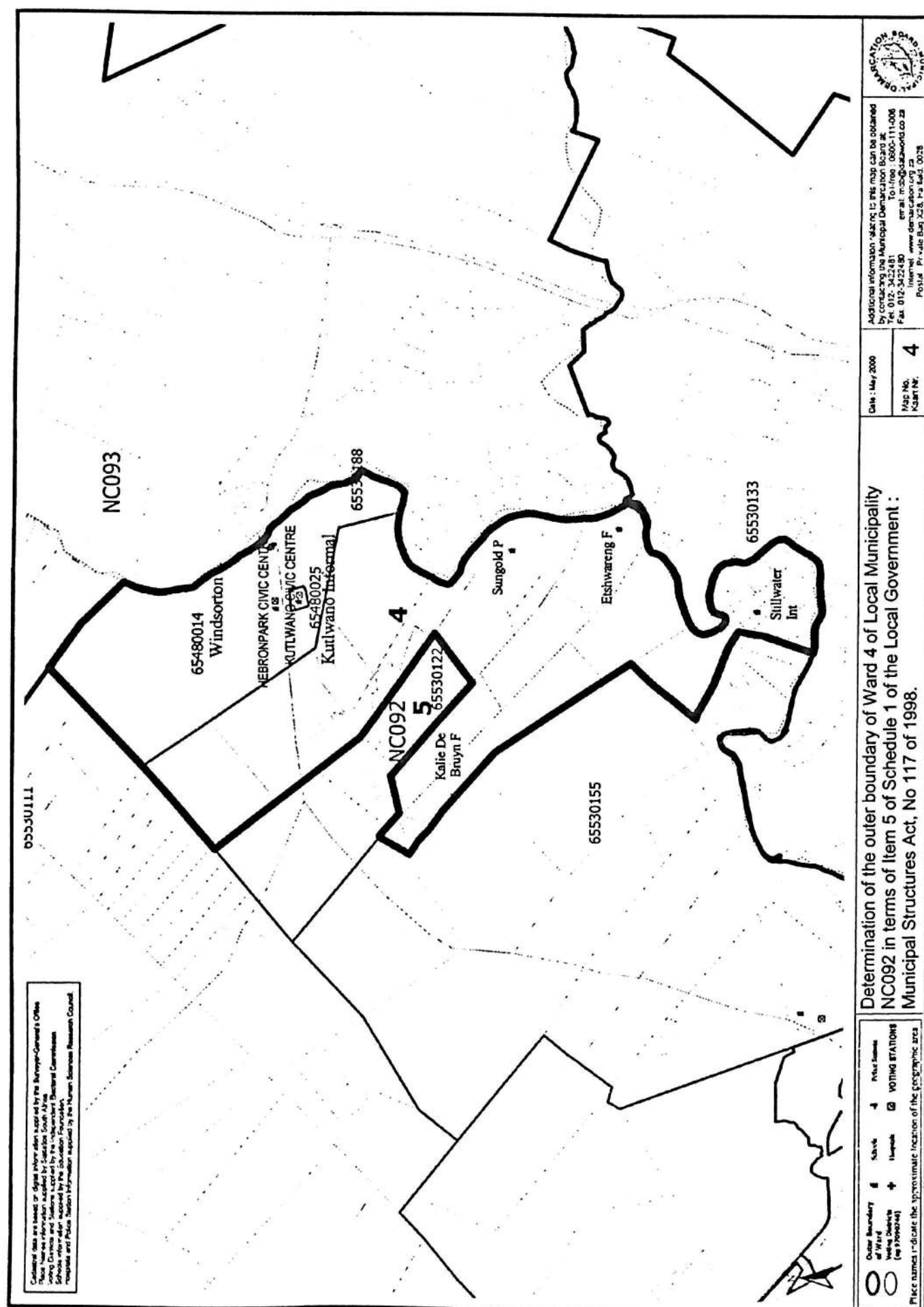
Kaart No. 7 dui die buitegrense van Wyk 7, aan waarin 3100 kiesers is en wat bestaan uit:

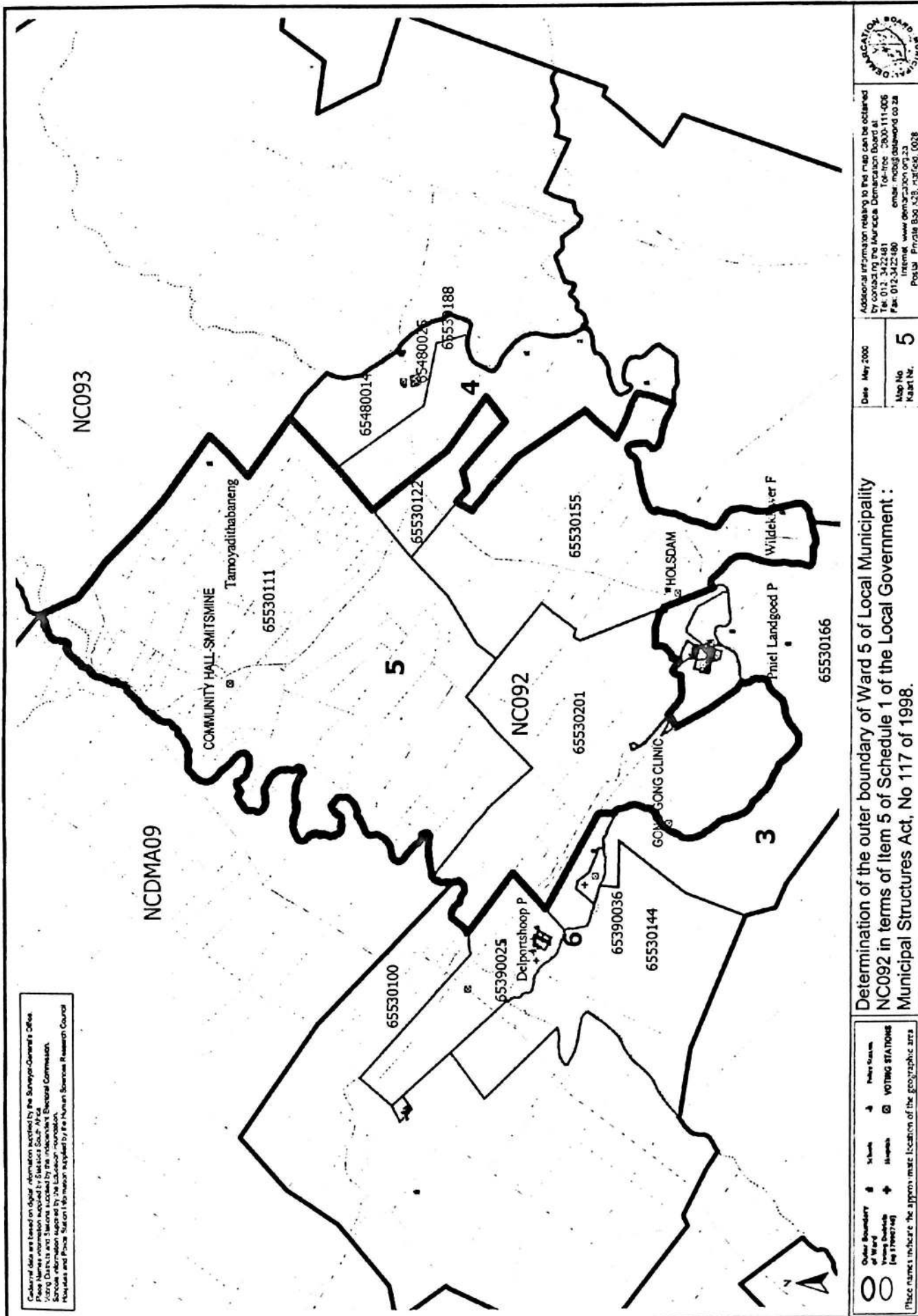
- 'n Gedeelte van Stemdistrik 65390014 met 3100 geregistreerde kiesers







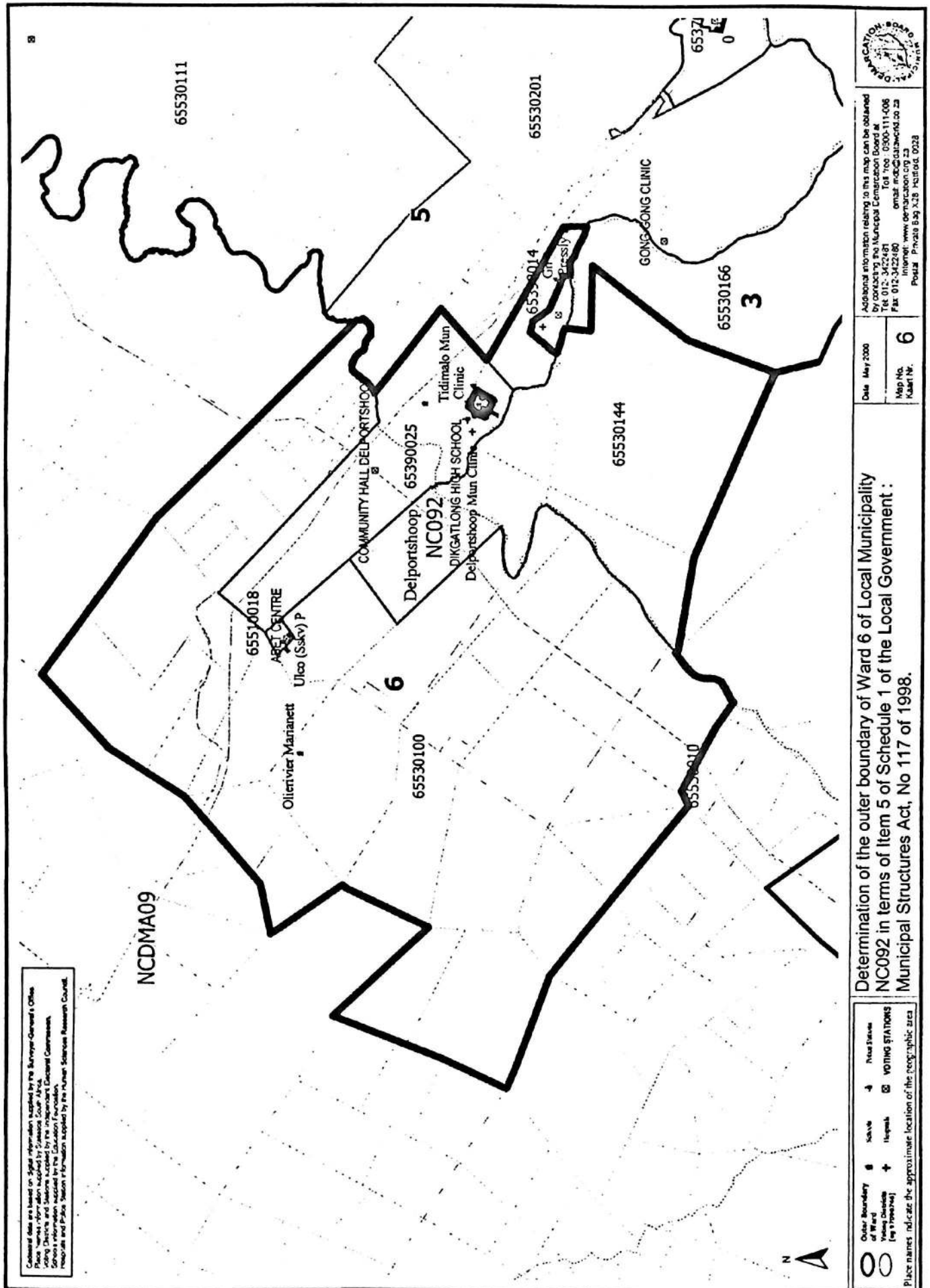


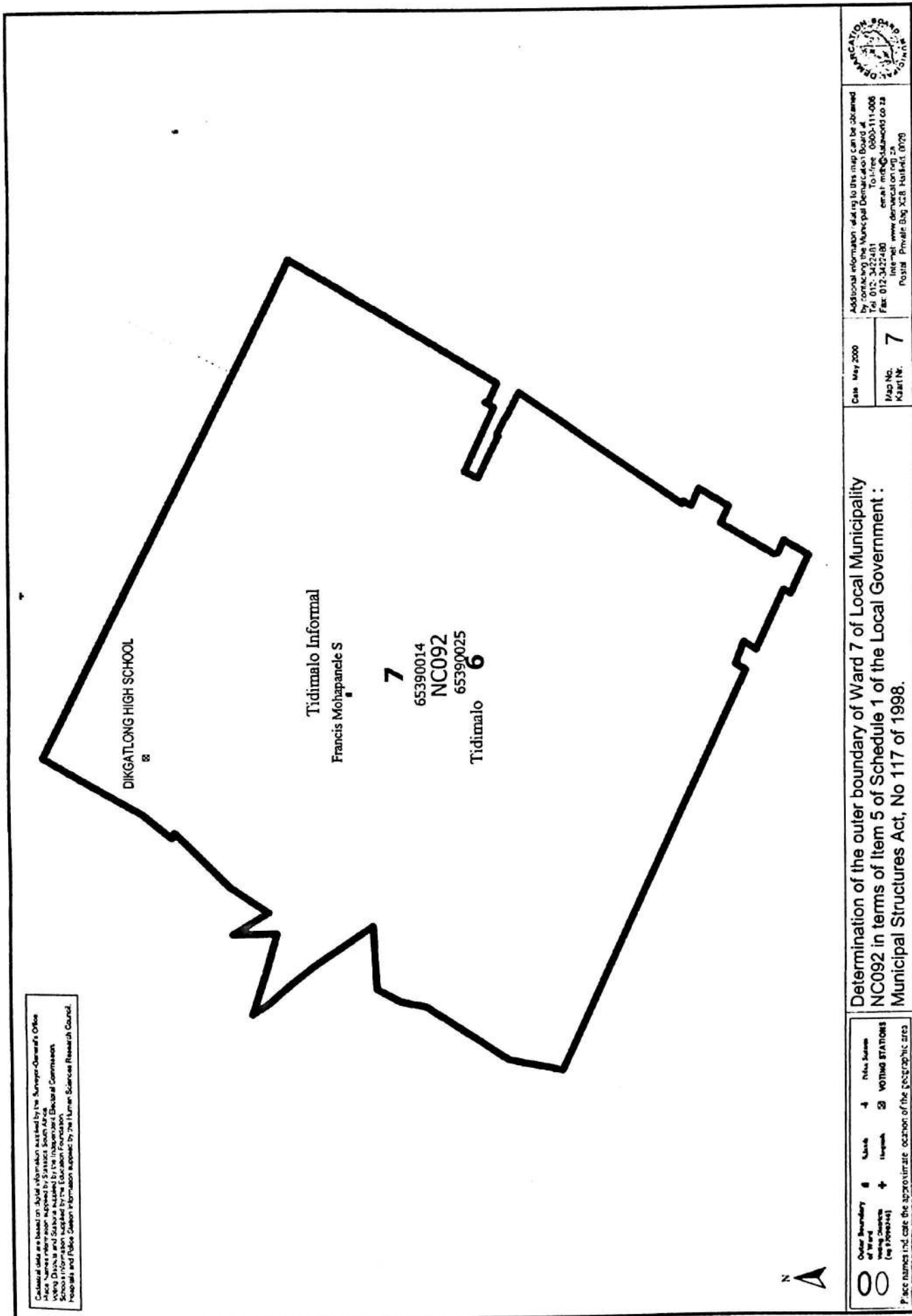


Determination of the outer boundary of Ward 5 of Local Municipality NC092 in terms of Item 5 of Schedule 1 of the Local Government: Municipal Structures Act, No 117 of 1998.

Additional information relating to this map can be obtained by contacting the Municipal Demarcation Board at:
Tel: 012 3422481
Fax: 012 3422480
Internet: www.demarcation.org.za
Postal: Private Bag 428, Hatfield, 0028

Date: May 2000
Map No.: 5
Scale: 1:10000





Printed by and obtainable from the Government Printer, Bosman Street, Private Bag X85, Pretoria, 0001. Tel: (012) 334-4507, 334-4511, 334-4509, 334-4515
Also available at the Provincial Legislature: Northern Cape, Private Bag X5066, Provincial Building, Chapel Street, Kimberley, 8300.
Tel. (direct line): (053) 830-9041 or (053) 830-9222. Fax: (053) 833-1605

Gedruk deur en verkrygbaar by die Staatsdrukker, Bosmanstraat, Privaat Sak X85, Pretoria, 0001. Tel: (012) 334-4507, 334-4511, 334-4509, 334-4515
Ook verkrygbaar by die Provinsiale Wetgewer: Noord-Kaap, Privaat Sak X5066, Provinsiale Gebou, Chapelstraat, Kimberley, 8300.
Tel. (direkte lyn): (053) 830-9041 or (053) 830-9222. Faks: (053) 833-1605