

PROVINCE OF THE NORTHERN CAPE

PROFENSI YA KAPA-BOKONE



DIE PROVINSIE NOORD-KAAP

IPHONDO LOMNTLA-KAPA

EXTRAORDINARY • BUITENGEWONE

**Provincial Gazette
Kasete ya Profensi**

**iGazethi YePhondo
Provinsiale Koerant**

Selling Price • Verkoopprys: R1,50
Other countries • Buitelands: R1,95

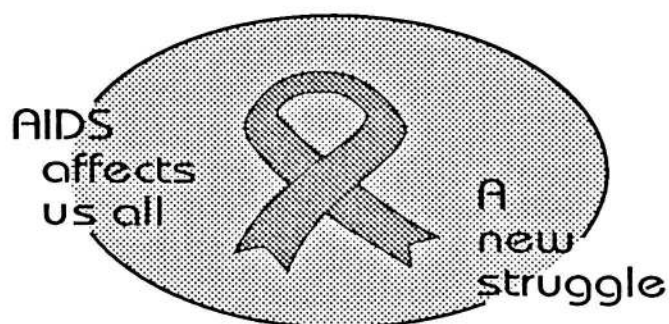
Vol. 7

**KIMBERLEY, 8 MAY 2000
MEI**

No. 464

Johannesburg Bar Library

We all have the power to prevent AIDS



Prevention is the cure

**AIDS
HELPLINE**

0800 012 322

DEPARTMENT OF HEALTH

CONTENTS

<i>No.</i>	<i>Page No.</i> <i>Gazette No.</i>
GENERAL NOTICE • ALGEMENE KENNISGEWING	
33 Local Government: Municipal Demarcation Act, 1998: Correction Notice.....	3 464
33 Wet op Plaaslike Regering: Munisipale Afbakening, 1998: Regstellende Kennisgewing.....	3 464

GENERAL NOTICE
ALGEMENE KENNISGEWING

NOTICE 33 OF 2000

CORRECTION NOTICE
MUNICIPAL DEMARCATION BOARD
NOTICE IN TERMS OF SECTION 21 OF THE LOCAL GOVERNMENT:
MUNICIPAL DEMARCATION ACT, 1998

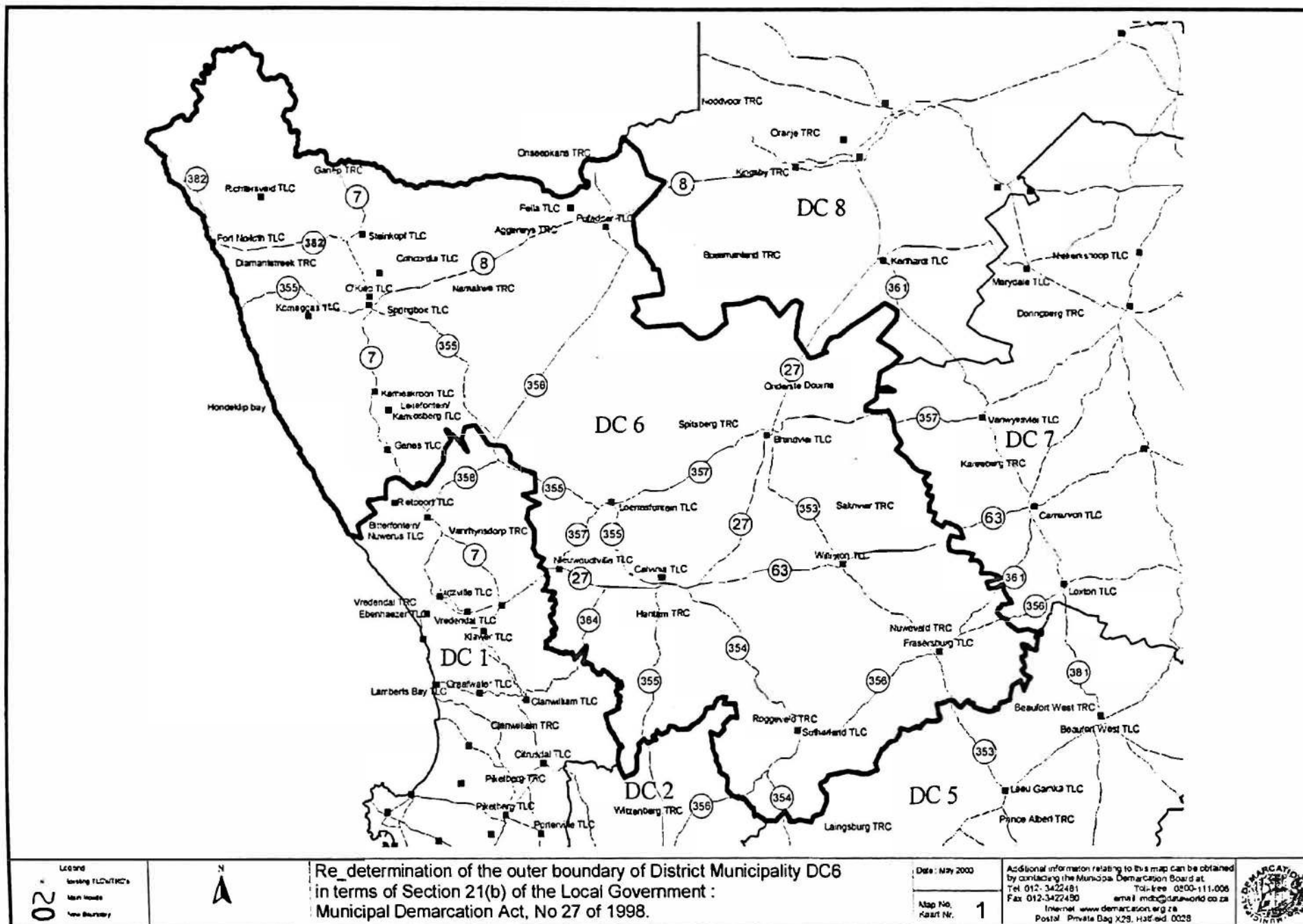
Notice No. 10 of 2000 published in Provincial Gazette No. 445 of 28 February 2000 is hereby corrected by replacing maps 1, 2, 9, 11, 23 and 24 with the attached maps.

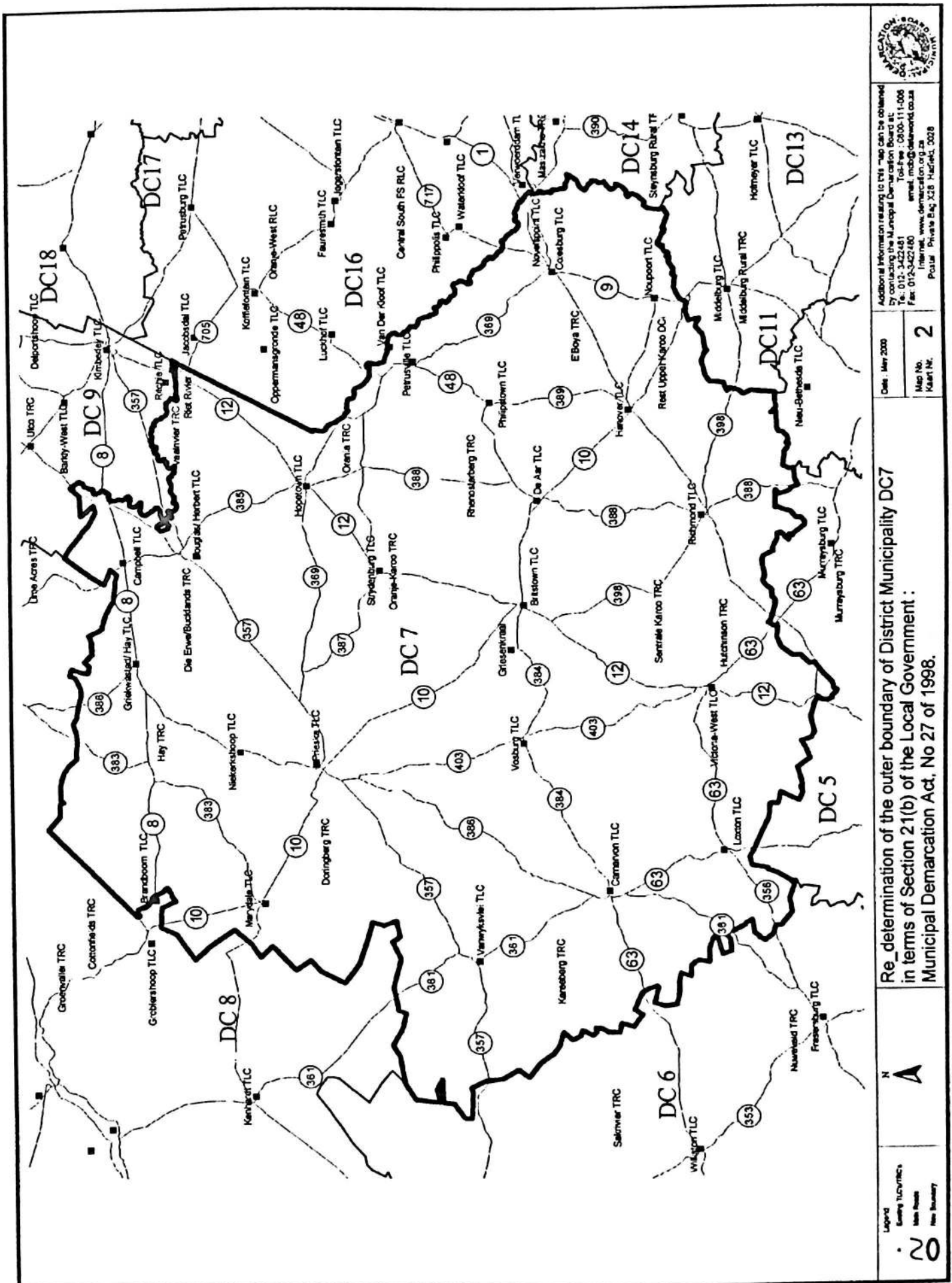
KENNISGEWING 33 VAN 2000

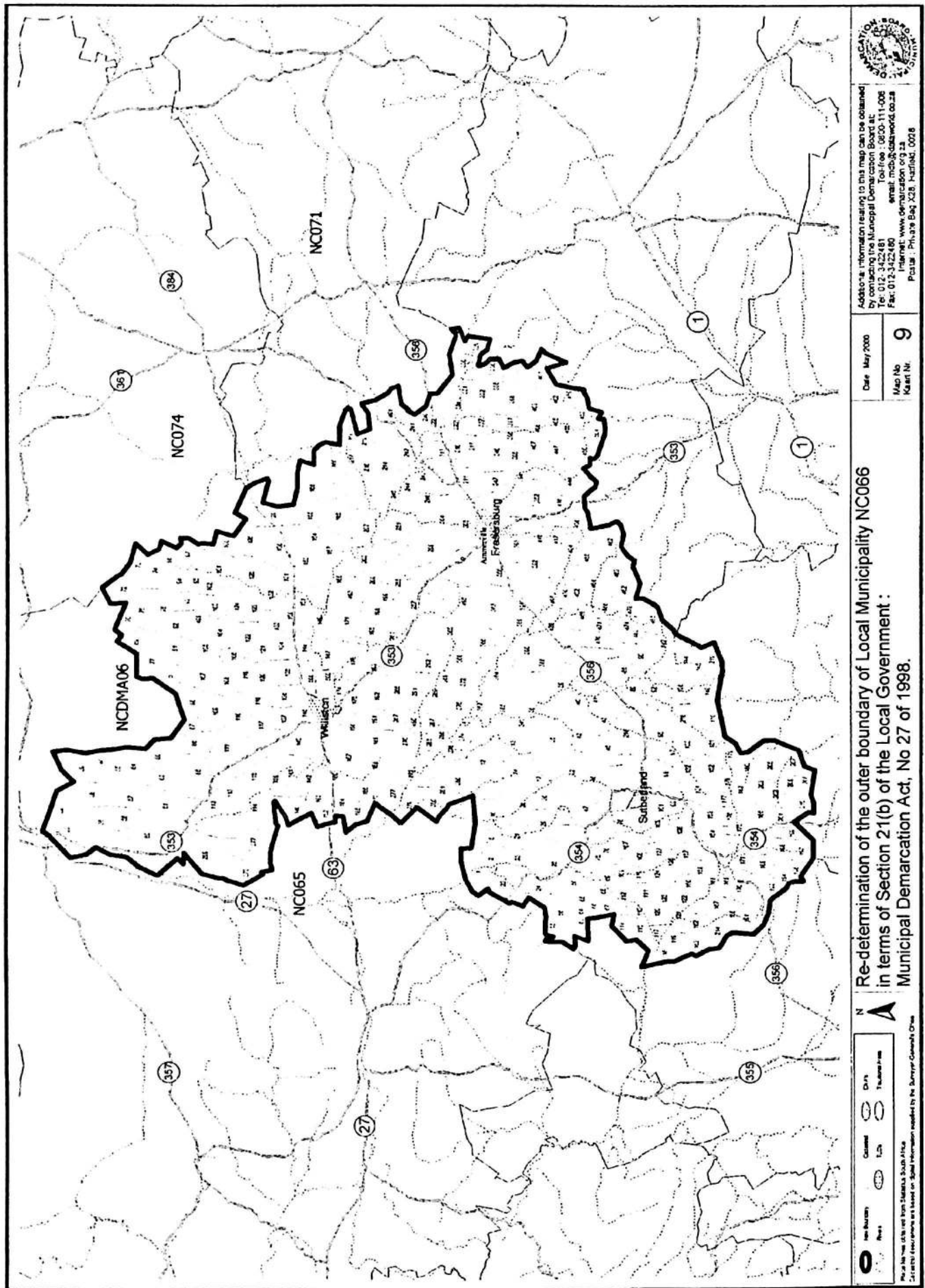
REGSTELLEDE KENNISGEWING

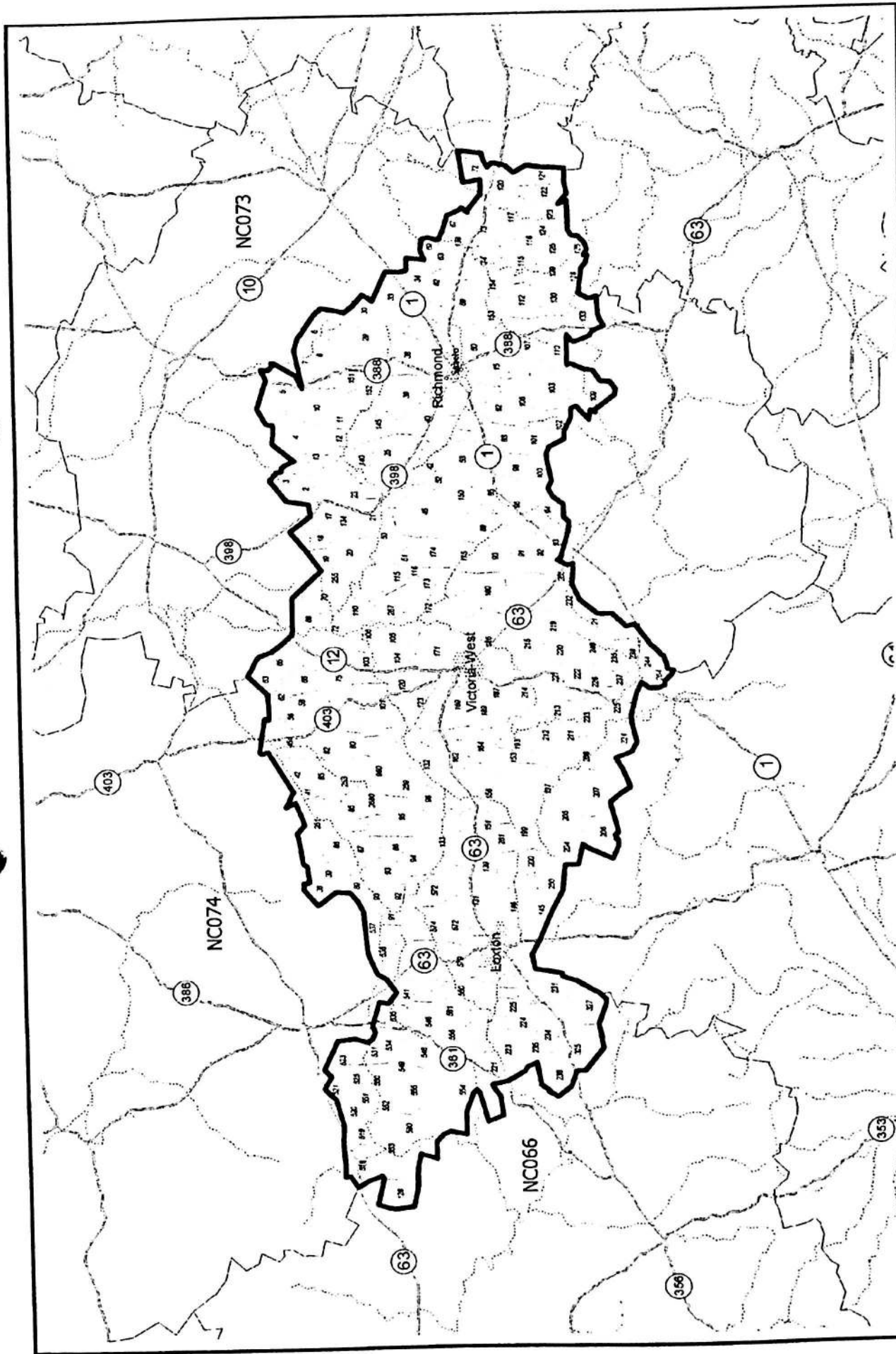
MUNISIPALE AFBAKENINGSRAAD
KENNISGEWING INGEVOLGE ARTIKEL 21 VAN DIE WET OP
PLAASLIKE REGERING: MUNISIPALE AFBAKENING, 1998

Kennisgewing No. 10 van 2000 gepubliseer in Provinsiale Koerant 445 van 28 Februarie 2000 word hiermee reggestel deur kaart nr. 1, 2, 9, 11, 23 en 24 te vervang met die aangehegte kaarte.









Re-determination of the outer boundary of Local Municipality NC071
In terms of Section 21(b) of the Local Government :
Municipal Demarcation Act, No 27 of 1998.

Additional information relating to this map can be obtained
from the Municipal Demarcation Board at
PO Box 1000, Cape Town 8000-11-005
Tel: 021-3422480 Fax: 021-3422480
Internet: www.demarcation.org.za
Postal: Private Bag X23, Halfway 0028

Date: May 2000

Map No: 11

Scale: 1:100,000

Map No: 11

Scale: 1:100,000

North Arrow

Scale

Legend

Wards

Boundaries

Other

North Arrow

Scale

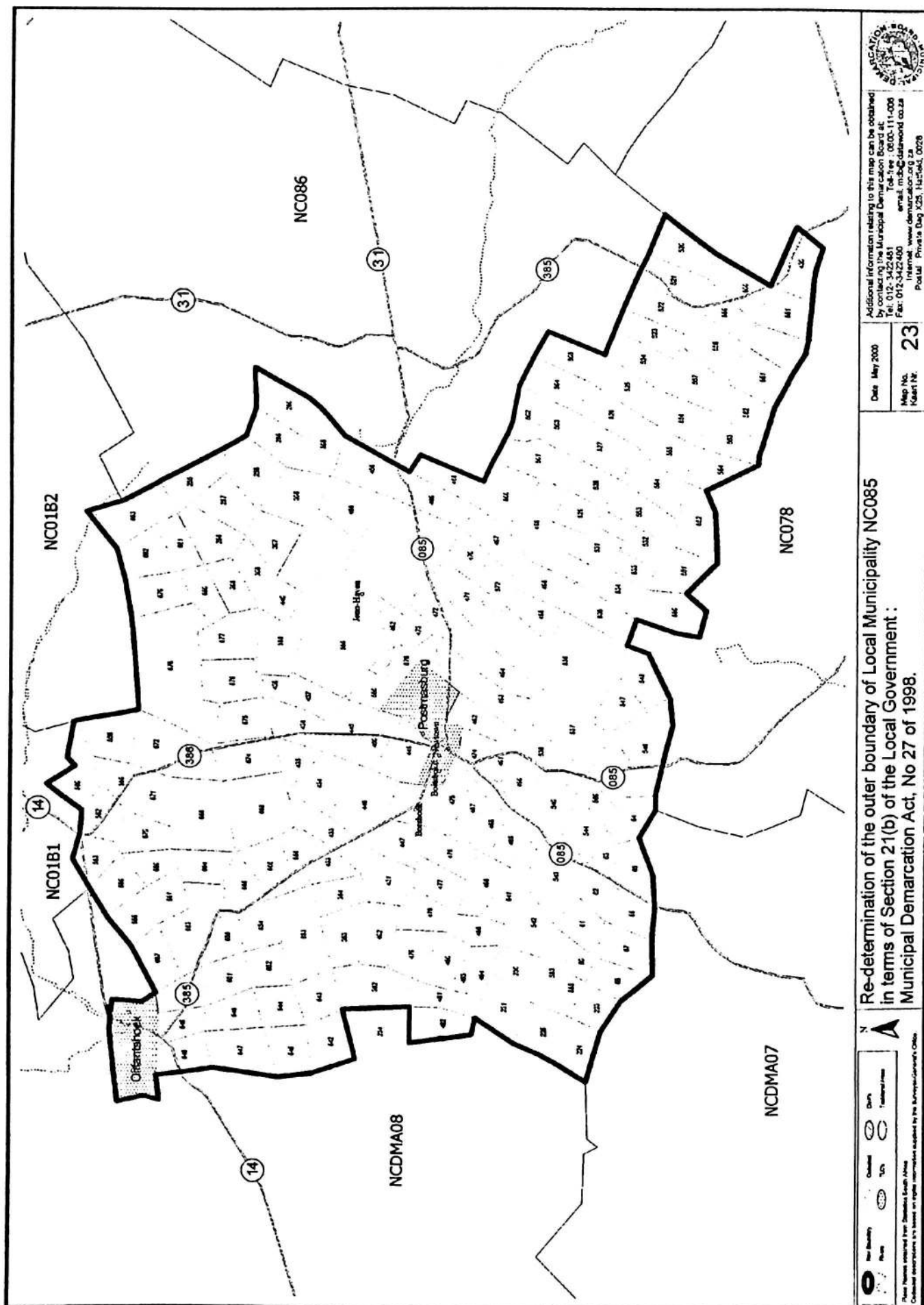
Legend

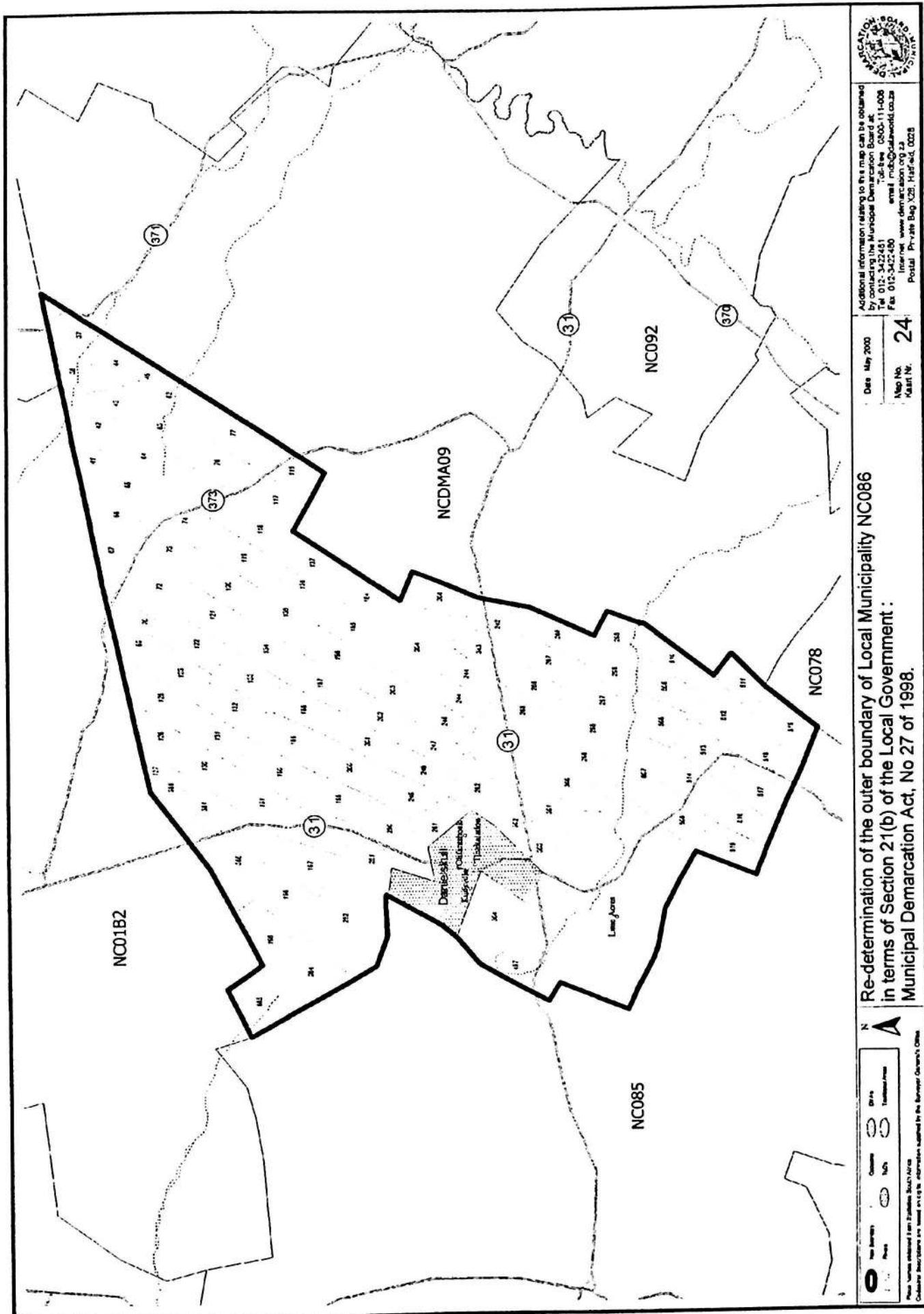
Wards

Boundaries

Other

This map was prepared from the 2000 Census of South Africa. The boundaries shown on this map are subject to change. The boundaries shown on this map are subject to change. The boundaries shown on this map are subject to change.





Printed by and obtainable from the Government Printer, Bosman Street, Private Bag X85, Pretoria, 0001. Tel: (012) 334-4507, 334-4511, 334-4509, 334-4515
Also available at the **Provincial Legislature: Northern Cape**, Private Bag X5066, Provincial Building, Chapel Street, Kimberley, 8300.
Tel. (direct line): (053) 830-9041 or (053) 830-9222. Fax: (053) 833-1605
Gedruk deur en verkrygbaar by die Staatsdrukker, Bosmanstraat, Privaat Sak X85, Pretoria, 0001. Tel: (012) 334-4507, 334-4511, 334-4509, 334-4515
Ook verkrygbaar by die **Provinsiale Wetgewer: Noord-Kaap**, Privaat Sak X5066, Provinsiale Gebou, Chapelstraat, Kimberley, 8300.
Tel. (direkte lyn): (053) 830-9041 or (053) 830-9222. Faks: (053) 833-1605