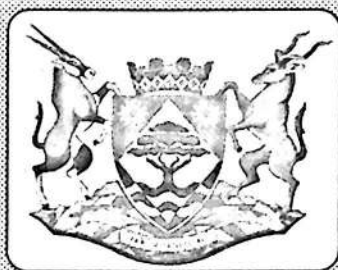


PROVINCE OF THE NORTHERN CAPE

YA KAPA-BOKONE



DIE PROVINSIE NOORD-KAAP

IPHONDO LOMNTLA-KAPA

Gazette
Profensi

iGazethi YePhondo
Provinsiale Koerant

(Registered as a newspaper) (As 'n nuusblad geregistreer)

Selling Price • Verkoopprys: R1,50
Other countries • Buitelands: R1,95

KIMBERLEY, 6 MARCH 2000
MAART 2000

No. 446

which includes / Waarby ingesluit is—

PROCLAMATIONS
PREMIER'S NOTICES
OFFICIAL NOTICES
GENERAL NOTICES

PROKLAMASIES
PREMIERSKENNISGEWINGS
OFFISIËLE KENNISGEWINGS
ALGEMENE KENNISGEWINGS

MUNICIPAL NOTICES
TENDERS

MUNISIPALE KENNISGEWINGS
TENDERS

have the power to prevent AIDS



Prevention is the cure

AIDS
HELPUNE

0800 012 322

DEPARTMENT OF HEALTH

CONTENTS • INHOUD

No.

Page
No. Gazette
No.**PROCLAMATIONS • PROKLAMASIES**

2	Roads Ordinance (19/1976): Diamantveld District Council: Closure: Portion of Main Road and declaration of a public road with minor road status to Windsorton Road Station	3	446
2	Ordonnansie op Paaie (19/1976): Diamantveld Distriksraad: Sluiting: Gedeelte van Hoofpad en verklaring van 'n openbare pad met ondergeskikte pad status na Windsortonwegstasie	3	446
3	Roads Ordinance (19/1976): Diamantveld District Council: Closure: Minor Road 27	3	446
3	Ordonnansie op Paaie (19/1976): Diamantveld Distriksraad: Sluiting: Ondergeskikte Pad 27	3	446
4	Roads Ordinance (19/1976): Benede-Oranje District Council: Proclamation of minor roads	4	446
4	Ordonnansie op Paaie (19/1976): Benede-Oranje Distriksraad: Proklamasie van ondergeskikte paaie	4	446

GENERAL NOTICES • ALGEMENE KENNISGEWINGS

11	Local Road Transportation Board: Application for public road carrier permits	4	446
11	Plaaslike Padvervoerraad: Aansoek om openbare padvervoerpermitte	5	446
12	Less Formal Township Establishment Act (113/1991): Cancellation of restrictive conditions	5	446
12	Wet op Minder Formele Dorpstigting (113/1991): Rojering van beperkende voorwaardes	5	446

MUNICIPAL NOTICE • MUNISIPALE KENNISGEWING

15	Land Use Planning Ordinance (15/1985): Kathu Municipality: Rezoning and subdivision: Portion of the Remainder of Sims 462	6	446
15	Ordonnansie op Grondgebruikbeplanning (15/1985): Kathu Munisipaliteit: Hersonerig en onderverdeling: Gedeelte van die Restant van Sims 462	6	446

PROCLAMATIONS • PROKLAMASIES

PROCLAMATION

NORTHERN CAPE PROVINCE

No. 2, 2000

DIAMANTVELD DISTRICT COUNCIL

CLOSURE OF A PORTION OF A MAIN ROAD AND
DECLARATION OF A PUBLIC ROAD WITH MINOR ROAD
STATUS TO WINDSORTON ROAD STATION

Under sections 3 and 4 of the Roads Ordinance, 1976
(Ordinance No. 19 of 1976), I hereby declare that—

- (i) the portion of Main Road 913 Described in the
Schedule and situated within the Diamantveld District
Council area, the location and route of which are as
indicated by means of an unbroken red line marked
AB on Plan RL(K) 6/98, which is filed in the offices of
the Chief Director, Department of Transport, 22
Fabricia Road, Kimberley, and the offices of the
Diamantveld District Council has been closed;
- (ii) the section of road described in Schedule, the
location and route of which are as indicated by
means of a broken blue line marked BC on above
mentioned Plan RL(K) 6/98 has been declared a
public road with minor road status.

Dated at Kimberley this 13th day of September 1999.

J. F. BLOCK,

Minister of Transport

SCHEDULE

1. The portion of Main Road 913 from Trunk Road 13 on
the Property 29/11 to a point on the Property 29/7 at
the boundary common thereto and the property
Remainder 29, Kraanvogel Vallei, a distance of a
about 480 m.
2. From Divisional Road 3380 on Property 31/2,
Bethesda, to a point on the Property 29/7 at the bound-
ary common thereto and the property Remainder 29,
Kraanvogel Vallei, a distance of about 550 m.

PROCLAMATION

NORTHERN CAPE PROVINCE

No. 3, 2000

DIAMANTVELD DISTRICT COUNCIL

CLOSURE OF MINOR ROAD

Under section 3 of the roads Ordinance, 1976 (Ordinance
No. 19 of 1976), I hereby declare that Minor Road 27
described in the Schedule and situated within Diamantveld
District council area, the location and route of which are as
indicated by means of an unbroken blue line marked AB on
Plan RL(K) 7/98, which is filed in the offices of the Chief
Director, Department of Transport, 22 Fabricia Road,
Kimberley, and the offices of Diamantveld District Council,

PROKLAMASIE

NOORD-KAAPPROVINSIE

No. 2, 2000

DIAMANTVELD DISTRIKSRAAD

SLUITING VAN 'N GEDEELTE VAN 'N HOOFPAD EN
VERKLARING VAN 'N OPENBARE PAD, MET ONDER-
GESKIKTE PAD STATUS, NA WINDSORTONWEGSTASIE

Kragtens artikels 3 en 4 van die Ordonnansie op Paaie,
1976 (Ordonnansie No. 19 van 1976), verklaar ek dat—

- (i) die gedeelte van Hoofpad 913 beskrywe in die Bylae
en geleë binne die Diamantveld Distriksraad se
gebied, waarvan die ligging en roete is soos aange-
dui deur middel van 'n ongebroke rooi lyn gemerk AB
op Plan RL(K) 6/98, wat geliasseer is in die kantore
van die Hoofdirekteur, Departement van Vervoer,
Fabriciaweg 22, Kimberley, en die Diamantveld
Distriksraad, Kimberley, gesluit is;
- (ii) die padgedeelte in die Bylae beskrywe, waarvan die
ligging en roete is soos aangedui deur middel van 'n
gebroke blou lyn gemerk BC op genoemde Plan
RL(K) 6/98, 'n openbare pad met ondergeskikte
padstatus is.

Gedateer te Kimberley op hede die 13de dag van
September 1999.

J. F. BLOCK,

Minister van Vervoer

BYLAE

1. Die gedeelte van Hoofpad 913 vanaf Grootpad 13 op
die Eiendom 29/11 tot by 'n punt op die Eiendom 29/7
by die gemeenskaplike grens daarvan en die eiendom
Restant 29, Kraanvogelvallei, 'n afstand van ongeveer
480 m.
2. Vanaf Afdelingspad 3380 op die Eiendom 31/2,
Bethesda, tot by 'n punt op die Eiendom 29/7 by die
gemeenskaplike grens daarvan en die eiendom
Restant 29, Kraanvogelvallei, 'n afstand van ongeveer
550 m.

PROKLAMASIE

NOORD-KAAPPROVINSIE

No. 3, 2000

DIAMANTVELD DISTRIKSRAAD

SLUITING VAN ONDERGESKIKTE PAD

Kragtens artikel 3 van die Ordonnansie op Paaie, 1976
(Ordonnansie No. 19 van 1976), verklaar ek dat
Ondergeskikte Pad 27 in die Bylae beskrywe, geleë binne
Diamantveld Distriksraad se gebied, waarvan die ligging en
roete is soos aangedui deur middel van 'n ongebroke blou
lyn gemerk AB op Plan RL(K) 7/98, wat geliasseer is in die
kantore van die Hoofdirekteur, Departement van Vervoer,
Fabriciaweg 22, Kimberley, en Diamantveld Distriksraad,

Kimberley, has been closed.

Dated at Kimberley this 9th day of September 1999.

J. F. BLOCK

Minister of Transport

SCHEDULE

Minor Road 27, from Divisional Road 3353 on the Property 169/1 Olie Rivier, to a point on the Property 169/6 at the boundary common thereto and the said Property 169/1, Olie Rivier, a distance of about 2,2 km.

Kimberley, gesluit is.

Gedateer te Kimberley op hede die 9de dag van September 1999.

J. F. BLOCK

Minister van Vervoer

BYLAE

Ondergeskikte pad 27 vanaf Afdelingspad 3353 op die Eiendom 169/1, Olie Rivier, tot by 'n punt op die Eiendom 169/6 by die gemeenskaplike grens daarvan en genoemde Eiendom 169/1, 'n afstand van ongeveer 2,2km.

PROCLAMATION

NORTHERN CAPE PROVINCE

No. 4, 2000

BENEDE-ORANJE DISTRICT COUNCIL

PROCLAMATION OF MINOR ROADS

Under section 3 of the Roads Ordinance, 1976 (Ordinance No. 19 of 1976), I hereby declare the roads described in the Schedule and situated within the Benede-Oranje District Council Area, the location and route of which are as indicated by means of broken blue lines marked ABC and DB on Plan RL(P) 13/98, which is filed in the offices of the Chief Director, Department of Transport, 22 Fabricia Road, Kimberley, and the offices of the Benede-Oranje District Council, public roads with minor roads status.

Dated at Kimberley this 9th day of September 1999.

J. F. BLOCK

Minister of Transport

SCHEDULE

1. From Main Road 778 on the Property 105, Pypklip, to Minor Road 1 on the Property 162/4, a distance of about 20,5 km.
2. From Main Road 778 on the Property 106/2 to a point on the Property 130/10, a distance of about 12,5 km.

PROKLAMASIE

NOORD-KAAPPROVINSIE

No. 4, 2000

BENEDE-ORANJE DISTRIKSRAAD

PROKLAMASIE VAN ONDERGESKIKTE PAAIE

Kragtens artikel 3 en 4 van die Ordonnansie op Paaie, 1976 (Ordonnansie No. 19 van 1976), verklaar ek die paaie in die Bylae beskrywe en binne die gebied van Benede-Oranje Distriksraad geleë, waarvan die ligging en roete is soos aangedui deur middel van gebroke blou lyne gemerk ABC en DB op Plan RL(P) 13/98 wat geliasseer is in die kantore van die Hoofdirekteur, Departement van Vervoer, Fabriciaweg 22, Kimberley, en die Benede-Oranje Distriksraad, Upington, openbare paaie met ondergeskikte padstatus.

Gedateer te Kimberley op hede die 9de dag van September 1999.

J. F. BLOCK

Minister van Vervoer

BYLAE

1. Vanaf Hoofpad 778 op die Eiendom 105, Pypklip, tot by Ondergeskikte Pad 1 op die eiendom 162/4, 'n afstand van ongeveer 20,5 km.
2. Vanaf Hoofpad 778 op die Eiendom 106/2 tot by 'n punt op die Eiendom 130/10, 'n afstand van ongeveer 12,5 km.

GENERAL NOTICES • ALGEMENE KENNISGEWINGS

NOTICE 11 OF 2000

APPLICATIONS FOR PUBLIC ROAD CARRIER PERMITS

Address to which representations must be submitted: The Secretary, Local Road Transportation Board, Private Bag X5019, Kimberley, 8300, and the respective applicant.

Full particulars in respect of each application are open to inspection at the Local Road Transportation Boards Office, New Public Offices, c/o Knight and Stead Streets, 9th Floor, Room 9.11, Kimberley, 8301.

KENNISGEWING 11 VAN 2000

AANSOEKE OM OPENBARE PADVERVOERPERMITTE

Adres waarheen vertoë gerig moet word: Die Sekretaris, Plaaslike Padvervoerraad, Privaatsak X5019, Kimberley, 8300, en die betrokke Applikant.

Volle besonderhede ten opsigte van elke aansoek lê ter insae by die Plaaslike Padvervoerraad se Kantoor, Nuwe Publieke Kantore, h/v Knight- en Steadstraat, 9de Vloer, Kamer 9.11, Kimberley, 8301.

OP.309893. (2) Sunnysdale Trust KC ID No IT9748. (3) District: Herbert. Postal address: P O Box 1, Salt Lane, Salt Lane, 8731. (4) New application - BFF 055 NC. (5) 1 x 65 passengers. (6) The conveyance of persons on a particular bus route. (7) *Authority:* From Salt Lake over the shortest direct route to Douglas and return to Salt Lake daily. *Time table:* Depart: Salt Lake - 06H00. Depart: Douglas - 13H00. *Tariffs:* R10,00 per passenger return.

OP.309910. (2) Ncazelo MA ID No 3911155309086. (3) Distrik: Postmasburg. Posadres: Posbus 420, Postmasburg, Postmasburg, 8420. (4) Wysiging van tydtafel en tariewe/CEV5826. (5) 1 x 25 passasiers. (6) Die vervoer van persone oor 'n bepaalde busroete. (7) *Magtiging: Bestaande magting - Roete 2:* Vanaf Finchamstraat, Boichoko, Postmasburg langs die volgende strate met busstoppe in die genoemde strate: Motlaetshabastraat, Molelestraat, Bothastraat, Boschstraat, Bidistraat, Jokastraat en Peterstraat en weer op in Motlaetshabastraat tot in Postmasburg Dorp en terug na Finchamstraat, Boichoko, Postmasburg oor dieselfde roete. *Tydfafel:* Elke dag van die week vanaf 05H30 al om die half uur tot 19H00. *Tariewe:* R1,00 (een rand) per persoon per enkelrit. *Gewysigde magtiging: Roete 2:* Vanaf Finchamstraat, Boichoko, Postmasburg langs die volgende strate met busstoppe in die genoemde strate: Motlaetshabastraat, Molelestraat, Bothastraat, Boschstraat, Bidistraat, Jokastraat en Peterstraat en weer op in Motlaetshabastraat tot in Postmasburg Dorp en terug na Finchamstraat, Boichoko, Postmasburg oor dieselfde roete. *Tydfafel:* Soos en wanneer benodig. *Tariewe:* 70c per persoon per enkelrit.

OP.309914. (2) Siyo MH ID No 5304015253082. (3) Distrik: Hartswater. Posadres: Posbus 229, Pampierstad, Pampierstad, 8560. (4) Vermeerdering van sitplekruimtes. (5) 1 x 14 passasiers. (6) Vervoer van taxi passasiers. (7) *Magtiging:* Vanaf goedgekeurde taxi staanplek te Hartswater oor die korste direkte roete. *Onderworpe aan die volgende voorwaardes:* (a) Die voertuig moet in die naam van die applikant geregistreer wees. (b) Die houer van hierdie permit word belet om 'n ooreenkoms aan te gaan waarkragtens enige ander party gemagtig word om eie gewin padvervoer te onderneem kragtens magting verleen deur hierdie permit.

OP.309916. (2) Smuts M ID No 57088. (3) District: Kimberley. Postal address: P O Box 34103, Faunasig, Bloemfontein, 9255. (4) New application - BFM 783 NC. (5) 1 x 15 passengers. (6) The conveyance of taxi passengers. (7) *Authority:* From Galsheve, Kimberley to Town Kimberley and return to Galsheve, Kimberley.

OP.309017. (2) Mgavu M ID No 4005035760081. Posadres: Bekebekestraat 12, Pabalello, Upington, 8800. (4) Oordrag van permit/VTG aangekoop te word, Permit No. 300160/4 van Kella J (15 x passasiers, distrik: Gordonia). (7) *Magtiging* soos in laasgenoemde permit(te).

NOTICE 12 OF 2000

CANCELLATION OF RESTRICTIVE CONDITIONS

Notice is hereby given in terms of section 3(2)(b) of the Less Formal Township Establishment Act, 1991 (Act 113 of 1991) that the Premier cancelled the under-mentioned restrictions or conditions which are registered against the title deed of the undermentioned property for which a town register has not yet been opened.

The documents are open to inspection at Room 93, J.S. du Plooy Building, 9 Cecil Sussman Road, Kimberley.

Township	Location	Property description	Title deed	Condition(s)
Kuyasa (General Plan) (432/1996)	Colesberg	Erf 1718, Kuyasa	SCT No. T102743/1999	(a) A.B.C.D. and E (b) A.B.C.D.E.H. and I.

KENNISGEWING 12 VAN 2000

ROJERING VAN BEPERKENDE VOORWAARDES

Kennis geskied hiermee ingevolge artikel 3(2)(b) van die Wet op Minder Formele Dorpstigting, 1991 (Wet 113 van 1991) dat die Premier die onderstaande beperkings of voorwaardes wat teen die titelakte van die ondervermelde eiendom geregistreer is en waarvoor 'n dorpregister nog nie geopen is nie rojeer.

Die stukke lê ter insae by Kamer 93, J.S. Du Plooy Gebou, Cecil Sussmanweg 9, Kimberley.

Dorpsgebied	Ligging	Eiendoms- beskrywing	Titelakte	Voorwaarde(s)
Kuyasa (Algemene Plan) (432/1996)	Colesberg	Erf 1718, Kuyasa	SVT No. T102743/1999	(a) A.B.C.D. en E (b) A.B.C.D.E.H. en l.

MUNICIPAL NOTICE • MUNISIPALE KENNISGEWING

MUNICIPAL NOTICE 15

KATHU MUNICIPALITY

NOTICE No. 01/2000

PROPOSED REZONING AND SUBDIVISIONING OF A PORTION OF THE REMAINDER OF SIMS 462

The Town Council of Kathu intends to apply on behalf of Iscor for—

- (i) the rezoning of a Portion of the remainder of Sims 462 in terms of Section 16 of Ordinance 15 of 1985 (Land Use Planning Ordinance), to subdividing area;
- (ii) the subdividing of the involved area in terms of section 24 of Ordinance 15 of 1985, as indicated on a map which is available at the Municipal Offices.

The Map of the subdividing area-, the subdividing plan- and the proposed zonings is available from Monday to Friday from 07:30 to 16:30 at the Town Clerk at the Municipal Offices, Kathu. Objections in writing, if any against the proposed rezoning and subdividing must reach the undersigned not later than 17 March 2000.

P. M. HENNIG, Town Clerk

Civic Centre, P.O. Box 1001, Kathu, 8446

(Date: 2000-02-25)

(File: 17/3/1/1)

MUNISIPALE KENNISGEWING 15

KATHU MUNISIPALITEIT

KENNISGEWING No. 01/2000

VOORGESTELDE HERSONERING EN ONDERVERDELING VAN 'N GEDEELTE VAN DIE RESTANT VAN SIMS 462

Die Stadsraad van Kathu is van voorneme om namens Iscor aanoek te doen:

- (i) om ingevolge Artikel 16 van Ordonnansie 15 van 1985 (Ordonnansie op Grondgebruikbeplanning), 'n Gedeelte van die Restant van Sims 462 te hersoneer na onderverdelingsgebied;
- (ii) om ingevolge Artikel 24 van Ordonnansie 15 van 1985 die betrokke onderverdelingsgebied te onderverdeel soos aangedui word op 'n plan wat ter insae by die Munisipale kantore beskikbaar is.

Die plan waarop die onderverdelingsgebied, die onderverdelingsplan en voorgestelde sonerings aangetoon word is van Maandag tot Vrydag tussen 07:30 en 16:30 by die Stadsklerk by die Munisipale kantore van Kathu ter insae beskikbaar. Skriftelike besware, indien enige teen die beoogde hersonering en onderverdeling moet die Stadsklerk van Kathu nie later as 17 Maart 2000 bereik nie.

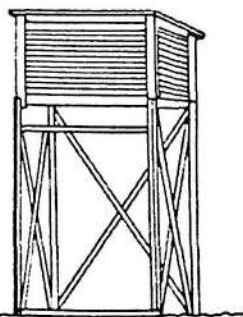

P. M. HENNIG, Stadsklerk

Burgersentrum, Posbus 1001, Kathu, 8446

(Datum: 2000-02-25)

(Lêer: 17/3/1/1)

SA WEATHER BUREAU SA WEERBURO



WEATHER SERVICES WEERDIENSTE

