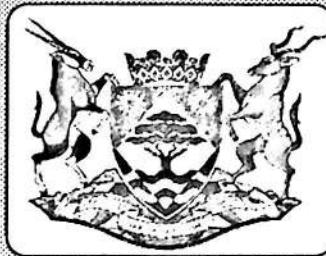


PROVINCE OF THE NORTHERN CAPE

PROFENSI YA KAPA-BOKONE



DIE PROVINSIE NOORD-KAAP

IPHONDO LOMNTLA-KAPA

EXTRAORDINARY • BUITENGEWONE

**Provincial Gazette
Kasete ya Profensi**

**iGazethi YePhondo
Provinsiale Koerant**

Selling Price • Verkoopprys: R1,50
Other countries • Buitelands: R1,95


Vol. 6

KIMBERLEY, 22 NOVEMBER 1999

No. 423

Johannesburg Bar Library

We all have the power to prevent AIDS



Prevention is the cure

**AIDS
HELPUNE**

0800 012 322

DEPARTMENT OF HEALTH

GENERAL NOTICE ALGEMENE KENNISGEWING

NOTICE 77 OF 1999

MUNICIPAL DEMARCATION BOARD NOTICE IN TERMS OF SECTION 21 OF THE MUNICIPAL DEMARCATION ACT, 1998

In terms of section 21 of the Municipal Demarcation Act, 1998 (Act No.27 of 1998) the Municipal Demarcation Board, has determined the municipal boundaries of all category A (metropolitan) and all category C (district) municipalities in the territory of the Republic as reflected in the maps appearing in the schedule to this notice.

Any person aggrieved by the determination may submit objections in writing to the Board. Objections must reach the Board before or on 31 January 2000 and must be addressed to:

The Municipal Demarcation Board
Private Bag X28
Hatfield
0028

Fax: 012-3422480

E-mail: msmdb@mweb.co.za

More information can be obtained from internet: www.demarcation.org.za or by calling 0800-111-006 or from Dataworld (Pty) Ltd in Durban. Fax:031- 3036395 or e-mail: mdb@dataworld.co.za.

Notice No. 60 of 1999 published in Provincial Gazette No. 415 of 6 October 1999 is hereby withdrawn.

SCHEDULE

- Map 1 – Map of the Republic showing the boundaries of the Metropolitan and District Municipalities
- Map 2 – Map of the Northern Cape showing boundaries of the District Municipalities
- Map 3 – Map showing the boundary of District Municipality DC 6
- Map 4 – Map showing the boundary of District Municipality DC 7
- Map 5 – Map showing the boundary of District Municipality DC 8
- Map 6 – Map showing the boundary of District Municipality DC 9
- Map 7 – Map showing the boundary of District Municipality CBDC 1a
- Map 8 – Map showing the boundary of District Municipality CBDC 1b
- Map 9 – Map showing the boundary of District Municipality CBDC 7

KENNISGEWING 77 VAN 1999

**MUNISIPALE AFBAKENINGSRAAD
KENNISGEWING INGEVOLGE ARTIKEL 21 VAN DIE WET OP PLAASLIKE
REGERING: MUNISIPALE AFBAKENING, 1998**

Ingevolge artikel 21 van die Wet op Plaaslike Regering: Munisipale Afbakening, 1998 (Wet No. 27 van 1998) het die Munisipale Afbakeningsraad die munisipale grense van alle kategorie A (Metropolitaanse-) en alle kategorie C (Distriks-) munisipaliteite in die Republiek, bepaal soos aangedui in die skedule.

Enige persoon wat deur 'n bepaling van 'n munisipale grens verontreg voel, kan skriftelike besware aan die Raad voorlê. Besware moet die Raad voor of op 31 Januarie 2000 bereik en moet gerig word aan:

Die Munisipale Afbakeningsraad
Privaatsak X28
HATFIELD
0028

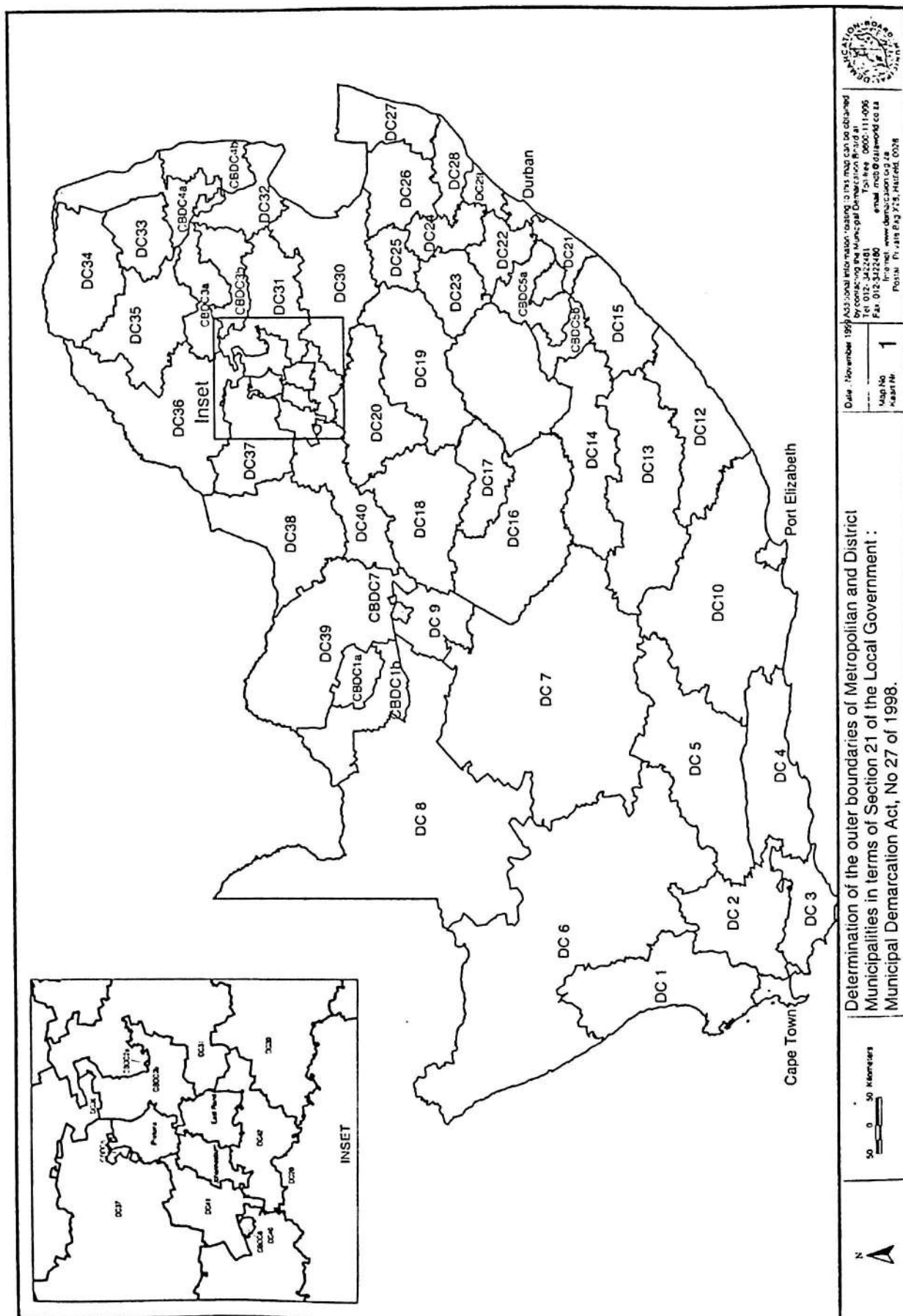
Faks: 012-3422480
E-pos: msmdb@mweb.co.za

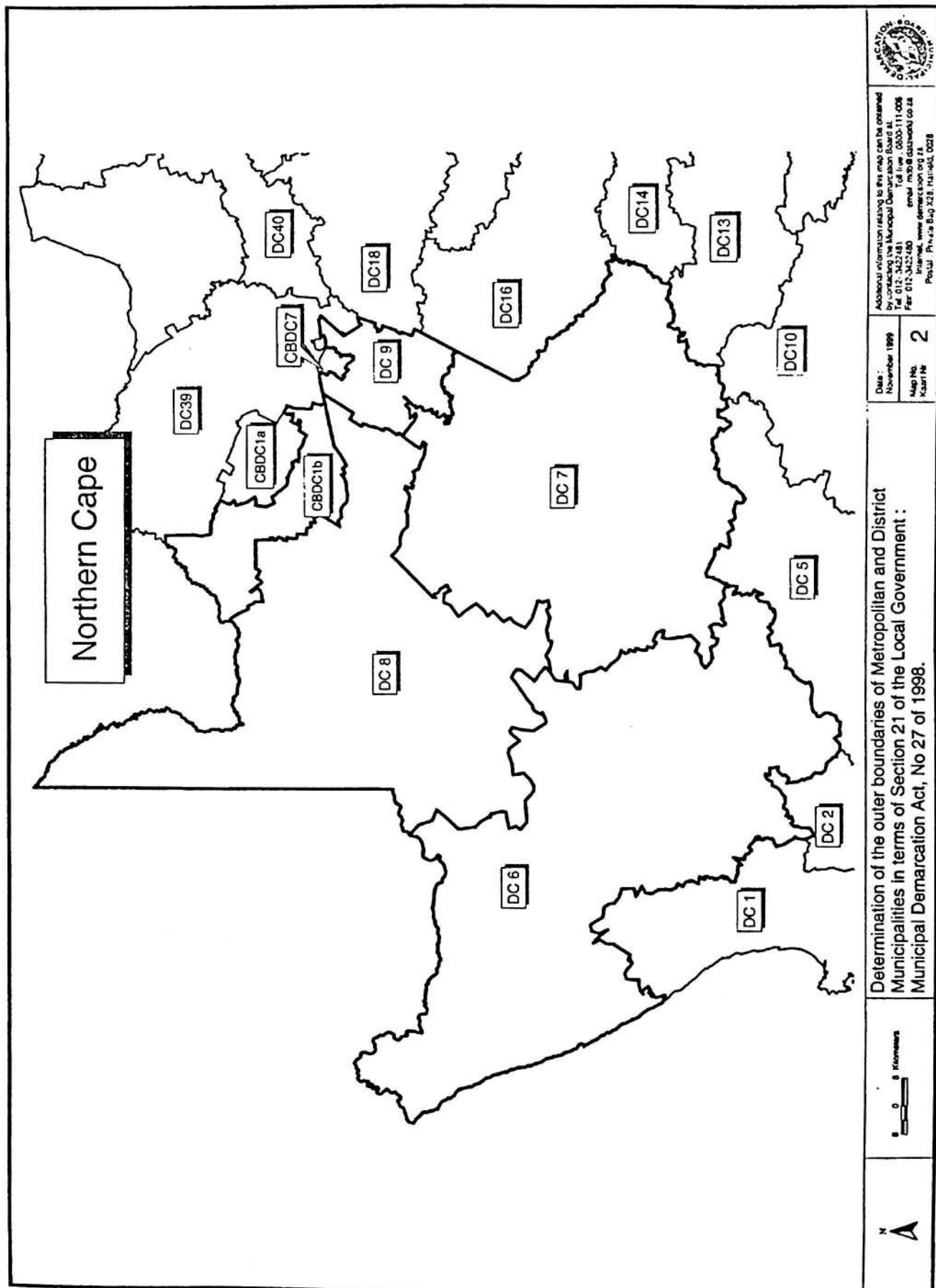
Meer inligting kan verkry word vanaf internet: www.demarcation.org.za of deur 0800-111-006 te skakel of vanaf Dataworld (Pty) Ltd in Durban: Faks: 031-3036395 of E-pos: mdb@dataworld.co.za

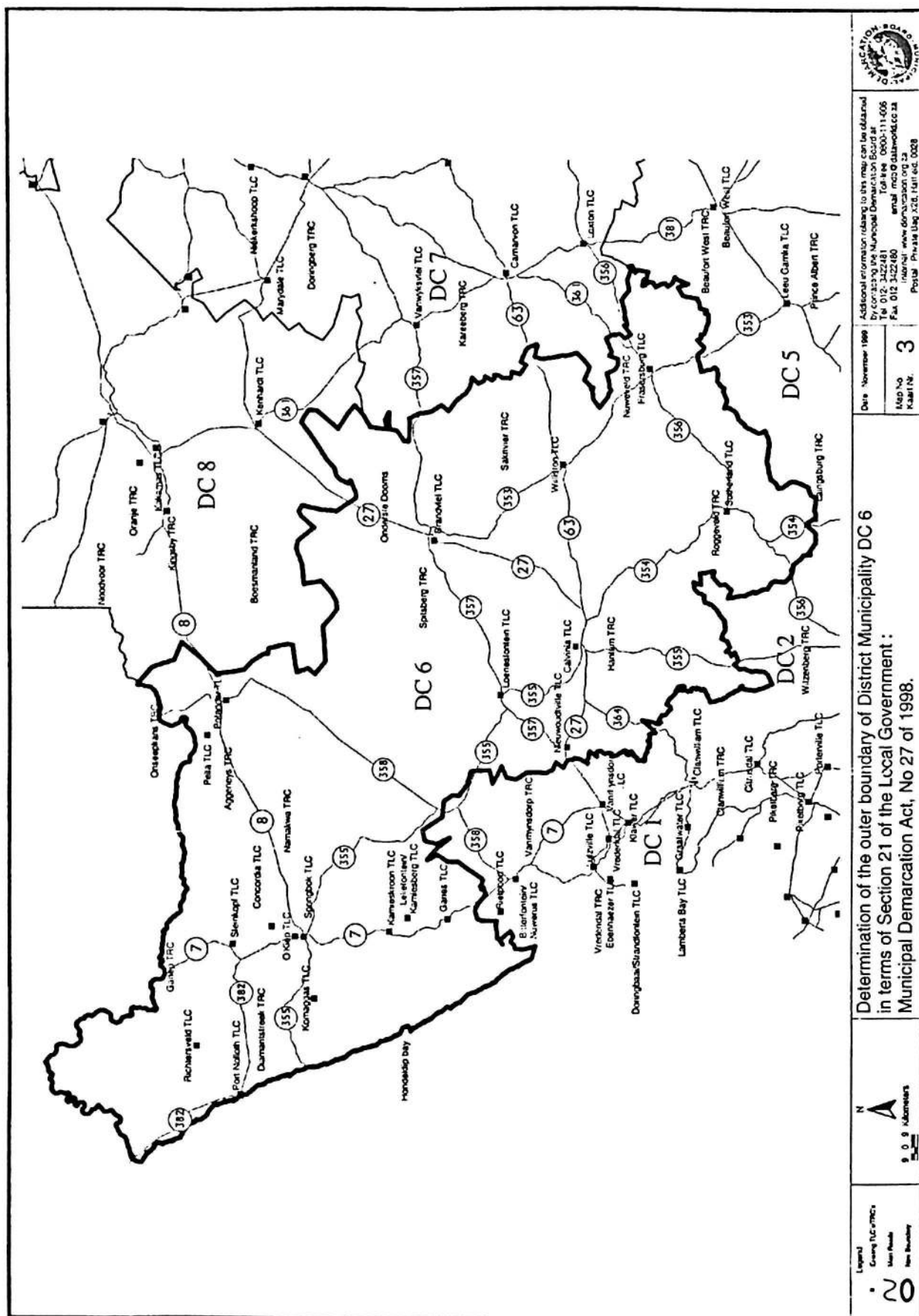
Kennisgewing Nr. 60 van 1999 gepubliseer in Provinsiale Koerant Nr. 415 van 6 Oktober 1999 word hiermee teruggetrek.

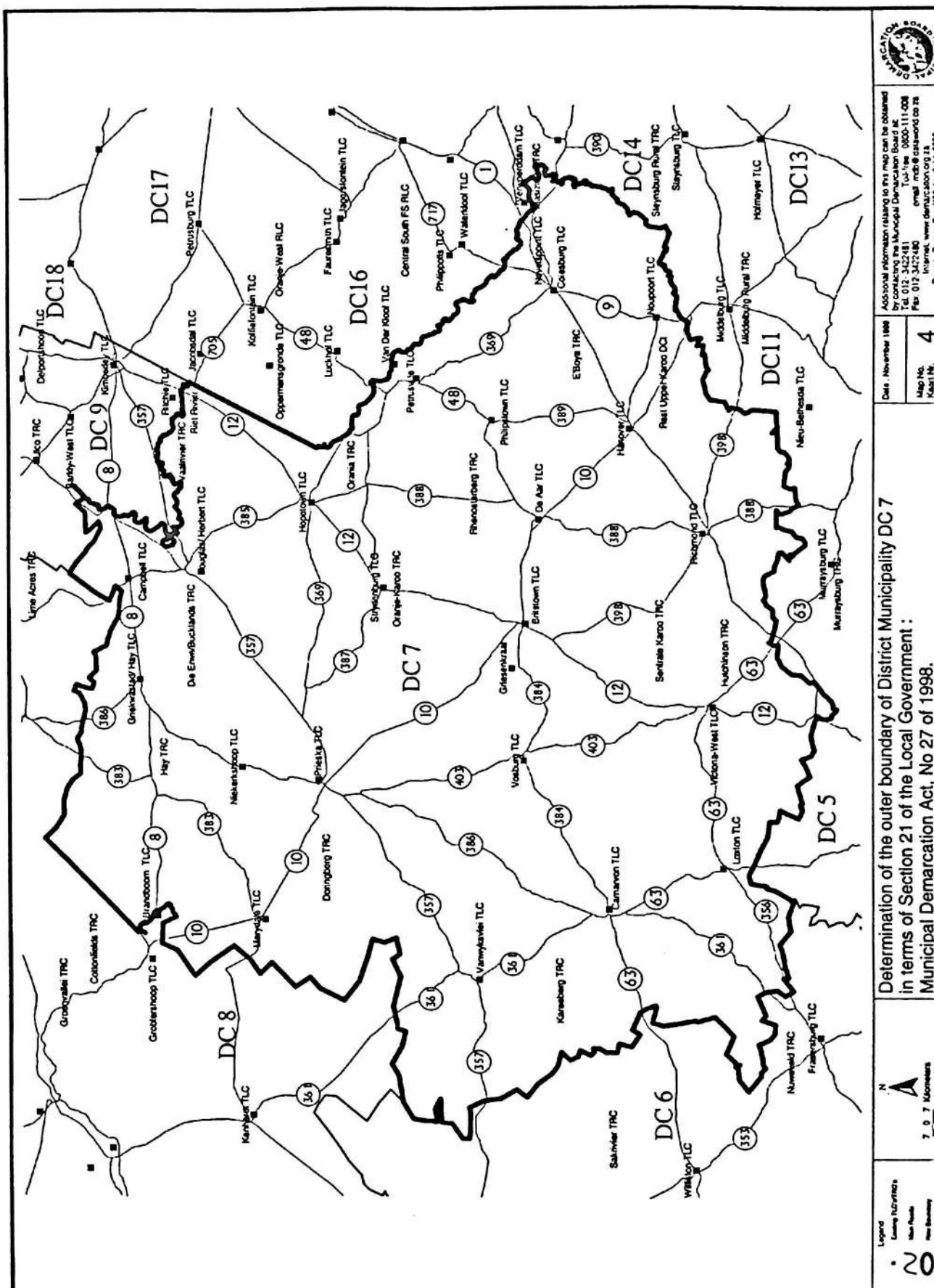
SKEDULE

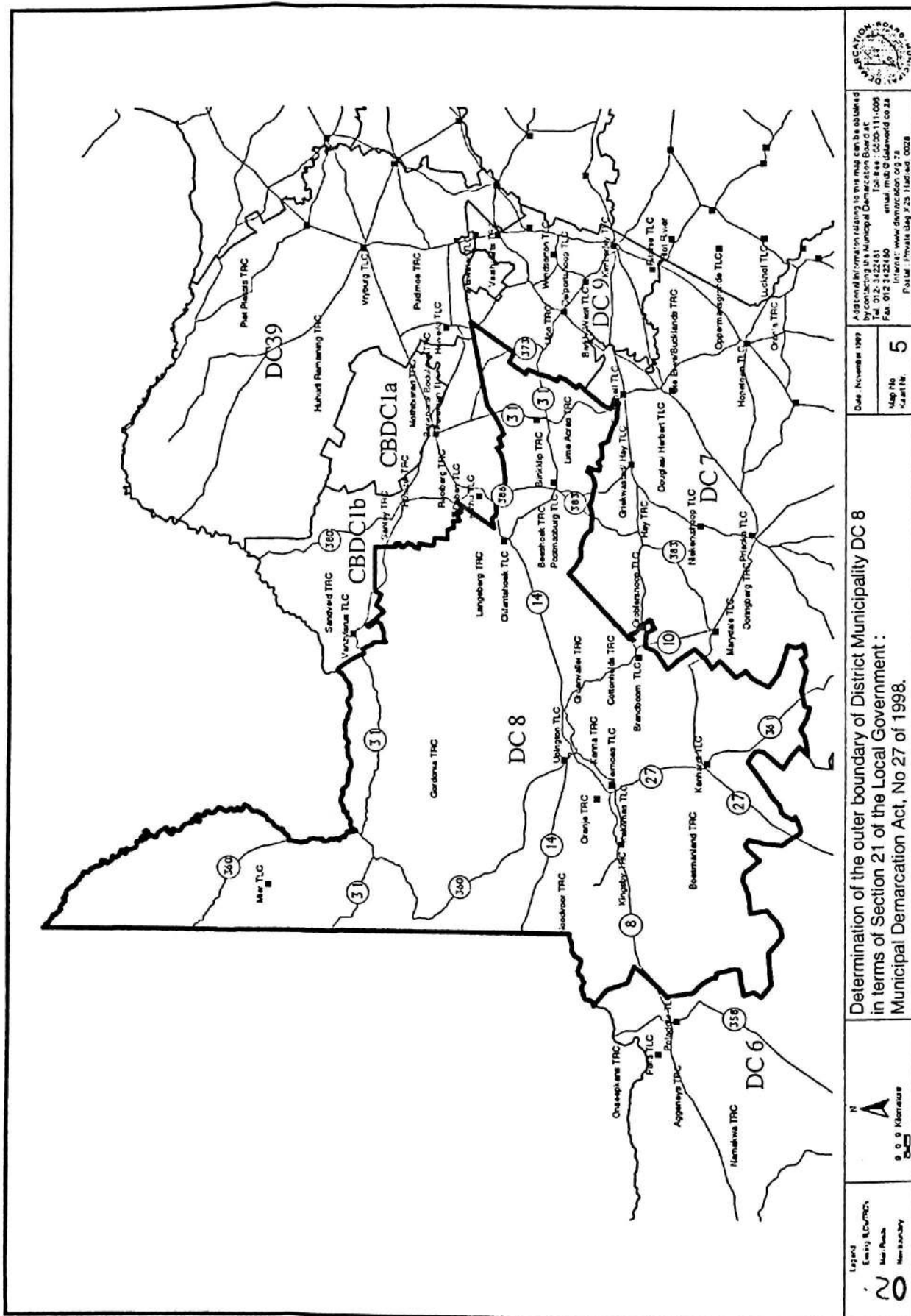
- Kaart 1 – Kaart van die Republiek met die grense van Metropolitaanse- en Distriks munisipaliteite
- Kaart 2 – Kaart van die Noord-Kaap Provinsie met die grense van die metropolitaanse- en distriksmunisipaliteite
- Kaart 3 – Kaart met die grense van Distriksmunisipaliteit DC 6
- Kaart 4 – Kaart met die grense van Distriksmunisipaliteit DC 7
- Kaart 5 – Kaart met die grense van Distriksmunisipaliteit DC 8
- Kaart 6 – Kaart met die grense van Distriksmunisipaliteit DC 9
- Kaart 7 – Kaart met die grense van Distriksmunisipaliteit CBDC 1b
- Kaart 8 – Kaart met die grense van Distriksmunisipaliteit CBDC 1a
- Kaart 9 – Kaart met die grense van Distriksmunisipaliteit CBDC 7

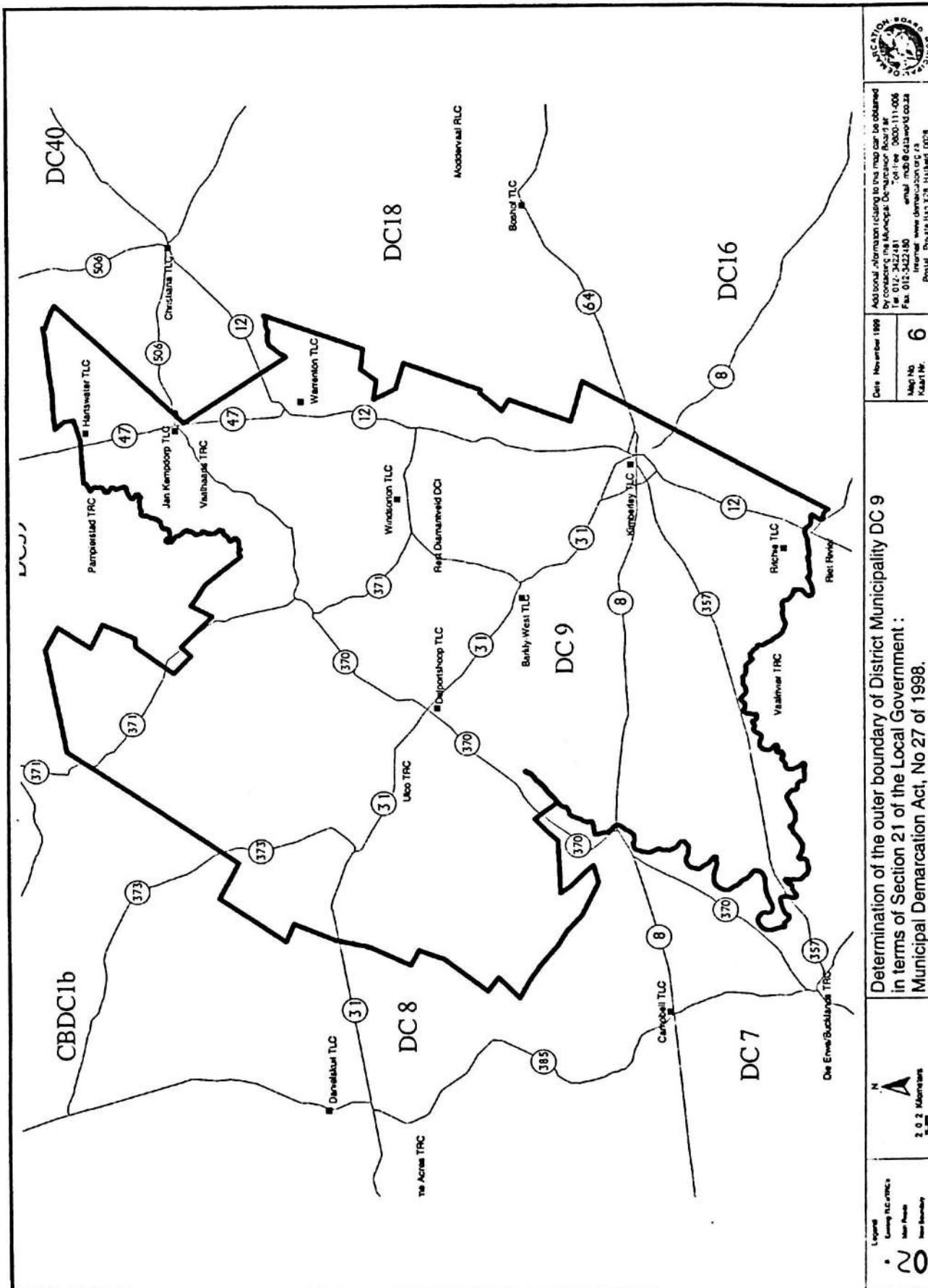


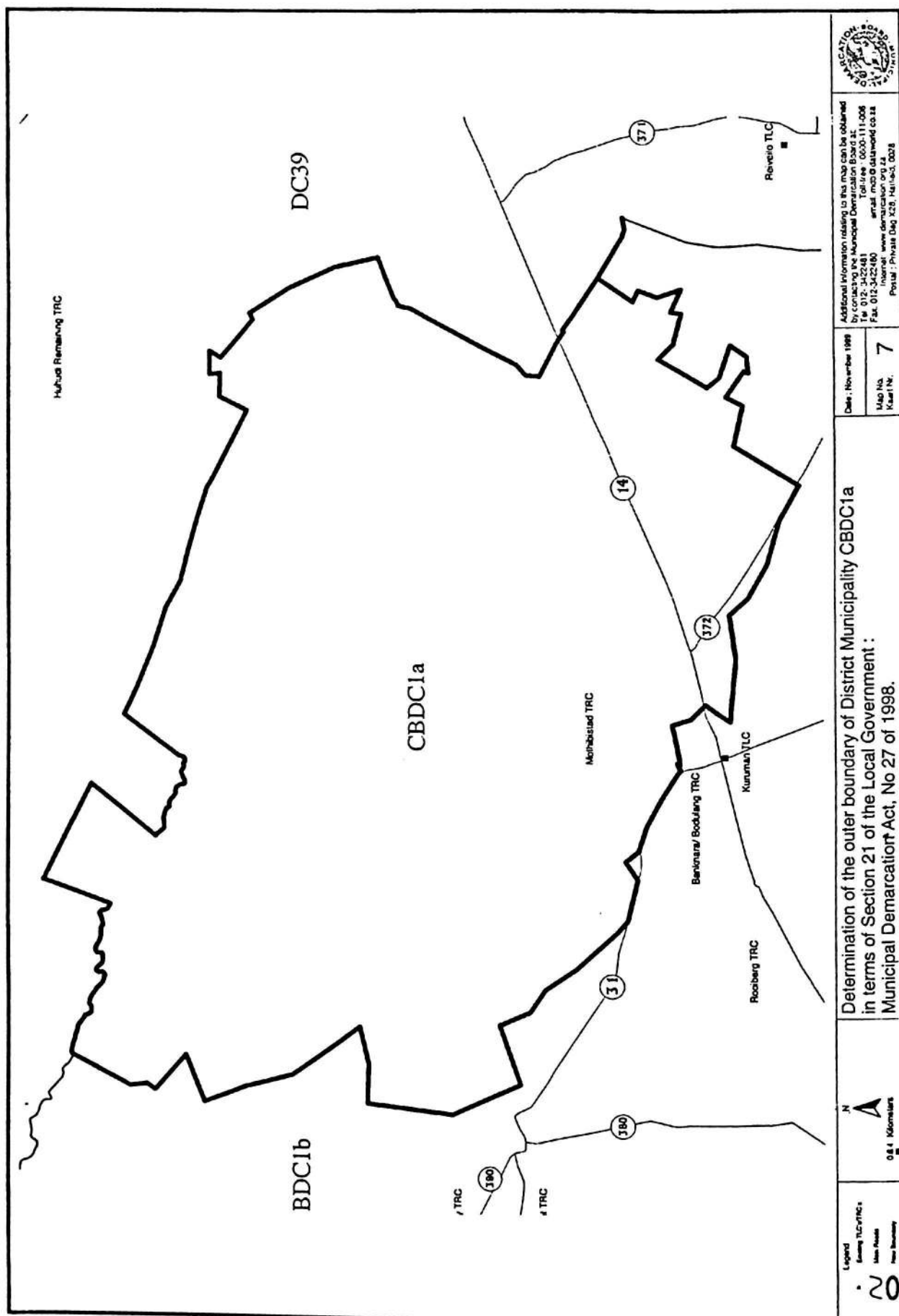


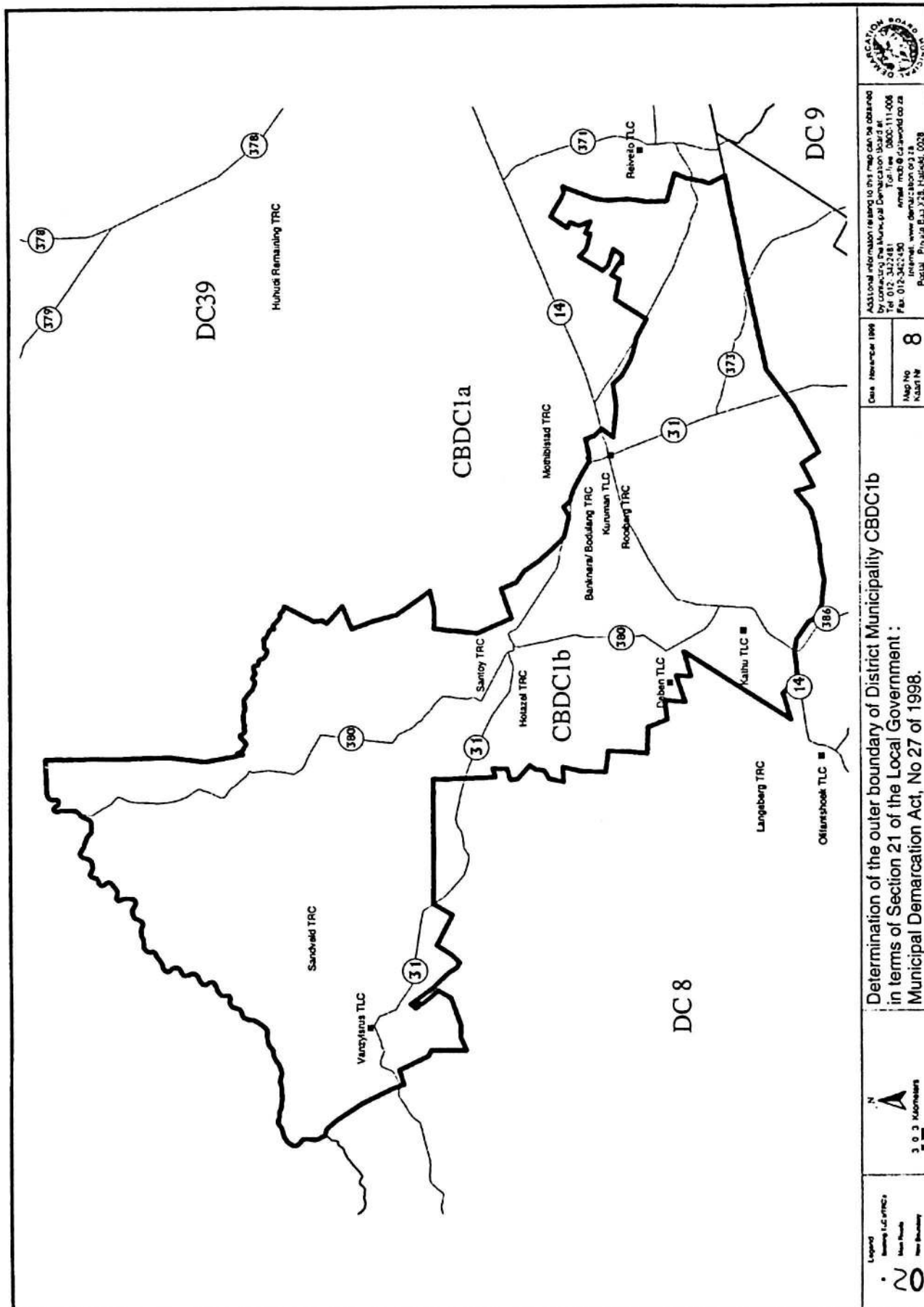


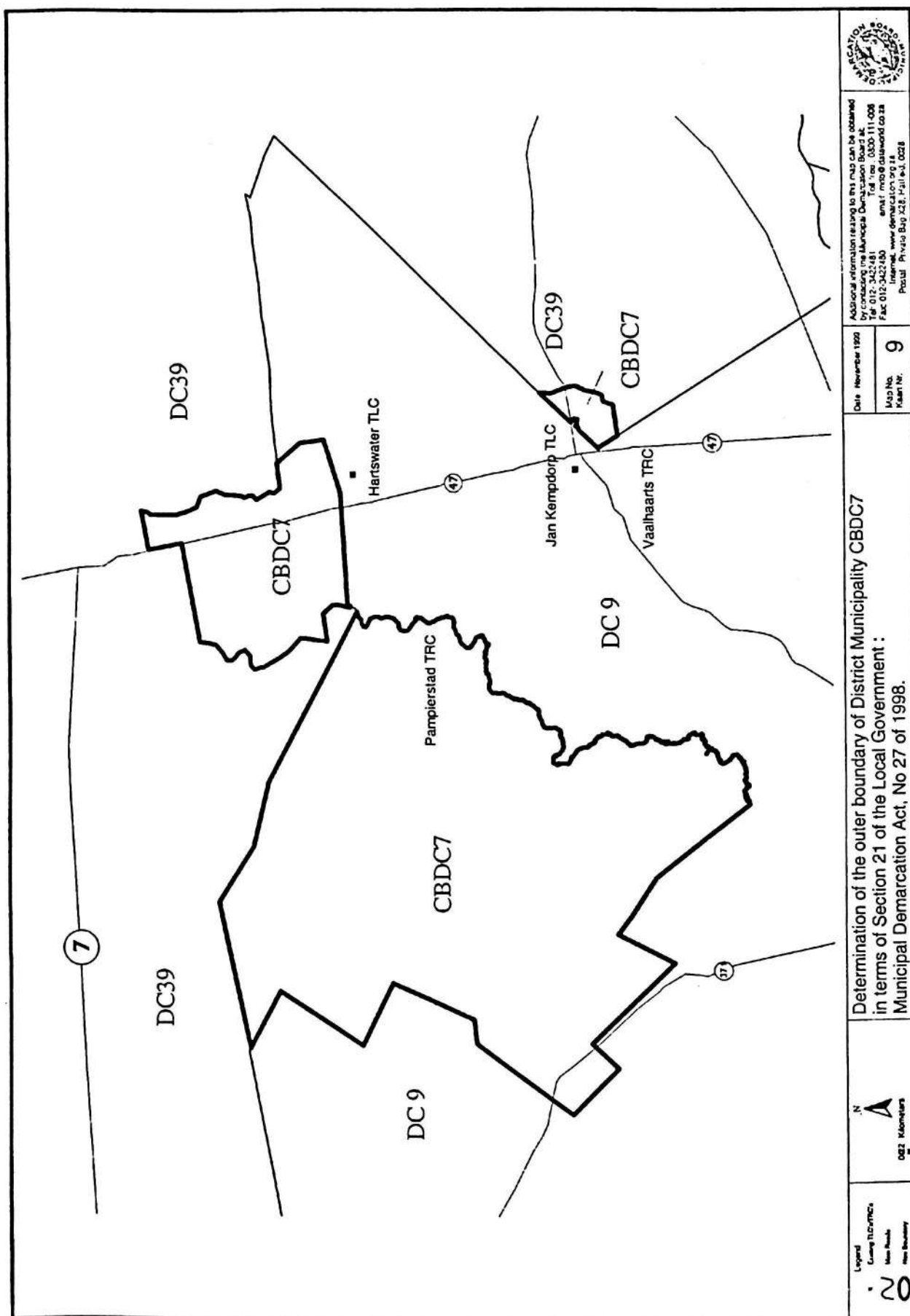












CONTENTS • INHOUD

No.		Page No.	Gazette No.
GENERAL NOTICE • ALGEMENE KENNISGEWING			
77	Municipal Demarcation Act (27/1998): Municipal Demarcation Board: Notice in terms of section 21	2	423
77	Wet op Plaaslike Regering (27/1998): Munisipale Afbakeningsraad: Kennisgewing ingevolge artikel 21	3	423

Printed by and obtainable from the Government Printer, Bosman Street, Private Bag X85, Pretoria, 0001. Tel: (012) 334-4507, 334-4511, 334-4509, 334-4515
Also available at the **Provincial Legislature: Northern Cape**, Private Bag X5066, Provincial Building, Chapel Street, Kimberley, 8300.

Tel. (direct line): (053) 830-9041 or (053) 830-9222. Fax: (053) 833-1605

Gedruk deur en verkrygbaar by die Staatsdrukker, Bosmanstraat, Privaat Sak X85, Pretoria, 0001. Tel: (012) 334-4507, 334-4511, 334-4509, 334-4515

Ook verkrygbaar by die **Provinsiale Wetgewer: Noord-Kaap**, Privaat Sak X5066, Provinsiale Gebou, Chapelstraat, Kimberley, 8300.

Tel. (direkte lyn): (053) 830-9041 or (053) 830-9222. Faks: (053) 833-1605