

THE PROVINCE OF NORTHERN CAPE
DIE PROVINSIE NOORD-KAAP

Provincial Gazette Provinsiale Koerant

(Registered as a newspaper) • (As 'n nuusblad geregistreer)

Selling price • Verkoopprys: **R1,50**
Other countries • Buitelands: **R1,95**

Vol. 5

KIMBERLEY, 17 AUGUST
AUGUSTUS 1998

No. 333

Which includes / Waarby ingesluit is—



Johannesburg Bar Library

PROCLAMATIONS

PROKLAMASIES

PREMIER'S NOTICES

PREMIERSKENNISGEWINGS

OFFICIAL NOTICES

OFFISIËLE KENNISGEWINGS

GENERAL NOTICES

ALGEMENE KENNISGEWINGS



MUNICIPAL NOTICES

MUNISIPALE KENNISGEWINGS

TENDERS

TENDERS

PROCLAMATIONS • PROKLAMASIES

PROCLAMATION

No. 9, 1998

NORTHERN CAPE PROVINCE

BO-KAROO DISTRICT COUNCIL: DIVERSION OF MINOR ROAD 47P AND DIVERSION OF A PORTION OF TRUNK ROAD 69

Under Section 3 of the Roads Ordinance, 1976 (Ordinance 19 of 1976), I hereby declare that:

1. Minor Road 47P within Bo-Karoo District Council area, as indicated by means of an unbroken blue line marked AB on plan RLP 3/1997, shall be diverted along the location and route as described in Schedule 1 and indicated by means of a broken blue line marked AC on said plan RLP 3/1997 which is filed in the offices of the Chief Director: Department of Transport, 22 Fabricia Road, Kimberley and the Bo-Karoo District Council, Culvert Road, De Aar and

2. the portion of Trunk Road 69 within Bo-Karoo District Council area, as indicated by means of an unbroken red line marked AC shall be diverted along the location and route as described in Schedule 2 and indicated by means of a broken red line marked ABC on said plan RLP 3/1997 which is filed in the offices of the Chief Director: Department of Transport, 22 Fabricia Road, Kimberley and the Bo-Karoo District Council, Culvert Road, De Aar.

Dated at Kimberley on this 13th day of July 1998.

PROF. J. J. HENNING

Minister of Transport

SCHEDULE

1. The portion of Trunk Road 69, from Minor Road 47P on the property Remainder 24 Kransfontein to Divisional Road 3024 on the property 30 Stofbakkies Public Outspan: a Distance of about 15 km (AB \pm 6km).

2. Minor Road 47P and the portion of Divisional Road 3024, from Trunk Road 69 on the property of Remainder 24 Kransfontein to the said Trunk Road 69 on the property 30 Stofbakkies Public Outspan: a distance of about 26 km (AC \pm 15km).

PROKLAMASIE

No. 9, 1998

PROVINSIE NOORD-KAAP

BO- KAROO DISTRIKSRAAD: VERLEGGING VAN ONDERGESKIKTE PAD 47P EN VERLEGGING VAN 'N GEDEELTE VAN GROOTPAD 69

Kragtens artikel 3 van die Ordonnansie op Paaie, 1976 (Ordonnansie 19 van 1976), verklaar ek dat:

1. Ondergeskikte Pad 47P binne die gebied van Bo-Kaap Distriksraad geleë, soos aangedui deur middel van 'n blou lyn gemerk AB op plan RLP 3/1997, verlê is langs die roete en ligging soos in Bylae 1 beskrywe is en aangedui is deur middel van 'n gebroke blou lyn gemerk AC op genoemde plan RLP 3/1997, wat in die kantore van die Hoofdirekteur: Departement van Vervoer, Fabriaciaweg 22, Kimberley en Bo-Karoo Distriksraad, Culvertweg, De Aar geliasseer is.

2. die gedeelte van Grootpad 69 binne die gebied van Bo-Karoo Distriksraad geleë, soos aangedui deur middel van 'n ongebroke rooi lyn gemerk AC, verlê is langs die roete en ligging soos in die Bylae 2 beskrywe en aangedui is deur middel van 'n gebroke rooi lyn gemerk ABC op genoemde plan RLP 3/1997, wat in die kantoor van die Hoofdirekteur: Departement van Vervoer, Fabriaciaweg 22, Kimberley en Bo-Karoo Distriksraad, Culvertweg, De Aar geliasseer is.

Gedateer te Kimberley op hede die 13de dag van Julie 1998.

PROF. J. J. HENNING

Minister van Vervoer

BYLAE

1. Die gedeelte van Grootpad 69, vanaf Ondergeskikte Pad 47P op die eiendom Restant 24 Kransfontein tot by sy aansluiting met Afdelingspad 3024 op die eiendom. 30 Stofbakkies Openbare Uitspanning: 'n afstand van ongeveer 15 km (AB = ± 6 km).

2. Ondergeskikte Pad 47P en die gedeelte van Afdelingspad 3024, vanaf Grootpad 69 op die eiendom Restant 24 Kransfontein tot by sy gemelde Grootpad 69 op die eiendom 30 van Stofbakkies Openbare Uitspanning. 'n afstand van ongeveer 26 km (AC = ± 15 km).

PROCLAMATION

No. 10, 1998

NORTHERN CAPE PROVINCE

DEPARTMENT OF HOUSING AND LOCAL GOVERNMENT

LOCAL GOVERNMENT TRANSITION ACT SECOND AMENDMENT ACT, 1996 (ACT No. 97 OF 1996)

By virtue of the power vested in me by Section 10N (4) (a) of the Local Government Transition Act Second Amendment Act, 1996 (Act No. 97 of 1996), I hereby repeal Proclamation No. 54 of 1994 as promulgated in The Province of the Cape of Good Hope *Official Gazette* dated 6 May 1994, and I hereby make the enactment contained in the Schedule hereto.

This Proclamation comes into operation with effect from the date hereof.

Dated at Kimberley on this 11th day of August 1998.

O. P. DIKGETSI, Member of the Executive Council for Local Government

SCHEDULE

With effect from the date that this Proclamation comes into effect:

A local government body as defined in section 1 of the Local Government Transition Act, 1993 (Act 209 of 1993) as read with section 13 (3) of that Act, or as the case may be, a transitional council as so defined, and the employees of such local government body, may, notwithstanding any other law to the contrary, by means of collective bargaining in terms of the Labour Relations Act, 1995, resolve to be associated with any pension fund or funds, as defined by section 1 of The Income Tax Act, 1962 (Act 58 of 1962), as amended, subject to:

(i) An association with only such pension fund or funds as determined by means of collective bargaining, in terms of the Labour Relations Act, 1995, at divisional level of the South African Local Government Bargaining Council: Provided that all such funds will provide for a compulsory transfer of vested rights between such funds where an employee has carried out his rights under this Proclamation; and

(ii) the local government body shall contribute in respect of all eligible employees in the service of such local government body, the relevant employer's contribution to any pension fund; and

(iii) every pension fund contemplated herein shall be registered in terms of The Pensions Fund Act, 1956 and shall be subject to all the provisions of the said Act.

GENERAL NOTICE • ALGEMENE KENNISGEWING

NOTICE 74 OF 1998

DEPARTMENT OF TRANSPORT

APPLICATIONS FOR PUBLIC ROAD CARRIER PERMITS

Particulars in respect of applications for public road carrier permits (as submitted to the Local Road Transportation Board, Kimberley) indicating firstly, the reference number, and then—

- (a) the name of the applicant;
- (b) the place where the applicant conducts his business or wishes to conduct his business, as well as his postal address;
- (c) the nature of the application;
- (d) the number and type of vehicles, including the carrying capacity or gross vehicle mass of the vehicles involved in the application;

- (e) the nature of the road transportation or proposed road transportation, that is whether it involves persons or goods, or both;
- (f) the points between or the route or routes along or the area or areas within which the road transportation is conducted or the proposed road transportation is to be conducted,

where any of (a) to (f) are applicable, are published below in terms of section 14 (1) of the Road Transportation Act, 1977 (Act No. 74 of 1977).

In terms of regulation 4 of the Road Transportation Regulations, 1977, written representations supporting or opposing these applications must, within 21 (twenty-one) days from the date of this publication, be lodged by hand with, or dispatched by registered post to the Local Road Transportation Board concerned in quadruplicate, and lodged by hand with, or dispatched by registered post to the applicant at his advertised address [see (b)] in single copy.

Address to which representations must be submitted: The Secretary, Local Road Transportation Board, Private Bag X5019, Kimberley, 8300.

Full particulars in respect of each application are open to inspection at the Local Road Transportation Board's Office, New Public Offices, corner of Knight and Stead Streets, Ninth Floor, Room 9.16, Kimberley, 8301.

KENNISGEWING 74 VAN 1998

DEPARTEMENT VAN VERVOER

AANSOEKE OM OPENBARE PADVERVOERPERMITTE

Besonderhede ten opsigte van aansoeke om openbare padvervoerpermitte (soos ingedien by die Plaaslike Padvervoerraad, Kimberley) met aanduiding van, eerstens die verwysingsnommer, en dan—

- (a) die naam van die aansoeker;
- (b) die plek waar die aansoeker sy besigheid dryf of wil dryf, asook sy posadres;
- (c) die aard van die aansoek
- (d) die getal en tipe voertuie, met inbegrip van die dra vermoë of die bruto voertuigmassa van die voertuie wat by die aansoek betrokke is;
- (e) die aard van die padvervoer of voorgenome padvervoer, dit wil sê of dit persone of goedere, of albei behels;
- (f) die punte waartussen of die roete of roetes waaroor of die gebied of gebiede waarbinne die padvervoer onderneem word of die voorgenome padvervoer onderneem staan te word,

waar enige van (a) tot (g) van toepassing is, word ingevolge artikel 14 (1) van die Wet op Padvervoer, 1977 (Wet No. 74 van 1977), hieronder gepubliseer.

Ingevolge regulasie 4 van die Padvervoerregulasies, 1977, moet skriftelike versoë ter ondersteuning of bestryding van hierdie aansoeke, binne 21 (een-en-twintig) dae vanaf die datum van hierdie publikasie, in viervoud, of per hand ingedien word by of per geregistreerde pos, gestuur word aan die betrokke padvervoerraad en in enkelvoud of per hand ingedien word by of per geregistreerde pos, gestuur word aan die aansoeker by sy gepubliseerde adres [kyk (b)].

Adres waarheen versoë gerig moet word: Die Sekretaris, Plaaslike Padvervoerraad, Privaatsak X5019, Kimberley, 8300.

Volle besonderhede ten opsigte van elke aansoek lê ter insae by die Plaaslike Padvervoerraad se Kantoor, Nuwe Publieke Kantore, hoek van Knight- en Steadstraat, Negende Verdieping, Kamer 9.16, Kimberley, 8301, of by bogenoemde posadres.

OP.306323. (2) Mameja TJ ID No 4904275592086. (3) Distrik: Gordonia Posadres: Posbus 8007, Paballelo, Upington, 8800. (4) Nuwe aansoek/voertuig aangekoop te word. (5) 1 x 15 passasiers. (6) Die vervoer van taxi passasiers. (7) Vanaf Paballelo, Upington na goedgekeurde Taxistaanplek Markstraat, Upington en terug na Paballelo, Upington.

OP.306324. (2) Julius S ID No 5205225033083. (3) Distrik: Gordonia. Posadres: Vegkopstraat 29, Uitbreiding 42, Rosedale, Upington, 8800. (4) Nuwe aansoek/voertuig aangekoop te word. (5) 1 x 15 passasiers. (6) Die vervoer van taxi passasiers. (7) (i) Vanaf Upington na punte geleë binne die Landdrosdistrik van Gordonia en terug na Upington. (ii) Vanaf Upington na Groblershoop, Marydale, Prieska, Britstown, en De Aar en terug na Upington oor dieselfde roete.

OP.306326. (2) Billy OS ID No 3804020295087. (3) Distrik: Kimberley. Posadres: 3178 Matanzimastraat, Vergenoeg, Kimberley, 8301 p/a Haarhoffs, Posbus 163 en 232, Kimberley, 8300. (4) Oordrag van permit - CC 12400. Permit No. 300901/1 van BA Billy. (5) 1 x 15 passasiers. (6) Die vervoer van taxi passasiers. (7) Magtiging soos in bogenoemde permit(te).

OP.306327. (2) Lu J ID No 7812280074080. (3) Distrik: Gordonia. Posadres: Posbus 2434, Upington, Upington, 8800. (4) Bykomende magtiging - CAY 13851. (5) 1 x 15 passasiers. (6) Die vervoer van taxi passasiers. (7) *Bestaande magtiging:* (i) Vanaf woonbuurtes, Keidebees, Middelpas, Oosterville, Blydeveldt, Florapark en die Rand, Upington na HPK. Upington en terug na genoemde woonbuurtes te Upington. (ii) Vanaf Pierre van Rhyneveldt Lughawe, Upington na Dorp, Upington en terug na Pierre van Rhyneveldt Lughawe, Upington. (iii) Vanaf Upington na Keimoes, Kakamas, Pofadder, Springbok, Garies, O'Kiep, van Rhynsdorp, Calvinia, Brandvlei en Kenhardt en terug na Upington. *Onderworpe aan die volgende voorwaardes:* (a) Die voertuig moet in die naam van die applikant geregistreer wees. (b) Die houer van hierdie permit word belet om 'n ooreenkoms aan te gaan waarkragtens enige ander party gemagtig word om vir eie gewin padvervoer te onderneem kragtens magtiging verleen deur hierdie permit. (c) Terwyl in Springbok moet gebruik gemaak word van Jowells Plein Taxi Staanplek, Springbok. *Bykomende magtiging:* Vanaf goedgekeurde munisipale taxi staanplek, Upington na punte binne die munisipale gebied van Upington en terug na goedgekeurde munisipale taxi staanplek, Upington.

OP.306328. (2) Lu J ID No 7812280074080. (3) Distrik: Gordonia. Posadres: Posbus 2434, Upington, Upington, 8800. (4) Oordrag van permit — CAY 36688. Permit No. 300756/1 van DJ Mouton. (5) 1 x 10 passasiers. (6) Die vervoer van taxi passasiers. (7) Magtiging soos in bogenoemde permit(te).

OP.306333. (2) Vries JCC ID No 5410150025084. (3) Distrik: Gordonia. Posadres: Silkaatskopstraat 31, Uitbreiding 42, Upington, 8800. (4) Oordrag van permit — CAY 15319. Permit No. 300565/1 van A Jansen. (5) 1 x 15 passasiers. (6) Die vervoer van taxi passasiers. (7) Magtiging soos in bogenoemde permit(te).

OP.306334. (2) Van Neel BJ ID No 5411225150089. (3) Distrik: Gordonia. Posadres: Bosliefiestraat 69, Rainbow, Upington, 8800. (4) Nuwe aansoek/voertuig aangekoop te word. (5) 1 x 15 passasiers. (6) Die vervoer van taxi passasiers. (7) Vanaf Upington na Sesbrugge, Motaggerscamp, Dyasonsklip, Kanoneiland, Bloemsmond, Geelkop, Currieskamp, Rooisand, Keimoes, Rooikopeiland, Skanskopeiland, Neilersdrift, Kenhardt, Brandvlei, Calvinia, Nieuwoudtville, Van Rhynsdorp, Klawer, Clanwilliam, Citrusdal, Piketberg, Eendekuil, Velddrift, Vredenburg en Saldanabaai en terug oor dieselfde roete na Upington.

OP.306335. (2) Coetzee MJ ID No 6103135090013. (3) Distrik: Namakwaland. Posadres: Posbus 11, Steinkopf, Steinkopf, 8244 p/a Schreuders, Posbus 15, Springbok, 8240. (4) Nuwe aansoek/Voertuig aangekoop te word. (5) 1 x 15 passasiers. (6) Die vervoer van taxi passasiers. (7) Vanaf Brecherweg 17, Steinkopf na punte binne die Landdrosdistrik van Namakwaland en terug na Brecherweg 17, Steinkopf.

OP.306337. (2) Greef G ID No 5810135234083. (3) District: Kimberley. Postal address: 18 Dutch Reformed Street, Greenpoint, Kimberley, 8301. (4) New application/Vehicle to be purchased. (5) 1 x 15 passengers. (6) The conveyance of taxi passengers. (7) From Greenpoint, Kimberley through subway via Beaconsfield, Electra Park, Main road and Du Toitspan Road to the Indian Centre, Kimberley and return to Greenpoint, Kimberley over the same route.

OP.306339. (2) Lebisa S ID 4502085359082. (3) Distrik: Gordonia. Posadres: 487 Bora Crescent, Pabalello, Upington, 8800. (4) Nuwe aansoek/Voertuig aangekoop te word. (5) 1 x 15 passasiers. (6) Die vervoer van taxi passasiers. (7) (i) Vanaf Pabalello Woonbuurt, Upington na dorp, Upington en terug na Pabalello woonbuurt, Upington. (ii) Vanaf Upington na Louisvale en terug na Upington.

OP.306340. (2) Salome A ID No 7405175505084. (3) District: Kimberley. Postal address: 2425 Mpitsang Street, Galeshewe, Kimberley, 8301. (4) New application/Vehicle to be purchased. (5) 1 x 4 passengers. (6) The conveyance of taxi passengers. (7) From 2425 Mpitsang Street, Galeshewe, Kimberley to points within the Municipal Area of Kimberley and return to 2425 Mpitsang Street, Galeshewe, Kimberley.

OP.306341. (2) Vena BK ID No 2508185148087. (3) Distrik: Gordonia. Posadres: Pilaanstraat 122, Pabalello, Upington, 8800. (4) Nuwe aansoek — CAY 17425. (5) 1 x 15 passasiers. (6) Die vervoer van taxi passasiers. (7) Vanaf Pabalello woonbuurt, Upington na goedgekeurde huurmotorstaanplek, Upington en terug na Pabalello woonbuurt, Upington.

OP.306342. (2) Lankalebalela TM ID No 5707030356088. (3) Distrik: Gordonia. Posadres: P O Box 2596, Upington, Upington, 8800. (4) Nuwe aansoek/Voertuig aangekoop te word. (5) 1 x 15 passasiers. (6) Die vervoer van taxi passasiers. (7) Vanaf Pabalello woonbuurt, Upington na goedgekeurde munisipale taxi staanplek, Upington en terug na Pabalello woonbuurt, Upington.

OP.306343. (2) Meas AJ ID No 5009255060010. (3) Distrik: Kimberley. Posadres: Posbus 963, Kimberley, 8300. (4) Nuwe aansoek/Voertuig aangekoop te word. (5) 1 x 15 passasiers. (6) Die vervoer van taxi passasiers. (7) (i) Vanaf Greenpoint, Kimberley na Indiërsentrum, Kimberley en terug na Greenpoint, Kimberley. (ii) Vanaf Greenpoint, Kimberley na stasie, Kimberley en terug na Greenpoint, Kimberley.

OP.306344. (2) Stafford IJ ID No 5301225083085. (3) Distrik: Kimberley. Posadres: Stamperstraat 7148, Vergenoeg, Kimberley, 8301. (4) Oordrag van permit/Vtg aangekoop te word. Permit No. 300070/1 van SK Tsimakwane. (5) 1 x 15 passasiers. (6) Die vervoer van taxi passasiers. (7) Magtiging soos in bogenoemde permit(te).

OP.306345. (2) Maruping PO ID No 6808255817082. (3) District: Postmasburg Postal address: 7170 Stamper Street, P O Mankurwane, Kimberley, 8345. (4) New application — CC 16801. (5) 1 x 4 passengers. (6) The conveyance of taxi passengers. (7) (i) From Lime Acres/Daniëlskuil to Kimberley and return to Lime Acres/Daniëlskuil. On condition that no passengers destined for Barkly West be picked up at Kimberley or any point between Kimberley and Barkly West and set down at Barkly West and no passengers destined for Kimberley be picked up at Barkly West or any point between Barkly West and Kimberley and set down at Kimberley. (ii) From Lime Acres/Daniëlskuil over the shortest direct route to Kuruman and return to Lime Acres/Daniëlskuil over the shortest direct route. Subject to the following conditions: (a) The vehicle must be registered in the name of the permit holder. (b) The holder of this permit is prohibited from entering into any agreement whereby another party is permitted to undertake road transportation for own gain under authority of this permit.

OP.306346. (2) Manhe PT ID No 7010255719082. (3) Distrik: Kuruman Posadres: Posbus 1644, Kuruman, Kuruman, 8460. (4) Bykomende magtiging — CJF 203 NW. (5) 1 x 15 passasiers. (6) Die vervoer van taxi passasiers. (7) Bestaande magtiging: Vanaf Kuruman taxi staanplek draai af in Hotazel pad en gaan voort na Batlharos en terug na Kuruman taxi staanplek oor die kortste direkte roete. Onderworpe aan die volgende voorwaardes: (a) Die voertuig moet in die naam van die Applikant geregistreer wees. (b) Die houer van hierdie permit word belet om 'n ooreenkoms aan te gaan waarkragtens enige ander party gemagtig word om vir eie gewin padvervoer te onderneem kragtens magtiging te verleen deur hierdie permit. Bykomende magtiging: Vanaf huurmotorstaanplek, Kuruman na Daniëlskuil, Barkly-Wes en Indiërsentrum, Kimberley en terug na huurmotorstaanplek, Kuruman oor dieselfde roete.

OP.306347. (2) Kella AT ID No 5710135799087. (3) Distrik: Gordonia Posadres: Sylviastraat 29, Pabalello, Upington, 8800. (4) Nuwe aansoek — CAY 13313. (5) 1 x 4 passasiers. (6) Die vervoer van taxi passasiers. (7) (i) Vanaf goedgekeurde huurmotorstaanplek, Upington na Pabalello, Upington en terug na goedgekeurde huurmotorstaanplek, Upington. (ii) Vanaf goedgekeurde huurmotorstaanplek, Upington na Keidebees en Lughawe Randgebied en terug na goedgekeurde huurmotorstaanplek, Upington. (iii) Vanaf goedgekeurde huurmotorstaanplek, Upington na Progress, Morning Glory en Rosedale, Upington en terug na goedgekeurde huurmotorstaanplek, Upington.

OP.306348. (2) Isaaks H ID No 5109285072082. (3) Distrik: Gordonia Posadres: Tjarapanstraat 45, Uitbreiding 42, Upington, 8801. (4) Nuwe aansoek/Voertuig aangekoop te word. (5) 1 x 15 passasiers. (6) Die vervoer van taxi passasiers. (7) (i) Vanaf Tjarapanstraat 45, Uitbreiding 42, Upington en punte binne die munisipalegebied van Upington na goedgekeurde munisipale taxistaanplekke, Upington, en terug na Tjarapanstraat 45, Uitbreiding 42, Upington, en punte binne die munisipale gebied van Upington. (ii) Vanaf Tjarapanstraat 45, Upington na punte binne die Landdrosdistrik van Gordonia en terug na Tjarapanstraat 45, Upington. (iii) Op toevallige ritte vanaf Upington na Keimoes, Kakamas, Pofadder, Onsbepkans, Aggeneys, Springbok, Kleinsee, Port Nolloth en terug na Upington.

MUNICIPAL NOTICES • MUNISIPALE KENNISGEWINGS

MUNICIPAL NOTICE 87

THE CITY OF KIMBERLEY

PROPOSED SUBDIVISION, CLOSURE, REZONING AND ALIENATION OF A PORTION OF ERF 8834, GALESHEWE, KIMBERLEY

Notice is hereby given that the City Council of Kimberley has received an application for the subdivision, closure, rezoning and alienation of a portion of Erf 8834, Galeshewe, Kimberley, to Mr A. C. Botha and Sons Industries CC, for the erection of a business centre.

Full particulars regarding this application may be obtained during office hours from the Chief Administrative Officer (Properties), First Floor, New Complex, Civic Offices, Kimberley.

Notice is further given that objections, if any, with the full reasons therefore must be lodged in writing with the undersigned on or before Monday, 7 September 1998.

[15/3/1 GAL (71883/68772)]

K. A. MOGAMISI, Town Clerk

Civic Offices, Kimberley

17 August 1998.

MUNISIPALE KENNISGEWING 87

DIE STAD KIMBERLEY

VOORGESTELDE ONDERVERDELING, SLUITING, HERSONERING EN VERVREEMDING VAN 'N GEDEELTE VAN ERF 8834, GALESHEWE, KIMBERLEY

Kennis geskied hiermee dat die Stadsraad van Kimberley 'n aansoek ontvang het vir die onderverdeling, sluiting, hersonering en vervreemding van 'n gedeelte van Erf 8834, Galeshewe, Kimberley, aan mnr. A. C. Botha en Seuns Nywerhede BK, vir die doel om 'n sakekompleks op die gedeelte grond op te rig.

Volledige besonderhede van hierdie aansoek is gedurende kantoorure verkrygbaar vanaf die Administratiewe Beampte (Eiendomme), Eerste Verdieping, Nuwe Gebou, Stadskantore, Kimberley.

Besware, indien enige, teen die aansoek moet skriftelik tesame met redes daarvoor by die ondergetekende ingedien word om hom te bereik voor of op Maandag, 7 September 1998.

[15/3/1 GAL (71883/68772)]

K. A. MOGAMISI, Stadsklerk
Stadskantore, Kimberley
17 Augustus 1998.

MUNICIPAL NOTICE 88
THE CITY OF KIMBERLEY

PROPOSED CLOSURE, SUBDIVISION, REZONING AND ALIENATION OF A PORTION OF ERF RE 4798, KIMBERLEY

Notice is hereby given that the City Council of Kimberley has received an application from the Kimberley Homing Society for the closure, subdivision, rezoning and alienation of a portion of Erf RE 4798, Kimberley, for the erection of a club house.

Full particulars regarding this application may be obtained during office hours from the Chief Administrative Officer (Properties), First Floor, Civic Offices, New Complex, Kimberley.

Notice is further given that objections, if any, with the full reasons therefore must be lodged in writing with the undersigned on or before Monday, 7 September 1998.

[15/3/1 (Kimberley Homing Society) 11081/68807]

K. A. MOGAMISI, Town Clerk
Civic Offices, Kimberley
17 August 1998.

MUNISIPALE KENNISGEWING 88
DIE STAD KIMBERLEY

VOORGESTELDE SLUITING, ONDERVERDELING, HERSONERING EN VERVREEMDING VAN 'N GEDEELTE VAN DIE RESTANT VAN ERF 4798, KIMBERLEY

Kennis geskied hiermee dat die Stadsraad van Kimberley 'n aansoek ontvang het van die Kimberley Posduifvereniging vir die sluiting, onderverdeling, hersonering en vervreemding van 'n gedeelte van die Restant van Erf 4798, Kimberley, vir die oprigting van 'n klubhuis.

Volledige besonderhede van hierdie aansoek is gedurende kantoorure verkrygbaar vanaf die Administratiewe Beampte (Eiendomme) Eerste Verdieping, Nuwe Kompleks, Stadskantore.

Besware, indien enige, teen die aansoek moet skriftelik tesame met redes daarvoor by die ondergetekende ingedien word om hom te bereik voor of op Maandag, 7 September 1998.

[15/3/1 (Kimberley Homing Society) 11081/68807]

K. A. MOGAMISI, Stadsklerk
Stadskantore, Kimberley
17 Augustus 1998.

MUNICIPAL NOTICE 89
THE CITY OF KIMBERLEY

PROPOSED REZONING OF THE REMAINDER OF ERF 11399, KIMBERLEY, FROM SINGLE RESIDENTIAL TO SUBURBAN BUSINESS PURPOSES

Notice is hereby given that the City Council of Kimberley has received an application for the rezoning of Erf 11399, 12 Schmidtsdrift Road, Kimberley, from single residential to suburban business purposes (restricted to the exhibition and sale of caravans, trailers and general camping equipment).

Full particulars regarding this application can be obtained during office hours from the Town Planning Section of the City Engineers Department, Second Floor, Old Complex, Civic Offices, Kimberley.

Objections, if any, against this application must be lodged in writing with the full reasons therefore to reach the undersigned on or before Monday, 7 September 1998.

[15/3/9-WES (10278/68832)]

K. A. MOGAMISI, Town Clerk
Civic Offices, Kimberley
17 August 1998.

MUNISIPALE KENNISGEWING 89**DIE STAD KIMBERLEY****VOORGESTELDE HERSONERING VAN DIE RESTANT VAN ERF 11399, VANAF ENKEL RESIDENSIEEL NA
VOORSTEDELIKE SAKEDOELEINDES**

Kennis geskied hiermee dat die Stadsraad van Kimberley 'n aansoek ontvang het vir die hersonering van die Restant van Erf 11399, Schmidtsdriftweg 12, Kimberley, vanaf enkel residensieel na voorstedelike sake (beperk tot uitstal en verkoop van woonwaens, sleepwaens en algemene kampeertoerusting).

Volledige besonderhede van hierdie aansoek is gedurende kantoorure verkrygbaar vanaf die Stadsbeplanningsafdeling van die Departement van die Stadsingenieur, Tweede Verdieping, Ou Kompleks, Stadskantore, Kimberley.

Besware, indien enige, teen die aansoek moet skriftelik tesame met redes daarvoor by die ondergetekende ingedien word om hom te bereik voor of op Maandag, 7 September 1998.

[15/3/9-WES (10278/68832)]

K. A. MOGAMISI, Stadsklerk

Stadskantore, Kimberley

17 Augustus 1998.

MUNICIPAL NOTICE 90**GROBLERSHOOP MUNICIPALITY**

NOTICE No. 13 OF 1998

REZONING: MARKET SQUARE

Notice is hereby given that the applicant mentioned below has lodged an application for the rezoning of the site known as Market Square situated between Church, Visser, Short and Karakoel Streets, according to article 15 (1) (a) of Ordinance No. 15 of 1985, from Undetermined Zone to Open Space Zone II.

The applicant is the Tea Club of the South African Police Services for the purpose of erecting a hall and sports facilities.

Any person who desires to object to or protest against the granting of this application, must deliver such objection or protest in writing to the undersigned at his address as given below within the said period of 21 (twenty-one) days on or before Friday, 4 September 1998 at 12:00.

J. H. SCHOEMAN, Chief Executive/Town Clerk

Municipal Offices, Orange Street (P.O. Box 176), Groblershoop, 8850. Tel. (054) 833-0138.

MUNISIPALE KENNISGEWING 90**GROBLERSHOOP MUNISIPALITEIT**

KENNISGEWING No. 13 OF 1998

HERSONERING: MARKPLEIN

Kennis geskied hiermee dat die ondergenoemde applikant aansoek om hersonering van die grond bekend as Markplein, geleë tussen Kerkstraat, Karakoelstraat, Kortstraat en Visserstraat, ooreenkomstig artikel 15 (1) (a) van Ordonnansie No. 15 van 1985, vanaf Onbepaalde Sone na Oopruimtesone II.

Die applikant is die SA Polisie diens se Teeklub met die oog op ontwikkeling deur die oprigting van 'n saal en sportgeriewe.

Enige persoon of instansie wat beswaar wil maak teen, of verhoë wil rig ten opsigte van die toestaan van aansoeke, moet sodanige beswaar of verhoë tesame met redes daarvoor binne 'n tydperk van 21 (een-en-twintig) dae skriftelik aan die ondergetekende by sy adres hieronder verstrek, indien voor of op Vrydag, 4 September 1998 om 12:00.

J. H. SCHOEMAN, Uitvoerende Hoof/Stadsklerk

Munisipale Kantore, Oranjestraat (Posbus 176), Groblershoop, 8850. Tel. (054) 833-0138.

MUNICIPAL NOTICE 91

CITY OF KIMBERLEY

CLOSURE OF PORTION OF PORTION 1 OF THE FARM VOORUITZICHT 81, KIMBERLEY

Notice is hereby given that in terms of section 137 (1), Municipal Ordinance, 1974 (Ordinance No. 20 of 1974), that the City Council of Kimberley has permanently closed a portion of Portion 1 of the farm Vooruitzicht 81, Kimberley.

[Kimb. 81(p.796)(15/3/1-HVA) 500104]

K. A. MOGAMISI, Town Clerk

Civic Offices, Kimberley

17 August 1998.

MUNISIPALE KENNISGEWING 91

DIE STAD KIMBERLEY

SLUITING VAN GEDEELTE VAN GEDEELTE 1 VAN DIE PLAAS VOORUITZICHT 81, KIMBERLEY

Kennis geskied hiermee ingevolge artikel 137 (1) van die Munisipale Ordonnansie, 1974 (Ordonnansie No. 20 van 1974), dat die Stadsraad van Kimberley 'n gedeelte van Gedeelte 1 van die plaas Vooruitzicht 81, Kimberley, permanent gesluit het.

[Kimb. 81(p.796)(15/3/1-HVA) 500104]

K. A. MOGAMISI, Stadsklerk

Stadskantore, Kimberley

17 Augustus 1998.

MUNICIPAL NOTICE 92

CITY OF KIMBERLEY

CLOSURE OF PORTION OF ERF 5414, CORNER OF POPHAM AND SADLER STREETS, KIMBERLEY

Notice is hereby given that in terms of section 137 (1), Municipal Ordinance, 1974 (Ordinance No. 20 of 1974), that the City Council of Kimberley has permanently closed a portion of Erf 5414, corner of Popham and Sadler Streets, Kimberley.

[15/3/1 (Bagsons General Dealer) 31644/62585 (S362/25/66(p.111))]

K. A. MOGAMISI, Town Clerk

Civic Offices, Kimberley

17 August 1998.

MUNISIPALE KENNISGEWING 92

DIE STAD KIMBERLEY

SLUITING VAN GEDEELTE VAN ERF 5414, HOEK VAN POPHAM- EN SADLERSTRAAT, KIMBERLEY


Kennis geskied hiermee ingevolge artikel 137 (1) van die Munisipale Ordonnansie, 1974 (Ordonnansie No. 20 van 1974), dat die Stadsraad van Kimberley 'n gedeelte van Erf 5414, hoek van Popham- en Sadlerstraat, Kimberley, permanent gesluit het.

[15/3/1 (Bagsons General Dealer) 31644/62585 (S362/25/66(p.111))]

K. A. MOGAMISI, Stadsklerk

Stadskantore, Kimberley

17 Augustus 1998.



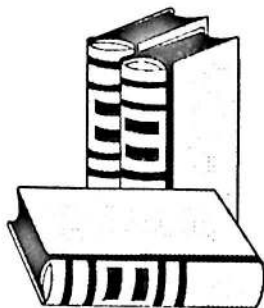
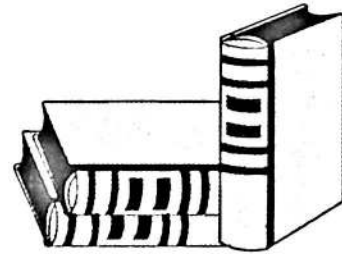
LET YOUR MOUSE DO THE WALKING

Subscribe to our full-text, Electronic Government Gazette and cut hours off the time you spend searching for information. Just point and click and within seconds, you can let your computer do the searching. Data is available within two days after publication and we can now also offer the full-text of the nine provincial gazettes. Contact us today and save time, space and paper.



tel:(012) 663-4954 fax:(012) 663-3543 toll free tel:0800 11 11 73
e-mail: sabinet@sabinet.co.za www: <http://www.sabinet.co.za>

*Where is the largest amount of
meteorological information in the
whole of South Africa available?*



*Waar is die meeste weerkundige
inligting in die hele Suid-Afrika
beskikbaar?*

Department of Environmental Affairs and Tourism
Departement van Omgewingsake en Toerisme

CONTENTS • INHOUD

No.		Page No.	Gazette No.
PROCLAMATIONS • PROKLAMASIES			
9	Roads Ordinance (19/1976): Bo-Karoo District Council: Diversion of Minor Road 47P and diversion of a portion of Trunk Road 69	2	333
9	Ordonnansie op Paaie (19/1976): Bo-Karoo Distriksraad: Verlegging van Ondergeskikte Pad 47P en verlegging van 'n gedeelte van Grootpad 69	2	333
10	Local Government Transition Act Second Amendment Act (97/1996): Enactment	3	333
GENERAL NOTICE • ALGEMENE KENNISGEWING			
74	Road Transportation Act (74/1977): Applications for public road carrier permits	3	333
74	Wet op Padvervoer (74/1977): Aansoeke om openbare padvervoerpermities	4	333
MUNICIPAL NOTICES • MUNISIPALE KENNISGEWINGS			
87	City of Kimberley: Subdivision, closure, rezoning and alienation: Erf 8834, Galeshewe, Kimberley	6	333
87	Stad Kimberley: Onderverdeling, sluiting, hersonering en vervreemding: Erf 8834, Galeshewe, Kimberley	6	333
88	City of Kimberley: Closure, subdivision, rezoning and alienation: Erf RE 4798, Kimberley	7	333
88	Stad Kimberley: Sluiting, onderverdeling, hersonering en vervreemding: Restant van Erf 4798, Kimberley	7	333
89	City of Kimberley: Rezoning: Erf 11399, Kimberley	7	333
89	Stad Kimberley: Hersonering: Erf 11399, Kimberley	8	333
90	Land Use Planning Ordinance (15/1985): Groblershoop Municipality: Rezoning: Market Square	8	333
90	Ordonnansie op Grondgebruikbeplanning (15/1985): Groblershoop Munisipaliteit: Hersonering: Markplein	8	333
91	Municipal Ordinance (20/1974): City of Kimberley: Closure: Portion of Portion 1, farm Vooruitzicht 81, Kimberley	9	333
91	Munisipale Ordonnansie (20/1974): Stad Kimberley: Sluiting: Gedeelte van Gedeelte 1, plaas Vooruitzicht 81, Kimberley	9	333
92	Municipal Ordinance (20/1974): City of Kimberley: Closure: Portion of Erf 5414, Kimberley	9	333
92	Munisipale Ordonnansie (20/1974): Stad Kimberley: Sluiting: Gedeelte van Erf 5414, Kimberley	9	333