

IMPORTANT NOTICE:

THE GOVERNMENT PRINTING WORKS WILL NOT BE HELD RESPONSIBLE FOR ANY ERRORS THAT MIGHT OCCUR DUE TO THE SUBMISSION OF INCOMPLETE / INCORRECT / ILLEGIBLE COPY.

No future queries will be handled in connection with the above.

Contents

		Gazette	Page
No.		No.	No.
	MUNICIPAL NOTICES • MUNISIPALE KENNISGEWINGS		
505	Jozini Municipality: Outdoor Advertising By-Law, 2024	2733	3
	PROVINCIAL NOTICES • PROVINSIALE KENNISGEWINGS		
785	KwaZulu-Natal Gaming and Betting Act, 2010 (Act No. 8 of 2010) as amended: KwaZulu-Natal Economic Regulatory Authority: Notice of applications received	2733	35
785	KwaZulu-Natal Dobbelary en Weddery, 2010 (Wet No 8 van 2010): KwaZulu-Natal Economic Regulatory Autlhority: Kennisgewing van aansoeke ontvang	2733	36
786	Road Carrier Permits: KwaZulu-Natal		38

MUNICIPAL NOTICES • MUNISIPALE KENNISGEWINGS

MUNICIPAL NOTICE 505 OF 2024

JOZINI MUNICIPALITY



OUTDOOR ADVERTISING BY-LAW, 2024

JOZINI MUNICIPALITY: OUTDOOR ADVERTISING BY-LAW, 2024

To provide for the regulation of outdoor advertising; to create offences and penalties and to provide for matters incidental hereto.

PREAMBLE

WHEREAS there is a need for the Jozini Municipality to control and regulate outdoor advertising within its jurisdiction;

WHEREAS the said Jozini Municipality is authorised according to Section 156(2) of the Constitution to make and administer by-laws for the effective administration of the matters which it has the right to administer within its area of jurisdiction;

AND WHEREAS the Jozini Municipality is authorised according to Part B of Schedule 5 of the Constitution to deal with matters concerning the control of outdoor advertising;

NOW THEREFORE the Municipal Council of the Jozini Municipality acting in terms of section 11(3)(m) of the Local Government: Municipal Systems Act, 2000 (Act No. 32 of 2000), hereby makes the following By–law:

TABLE OF CONTENTS

	CONTENT	PAGE
	CHAPTER 1 INTERPRETATION	
1.	Definitions	3-9
2.	Interpretation of By-law	9
3.	Objects of By-law	9
4.	Application of By-law	9-10
	CHAPTER 2 PERMITS AND EXEMPTED OUTDOOR ADVERTISING SIGNS	
5.	Permit required	10
6.	Exempted outdoor advertising signs	10-11
	CHAPTER 3 APPLICATIONS AND APPROVALS	
7.	Application	11
8.	Applications Process	11-12
9.	Consideration of applications	12-13
	Indemnity	13
	Display of approved outdoor advertising signs	13
	Amendment of conditions and suspension or withdrawal of permit	13-14
	Permit is non-transferable	14
	Lapsing of permits	14
	Advertising Advisory Committee (AAC)	14
	Recommendations of the AAC and decision by the HOD: Development Planning Application for renewal of an advertising sign	15 15
	CHAPTER 4 GENERAL REQUIREMENTS AND PROHIBITIONS	
	General Requirements for advertising signs	15-16
	Structural Requirements	16
	Electrical Requirements	16
	Maintenance Prohibition	16
	Discretionary Powers	17 17-18
23.	CHAPTER 5	17-10
	TYPES OF SIGNS	
24.	Billboards	18-19
	Ground Signs	19-20
	Wall Signs	20
	Roof Signs	20-21
	Veranda, Balcony, Canopy & Under-awning Signs	21
	Posters, Banners and Flags	22
	Aerial Advertisements	22-23
31.	Advertising Vehicles	23-24

CHAPTER 6			
ENFORCEMENTS			
32. Lawful instructions	24		
33. Notice to rectify or remove a sign	24-25		
34. Recovery of costs	25		
35. Removal of signs and impoundment	25-27		
36. Vicarious liability	27		
37. Service of notices	27		
38. Offences	27-28		
39. Penalties	28		
40. Presumptions	28		
CHAPTER 7			
MISCELLANEOUS PROVISIONS			
41. Appeals	28-29		
42. Inspections	29		
43. Tarrifs	29		
44. Transitional Provisions	29		
45. Delegation of Powers	29-30		
46. Short Title and Commencement	30		

CHAPTER 1 INTERPRETATION

Definitions

- 1. In this By-law, unless the context indicates otherwise "advertisement" means any -
 - (a) visible or audible representation of a-
 - (i) word or any abbreviation thereof;
 - (ii) name or any abbreviation thereof;
 - (iii) letter;
 - (iv) figure; or
 - (v) objective;
 - (b) sign or symbol; or
 - (c) light which is not solely for illumination or used as a warning against danger, which is visible from any public place and which is intended to promote news headlines or any business, product, person, function, meeting, election or candidate in an election of registration, event or activity;

"advertising" means the act or process of displaying an advertisement and

"advertise" has a corresponding meaning;

"advertising Advisory Committee" means a Committee of municipal officials to consider and make recommendations on applications for advertisement.

"Advertising Appeals Committee" means a Committee of municipal officials to consider appeals lodged against any decision on advertising applications

"advertising control map" means a map prepared by the Municipality which graphically depicts areas of control;

"advertising vehicle" means a vehicle constructed or adapted for the display of an outdoor advertising sign, and may include any object attached to the vehicle for the purposes of advertising;

"aerial advertisement" means any outdoor advertising sign displayed in the air by means of a balloon, kite, inflatable object, aircraft or any other means;

"alter" includes any -

- (a) change to the design, structure, size or illumination of an outdoor advertising sign, or its supporting structure; or
- (b) change of face;

"applicant" means a person who makes an application for permission to display or alter an outdoor advertising sign in terms of the provision of this By-Law and it includes such person's duly authorised agent;

"arcade" means a covered pedestrian thoroughfare, whether or not located at ground level, passing wholly or partly through a building and to which the public usually has regular and unrestricted access;

"area of control" refers to the degree of advertising control to be applied in a specific area in accordance with the degree of landscape sensitivity and traffic safety conditions and includes –

- (a) an area of maximum control;
- (b) an area of minimum control;
- (c) an area of partial control; and
- (d) a special advertising zone;

"area of maximum control" means an area which is highly sensitive to advertising and where a high level of advertising control is applied;

"area of minimum control" means an area which is relatively insensitive to advertising and where a lower level of advertising control is applied;

"area of partial control" means an area which is moderately sensitive to advertising and where a moderate level of advertising control is applied;

"authorised official" means a person authorised to implement the provisions of this By-law, including but not limited to- such employees, agents, delegated nominees, representatives and service providers of the Municipality as are specifically authorised by the Municipality in this regard: Provided that for the purposes of search and seizure, where such a person is not a peace officer, such person must be accompanied by a peace officer;

"banner" means a piece of canvas or cloth; PVC or similar material on which an advertisement is displayed in such a manner as to be legible in windless conditions and is attached to one or more ropes, poles or a flagstaff or is attached to a building or other structure, but excludes a banner carried as part of a procession and a flat sign;

"billboard" means any screen, board, hoarding, fence, wall or free-standing structure used or intended to be used for the purpose of displaying any third-party outdoor advertising sign and which does not exceed 81m2 in area; and includes electronic and digital billboards;

"building wrap" means a temporary outdoor advertising sign consisting of vinyl mesh or similar material attached to the outside walls of a building;

"canopy" means a rigid roof-like projection from the wall of a building;

"change of face" means an alteration to the content of an advertisement on an outdoor advertising sign;

"combination sign" means a sign comprising a number of smaller, individual signs, usually displaying different products or services, placed adjacent to each other on a single structure specially designed to accommodate more than one sing;

"Construction site hoarding" means an outdoor advertising sign comprised of vinyl mesh or similar material attached to the boundary wall or fence or to a structure to cover an unsightly construction site, during the construction of new buildings or renovations;

"contractor" means a person who provides labour or materials in respect of construction; repairs, renovation or other building operations;

"contractor's board" means an outdoor advertising sign that is temporarily displayed at premises on which building operations, repairs or improvements are being undertaken or in progress and which advertises the name, contact details and type of service or product offered by the contractor as well as the duration of the contract, and includes sub-contractors boards;

"Constitution" means the Constitution of the Republic of South Africa, 1996;

"Council" means the Jozini Municipal Council;

"days" means any particular number of days for the doing of any act, or for any other purpose, the same shall be reckoned exclusively of the first and inclusively of the last day, unless the last day happens to fall on Saturday, Sunday or on any public holidays, in which case the time shall be reckoned exclusively of the first day and exclusively also of every such Saturday, Sunday or public holiday;

"digital" means an outdoor advertising sign which has a digitally controlled display surface which allows for different advertisements to be displayed, changed, animated or illuminated in different ways and at varying intervals;

"directional sign" means any portable navigational sign which contains directors, arrows or displays distances to a place, premises or event;

"display" means to erect or exhibit an outdoor advertising sign visible to the public view by any method whatsoever;

"election" means a national, provincial or local government election, any by-election and a referendum held in terms of any law;

"electronic outdoor advertising sign" means an outdoor advertising sign that has an electronicallycontrolled, illuminated display surface which allows the advertisement to be changed or illuminated in various ways;

"engineer" means a person registered at the appropriate level with the Engineering Council of South Africa as a professional engineer or professional engineering technologist, professional certified engineer or professional engineering technician under the Engineering Profession Act, 2000 (Act No. 46 of 2000); and where required to be deemed competent in terms of the National Building Regulations;

"environmental impact assessment" means an assessment of the impact that an outdoor advertising sign may have on the visual, social and traffic safety aspects of the specific environment or an assessment as required in terms of the National Environment Management Act, 1998 (Act No. 107 of 1998);

"estate agent" means an estate agent as contemplated in the Estate Agents Act, 1976 (Act no. 112 of 1976) or any other applicable law which regulates the registration of estate agents;

"estate agent's board" means an outdoor advertising sign that is temporarily displayed to advertise land, premises, a development or other immovable property for sale, to let, on auction or on show or which has been sold;

"exempted outdoor advertising sign" means a sign contemplated in section 6 of this By-law;

"fifty- fifty sign" means a combination outdoor advertising sign comprising of two individual advertisements displaying different products or services;

"flag" means a piece of cloth, canvas, PVC or similar material on which an advertisement is displayed and which is attached to a single rope attached to a pole or flagstaff in such a way that its contents are not normally legible in windless conditions;

"**flat sign**" means a sign which is affixed, attached to or painted onto an external wall but not to a parapet wall, balustrade or railing of a veranda or balcony of a building which is used for commercial, office, industrial or entertainment purposes and which at no point projects more than 300mm from the surface of such a wall and which may consist of a panel or sheet or of individual numbers, letters or symbols;

"fly posters" means posters or placards which are stuck or attached to existing surfaces that are not intended specifically for the display of an outdoor advertising sign;

"ground sign" means any sign which is affixed or secured to the ground and is not attached to any building;

"handbill" means a printed sheet or pamphlet which is distributed by hand;

"Head" means the Head of the relevant unit in the Municipality who is responsible for the regulation of outdoor advertising – Planning, Human Settlement & Economic Development Services;

"high impact outdoor advertising sign" means an outdoor advertising sign which has a high impact on the visual, social and traffic safety aspects of the specific environment;

"illuminated outdoor advertising sign" means an outdoor advertising sign which is illuminated, whether by an electrical current or otherwise, and includes but is not limited to, a laser beam;

"intersection" means an intersection as defined in the regulations promulgated in terms of the National Road Traffic Act, 1996 (Act No. 93 of 1996);

"kerb line" means the boundary between the should and the verge or, in the absence of a shoulder, the part between the edge of the road way and the verge, as defined in section 1 of the National Road Traffic Act, 1996 (Act No. 93 of 1996)'

"locality bound outdoor advertising sign" means an outdoor advertising sign which directs the attention of the public to a place, business, undertaking or activity for the purpose of indicating its locality, and excludes a third party outdoor advertising sign;

"low impact outdoor advertising sign" means an outdoor advertising sign which has little effect on the visual social and traffic safety aspects of the specific environment;

"moderate impact outdoor advertising sign" means an outdoor advertising sing which has a moderate effect on the visual, social and traffic safety aspects of the specific environment;

"Municipality" means Jozini Municipality, a category B Municipality as envisaged in terms of section 155(1) of the Constitution;

"Municipal property" means property owned by, vested in, leased by or under the control of the Municipality and includes a public place;

"murals" are signs painted directly onto the mail walls or roof of a building used for commercial, office, industrial or entertainment purposes or for larger accommodation facilities;

"National Building Regulations and Building Standards Act" means the National Building Regulations and Building Standard Act, 1977 (Act No. 103 of 1997) and "National Building Regulations" shall have corresponding meaning;

"National Road Traffic Act" means the National Road Traffic Act, 1996 (Act No. 93 of 1996);

"newspaper headline posters" means a poster announcing or attracting public attention to newspaper headlines of the day of a specific daily or weekly newspaper; excluding promotional posters for events; competitions and commercial advertisements;

"non-combustible" means a material classified as non-combustible when tested in accordance with SANS 10177;

"non-locality bound outdoor advertising sign" means a sign displayed on a premises which refers to a product, place, business, undertaking or activity which is not located, rendered or provided on that premises;

"nuisance" means anything which may cause an environmental, traffic social or visual hazard;

"organ of state" means any department of state or administration in the national, provincial or local sphere of government;

"outdoor advertising sign" means-

- (a) any screen, fence, wall, structure or other object or device, whether freestanding, attached to any other wall or structure or in the air or the supporting structure, intended to display an advertisement;
- (b) an advertisement; or
- (c) a combination of (a) and (b)

"sign" shall have a corresponding meaning;

"owner" means the person in whose name the land is registered in the relevant deeds office or the person in possession of or having control over the land or having control over the land or premises, and includes-

- (a) in the case of a trust, the trustees of that trust;
- (b) the registered owner of a sectional title unit, where the interior of a sectional title unit is at issue;
- (c) the trustees of a body corporate, where the common property of a sectional title scheme is at issue;

- (d) the administrator of the body corporate of the sectional title scheme where the common property of a sectional title scheme is at issue and there are no elected trustees of the body corporate;
- (e) the executor; where the-
 - (i) owner of the building is deceased and the building has not yet been transferred out of the deceased's estate; or
 - (ii) estate of the owner has sequestrated;
- (f) the curator, where the owner of the building has been declared by any court to be incapable of managing his or her own affairs or a prodigal;
- (g) the administrator, where the owner of the building is a mental health care user as defined in section 1 of the Mental Health Act, 2002 (Act No. 17 of 2002);
- (h) the liquidator, where the owner of the building is a judicial person or a trust that has been liquidated;
- (i) the former members of a close corporation which has been deregistered and in respect of which they have a continuing liability as contemplated in section 26 of the Close Corporation Act, 1984 (Act No. 69 of 1984), read with sections 83 (2) and (3) of the Companies Act, 2008 (Act No. 71 of 2008);
- (j) the business rescue practitioner, where the owner of the building has been placed under business rescue;
- (k) the managing agent, where the owner of the building is absent from the Republic of South Africa or where the Municipality has, after reasonable attempts, not been able to determine his or her whereabouts; or
- (l) every person who is entitled to occupy or use a building, or who does occupy or use a building, where
 - (i) the owner of the building is absent from the Republic of South Africa;
 - (ii) the Municipality has, after reasonable attempts, not been able to determine the whereabouts of the owner of the building; and
 - (iii) there is no managing agent;

"**permit**" means the written approval granted to an applicant for the display or alteration of an outdoor advertising sign; and include the time period permitted for the display of the sign and any other conditions imposed;

"**permit holder**" means the person in whose name a permit has been granted by the Municipality for the display or alteration of an outdoor advertising sign;

"person" means a natural or juristic person, and includes an organ of state;

"**portable board**" means any self-supporting, A-frame outdoor advertising sign or any other collapsible structure which is not affixed to the ground, and which is capable of being readily moved;

"**poster**" means any placard intended to be temporarily displayed in a public place as an announcement of an election, meeting, function or events;

"prescribed" means as determined by resolution of the Municipality from time to time;

"product replica sign" means a replica or reproduction of a product or object, or device used for advertising that may be free-standing or attached to a structure or wall;

"projecting sign" means any sign which is affixed to a main wall of a building which is used for commercial, office, industrial or entertainment purposes and which at any point projects more that 300mm from the surface of the wall and up to 1.2m in length with a minimum ground clearance of 2.4m;

"property" means any piece of land whether registered or not in a deed's registry as an erf, lot, plot, farm, stand or agricultural holding.

"Provincial Gazette" means the official Gazette of the KwaZulu-Natal province;

"public place" means -

- (a) a public road;
- (b) any parking area, square, park, recreation ground, spots ground, swimming pool, sanitary lane, open space, beach, shopping centre on municipal land, unused or vacant municipal land or cemetery which has -
 - (i) in connection with any subdivision or layout of land into erven, lots or plots, been provided, reserved or set apart for use by the public or the owners or occupiers of such erven, lots or plots, whether or not it is shown on a general plan, of subdivision or diagram;
 - (ii) at any time been dedicated to the public;
 - (iii) been used without interruption by the public for a period of at least thirty years expiring after 31 December 1959; or
 - (iv) at any time been declared or rendered as such by the Municipality other competent authority;
- (c) a public transportation motor-vehicle; or
- (d) a municipal property, premises or facility which the public has access to, but will not include public land that has been leased or otherwise alienated the Municipality;

"**public road**" means any road, street or thoroughfare or any other place, whether a thoroughfare or not which is commonly used by the public or any section thereof or to which the public or any section thereof has a right of access, and includes-

- (a) the verge of any such road, street or thoroughfare;
- (b) any bridge, ferry or drift traversed by any such road, street or thoroughfare; and
- (c) any other work or object forming part of connected with or belonging to such road, street or thoroughfare;

"road reserve" means the full width of a public street including the roadway, shoulder and sidewalk and the air space above a roadway, shoulder and sidewalk and any other area within the road reserve boundary'

"road traffic sign" means any road traffic sign as defined in the National Road Traffic Act, 1996 (Act No. 93 of 1996) or any other applicable law;

"roadway" means that portion of a road, street or thoroughfare improved, constructed or intended for vehicular traffic, which is between the edges of the roadway, as defined in section 1 of the National Road Traffic Act, 1996 (Act No. 93 of 1996);

"roof sign" means a sign on the roof of a building which is used for commercial, office, industrial or entertainment purposes;

"**shoulder**" means that portion of the road, street or thoroughfare between the edge of the roadway and the kerb line, as define in the National Road Traffic Act, 1996 (Act No. 93 of 1996)

"sidewalk" means that portion of a verge intended for the exclusive use of pedestrians, as defined in section 1 of the National Road Traffic Act, 1996 (Act No. 93 of 1996);

"sky sign" means a sign displayed on top of a building which has more than 15 floors;

"special advertising zone" means an area within an area of maximum control in which outdoor advertising would not otherwise be permissible, but is permitted as a result of a particular development need in that area;

"street furniture" means structure installed on Municipal property which are not primarily intended for advertising, and includes but is not limited to, seating, bins, bus shelters, clock, municipality information panels, kiosks and electronic information boards;

"street name outdoor advertising sign" means any outdoor advertising sign displayed in combination with street naming;

"supporting structure" means any object, which includes but is not limited to a wall or building, on which an outdoor advertising sign is placed, or which supports such a sign, together with any support, guys, anchors, braces, stays or ties which secure that structure;

"temporary outdoor advertising sign" means any outdoor advertising sign displayed for a temporary period, and includes but is not limited to posters, banners, flags, contractors boards, developer's boards and estate agent's boards, and construction site hoarding;

"third party outdoor advertising sign" means any outdoor advertising sign which is not a locality bound outdoor advertising sign;

"veranda, balcony, canopy and under-awning sign" means a sign not extending above, below or beyond any extremity or a parapet wall, balustrade, railing, beam or fascia, and –

- (a) affixed flat onto or painted on a parapet wall, balustrade or railing;
- (b) affixed flat onto or painted on a fascia;
- (c) affixed flat onto or painted on the fascia of a roof structure without walls;
- (d) affixed to or painted on a pillar, column or post supporting a roof structure without walls; or
- (e) painted or printed on the fabric of a blind;

"verge" means that portion of a road, street or thoroughfare, including the sidewalk, which is not the roadway on the shoulder, as defined in section 1 of the National Road Traffic Act, 1996 (Act No. 93 of 1996); and

"**zone**" means the area shown on a map for the purpose of indicating the restrictions imposed by the Municipality's land use scheme on the erection and use of buildings or structures or use of the land.

2. Interpretation of By-law

In the event that there is a conflict of interpretation between the English version of the By-Law and a translated version, the English version prevails.

3. Objects of By-law

The object of this By-law is to regulate advertising and the use of the signs in a manner which-

- (a) promotes the image of the Municipality;
- (b) promotes civic pride;
- (c) promotes freedom of responsible commercial speech;
- (d) ensures the responsible use of the Municipality's natural environment;
- (e) promotes a safe and healthy environment;
- (f) promotes the health and safety of people attending events within the area of jurisdiction of the Municipality;
- (g) promotes the amenity of the area of jurisdiction of the Municipality;
- (h) promotes radical economic transformation in relation to advertising on Municipality owned property and ensuring that there is localisation of advertising opportunities; and
- (i) allows for appropriate penalties in the event of non-compliance with this By-law.

4. Application of By-law

- (1) This By-law applies to all outdoor advertising areas which fall under the jurisdiction of the Municipality and is binding on all persons to the extent applicable.
- (2) Approval for outdoor advertising in terms of this By-law is required irrespective of the zoning of any property in terms of any applicable town-planning scheme and irrespective of the provisions of any other law.
- (3) The owner of an advertising sign and any person who has applied for approval of an advertising sign in terms of this By-law must comply with the applicable provisions relating to that advertising sign as stipulated in this By-law.

(4) An approval in terms of this By- law does not exempt the applicant or owner from complying with any other applicable law.

CHAPTER 2

PERMITS AND EXEMPTED OUTDOOR ADVERTISING SIGNS

5. Permit required

- 1) No person may-
 - (a) display an outdoor advertising sign; or
 - (b) alter an existing outdoor advertising sign, without a permit issued by the Municipality.
- (2) An outdoor advertising sign may only be displayed or altered in accordance with the conditions imposed in terms of the Municipality's permit, this By-law and any other applicable law.
- (3) The provisions of subsection (1) do not apply to any outdoor advertising sign which is exempt from the requirement for a permit as contemplated in section 6 of this By-law.

6. Exempted outdoor advertising signs

- 1. No permit is required for the following outdoor advertising signs and, as such, they are exempted from the provisions of this By-law-
 - (a) an outdoor advertising sign which is required to be displayed in terms of any applicable law;
 - (b) a sign which is incorporated into the face of a building and which forms an integral part of the fabric of the building;
 - (c) an outdoor advertising sign which is displayed in an arcade and which is not aimed at road users;
 - (d) an outdoor advertising sign which is displayed inside a building and which is more than two metres away from a window or any other opening;
 - (e) an outdoor advertising sign displayed in a sports stadium which is not visible from outside of the stadium or from a public road;
 - (f) a branded vehicle displaying its own company's name: Provided that the company may not display the price, fee or charge for products displayed and
 - (g) a road traffic sign.
- 2. The following advertising signs and advertisements are exempt from compliance with the provisions of section 7 application process, but must comply with any other applicable provision of the By-law:
 - (a) Any advertising sign and advertisements associated with and displayed at or on public transport shelters and stations;
 - (b) A poster relating to voter registration for the purposes of an election displayed by the Independent Electoral Commission in terms of section 27 of the Electoral Act 73 of 1998;
 - (c) A poster advising of a national, provincial government or local government event or activity;
 - (d) A poster advising of an event, activity, function or meeting organised by a registered political party;
 - (e) Any advertising sign which has been erected in terms of a Municipality approved initiative in terms of a Municipality Resolution which is deemed to be in the public interest or which is deemed to be of local, Provincial or National interest.
- 3. The following categories of advertisements shall be exempted from the provisions of this By-law:
 - (i) an advertisement relating to the immediate sale of newspaper within the public road; provided the advertisement does not obstruct vehicular or pedestrian traffic or the line of sight of drivers or pedestrians;

- (ii) an advertisement affixed to or painted on any part of any building other than a dwelling house which indicates only the following:
 - (a) the name or address of such building;
 - (b) the name of the occupier or owner thereof;
 - (c) a general description of the type of business lawfully carried on in such building;
 - (d) the hours of attendance or business; and
 - (e) the telephone number of such business; provided that such advertisement, including any sign-board on which it is displayed; does not exceed 0,8m² in area and does not project more than 100mm from the surface to which it is affixed;
- (iii) an advertisement designed solely for the issuing of any direction, request or warning to any person entering upon an erf or premises on the erf; provided that such advertisement is displayed within the boundaries of the erf and provided that the advertisement, including a sign-board on which it is displayed, does not exceed 0,8m2 in area;
- (iv) an advertisement advertising the sale or lease of any erf, or the fact that such erf has been sold; provided that such advertisement is displayed within the boundaries of the erf and provided that the advertisement, including any sign-board on which is displayed, does not exceed 0.8m² in area; and
- (v) an advertisement displayed from the interior of any building enclosed by walls, windows and doors.

CHAPTER 3

APPLICATIONS AND APPROVALS

7. Application

- 1. Any person who wishes to-
 - (a) display an outdoor advertising sign; or
 - (b) alter an existing outdoor advertising sign, other than an exempted outdoor advertising sign, must make written application to the Municipality for a permit to display or alter the sign.

8. Applications Process

- 1. A written application for a permit contemplated in subsection (1) must-
 - (a) be lodged in duplicate on the prescribed form;
 - (b) contain the requirements for the type of outdoor advertising sign applied for;
 - (c) include payment of the prescribed fee and where applicable, a deposit;
 - (d) include a locality plan indicating the proposed position of the outdoor advertising sign;
 - (e) include additional drawings, diagrams, environmental impact assessments to reflect the true nature and scope of the application;
 - (f) include any assessment, consent or approval which may be required by Municipality in respect of application;
 - (g) include further documents, certificates or information which may be required for that particular outdoor advertising sign;
 - (h) include proof of compliance with any other applicable legislation;

- (i) include authorisation from an organ of state or state owned enterprise if required for that type of sign;
- (j) where applicable, include a copy of the Title Deed of the premises on which the sign is to be displayed;
- (k) provide a copy of the applicant's latest municipal consolidated billing account;
- (l) include a copy of any applicable lease agreement incorporating the names of the parties, duration of the contract and signature of the parties;
- (m) include an address at which notification or service of a document may be delivered, including a physical address, facsimile address or e-mail address; and
- (n) where applicable, include the required consent pursuant to the National Heritage Resources Act, 1999 (Act No. 25 of 1999) or the KwaZulu-Natal Heritage Resources Act, 2008 (Act No. 4 of 2008).
- Every application must where applicable, include the written consent of the owner of the premises on which an outdoor advertising sign is to be displayed, as well as the owner's written undertaking to be bound by this By-law and to indemnify the Municipality in the event of non-compliance with this Bylaw.

9. Consideration of applications

- 1. The Municipality must take into account the following factors when considering an application for a permit
 - (a) the type of outdoor advertising sign to be displayed;
 - (b) the provisions of this By-law or any Municipal Policy on Outdoor Advertising;
 - (c) any Advertising Control Map, and accompanying schedule of conditions issued by the Municipality in terms of this By-law;
 - (d) any other applicable law;
 - (e) any other consent or authorisation which may be required by an organ of state owned enterprise or line department of the Municipality; and
 - (f) whether the sign will impact the health and safety of any occupants of a building.
- 2. The Municipality must consider an application for a permit to display or alter an outdoor advertising sign within 30 days of receipt thereof and may-
 - (a) approve it subject to any conditions including, but not limited to, the period of validity of the permit and any prescribed fee which may be determined from time to time;
 - (b) request that additional information or required amendments be furnished within 14 days of such request; or
 - (c) reject the application.
- 3. Where the Municipality has requested additional information or required amendments, the Municipality must within 30 days of receipt of additional information or amendments make a decision.
- 4. An application for a permit in respect of which the Municipality has requested additional information or required amendments must be deemed to have been refused if
 - (a) such additional information has not been submitted; or
 - (b) the required amendments have not been effected to the satisfaction of the Municipality; within 60 days after the date of request for additional information or required amendments was made.

- 5. The Municipality must within 21 days from the date of a decision in terms of subsection (2) or (3) in writing, notify the applicant of its decision and must provide written reasons for its decision on receipt of a written request by the applicant.
- 6. The Municipality must for its record purposes retain every application, plans, drawings and other documentation submitted in terms of subsection (2) in accordance with the National Archives and Records Service of South Africa Act, 1996 (Act No. 43 of 1996) and any other applicable legislation or policies regulating the retention of records.
- 7. Subject to subsection (1)(b), the Municipality may approve minor alterations, which includes but it is not limited to any amendment to the wording, product or position of the sign, by means of an endorsement on the original permit where the alteration does not change the nature of the original application.

10. Indemnity

A person who applies for a permit to display or alter an outdoor advertising sign must-

- (a) indemnify the Municipality against any claim arising from the display of the outdoor advertising sign; and
- (b) where application has been made for an outdoor advertising sign to extend beyond the boundary of any street or public place, in addition indemnify the Municipality in respect of any claim arising from such encroachment.

11. Display of Approved outdoor advertising signs

- (1) A person may not display or alter an outdoor advertising sign except in accordance with this By-law, any conditions imposed by the Municipality as contained in the permit and any applicable law.
- (2) The owner and permit holder are jointly responsible for undertaking and completing, within six months of date of approval, the display of an approved outdoor advertising sign and its supporting structure.
- (3) Any person who displays an approved outdoor advertising sign must notify the Municipality within 14 days of such sign being erected.
- (4) If an approved outdoor advertising sign in terms of subsection (2) is not erected within six months of date of approval, or any further period which the Municipality on good cause shown allows in writing, the approval lapses and a new application must be submitted.

12. Amendment of conditions and suspension or withdrawal of permit

- (1) The Municipality may suspend or withdraw a permit, or impose additional conditions on the display of an outdoor advertising sign if: -
 - (i) the sign has become a nuisance;
 - (ii) is offensive or is a threat to the safety of any person or property;
 - (iii) it or has become prohibited in terms of this By-Lawor any other law and
 - (iv) is obscuring any other advertising sign or natural feature.
- (2) If the Municipality is of the opinion that there are grounds, including where a sign has become a danger to a person or property or there has been a contravention of any of the conditions imposed in terms of a permit, for suspending or withdrawing a permit to display of an outdoor advertising sign, the following procedure must be followed:
 - i. the Municipality must give the permit holder and the owner at least 21 days written notice of the Municipality's intention to suspend or withdraw the permit or impose additional conditions; and
 - ii. the notice referred to in paragraph (a) must include
 - a. a statement setting out the nature of the proposed action;
 - b. the reasons for the proposed action;

- c. an invitation to make written representations on the matter within a stipulated period;
- d. an address at which representations may be submitted; and
- e. the date, time and place of a hearing, which may not be less than 15 days from the date of the notice, to consider the suspension or withdrawal.
- (3) The Municipality must give a ruling on whether or not to suspend or withdraw the permit, or impose additional conditions, and must give the permit holder and the owner reasons for the ruling in writing not later than 14 days after the date of the conclusion of the last day of the hearing.

13. Permit is non-transferable

- (1) A permit to display or alter an outdoor advertising sign is non-transferable and may not be leased, sold, exchanged or otherwise disposed of.
- (2) Notwithstanding the period of validity for such permit, the permit shall lapse when the permit holder ceases to occupy the premises or conduct the business or undertaking to which the sign relates.
- (3) The permit holder and the owner must notify the Municipality within 14 days from the date he or she ceases to occupy or own the premises or to conduct the business or undertaking to which the sign relates.

14. Lapsing of permits

A permit to display or alter an outdoor advertising sign lapses if an approved outdoor advertising sign is -

- i. not displayed within six months from the date of approval, unless the permit holder makes written application for an extension, which may only be granted for an additional period of six months; or
- ii. altered or added to without the prior the approval of the Municipality.

15. Advertising Advisory Committee (AAC)

- The Municipal Manager, in consultation with the HOD shall establish an Advertising Advisory Committee comprised of municipal officials to consider and make recommendations on applications for the display of signs as envisaged in this By-law.
- 2. The Municipal Manager shall appoint a Chairperson and Deputy Chairperson for the Committee.
- 3. Three members of the Advertising Advisory Committee must be present in order for meeting to proceed.
- 4. The Advertising Advisory Committee must meet as often as required in order to perform their duties and functions.
- 5. The AAC shall consist of a minimum of 5 (five) members and a maximum number of members as determined by the HOD: Planning who have the qualifications and or experience in one or more of the following areas:
 - (a) Legal;
 - (b) Technical;
 - (c) Environmental Science;
 - (d) Town Planning / Building Control & Enforcement Services
 - (e) Finance
- 6. The functions of the AAC are to evaluate:
 - (a) applications in accordance with the provisions of this By-law and any other governance documentation approved by the Municipality;
 - (b) disputes or complaints relating to the non-compliance with this By-law and issue recommendations to the HOD of any ruling deemed to be appropriate.

16. Recommendations of the AAC and decision by the HOD: Development Planning

- (1) In executing its functions, the AAC may make any of the following recommendations to the HOD
 - i. acceptance of the application subject to any conditions it deems appropriate;
 - ii. rejection of the application;
 - iii. removal of any advertising sign that does not comply with this By-law; or
 - iv. imposition of fines for advertising sign that does not comply with this By-law.
- (2) The HOD may upon receipt of the recommendations by the AAC, either approve or refuse or refer the recommendation back to the AAC for further consideration.
- (3) The HOD must make the decision contemplated in subsection (2) above within 14 days of receipt of the AAC recommendations. The HOD must in turn submit his recommendations to the Municipal Manager for a decision.

17. Application for renewal of an advertising sign

- 1. Any application for renewal shall be submitted to the Municipality for consideration in terms of section 4, within 5 months prior to the expiry of such an approved advertising sign.
- 2. The provisions of section 7 shall apply *mutatis mutandis* to an application for a renewal of an existing advertising sign.

CHAPTER 4

GENERAL REQUIREMENTS AND PROHIBITIONS

18. General Requirements for advertising signs

- 1. The owner of an advertising sign must ensure that such sign is designed or located so as not to-
 - (i) be detrimental to the nature of the environment, streetscape, urban design or detract from the architecture of any building on which or where such sign is to be located, by reason of abnormal size, appearance, intensity of illumination, workmanship, design or its existence;
 - (ii) wholly or partially obscure any advertising sign previously erected which displays an advertisement;
 - (iii) constitute a danger to any person or property;
 - (iv) project outside the boundaries of the property on which it is to be erected or displayed;
 - (v) result in the removal of; or damage to, any trees in a public place without prior written authorisation of the Municipality; be unsightly and not to comply with minimum distances as prescribed in subsection (2) (a) in relation to any other advertising sign;
 - (vi) have a detrimental visual impact on any residential property within the area;
 - (vii)obstruct a fire escape or the means of access to or egress from a fire escape; or
 - (viii) comply with the minimum clearance with regard to overhead power lines stipulated in any law.
- 2. Any advertising sign on a public street or facing a public street, including advertising signs facing a Provincial Road, must comply with the requirements:
 - (a) except for street light pole and on-premises advertising signs, a minimum distance of 100m must be maintained between advertising signs or advertisements on the same side of a public street including any Provincial motorway, provided that the Municipality may require a minimum distance exceeding 100m if it considers it necessary in the interest of road safety; and

- (b) no advertising sign may be located inside a prohibited area at any on-and off-ramp of a motorway, whether local, provincial or national and in relation to overhead road traffic signs.
- 3. Any advertising sign on a public street or facing a public street, including any Provincial Road, controlled by road traffic signs must in addition to any other requirement in terms of this By-Law, comply with the following requirements:
 - (a) no advertising sign may have red, amber or green as its main colours;
 - (b) no advertising sign may obscure or interfere with any road traffic sign;
 - (c) any advertising sign must be clear of any road traffic signs concerned and must be positioned in compliance with following:
 - (i) no free-standing on-premises advertising sign greater than 8m² in extent shall be allowed within a 50m radius from the centre of an intersection;
 - (ii) no street furniture used for advertising or a sign containing the name of a suburb and an advertisement at any intersection may be within 5m from any road traffic sign;
 - (iii) except for advertising signs flat against a building and construction site advertising signs, any other third party advertising sign must be positioned at least 50m from the centre of an intersection; and
- 4. Traffic flow may not be impended during the erection and maintenance of an advertising sign located in a public street, unless prior permission has been obtained and necessary precaution arranged with the Municipality.

19. Structural Requirements

- 1. All signs shall be properly constructed, secured, fixed and / or anchored, to the satisfaction of the Municipality.
- 2. All signs, including supports and framework, shall be constructed of non-combustible, durable and safe material suitable for particular design of the sign.
- The Municipality may require certification by a registered Engineer or approved competent person of any sign's structural stability and safety.
- 4. Adequate provision shall be made for proper drainage of all advertising signs.
- 5. The supporting framework and attachment points of any sign shall be neatly constructed as an integral part of the design of the sign or otherwise concealed from view to the satisfaction of the Municipality.

20. Electrical Requirements

Every electronic and illuminated advertising sign including its supports and framework shall be constructed entirely of no-combustible materials and shall be installed in accordance with the provisions of the Municipality 's Standard Tariffs and Procedures and the Code of Practice for the wiring of premises in accordance with the SABS or applicable legislation/ regulations.

21. Maintenance

- 1. The owner and / or applicant shall jointly maintain such advertisement or sign and its supporting framework in a state of good repair, both structurally and aesthetically.
- 2. Should any advertisement or sign become dangerous, unsightly or a nuisance, the person (s) referred to in subsection (1) shall remove the source of danger, unsightliness or nuisance within the time-frame specified by Municipality and failure to do so will constitute an offence.

22. Prohibitions

The following advertisements and signs are prohibited:

- 1. Any advertisement or sign, other than an exempted sign, for which neither a permit nor approval has been obtained or which does not comply with the requirements of, or which is not permitted by this By-Lawor any other law.
- Any advertisement which in the opinion of the Municipality is indecent, obscene or objectionable or of a nature which may produce a pernicious or injurious effect on the public or on any particular class of person/s or on the amenity of any neighbourhood.
- 3. Any advertisement or sign that is painted onto or attached in any manner to any tree, plant, rock or to any other natural feature.
- 4. Any advertisement or sign which obstructs any street, fire escape, exit way window, door or other opening used as a means of egress or for ventilation or for firefighting purposes.
- 5. Any illuminated sign whether a searchlight or laser beam, animated, flashing or static, which disturbs or is a nuisance to the residents and/ or occupants of any building and / or to any member/s of the public affected thereby.
- 6. Any advertisement or sign which is prohibited in terms of any Town Planning Scheme Regulation or other legislation.
- 7. Any advertisement or sign not erected in accordance with this Bylaws or not in accordance with the specifications approved by the Municipality, or the terms or conditions attached by the Municipality to any such approval.
- Any advertisement or sign which may obscure, obstruct or interfere with any traffic sign or signal for traffic control, or which is likely to interfere with or constitute a danger or potential danger to traffic, shipping or aircraft or to be public in general.
- 9. Any advertisement or sign which may inhibit or obstruct the motorists' vision or line of sight thus endangering vehicular and pedestrian safety.
- 10. Any form of bill-sticking by means of posters or placards to any existing structure without the approval of the Municipality.

23. Discretionary Powers

The Municipality or its delegated officer/s shall exercise discretionary powers to permit or not to permit advertising signs in terms of the provisions of this By-Law in the following cases:

- (a) Any advertisements on a portable board displayed on a street pavement;
- (b) Any mobile advertising vehicles and their approved designated positions of display as designated in the Advertising Policy;
- (c) Advertisements or signs painted on or in any way affixed to the surface of any window other than a display window;
- (d) Advertisement or signs on top of a canopy or veranda;
- (e) Advertisements painted on roofs or displayed or erected as a sky sign in an area other than industrial or harbour zone;
- (f) Advertisements or signs displayed or erected in an area other than industrial or general business zone;
- (g) Advertisements or signs made of certain materials not considered by the Municipality to be suitable or appropriate for the intended purpose;

- (h) Banners and flags affixed to flagpole/s as a ground sign or attached to an existing building or structure;
- (i) Any remote or third party advertising signs, sponsored signs and signs for non-profit and charitable organisations and institutions;
- (j) Any advertisement on a structure by a media house (for example newspapers) announcing media headlines;
- (k) Any advertisements or signs of dimensions not in accordance with the provisions of this By-law or any other relevant legislation or Municipal Policy on Outdoor Advertisement; and
- (1) Any minor amendment/s to an application at a reduced application fee.

CHAPTER 5

TYPES OF SIGNS

24. Billboards

- (a) Every person who wishes to display or cause to display a billboard advertisement shall submit to the Municipality a written application on the prescribed form and pay the prescribed fee. Such applications shall be accompanied by an Environmental Impact Assessment in the case of billboards in excess of 36m² and / or for smaller billboards at Municipality 's discretion.
- (b) This type of sign shall be permitted only in urban areas of minimum control and in urban areas of partial control at Municipality 's discretion, subject to specific consent and assessment of their environmental impact as required, which shall include the visual, social and traffic safety aspects.
- (c) The name of the owner of the billboard or sign must be clearly displayed on all boards together with identification number approved by Municipality.
- (d) Any billboard so displayed shall:
 - (i) comply with all legal requirements of the South African National Roads Agency Limited and Road Traffic Act where applicable;
 - (ii) comply with any other applicable National, Provincial or Local Government legislation and policy, including this Bylaws and Municipality 's Policy on Outdoor Advertising;
 - (iii) not be erected within an area of maximum control unless, after an Environment Impact Assessment and public participation process, the Municipality identifies that such area, subject to such terms and conditions as it may impose, may be reclassified as an area of lesser control, which may not be relaxed further than the control type in the area adjacent to the site in question;
 - (iv) not be detrimental to the nature of the environment in which it is located by reason of abnormal size, intensity of illumination or design;
 - (v) not be in its content objectionable, indecent or insensitive to any sector or member of the public;
 - (vi) not unreasonably obscure partially or wholly any approved sign previously erected and legally displayed;
 - (vii) not constitute a danger to any person or property;
 - (viii) not encroach over the boundary line of the property on which it is erected; and
 - (ix) not be erected if considered by the Municipality to be a distraction to drivers, cyclists or pedestrians which could contribute to unsafe traffic conditions.

- (e) The positioning of billboards shall:
 - i. be spaced at least 120m; 200m or 250m apart when in view of each other on the side of the road/s to which they are directed or aimed with up to 60km/h; 80km/h or 100km/h+ speed limit respectively;
 - ii. not be erected within 100m from the ramp gore of public roads and from overhead traffic directional signs;
 - iii. not be permitted within a radius of 100m from the centre of an intersection on any arterial road and within a radius of 50m from the centre of an intersection on any lower order road;
 - iv. not have an overall height in excess of 12m above the surface of the road level to which it is aimed;
 - v. not have an overall dimension which exceeds $64m^2$ in the case of ground signs and $54m^2$ in the case of wall signs provided that the size of a wall sign will depend on the size of the specific side wall and on factors such as the character of the building and streetscape as a whole;
 - vi. not have as main colours, red or amber or green when located at signalised traffic intersections and shall not obscure or interfere with any road traffic light or sign;
- vii. not constitute a road safety hazard or cause undue disturbance or permitted to be illuminated if such illumination, in the opinion of Municipality, constitutes a road safety hazard or causes undue disturbance;
- viii. ensure that the traffic flow is not impeded during their erection and servicing on public roads unless prior permission from the Municipality has been obtained and the necessary precautions taken and arranged;
- ix. in the case of wall signs, be attached only to the side and back wall of building which do not fulfil the function of a street or front façade of the building.

25. Ground Signs

- (a) Only one on-site, locality bound, freestanding ground sign per premises shall be permitted either where such a sign is necessary to facilitate the location of the entrance or access to a business premises; or where it is not reasonably possible to affix appropriate signs to the building; or where the business premises is so set back as to make proper visibility of signs on the building not feasible; or where the existence of a freestanding composite sign may prevent the proliferation of signage.
- (b) On-site, locality and no-locality bound freestanding ground signs in the form of business signs and tower structures may not exceed 7.5m in overall height and 6m² in total area. In addition, they may not exceed 4.5m² in total area in respect of any individual advertisement thereon and have a clear height of less than 2.4m.
- (c) Where a more solid structure is used, the maximum area per sign may be increase to 9m² and where the sign incorporates a combination sign, the maximum area per signage structure may be increased to 12m². Only one sign or advertising panel on a combination sign shall be allowed per enterprise per street frontage.
- (d) A remote, non-locality bound ground sign which does not have an overall height in excess of 7.5m above the ground at any point nor dimensions exceed 6m in length and 3m in height, a total area of 18m², shall be deemed to be of appropriate dimensions; provided that a ground sign which has greater dimensions shall not be erected unless, in the opinion of the Municipality, such sign will be or is deemed to be erected or displayed in an appropriate place.
- (e) All signs erected on a monopole shall be appropriately designed so that the height of the support is proportionally not too long in relation to the size of the sign.

- (f) A maximum of 2 pylon signs per tower, bridge or pylon shall be permitted. The maximum sign area per tower may not exceed 36m². The sign must be wholly contained within the structure and must have no projections.
- (g) Every ground sign or sign on towers, bridges and pylons shall be independently supported and properly secured to an adequate foundation and be without the aid of guys, stays, struts, brackets or other retraining devices and / or be entirely self supporting and not dependent upon an existing structure for its support in any way.

26. Wall Signs

(a) Flat Signs

- (i) Unless otherwise stipulated, flat signs shall at no point project more than 300mm from the surface of the wall to which they are attached. The maximum projection of any part of a flat sign shall be 100mm where the underside of such sign measures less than 2.4m from a footway or pathway immediately below it and the maximum projection shall be 300mm where the underside of such sign measures more than 2.4m above such footway or ground level.
- (ii) One-site, locality bound flats signs shall be permitted to be attached to the front, side and back walls of buildings; remote, non-locality bound flat signs shall only be permitted to be attached to the side and back walls of buildings which do not fulfil the function of a building façade; and to construction site boundary walls and fences.
- (iii) No more than two locality bound flat signs per enterprise shall be permitted and no more than one non-locality bound flat sign per wall shall be permitted.
- (iv) Flat signs shall not cover any windows or other external openings of a building or obstruct the view from such openings.
- (v) Flat signs shall not exceed 54m² in total area and shall not exceed 30% of the overall area of the wall surface to which they are attached, affixed or painted, whichever is the lesser, provided that in urban landscapes of maximum control the signs may not exceed 20% of the wall surface area.
- (vi) An Environmental Impact Assessment shall be required for all flat signs in excess of 36m².

(b) Projecting signs

- (i) The minimum clear height of a projecting sign shall be in excess of 2.4m.
- (ii) Projecting signs shall be 300mm in maximum thickness.
- (iii) Projecting signs shall not be allowed to extend within 600mm of the edge of a roadway.
- (iv) The maximum projection shall be 1.5m in the case of a projecting sign which has a clear height of more than 7.5m; and 1m where the sign has a clear height of less than 7.5m.
- (v) Projecting signs shall be installed perpendicular to the street façade or to the direction of oncoming traffic.
- (vi) All projecting signs shall be locality bound.

27. Roof Signs

- (a) The maximum permitted size of a roof sign shall be 18m² or 6m² per face for three-sided units; provided that only one sign per building shall be allowed.
- (b) Roof signs shall not project in front of a main wall of a building so as to extend beyond the roof of such building in any direction.
- (c) Roof signs shall not obstruct the view or affect the amenity of any other building.

- (d) Roof signs shall be placed in such a manner so as not to interfere with the run-off of rainwater from the roof of the building.
- (e) Roof signs shall be thoroughly secured and anchored to the building on or over which they are to be erected and all structural loads shall be safely distributed to the structural members of the building without the use of guys, stay or other restraining devices.
- (f) A roof sign, including all its supports and framework, shall be constructed entirely of no-combustible materials approved by the Municipality or its duly authorised official/s and if illuminated, shall not be placed on or over the roof of any buildings unless such sign, as well as the entire roof construction, is of non-combustible material.
- (g) Roof or sky signs shall only be permitted in areas of minimum control; only locality bound roof or sky signs shall be permitted and only with the specific consent of the Municipality.

28. Veranda, Balcony, Canopy & Under-awning Signs

- (i) Signs may be affixed flat onto or painted on a parapet wall, balustrade or railing of a veranda or balcony, and beam or fascia of a veranda or balcony. Such signs may not excess 1m in height, project beyond any of the extremities of the surface to which it is affixed, or project more than 300mm in front of the surface to which it is affixed or extend within 600mm of the edge of a roadway.
- (ii) Signs may be affixed flat onto or painted on supporting columns, pillars and posts. Such signs may not project more than 50mm in front of the surface to which it is affixed and shall not extend beyond any of the extremities of such column, pillar or post. Sign affixed flat onto cylindrical supporting structures shall be curved to fit the form of such structure and only one sign shall be allowed per column, pillar or post.
- (iii) Subject to the provisions of subsections (a) and (b), signs shall not be allowed on or over architectural features of buildings nor shall they be allowed to cover any window or obstruct the view from any such opening.
- (iv) Under-awning signs suspended below the roof of a veranda, canopy or balcony shall have a maximum sign area of 1m² per face with maximum of 2m² in total sign area and shall not exceed 1.8m in length or 600mm in height. The allowable thickness of such signs is between 100mm and 300mm. every such sign shall be perpendicular to the building line and fixed at a clear height of not less than 2.4m.
- (v) Only one sign per enterprise façade shall be allowed with a minimum spacing of 3m centre to centre between signs. Such signs shall not extend beyond the external edges of the canopy or veranda to which it is attached.
- (vi) Signs on the roof of a veranda, canopy or balcony, excluding the main roof of a building, shall be composed of a single line of freestanding, individual, cut out logos and/ or letters without visible bracing or support. Signs shall only be placed on top of veranda roofs where such veranda does not have an appropriate wall, railing or beam to which the sign may be affixed. All such signs shall not extend beyond the extremities of the veranda roof, canopy or balcony and only one sign per enterprise façade shall be allowed with a maximum height of 1m.
- (vii) Sun-blinds and awnings shall be so made and fixed as to be incapable of being lowered to less than 2m above the footway or pavement directly beneath it. Such signs shall be parallel to the building line and placed in a manner so as not to interfere with vehicular or pedestrian traffic, traffic lights or traffic signs in any way.
- (viii) Signs on adjacent buildings shall be aligned as far as possible in order to achieve a straight line or parallel configuration.

29. Posters, Banners and Flags

- (a) Every person intending to display or cause or permit to be displayed any advertisement relating to an election or advertising any meeting, function or event of a sporting, civic, cultural, social, educational, religious, charitable, political or other similar character in any street or public place or on Municipality property shall first obtain the written permission of the Municipality.
- (b) Every application for permission shall be made on the prescribed form and be accompanied by the prescribed fee and deposit as contained in the Schedule of Advertising Sign Charges (Schedule A); such deposit shall be refunded when all the advertisement has been removed to the satisfaction of the Municipality. The applicant shall on application submit a copy of all the posters to which the application relates and written details of the streets in which the posters are to be displayed.
- (c) Any person who displays or causes a poster, banner or flag advertisement to be displayed shall comply with the following requirements to the Municipality 's satisfaction:
 - (i) Any advertisement relating to an election, meeting, function or event shall be a maximum size of 600mm high x 450mm wide, shall have a clear height of minimum 2m; and shall be securely fixed to durable hardboard or other approved backing board.
 - (ii) Any banners of flags shall be suspended between non-corrosive pole/s or other approved support/s; and which shall be placed and fastened in such a manner so as not to constitute a danger to any vehicular traffic, pedestrian, person/s or property in any street, public place or Municipality property.
 - (iii) Any person/s or, in the case of election advertising, each political party displaying or causing to display any poster advertisement relating to the same meeting, function or event shall only be permitted one poster per electricity lamp-post. No posters are permitted to be displayed on bridges, traffic lights, traffic signs, natural features, freeways and / or national routes.
 - (iv) Any advertisement relating to an election, including the advertising sign charges applicable to such election advertisements shall be subject to a fixed refundable deposit as determined by the Municipality from time to time.
 - (v) Any advertisement relating to a meeting, function or event other than an election, shall not be displayed for longer than 14 days before the day on which it begins or longer than three days after the day on which it ends. Election advertisements may be displayed from the beginning of the day of declaration of an election to the end of the third day after the election.
 - (vi) The total number of posters displayed at any one time relating to any meeting, function or event may not exceed 100, except in special circumstances and with the consent of Municipality. In the case of election advertisements, no limitation will be placed on the number of posters displayed.
 - (vii) Any advertisement relating to an election, including the advertising sign charges applicable to such election advertisements, shall be on the basis of a written agreement between the Independent Electoral Commission and the relevant political party/ parties.
 - (viii) Banners or flags approved in terms of this section may not be larger than 6m².
 - (ix) Auction posters approved in terms of this section may not be larger than $3m^2$.
 - (x) Banners and flags may be applied for as directional advertising for streetscaping urban areas such as pedestrian malls and gateways or for displaying only the name, corporate symbol and nature of enterprises.

30. Aerial Advertisements

(a) Every person who wishes to display or cause to display an aerial advertisement, except by means of an aircraft, shall submit to the Municipality a written application on the prescribed form and pay the prescribed fees and such application shall be accompanied by:

- Particulars of the content and dimensions of the aerial advertisement and of the aerial devices by means of which the advertisement is to be displayed as well the materials used and method of construction and anchorage;
- Particulars of the intended location with a description of the premises to which the aerial device will be anchored or tethered and details of electricity and telephone poles and cables and other structures within 30m of the point of anchorage;
- (iii) The name and address of the person/s or contractor/s displaying the aerial advertisement and the name and address of the approved competent person in attendance of the aerial device and of its owner;
- (iv) The period and times of intended display;
- (v) Where the applicant is not the owner of the premises to which the aerial device is to be anchored or tethered, the written consent of the owner for such anchoring;
- (vi) Proof of the provision of an automatic deflation device;
- (vii)Adequate public liability insurance to the Municipality 's satisfaction; and
- (viii) Approval and any conditions and requirements prescribed by the national Civil Aviation authority.
- (b) No aerial advertisement shall be displayed or caused to be displayed on, from or over Municipality property, including any street or public place, unless approval has been granted by the Municipality who may impose such conditions as it deems fit.

31. Advertising Vehicles

- (a) Every person who wishes to display or cause to display any advertisement on an advertising vehicle shall annually submit to the Municipality a written application on the prescribed form and pay the prescribed fee, and such application shall be accompanied by:
 - Particulars of the materials of which the advertising sign is made, its dimensions, and the manner of its construction and the method by which it is secured to the advertising vehicle;
 - (ii) The name, address and telephone number of the owner of the vehicle or, if the owner resides or has his place of business outside the boundaries of the Municipality, of the person having control over the vehicle at all times;
 - (iii) A copy of the current vehicles licence issued in respect of such vehicle as well as the registration as required in terms of the Road Traffic Act.
- (b) No advertising vehicle shall be placed or caused to be placed on private property or Municipality Property, including any demarcated parking bay, in a public road or within a road reserve-
 - (i) unless the prior written approval of the Municipality has been obtained in terms of this Bylaws and designated display site(s) have been approved in terms of Municipality 's Advertising Bylaws; and
 - (ii) provided that if no approved designated site(s) exists, Advertising Vehicle signs shall only be permitted to be displayed if they are mobile at all times and comply with legislation and conditions imposed by the Municipality.
- (c) Advertising Vehicle parked on private property for the purpose of storage shall be positioned in such a manner as not to be visible from a street or public place.

- (d) The advertising panel or portion of the vehicle used for transit advertising shall not exceed a cumulative total of 6m² per panel.
- (e) Notwithstanding any provisions of this Bylaws, the Municipality or its authorised officials may, without prior notice, remove an Advertising Vehicle from Municipality Property, and in the case of an unauthorised Advertising Vehicle on private property, the Municipality may serve notice instructing the immediate removal thereof, failing which the Municipality may, without a court order, enter onto the private or Municipality property concerned to remove or arrange for the removal of the advertising vehicle.
- (f) Unless an advertising vehicle impounded by the Municipality in terms of subsection (e) has been reclaimed within a period of three months from the date of notification, such vehicle shall be disposed of by the Municipality to defray any costs involved. Impounded Advertising Vehicles shall only be released by Municipality after all removal costs and fines have been paid in full and a copy of the current licence registration papers have been submitted for verification.

CHAPTER 6

ENFORCEMENTS

32. Lawful instructions

- (1) Failure to comply with a lawful request by an authorised official in accordance with the provisions of this By-law constitutes a contravention of this By-law.
- (2) An authorised official may enter any premises after reasonable notice has been given and at a reasonable time in order to conduct an inspection necessary for the proper enforcement and administration of this By-law.
- (3) In the event of the display of an unauthorised outdoor advertising sign for an event held on private premises, the owner or person in charge of the premises must upon request by authorised official provide the following information:
 - (a) name of event organiser; and
 - (b) any contact details of the event organiser.
- (4) Failure by the owner or person in charge to provide the information contemplated in subsection (3) will result in the owner or person in charge being guilty of an offence.

33. Notice to rectify or remove a sign

- (1) If an outdoor advertising sign contravenes -
 - (a) a provision of this By-law or applicable law;
 - (b) any condition of a permit to display or alter an outdoor advertising sign;
 - (c) an Advertising Control Map or the accompanying schedule of conditions which may be issued in terms of this By-law,
 - (d) the Municipality must serve a contravention notice on the owner or permit holder.
- (2) The contravention notice must direct the owner or permit holder within the time period determined by the Municipality to cease with the unlawful display of the outdoor advertising sign, and may include an instruction to demolish or remove any unauthorised outdoor advertising sign and where necessary rehabilitate the land to its original form.
- (3) The contravention notice contemplated in subsection (1) must-
 - (a) identify the person to whom it is addressed to;
 - (b) provide a description of the immovable property on which the outdoor advertising sign is located;

- (c) indicate whether an approval has or has not been granted for the display of the outdoor advertising sign;
- (d) state that the display of the outdoor advertising sign is illegal and indicate which provision of the By-law, condition or other provision the display of the sign contrives;
- (e) indicate the steps the person must take and the period within which such person must do so; and
- (f) direct the person's attention to the following:
 - (i) that the person could be prosecuted for and convicted of an offence;
 - (ii) that on conviction, the person will be liable for the penalties as provided for; and
 - (iii) that in addition to the conviction and imposition of a penalty, the person could require by an order of the court to demolish or remove the unauthorised outdoor advertising sign and where applicable, allow the Municipality to enter the property to demolish or remove the unauthorised outdoor advertising sign.
- (4) Notwithstanding the provisions of subsection (1), in the event that an outdoor advertising sign
 - (a) constitutes an imminent or irreversible threat or danger or emergency to the environment or the health, safety or well-being of any person, property or the public; or
 - (b) is displayed on Municipal property and has not been approved, the Municipality may immediately take steps to remove, rectify or cover the sign.
- (5) The remedies provided for in this By-law are in addition to any other statutory, common law, criminal or civil remedies that a Municipality may have at its disposal.
- (6) The Municipality may implement a property rates adjustment in accordance with the use of the property where it has confirmed a contravention of this By-law.

34. Recovery of costs

- (1) Where the Municipality removes or rectifies a sign or undertakes a remedial action, the owner and the permit holder shall be liable jointly and severally for the costs incurred by the Municipality in taking such action.
- (2) The recovery of costs contemplated in subsection (1) is in addition to any fine which may be imposed on those persons.
- (3) No person shall be entitled to compensation for any loss or damage arising out of any bona fide action or decision taken by the Municipality or any authorised official in terms of this By-law.

35. Removal of signs and impoundment

- (1) An authorised official may remove and impound an unlawful outdoor advertising sign as provided for in terms of this By-law or in terms of a court order.
- (2) The removal and impoundment of any outdoor advertising sign in terms of subsection (1) may be effected irrespective of whether or not such sign is in the possession or under the control of any third party at the time.
- (3) In the event that any goods to be impounded are attached to immovable property or structure, an authorised official may order any person who appears to be in control of the immovable property or structure to remove the goods to be impounded.
- (4) If the person contemplated in subsection (3) refuses or fails to comply -
 - (a) such person is guilty of an offence; and
 - (b) the authorised official may remove the goods.

- (5) Any authorised official who removes and impounds goods in terms of subsection (1) must issue the permit holder or owner of premises with a receipt which
 - (a) captures the full name, identity number and contact details of the person;
 - (b) states the relevant section of the By-law contravened;
 - (c) itemises and describes the good to be removed and impounded;
 - (d) provides the address where the impounded goods will be kept;
 - (e) states the period of impoundment;
 - (f) states the terms and conditions which must be met to secure the release of the impounded goods;
 - (g) states the impoundment fee to be paid to secure release of the impounded goods;
 - (h) states the terms and conditions on which unclaimed goods will be sold or otherwise disposed of;
 - (i) provides the name and address of a municipal official to whom any representations regarding the impoundment may be made and the date and time by which representations must be made;
 - (j) contains an acknowledgement signed or marked by the person confirming that -
 - (i) the contents of the receipt are correct;
 - (ii) the contents of the receipt have been explained to him or her; and
 - (iii) her or she understands the consequences of impoundment and the requirements for the release of such impounded goods; and
 - (k) contains the name of the authorised official concerned and the date and time of impoundment.
 - (6) An authorised official must, immediately upon removing the goods, transport such goods to the place of impoundment stated on the receipt issued to the person in terms of subsection (5).
 - (7) The Municipality must
 - (a) keep a register of impounded goods at all places of impoundment;
 - (b) immediately enter in the register the:
 - (i) details of the permit holder or owner of premises;
 - (ii) details of the goods removed and impounded, including the condition of such goods;
 - (iii) place and area where such goods were removed from;
 - (iv) name of the authorised official who attended to the removal and impoundment of the goods; and
 - (v) time and date of such removal and impoundment upon the presentation of such goods at the place impoundment.
 - (8) Items which have been impounded may be released after payment of the prescribed impoundment and storage fees.
 - (9) Impounded goods may be disposed of by the Municipality if the owner of the outdoor advertising sign does not, or is unable to pay the impoundment fee within 30 days from the date of impoundment of those goods.
 - (10) If impounded goods are disposed of by the Municipality in terms of subsection (9), the Municipality may, if the goods are claimed by the rightful owner, pay such person the proceeds of the sales less the prescribed impoundment and storage fees.
 - (11) After the 30 day period mentioned in subsection (9) has lapsed, the Municipality must serve a notice on such person concerned advising him or her –

- No. 2733 31
- (a) that the Municipality intends selling his or her impounded goods as a result of his or her failure to secure the release of such goods within the specified time;
- (b) of the date, time and place where representations may be made by the person as to why the Municipality should not sell his or her goods; and
- (c) of the date, time and place of such sale should the person prove to be unsuccessful in his or her attempt to have such goods released as per paragraph (b).

36. Vicarious liability

Where there has been a contravention of this By-law or a condition of permit to display or alter an outdoor advertising sign, the owner of the premises on which an outdoor advertising sign is displayed and the permit holder is deemed to have committed such contravention.

37. Service of notices

- Whenever a notice is required to be served on a person in terms of this By-law, it is deemed to have been effectively and sufficiently served on such person –
 - (a) when it has been delivered to him or her personally;
 - (b) when it has been left at his or her place of residence or business in the Republic of South Africa with a person apparently over the age of 16 years;
 - (c) when it has been posted by registered or certified mail to his or her last known residential or business address in the Republic of South Africa and an acknowledgement of the posting thereof is produced;
 - (d) if his or her address in Republic of South Africa is unknown, when it has served on his or her agent or representative in the Republic of South Africa in the manner contemplated in paragraphs (a), (b) or (c); or
 - (e) if his or her address and agent in the Republic of South Africa are unknown, when it has been affixed to a conspicuous place on the building.
- (2) The date of notification in respect of any notice served in terms of this By-law is -
 - (a) on the fourth day after the postmarked date upon the receipt for registration, when it is served by registered mail;
 - (b) the date of delivery, when it is served on the person personally;
 - (c) the that the notice was left at a person's place of residence or place of business in the Republic with a person apparently over the age of 16 years;
 - (d) the date on which the notice was successfully transmitted, if the document is served by electronic transmission to the e-mail address or facsimile address;
 - (e) where the notice was displayed in a conspicuous place on the property or premises to which it relates, the date on which such notice was posted or affixed to such place; or
 - (f) in the case of a juristic person, to its registered address or principal place of business.

38. Offences

- (1) A person commits an offence if he or she-
 - (a) contravenes any -
 - (i) provision of this By-law or applicable law;
 - (ii) condition of a permit which has been issued to him or her.

- (b) fails to comply with any lawful instruction or notice given in terms of this By-law;
- (c) threatens, resists, interferes with or obstructs any authorised official in the performance of official duties or functions in terms of or under this By-law; or
- (d) deliberately furnishes false or misleading information to an authorised official.
- (2) A person commits a continuing offence if he or she continues with an offence
 - (a) after the notice has been served on him or her in terms of this By-law requiring him or her to cease committing such offence; or
 - (b) continues with an offence after he or she has been convicted of such offence.

39. Penalties

- (1) Any person who is convicted of an offence under this By-law is liable to a fine or imprisonment not exceeding 02 (two) years or to both such fine and imprisonment.
- (2) In the case of a continuing offence, an additional fine or imprisonment for a period not exceeding three months, for each day on which such offence continues or both such fine and imprisonment, will be imposed.

40. Presumptions

Any person charged with an offence in terms of this By-law who is-

- (a) alone, or jointly with any other person, responsible for organising, or in control of any meeting, function or event, to which an outdoor advertising sign relates, is deemed, until the contrary is proved, to have knowingly displayed every unlawful sign displayed in connection with such meeting, function or event or to have caused or allowed it to be so displayed;
- (b) the person whose name appears on an unlawful outdoor advertising sign, or whose product or services are advertised on such sign, is deemed, until the contrary is proved, to have displayed such sign; or to have caused or allowed it to be displayed;
- (c) the owner of any land or building on which any unlawful outdoor advertising sign was or is displayed is deemed, until the contrary is proved, to have knowingly displayed such sign, or caused or allowed it to be displayed;
- (d) in possession of 10 or more identical handbills in a public place is deemed, until the contrary is proved, to be handing out such handbills; and
- (e) the owner of an advertising vehicle parked on private property but in view of a public place is deemed, until the contrary is proved, to have knowingly displayed the outdoor advertising sign on the advertising vehicle.

CHAPTER 7

MISCELLANEOUS PROVISIONS

41. Appeals

- (1) Any person whose rights are affected by a decision by an authorised official in terms of or for the purposes of this By-Law, may appeal against that decision to the Municipal Manager, by lodging written notice of appeal, specifying the grounds of appeal within 21 days of the date on which he or she was notified of that decision.
- (2) The Municipal Manager must promptly commence consideration of the appeal and take a decision thereon within 30 (thirty) days. The Municipal Manager may uphold the appeal, with or without amendment or dismiss the appeal.

- (3) The Municipal Manager must forthwith after a decision has been taken in terms of subsection (2), in writing notify the appellant thereof.
- (4) An appellant, contemplated in subsection (1) may, on being notified of a decision in terms of subsection (2), in writing apply for reasons for the decision and the Municipal Manager must furnish written reasons to the appellant as contemplated in Section 5 of the Promotion of Administrative Justice Act, 2000 (PAJA).

42. Inspections

- (1) In addition to any power of inspection which an authorised official may have in terms of this By-Law, he or she may for any purpose relating to the implementation and enforcement of this By-Law, between 08:00 and 17:00, on any day other than a Sunday or public holiday, carry out an inspection of any advertising sign.
- (2) An authorised official must, before the commencement of, or during an inspection in terms of subsection (1), at the request of the owner of an advertising sign or the owner of a property on which the advertising sign concerned has been erected or is displayed, produce written confirmation of his or her appointment as an authorised official empowered to carry inspections for the purpose of this By-Law.
- (3) An authorised official carrying out an inspection in terms of this By-Law, must conduct himself or herself with strict regard to decency and orderliness and with due regard to any person's rights contained in the Bill of Rights set out in Chapter 2 of the Constitution of the Republic of South Africa, 1996 (Act No. 108 of 1996).

43. Tariffs

The Municipality may determine tariff of charges dealing with any aspect, conduct or action in terms of this By-law and such tariff of charges shall be published in the Provincial Gazette for information after approval thereof by the Municipality.

44. Transitional Provisions

- (1) Any advertising sign that was erected or displayed on the date of commencement of this By-Law that is prohibited by this By-Law, and is not an advertising sign for which the municipality may grant approval, must be removed within 90 days of such date of commencement.
- (2) Where an advertising sign has been erected or displayed on the date of commencement of this By-Law, which, in terms of this By-Law, may not be so erected or displayed without the approval of the municipality or other authority, the owner of the advertising sign must apply to the municipality or the other authority, as the case may be, for such approval, within 90 days of such date of commencement, failing which advertising sign must be removed forthwith. No such application may be made in respect of an advertising sign contemplated in subsection (1).
- (3) If approval for an advertising sign contemplated in subsection (2) has been refused, the owner must remove it within 30 days of receipt of notification of such refusal. Where such a notification has been posted by registered post, the owner will be deemed to have received it eight days after posting thereof.
- (4) All approved signs already in existence on the publication of this By- Law shall within a period of one(1) year after such promulgation, be removed or corrected to comply with the said By-Law.

45. Delegation of Powers

- 1. Subject to the system of delegations adopted by Council in line with section 59 of the Municipal Systems Act, any power, function or duty conferred upon any person or structure by this By-Law, may be delegated to any staff member or structure by the Municipality.
- 2. Any delegations contemplated in this section must be recorded in the Register of Delegations which must contain the following information –

- (a) person or structure issuing the delegation or sub-delegation;
- (b) recipient of the delegation, or sub- delegation and
- (c) conditions attached to the delegation or sub- delegation.

46. Short Title and Commencement

This By-law is called the JOZINI MUNICIPALITY OUTDOOR ADVERTISING BY-LAW, 2024 and will come into operation on a date of publication in the Provincial Gazette.

PROVINCIAL NOTICES • PROVINSIALE KENNISGEWINGS

PROVINCIAL NOTICE 785 OF 2024





1st & 18th Floors, Marine Building, 22 Dorothy Nyembe Street, Durban 4000 Redlands Estate, No 1 George Macfarlane Lane, Wembley, Pietermaritzburg, 3201 Tel : +27 (031) 583 1800 (031) 302 0636 (033) 345 2714

KWAZULU-NATAL ECONOMIC REGULATORY AUTHORITY NOTICE OF APPLICATIONS RECEIVED

In terms of Section 34, read with Regulation 14 of the KwaZulu-Natal Gaming and Betting Act, 2010 (Act No. 8 of 2010) as amended, notice is hereby given of the following applications:

1. RELOCATION OF PRIMARY BETTING BUSINESSES TO OTHER PREMISES

In terms of sections 4 (1) (b) and 4 (3), read with section 4 (4) of the Promotion of Administrative Justice Act, 2000 (Act No.3 of 2000) as amended, notice is hereby given of applications in terms of Section 44 (1) read with section 120 (1) of the KwaZulu-Natal Gaming and Betting Act, 2010 (Act No.8 of 2010) as amended for relocation of the below mentioned businesses:

- 1.1 Hollywood Sportsbook KZN (Pty) Ltd: Bookmaking Right Uthun1 and Gold Circle (Pty) Ltd trading as Hollywoodbets Empangeni Tab Agency TOTA/000234. Type A Site Operator Licence SOP0096. Current address: Shop 9 Domino Building, 4 Church Street, Empangeni. Proposed address: Shop A,18-20 Union Street, Empangeni.
- 1.2 Hollywood Sportsbook KZN (Pty) Ltd: Bookmaking Right Ethek 43 and Gold Circle (Pty) Ltd t/a Hollywood Argyle Tab Agency TOTA/000234.Type A Site Operator Licence SOP0599. Current address: Linze Road, Greyville. Proposed address: 15 Marshall Crescent, Greyville.
- 1.3 Heather Jane Mcculloch: Bookmaking Right Ethek50. Current address: Unit 5, 115 Marshall Drive, Mount Edgecombe, Durban. Proposed address: 107 Marshall Drive, Mount Edgecombe, Durban

2. Public inspection of applications

The above-mentioned applications will, subject to any ruling by the Authority to the contrary in accordance with the provisions of section **30** of the KwaZulu-Natal Gaming and Betting Act, 2010 (Act No. 08 of 2010), be open for public inspection at the offices of the Authority at the address mentioned below for the period from **12 September 2024 to 02 October 2024**.

The KZN Economic Regulatory Authority, Redlands Estate, 1 George MacFarlane, Wembley, Pietermaritzburg and The KZN Economic Regulatory Authority, 22 Dorothy Nyembe Street, Durban

3. Invitation to lodge representations

Interested persons are hereby invited to lodge any representations in respect of this application by no later than **16:00** on **02 October 2024**. Representations should be in writing and must contain at least the following information:

- (a) The name of the applicant to whom the representations relate
- (b) The ground(s) on which representations are made.
- (c) The name, address and telephone number of the person submitting the representations.
- (d) An indication as to whether or not the person making the representations wishes to make oral representations when the Authority hears the application.

Any representations that do not contain all of the information referred to in paragraph 3 above, will be deemed not to have been lodged with the Authority and will not be considered by the Authority. Representations should be addressed to:

By Post: The Chief Executive Officer, KwaZulu-Natal Economic Regulatory Authority, Private Bag X9102, Pietermaritzburg, 3200

Hand delivered: The Chief Executive Officer, The KZN Economic Regulatory Authority, Redlands Estate, 1 George MacFarlane, Wembley, Pietermaritzburg.

PROVINSIALE KENNISGEWING 785 VAN 2024





1st & 18th Floors, Marine Building, 22 Dorothy Nyembe Street, Durban 4000 Redlands Estate, No 1 George MacIarlane Lane, Wembley, Pietermaritzburg, 3201 Tel:+27 (031) 583 1800 (031) 302 0636 (033) 345 2714

KWAZULU-NATAL ECONOMIC REGULATORY AUTHORITY KENNISGEWING VAN AANSOEKE ONTVANG

In terme van Artikel 34, gelees met Regulasie 14 van die KwaZulu-Natal Dobbelary en Weddery, 2010 (Wet No 8 van 2010), word hierby kennis gegee van die volgende aansoeke.

1. VERSKUIWING VAN PRIMÊRE VERBINTENIS BESIGHEID NA ANDER PERSELE

Ingevolge van artikel 4 (1) (b) en 4 (3), saamgelees met artikel 4 (4) van die Promotion of Administrative Justice Act, 2000 (Act No.3 of 2000) soos gewysig, kennisgewing word hiermee gegee van die aansoek ontvang ingevolge artikels 44 (1) en 120 (1) van die KwaZulu-Natal Dobbelary en Weddery Wet, 2010 (Wet No 8 van 2010):

- 1.1 Hollywood Sportsbook KZN (Pty) Ltd: Bookmaking Right Uthun1 and Gold Circle (Pty) Ltd trading as Hollywoodbets Empangeni Tab Agency TOTA/000234. Type A Site Operator Licence SOP0096. Current address: Shop 9 Domino Building, 4 Church Street, Empangeni. Proposed address: Shop A,18-20 Union Street, Empangeni.
- 1.2 Hollywood Sportsbook KZN (Pty) Ltd: Bookmaking Right Ethek 43 and Gold Circle (Pty) Ltd t/a Hollywood Argyle Tab Agency TOTA/000234.Type A Site Operator Licence SOP0599. Current address: Linze Road, Greyville. Proposed address: 15 Marshall Crescent, Greyville.
- 1.3 Heather Jane Mcculloch: Bookmaking Right Ethek50. Current address: Unit 5, 115 Marshall Drive, Mount Edgecombe, Durban. Proposed address: 107 Marshall Drive, Mount Edgecombe, Durban

2. Openbare inspeksie van aansoeks

Die aansoekes lê, behoudens enige teenstrydige reëling deur die gesag in ooreenstemming met die bepalings van artikel **30** van die KwaZulu-Natal Dobbelary en Weddery Wet, 2010 (Wet No. 08 van 2010), vir openbare inspeksie ter insae by die kantoor van die gesag by die ondergemelde adres vir die tydperk van **12 September 2024 tot 02 Oktober 2024**

Die KZN Economic Regulatory Authority, Redlands Estate, 1 George MacFarlane, Wembley, Pietermaritzburg Die KZN Economic Regulatory Authority, 22 Dorothy Nyembe Street, Durban

3. Uitnodiging om vertoë te rig

Belanghebbende persone word hierby uitgenooi om enige vertoë ten opsigte van die aansoekers te rig teen nie later as 16:00 op **02 Oktober 2024**. Vertoë moet skriftelik geskied en moet minstens die volgende inligting bevat:

- (a) Die name van die aansoeker waarop die vertoë betrekking het;
- (b) Die grond(e) waarop die vertoë berus;
- (c) Die naam, adres en telefoonnommer van die persoon wat die vertoë rig en
- (d) 'n Aanduiding of die persoon wat die vertoë rig ook mondelikse vertoë wil rig, aldan nie, wanneer die gesag die aansoek aanhoor.

Enige vertoë wat nie al die besonderhede bevat wat in paragraaf 3 vermeld word nie, sal geag word nie by die gesag ingedien te wees nie en sal nie deur die raad oorweeg word nie.

4. Vertoë moet gerig word aan:

Per Pos: Die Hoof- Uitvoerende Beampte, KZN Economic Regulatory Authority, Private sak 9102, Pietermaritzburg, 3200 **Handaftlewerings:** Die Hoof- Uitvoerende Beampte, KZN Economic Regulatory Authority, Redlands Estate, 1 George MacFarlane, Wembley, Pietermaritzburg.





1st & 18th Floors, Marine Building, 22 Dorothy Nyembe Street, Durban 4000 Redlands Estate, No 1 George Macfarlane Lane, Wembley, Pietermaritzburg, 3201 Tel : +27 (031) 583 1800 (031) 302 0636 (033) 345 2714

KWAZULU-NATAL ECONOMIC REGULATORY AUTHORITY ISAZISO NGEZICELO EZAMUKELIWE

NgokweSigaba 34, esifundwa kanye noMthethonqubo we-14 woMthetho weMidlalo yeMali nokuBhetha waKwaZulu-Natali, 2010 (uMthetho No. 8 wezi-2010), ngalokhu kunikezwa isaziso ngalezi zicelo ezilandelayo:

1. ISICELO SOKUSHINTSHWA KWEZINDAWO YOKUSEBENZELA

Ngokwezigaba 4 (1) (b) kanye no-4 (3), ezifundwa nesigaba 4 (4) soMethetho Wokukhuthaza Ubulungiswa Bokuphatha, 2000 (uMthetho No. 3 ka-2000) njengoba uchitshi yelwe, ngalokhu kukhishwa isaziso ngezicelo. NgokweSigaba 44 (1) esifundwa nesigaba 120 (1) so Mthetho weMidlalo yeMali nokuBhetha waKwaZulu-Natali, 2010 (uMthetho No. 8 wezi-2010 njengoba uchitshiyelwe ukuze kuthuthwe la mabhizinisi ashiwo ngezansi:

- 1.1 Hollywood Sportsbook KZN (Pty) Ltd: Bookmaking Right Uthun1 and Gold Circle (Pty) Ltd trading as Hollywoodbets Empangeni Tab Agency TOTA/000234. Type A Site Operator Licence SOP0096. Current address: Shop 9 Domino Building, 4 Church Street, Empangeni. Proposed address: Shop A,18-20 Union Street, Empangeni.
- 1.2 Hollywood Sportsbook KZN (Pty) Ltd: Bookmaking Right Ethek 43 and Gold Circle (Pty) Ltd t/a Hollywood Argyle Tab Agency TOTA/000234.Type A Site Operator Licence SOP0599. Current address: Linze Road, Greyville. Proposed address: 15 Marshall Crescent, Greyville.
- 1.3 Heather Jane Mcculloch: Bookmaking Right Ethek50. Current address: Unit 5, 115 Marshall Drive, Mount Edgecombe, Durban. Proposed address: 107 Marshall Drive, Mount Edgecombe, Durban

2. Ukuhlolwa kwezicelo ngumphakathi

Lezi zicelo ezibalulwe ngenhla, kuye ngokuhambisana nanoma yisiphi isinqumo seSiphathimandla esiphikisayo ngokwezinhlinzeko zesigaba 34 soMthetho wezokuGembula waKwaZulu-Natali ka2010 (uMthetho No. 08 ka 2010), izicelo zizokwazi ukubonwa ngumphakathi emahhovisi eSiphathimandla kuleli kheli elibhalwe ngezansi esikhathini esisukela kumhla zingu **12 kuMandulo 2024** kuya mhla zingu **02 kuMfumfu 2024**.

The KZN Economic Regulatory Authority, Redlands Estate, 1 George MacFarlane, Wembley, Pietermaritzburg, naku The KZN Economic Regulatory Authority, 22 Dorothy Nyembe Street, Durban

3. Isimemo sokwenza izethulo

Abantu abanentshisekelo bayamenywa ukuba benze izethulo lungakadluli mhla zinga **02 kuMfumfu 2024** ngaphambi **kwehora lesine ntambama**. Izethulo kufanele zibhalwe futhi zibe nalemininingwane elandelayo:

- (a) Igama lomfakisicelo izethulo eziqondene naye;
- (b) Izizathu izethulo ezenziwa ngaphansi kwazo;
- (c) Igama, ikheli kanye nenombolo yocingo yomuntu oletha izethulo; kanye;
- (d) Nokubalula ukuthi umuntu owenza izethulo ufisa ukwenza izethulo ngomlomo uma iSiphathimandla silalela izicelo.

Noma iziphi izethulo ezingaluqukethe lonke lolu lwazi olubalulwe endimeni 3 ngenhla zizothathwa ngokuthi azikaze zethulwe kwiSiphathimandla futhi iSiphathimandla angeke sizicubungule. Izethulo kufanele zithunyelwe ku:

Ngeposi: The Chief Executive Officer, KZN Economic Regulatory Authority, Private Bag X9102, Pietermaritzburg, 3200

Ngesandla: The Chief Executive Officer, The KZN Economic Regulatory Authority, Redlands Estate, 1 George MacFarlane, Wembley, Pietermaritzburg

PROVINCIAL NOTICE 786 OF 2024

	transport Department:		
Alloung And	Transport Province of KwaZulu-Natal		REGION: ALL
1) Application N	umber: APP0180411	2)	Gazette Number: LGKZNG20-2024-AUG
3) Applicant: BS ID NO. 760524 Association: 1		4)	Applicant Address: 1200 OWELL PL WELBEDACHT EAST 4092
5) Existing Licer ID NO. NOT A	CE HOIDER: NOT APPLICABLE PPLICABLE	6)	Existing Licence Holder Address: NOT APPLICABLE
7) Type of applic	ation: NEW OPERATING LICENCE	8)	Operating Licence Number: LGKZN1601000449
9) Vehicle Type:	BUS	10)	1 X 36+ (SEATED) + 0 (STANDING)
11) Region: ETHE	KWENI AND ILEMBE		
INNER: NEAR OUTER: RAJM OUTWARDS: M C MOODLE' 601, 592,501, ALONG ROAD STREET, MOB ALTERNATIVE LEICESTER R ROAD, RAJMA INWARDS: RAJMAHALRCROSS ROUTE WO CROSSMOOR OUTWARDS: CROSSMOOR OUTWARDS: CROSSMOOR OUTWARDS: CROSSMOOR OUTWARDS: CROSSMOOR OUTWARDS: CROSSMOOR OUTWARDS: CROSSMOOR OUTWARDS: CROSSMOOR OUTWARDS: CROSSMOOR OUTWARDS: CROSSMOOR OUTWARDS: CROSSMOOR OUTWARDS: CROSSMOOR OUTWARDS: CROSSMOOR OUTWARDS: CROSSMOOR OUTWARDS: CROSSMOOR OUTWARDS: CROSSMOOR OUTWARDS: CROSSMOOR OUTWARDS: CROSSMOOR OUTWARDS CROSSMOOR INTO ROAD 11 ROAD 1012, TI BAYVIEW STA STATION INTC ROAD, MEREE ALTERNATIVE (LEICESTER F TRAVENSCOF ALTERNATIVE FTRAVENSCOF ALTERNATIVE FTRAVENSCOF ALTERNATIVE FTRAVENSCOF ALTERNATIVE FTRAVENSCOF ALTERNATIVE FTRAVENSCOF ALTERNATIVE FTRAVENSCOF ALTERNATIVE FTRAVENSCOF ALTERNATIVE FTRAVENSCOF ALTERNATIVE ALONG RAJM. ROUTE THREI CROSSMOOR INVARDS CROSSMOOR INVARDS CROSSMOOR INTO ROADSI ALTERNATIVE LEICESTER F RAJMAHAL HC RAJMAHAL HC	336 (R.K.KHAN HOSPITAL) THEN INTO ROAD 301, 1020, 11 5 1012, 1009, ACROSS HIGGINSON HIGHWAY, GRIMS LY: DAD, PENDLEBURY ROAD, S.A.CLOTHING, OVER THE BRI HAL ROAD TO TERMINAL POINT NEAR RAJMAHAL HOTE JAD, DHARWAR ROAD, HIMALAYA ROAD OVER THE BRIDL LY: ROAD TO GRIMSBY ROAD, HIGGINSON HIGHWAY, THEN STATION, CHATSWORTH TO RAJMAHAL HOTEL, MEREB STATION, CHATSWORTH ALONG ROAD 917, ACF 301, 336 (R.K.KHANS HOSPITAL) CHATSGLEN STATION, F 20, ALONG ROAD 1020 INTO ROAD 1009, ALONG ROAD 102, 100N, ALONG ROAD 301 INTO 302, ALONG ROAD 302, INT 100N, ALONG ROAD 301 INTO 302, ALONG ROAD 302, INT 100N, ALONG ROAD 301 INTO 302, ALONG ROAD 302, INT 100N, ALONG ROAD 301 INTO 302, ALONG ROAD 302, INT 100N, ALONG ROAD 301 INTO 302, ALONG ROAD 302, INT 100N, ALONG ROAD 301 INTO 302, ALONG ROAD 302, INT 100N, ALONG ROAD 301 INTO 302, ALONG ROAD 302, INT 100N, ALONG ROAD 302, INT 100N, ALONG ROAD 302, INT 100N, ALONG ROAD 301 INT 303, ALONG ROAD 302, INT 100N, ALONG ROAD 301 INT 303, ALONG ROAD 302, INT 110N, ALONG ROAD 301, INT 301 TERMINUS TO C 111 STO HAREBANK STATION. UNIT 3B TERMINUS TO C 112 TO MEREBANK STATION. UNIT 3B TERMINUS TO C 113 S06 (R.K.KHAN HOSPITAL) CHATSGLEN STATION, AL 113 S06 (R.K.KHAN HOSPITAL) CHATSGLEN STATION, AL 123 TO WESTCLIFFE STATION. UNIT 67/9 TERMINUS TO 113 305 (R.K.KHAN HOSPITAL) CHATSGLEN STATION, AL 124 CADAD 1020, ALONG ROAD 1020 INTO GOAD 1020, INTO 134 (R.K.KHAN HOSPITAL) CHATSGLEN STATION, AL 135 MALENGANG ROAD 1020 INTO ROAD 1009, ALONG 1301, 35 GRIKK STATION 1301, SCHATSGLEN STATION 1302 MEREBANK STATION 1303 MEREBANK STATION 1303 MESTCLIFF STATION 1304 MESTCLIFF STATION 1305 MESTCLIFF STATION 1305 MESTCLIFF STATION 1305 MESTCLIFF STATION 1305 MESTCLIFF STATION 1305 MESTCLIFF STATIO	BANK. IG ROAD 917, 009, (CHILDRE) SS 301, 302, 20 SBY ROAD, SC NIDGE NEAR M L IGE INTO SOU ICE VIA OUTW ANK: ROSS HIGGINS ROAD 336, INTI 009 (CHILDRE) 20 ALONG RO 10 ROAD 2011 HEIGHTS DRIV HATSGLEN STAT ISTATION. ISTATION. ISTATION. ISTATION. ISTATION. ISTATION. ISTATION. ISTOCROSSI ROUTE TO TEI ANK. ROSS HIGGIN: ONG ROAD 33 CHILDRON INTO I ALAYA ROAD, ALAYA ROAD, ALAYA ROAD,	ACROSS HIGGINSON HIGHWAY INTO ROADS 601, 901, 751, 701, IN'S CLINIC AND CITY TREASURER'S OFFICE) THEN RETURN 11, 257, ROAD 101 ALONG ROAD 101 INTO IMPALA DRIVE, MERIT 90TH COAST ROAD. EREBANK RAILWAY STATION INTO HIMALAYA ROAD TO DHARWAR ITH COAST ROAD. (ARDS ROUTE TO TERMINAL POINT AT M C MOODLEY'S STORE, SON HIGHWAY INTO ROADS 601, 901, 751, 701, 601, 502, 501 THEN D ROAD 301, WESTCLIFF STATION, ACROSS HIGGINSON HIGHWAY IN'S CLINIC AND CITY TREASURER'S OFFICE) THEN UPN BACK AT AD 1020 ACROSS HIGGINSON HIGHWAY, INTO ROAD 301 TO NTO ROADS 257, ROAD 101, ALONG ROAD 101TO HAVENSIDE 'E INTO HIGGINSON HIGHWAY, GRIMSBY ROAD, SOUTH COAST 'INTO DHARWAR ROAD, BIKANER ROAD, BADULLA ROAD, IR RAJMAHAL HOTEL. S AND WHEN REQUIRED IN CONJUNCTION WITH THE RAIL 'ATION. ION. TATION. 3 STATION. 3 STATION.



transport Department: Transport

GAZETTE LGKZNG20-2024-AUG

REGION: ALL

Province of KwaZulu-Natal

CHATSWORTH, UNIT 11 TO JACOBS AND CLAIRWOOD INDUSTRIAL AREAS: OUTWARDS

FOM ROAD 1150, UNNAMED ROAD INTO ROADS 1101, 1124, 935, 917, 601, 901, 751, 701, 601, INTO HIGGINSON HIGHWAY, GRIMSBY ROAD, SOUTH COAST ROAD ALTERNATIVELY

I FICESTER ROAD, OVER THE BRIDGE INTO HIMAI AVA BOAD, I ANSDOWNE ROAD, I ERWICK ROAD, CHAMBERI AIN ROAD, MILNER STREET, BAI FOUR INVARDS:

ALONG SOUTH COAST ROAD, GRIMSBY ROAD, HIGGINSON HIGHWAY THENCE VIA OUTWARDS TO TERMINAL POINT AT ROAD 1150, UNIT 11. ROUTE FOUR

UUIT 11 TO AMALGAMATED PACKAGING INDUSTRIES LIMITED OUTWARDS: ALONG UNNAMED ROADS 1101, 1124, 935, 917, 601, 901, 751, 701, 601, 502, 501, 336, 301, HIGGINSON HIGHWAY, GRIMSBY ROAD, LEICESTER ROAD, KYDOWN ROAD, SOUTH COAST ROAD, AMALGAMATED PACKAGING INDUSTRIES LTD. INWARDS

SOUTH COAST ROAD, GRIMSBY ROAD, HIGGINSON HIGHWAY TO TERMINUS POINT

UNIT 9 TO S.A. CLOTHING, SHOE CORPORATION, MAN ABOUT TOWN AND BEACON SWEETS.

OUTWARDS: UNIT 9 ROUTE 917 TO S.A. CLOTHING, SHOE CORPORATION, MAN ABOUT TOWN AND BEACON SWEETS, DIRECT VIA ROADS 601, 901, 751, 701, 601, HIGGINSON HIGHWAY, GRIMSBY RIAD, SOUTH COAST ROAD AND RETURN. ROUTE SIX UNIT 6, CHATSWORTH TO JACOBS AND CLAIRWOOD INDUSTRIAL AREAS:

INNER: CHATSWORTH UNIT 9, 917

OUTER: JACOBS AND CLAIRWOOD INDUSTRIAL AREAS. OUTWARDS:

COMMENCING AT ROAD 917, UNIT 9 CHATSWORTH ALONG ROAD 917 ACROSS HIGGINSON HIGHWAY INTO ROADS 601, 901, 751, 701, 601 THEN INTO HIGGINSON HIGHWAY ALONG HIGGINSON HIGHWAY, GRIMSBY ROAD, SOUTH COAST ROAD, AI TERNATIVELY

LEICESTER ROAD, PENDLEBURY ROAD THEN OVER THE BRIDGE INTO HIMALAYA ROAD, LANSDOWNE ROAD, LERWICK ROAD, CHAMBERLAIN ROAD, JACOBS ROAD, DAYAL ROAD, SIRDAR ROAD TO ITS JUNCTION WITH GRIMSBY ROAD, MOBENI. INWARDS:

ALONG SOUTH COAST ROAD, GRIMSBY ROAD, HIGGINSON HIGHWAY THENCE VIA OUTWARDS ROUTE TO TERMINAL POINT AT ROAD 917, UNIT 9, CHATSWORTH ROUTE SEVEN

UNIT 7 CHATSWORTH TO JACOBS AND CLAIRWOOD INDUSTRIAL AREA.

OUTWARDS ALONG ROAD 701 TO ITS JUNCTION WITH THE SLIPWAY, ALONG THE SLIPWAY TO ITS JUNCTION WITH HIGGINSON HIGHWAY TO ITS JUNCTION WITH GRIMSBY ROAD TO ITS JUNCTION WITH LEICESTER ROAD TO ITS JUNCTION WITH PENDLEBURY ROAD, ACROSS SOUTH COAST ROAD TO HIMALAYA ROAD TO ITS JUNCTION WITH LANSDOWNE ROAD, ALONG LANSDOWN ROAD TO ITS JUNCTION WITH LERWICK ROAD ALONG LERWICK ROAD TO HIMALAYA JUNCTION WITH CHAMBERLAIN ROAD TO ITS JUNCTION, WITH JACOBS ROAD, ALONG JACOBS ROAD TO ITS JUNCTION WITH DAYAL ROAD ALONG DAYAL ROAD TO ITS JUNCTION WITH SUDATION WITH JACOBS ROAD, ALONG SOUTH COAST ROAD, ALONG SOUTH COAST ROAD TO ITS JUNCTION WITH SUDATION WITH JACOBS ROAD, ALONG SUDATION WITH DAYAL ROAD ALONG DAYAL ROAD TO ITS JUNCTION WITH SUDATION WITH JACOBS ROAD, ALONG SOUTH COAST ROAD TO ITS JUNCTION WITH SUDATION WITH JACOBS ROAD, ALONG SUDATION WITH DAYAL ROAD ALONG DAYAL ROAD TO ITS JUNCTION WITH SUDATION WITH JACOBS ROAD TO ITS JUNCTION WITH COAST ROAD, ALONG SOUTH COAST ROAD TO ITS JUNCTION WITH GRIMSBY ROAD AND THEN TO THE TERMINAL POINT.

CROSSMOOR STATION, UNIT 11, CHATSWORTH TO PINETOWN, NEW GERMANY INDUSTRIAL AREAS AND PINETOWN HILL STREET BUS RANK. OUTWARDS:

FROM UNIT 11, CROSSMOOR RAILWAY STATION, ALONG ROADS 1121, 935, 1124, 1117, 1118, HIMALAYA ROAD DRIVE, KLAARWATER ROAD, ROAD 1101,

UNNAMED ROAD, HOUSSINGON HAILWAT OTATION, ALCONG NOADS 1721, 355, 1724, 1717, 1716, 1110, 1110, 1100, 1700, INWARDS

FOM NEW GERMANY TO CHATSWORTH OR FROM PINETOWN HILL STREET BUS RANK TO UNIT 11, CROSSMOOR, CHATSWORTH.

ROUTE EIGHT (B) R.K.KHAN HOSPITAL AND UNIT 11 TO PINETOWN INDUSTRIAL AREAS, NEW GERMANY.

CONMARDS. CROSSMOOR STATION, UNIT 11 CHATSWORTH AND PINETOWN, NEW GERMANY INDUSTRIAL AREAS AND PINETOWN VIA OUTWARDS UNIT 11 CROSSMOOR RAILWAY STATION ALONG ROADS 1124, 935, 1101, 1117, 1118, KLAARWATER ROAD, 1101, UNNAMED ROAD, HIGGINSON HIGHWAY, MARIANHILL ROAD, RICHMOND AVENUE, GILLITS ROAD, REGINA ROAD, RICHMOND ROAD, OLD MAIN ROAD. ALTERNATIVELY:

OLD MAIN ROAD RICHMOND ROAD, GILLITS ROAD.

ALTERNATIVELY: CROMPTON STREET, SHEPSTONE ROAD, BLAZE ROAD, RICHMOND AVENUE, PINESIDE ROAD, ESCOMBE ROAD, OLD MAIN ROAD, MARIANHILL ROAD TO TERMINAL POINT AT CROSSMORR STATION UNIT 11, CHATSWORTH. INWARDS

NEW GERMANY TO CHATSWORTH OR PINETOWN TO CHATSWORTH WITH EXTENSION OF ROUTE FROM CROSSMOOR RAILWAYS STATION ALONG ROAD 917, 601, 901, 751, 701, 601, 917, R.K.KHAN HOSPITAL AND RETURN ALONG THE SAME ROUTE. SUBJECT TO THE RESTRICTION THAT ON THE FORWARD JOURNEY TO PINETOWN NO PASSENGERS TO BE PICKED UP BETWEEN SHALLCROSS GARAGE AND PINETOWN AND ON THE RETURN JOURNEY NO PASSENGERS BE SET DOWN BETWEEN THE ABOVE MENTIONED POINTS.

DEMAT SHALLCROSS TO JACOBS AND CLAIRWOOD INDUSTRIAL AREA:

COMMENCING

DEMAT, OLD SHALLCROSS SCHOOL, HIGGINSON HIGHWAY, UNNAMED, KLAARWATER ROAD, M C MOODLEY'S STORE, SHALLCROSS, 1101, 1124, 936, 917, 801, 901, 751, 701, 801, HIGGINSON HIGHWAY, GRIMSBY ROAD, SOUTH COAST ROAD. ALTERNATIVELY: LEICESTER ROAD, PENDLEBURY ROAD, HIMALAYA ROAD, LANSDOWNE ROAD, LERWICK ROAD, CHAMBERLAIN ROAD, DOVES, COLLINGWOOD,

SOUTH COAST ROAD ALTERNATIVELY

CHAMBERLAIN ROAD, MILNER STREET, BLAFOUR ROAD, JACOBS, DAYAL ROAD, SIRDAR ROAD, SOUTH COAST ROAD TO TERMINAL AT DEMAT. ROUTE TEN

HOUTE TEN CHATSWORTH UNIT 7 TO PINETOWN AND NEW GERMANY INDUSTRIAL AREA: ALONG ROADS 701, 751, 901 OR 918, 601, 917, 934, 1124, 901, GREND STREET, UNNAMED ROAD, HIGGINSON HIGHWAY, MARIANHILL ROAD, RICHMOND



transport GAZETTE Department: LGKZNG20-2024-AUG Transport **REGION: ALL** Province of KwaZulu-Natal WHEN ON THE FORWARD AND BETURN JOURNEY TO AND FROM VIKING CLOTHING MANUFACTURERS. WHEN ON THE FORWARD AND RETURN JOURNEY TO AND FROM VIKING CLOTHING MANUFACTURERS. ROUTE SEVENTEEN (B) CHATSWORTH UNIT 1, 2, 3, 10 TO VIKING CLOTHING MANUFACTURERS: FROM ROADS 1009 AND 1012 CORNER ALONG ROAD 1009 TO ROADS 1021, 1020, 301, 302, 201, 257, 101 HIGGINSON NHIGHWAY, GRIMSBY ROAD, SOUTH COAST ROAD, THEN INTO SIRDAR ROAD INTO ARCHARY ROAD TO VIKING CLOTHING MANUFACTURERS. SUBJECT TO THE RESTRICTION THAT NO INTERMEDIATE PASSENGERS TO BE PICKED UP OR SET DOWN ON THE EAST OF SOUTH COAST WHEN ON THE FORWARD AND RETURN JOURNEYS TO AND FROM VIKING CLOTHING MANUFACTURERS. ROUTE EIGHTEEN (A) SHALLCROSS TO STUDENT PRINCE MANUFACTURES, JACOBS OUTWARDS: GOPAG'S STORE, SHALLCROSS GOPAG'S STORE, SHALLCROSS, KLAARWATER ROAD, GRANADA STREET TURN INTO ROADS 1101, 917 ALTERNATIVELY: ROADS 1124, 936, 917, TO ROADS 601, 901, 751, 701, 601, 502, 501, 336 SLIPWAY HIGGINSON HIGHWAY, GRIMSBY ROAD, SOUTH COAST ROAD. ALTERNATIVELY ALTENNATIVELY: LEICESTER ROAD, PENDLEBURY ROAD, HIMALAYA ROAD, LANSDOWNE ROAD TO STUDENT PRINCE MANUFACTURERS. SUBJECT TO THE RESTRICTION THAT NO INTERMEDIATE PASSENGERS TO BE PICKED UP OR SET DOWN ON THE EAST OFSOUTH COAST ROAD WHEN ON THE FORWARD AND RETURN JOURNEYS TO AND FROM STUDENT PRINCE MANUFACTURERS. ROUTE EIGHTEEN (B) NUIT 10 CHATSWORTH TO STUDENT PRINCE MANUFACTURERS OUTWARDS: FROM ROADS 1009, AND 1012 CORNER, ALONG ROAD 1009 TO ROAD 1021, 1020, 301, 302, 201, 257, 101, HIGGINSON HIGHWAY, GRIMSBY ROAD, SOUTH COAST ROAD. ALTERNATIVELY LEICESTER ROAD, PENDLEBURY ROAD, HIMALAYA ROAD, LANSDOWNE ROAD TO STUDENT PRINCE MANUFACTURERS. SUBJECT TO THE RESTRICTION THAT NO INTERMEDIATE PASSENGERS TO BE PICKED UP OR SET DOWN ON THE EAST OF SOUTH COAST ROAD WHEN ON THE FORWARD AND RETURN JOURNEY TO AND FROM STUDENT PRINCE MANUFACTURERS. ROUTE NINETEEN CAHTSWORTH TO SOUTH COAST CENTRAL MANUFACTURERS, CLAIRWOOD. FROM THE INTERSECTION OF GRANADA STREET AND ROAD 1101 TO ROAD 336 ALTERNATIVELY: TO FACTORY, SOUTH CENTRAL MANUFACTURERS, CLAIRWOOD. INIW/ARDS FROM THE FACTORY, BLAMEY ROAD, HANSON DRIVE, SOUTH COAST ROAD VIA ABOVE ROUTE TO CHATSWORTH. ROUTE TWENTY CROSSMORR STATION. CHATSWORTH TO DEMAT OTTWARDS: FROM CROSSMORR STATION, CHATSWORTH TO DEMAT AND RETURN VIA ROADS 917, 934, 1101, 1117, 1118, GOPAG'S STORE. ALTERNATIVELY: ROADS 917, 936, 924, 1101, GRANADA STREET, KLAARWATER ROAD, HIMALAYA ROAD, GOPAG'S STORE, TURN AROUND INTO HIMALAYA ROAD, KLAARWATER ROAD, GRANADA STREET, UNNAMED ROAD, HIGGINSON HIGHWAY TO DEMAT. ROUTE TWENTY ONE ROUTE TWENTY ONE CHATSWORTH (INTERSECTION OF ROAD 751 AND ROAD 901) TO UNIT 6 CLINIC. CHILDREN AND MENTAL CLINIC FROM THE INTERSECTION OF ROADS 751 AND ROAD 901, ALONG ROAD 901 TO ROAD 602 TO ROAD 336, FROM THE INTERSECTION OF ROAD 917 AND 201 YE INTERNET IN THE WALE NOT THE RESECTION OF HOAD 301, ALONG HOAD 301 TO HOAD 301 TO HOAD 325, FHOM THE INTERSECTION OF HOAD 307 AND 393 TO DEMAT VIA ROADS 936, 1101, 1117, 1118, GOPAG'S STORE, HIMALAYA DRIVE, KLAARWATER ROAD, GRANADA STREET, HIGGINSON HIGHWAY, UNNAMED ROAD TO DEMAT. ROUTE TWENTY TWO UNIT 10 CHATSWORTH TO BRIVIK BROS. PINETOWN OUTWARDS GRANADA 1021 VIA HIGGINSON HIGHWAY, INTO ROADS 201, 302, 301, 336, 601, 701, 751, 901, 601, 917, 934, 1101, 1117, 1118, HIMALAYA DRIVE, GRANADA STREET, HIGGINSON HIGHWAY, MARIANHILL ROAD TO FACTORY AT BRIVIK BROS, PINETOWN. INWARDS BRIVIK BROS. PINETOWN TO CHATSWORTH ALONG THE SAME BOUTE. ROUTE TWENTY THREE SHALLCROSS TO PLAYTEX AFRICA (PTY) LTD EMPLOYEES OF PLAYTEX ONLY INWARDS: GOPAG'S STORE, SHALLCROSS, HIMALAYA DRIVE, KLAARWATER ROAD, GRANADA STREET, ROADS 1101, 1124, 936, 917 GUFAGS STORE, STREET, STREET, STREET, STREET, SUPERATING STORE, STREET, STREET, STREET, SUPERATION TO BRUNING PLACE ROADS 1101, 934, 917, 601, 901, 751, 701, 601, 502, 501, 601, 336, 301, 201, 257, 101 TO HIGGINSON HIGHWAY, GRIMSBY ROAD, LEICESTER ROAD, PENDLEBURY ROAD, HIMALAYA ROAD, LANSDOWN ROAD, LERWICK ROAD, CHAMBERLAIN ROAD, BLUFF ROAD, BRIGHTON TO BRUNING PLACE (PLAYTEX FACTORY) HUTCHINSON STREET, BLUFF, SOUTH COAST ROAD, GRIMSBY ROAD TO TERMINAL. BRUNING PLACE, HUTCHINSON STREET, BLUFF ROAD, SOUTH COAST ROAD, GRIMSBY ROAD, HIGGINSON HIGHWAY, SHALLCROSS, GOPAGS STREET. ROUTE TWENTY FOUR UNIT 3 CHATSWORTH VIA VICTORIA STREET BUS RANK, DURBAN. UNIT 3 CHATSWORTH VIA VICTORIA STREET BUS RANK, DURBAN. OUTWARDS: FROM VICTORIA STREET BUS RANK, ALONG VICTORIA STREET TO ITS JUNCTION WITH WARWICK AVENUE, ALONG WARWICK AVENUE TO ITS JUNCTION WITH BEREA ROAD, ALONG BEREA ROAD TO ITS JUNCTION WITH GALE STREET, ALONG GALE STREET TO ITS JUNCTION WITH UMBILO ROAD, ALONG UMBILO ROAD TO ITS JUNCTION WITH SARNIA ROAD, ALONG SARNIA ROAD TO ITS JUNCTION WITH BEWIN SWALES VC EDWIN SWALES V C DRIVE TO ITS JUNCTION WITH SOUTH COAST ROAD, ALONG SOUTH COAST ROAD TO ITS JUNCTION WITH GRIMSBY ROAD, LONG GRIMSBY ROAD TO ITS JUNCTION WITH HIGGINSON HIGHWAY ALONG HIGGINSON HIGHWAY TO ITS JUNCTION WITH ROAD 301, ALONG ROAD 301 TO THE OUTER TERMINAL POINT. ALTERNATIVELY: FROM VICTORIA STREET BUS RANK ALONG VICTORIA STREET TO ITS JUNCTION WITH WARWICK AVENUETO THIS JUNCTION WITH SMITH STREET, ACROSS SMITH STREET TO ITS JUNCTION WITH SYDNEY ROAD, ALONG SYDNEY ROAD TO ITS JUNCTION WITH CONGELLA ROAD, ALONG CONGELLA ROAD TO ITS JUNCTION WITH UMBILO ROAD THENCE THE ROUTE HEREIN PRESCRIBED TO THE OUTER TERMINAL POINT. ROUTE TWENTY FOUR (B) INWARDS: INWARDS: FROM THE OUTER TERMINAL POINT ALONG ROAD 301 TO ITS JUNCTION WITH HIGGINSON HIGHWAY, ALONG HIGGINSON HIGHWAY TO ITS JUNCTION WITH GRIMSBY ROAD, ALONG GRIMSBY ROAD TO ITS JUNCTION WITH SOUTH COAST ROAD, ALONG SOUTH COAST ROAD TO ITS JUNCTION WITH EDWIN SWALES V C DRIVE, ALONG EDWIN SWALES V C DRIVE TO ITS JUNCTION WITH SARNIA ROAD, ALONG SARNIA ROAD TO ITS JUNCTION WITH UMBILO ROAD, ALONG UMBILO ROAD TO ITS JUNCTION WITH GESTREET, ALONG GALE STREET TO ITS JUNCTION WITH BEREA ROAD, ALONG BEREA ROAD TO ITS JUNCTION WITH WARWICK AVENUE, ALONG WARWICK AVENUE TO ITS JUNCTION WITH VICTORIA STREET, ALONG VICTORIA



GAZETTE LGKZNG20-2024-AUG

Department: Transport Province of KwaZulu-Natal

transport

REGION: ALL

STREET TO THE VICTORIA STREET BUS RANK.

AI TERNATIVELY ALTERNATIVELY: FROM OUTER TERMINAL POINT CONCERNED ALONG ROUTE PRESCRIBED ABOVE TO UMBILO ROAD AT ITS JUNCTION WITH CONGELLA ROAD, ALONG CONGELLA ROAD TO ITS JUNCTION WITH SYDNEY ROAD ALONG SYDNEY ROAD TO ITS JUNCTION WITH SMITH STREET, ACROSS SMITH STREET TO ITS JUNCTION WITH WARWICK AVENUE ALONG WARWICK AVENUE TO ITS JUNCTION WITH VICTORIA STREET, ALONG VICTORIA STREET TO THE VICTORIA STREET BUS BANK US THE VICTORIASTICET BOS RAINS. SUBJECT TO THE RESTRICTION THAT ON JOURNEYS TO CHATSWORTH NO PASSENGERS TO BE SET DOWN UNTIL THE JUNCTION OF ROAD 201 (CHATSWORTH) AND HIGGINSON HIGHWAY IS REACHED AND THAT ON JOURNEYS FROM CHATSWORTH NO PASSENGERS BE PICKED UP AFTER PASSING THE JUNCTION AND THAT THE SERVICES ARE TO BE COMMUNAL TIME TABLE. ROUTE TWENTY FIVE BURLINGTON HEIGHTS TO JACOBS AND CLAIRWOOD INDUSTRIAL AREA BORLING TON HEIGHTS TO JACOBS AND CLAIRWOOD INDUSTRIAL AREA. OUTWARDS: FROM CORNER OF HENLY AND MIDMAR ROAD, ALONG HENLEY ROAD, BURLINGTON DRIVE, INTO BURLINGTON ROAD, ALONG BURLINGTON ROAD INTO SHALLCROSS ROAD, INTO HIMALAYA DRIVE, INTO KLAARWATER ROAD, INTO GRANADA STREET, INTO ROADS 1101, 1124, 935. ALTERNATIVELY ROADS 1101, 1124, 934, 917, CROSSMORR STATION, ROAD 601, 901, 751, 701, 601, INTO HIGGINSON HIGHWAY, GRIMSBY ROAD, SOUTH COAST ROAD. ALTERNATIVELY: LEICESTER ROAD, OVER THE BRIDGE INTO HIMALAYA ROAD, LANSDOWNE ROAD, CHAMBERLAINE, MILNER STREET, BALFOUR ROAD, JACOBS ROAD, DAYAL ROAD, SIRDAR ROAD, SOUTH COAST ROAD, GRIMSBY ROAD, HIGGINSON HIGHWAY TO TERMINAL POINTS. INWARDS INWARDS: ALONG SOUTH COAST ROAD, GRIMSBY ROAD, HIGGINSON HIGHWAY, THENCE VIA TERMINAL POINTS TO BURLINGTON DRIVE AT ROADS MIDMAR AND HENLEY. ROUTE TWENTY SIX GOPAGS STORE, SHALLCROSS TO DURBAN - WESTVILLE UNIVERSITY OUTWARDS: FROM GOPAG'S STORE, SHALLCROSS INTO HIMALAYA DRIVE, INTO KLAARWATER ROAD, INTO GRANADA STREET, TURN INTO ROAD 1101, 917. ACLEINANTICELT. ROADS 1124, 936, 917, TO ROADS 601, 901, 751, 601, 502, 501 INTO ROAD 601 INTO ROAD 336, INTO ROADS 301, 302, 201, 257, 101, INTO IMPALA DRIVE, INTO MERANTI STREET, INTO MOBENI HEIGHTS DRIVE, TURN LEFT INTO HIGGINSON HIGHWAY, ALONG HIGGINSON HIGHWAY INTO SLIPWAY TURN RIGHT INTO ROAD 1020 UALONG ROAD 1020 INTO ERICA ROAD, INTO CARRICK ROAD, STELLA ROAD, SARNIA ROAD, ST IVES, INTO WAKESLEIGH ROAD, BELLAIR ROAD, INTO JAN SMUTS HIGHWAY, INTO N3 TO DURBAN – WESTVILLE UNIVERSITY. INWARDS DURBAN-WESTVILE UNIVERSITY TO GOPAG'S STORE VIA ABOVE SUBJECT TO RESTRICTION THAT ON TRIPS TO DURBAN-WESTVILLE UNIVERSITY NO PASSENGERS BE PICKED UP AFTER THE INTERSECTION OF BELLAIR ROAD/JAN SMUTS HIGHWAY; AND ON TRIPS TO DURBAN – WESTVILLE UNIVERSITY NO PASSENGERS BE SET DOWN UNTI INTERSECTION OF BELLAIR ROAD / JAN SMUTS. ROUTE TWENTY SEVEN OBGANISED PARTIES CONVEYANCE OF PERSONS WHO HAVE ORGANISED THEMSELVES INTO A GROUP AND THEIR PERSONAL EFFECTS; FROM CHATSWORTH TOWNSHIP TO POINTS WITHIN A RADIUS OF 240 (TWO HUNDRED AND FORTY) KILOMETERS FROM CHATSWORTH TOWNSHIP AND RETURN AND HE LUNN. SUBJECT TO THE EXPLICITE CONDITION THAT THE CONVEYANCE OF SUCH A GROUP OF PERSONS MAY ONLY BE UNDERTAKEN IF THE SAME GROUP UNDERTAKE THE FORWARD AND RETURN JOURNEY AS A PARTY FOR THE EXCLUSIVE MUTUAL PURPOSE TO ATTEND ONE OR MORE OF THE FOLLOWING OCCASIONS:-(II) A WEDDING; (II) A FUNERAL; (III) A RELIGIOUS GATHERING: (III) A HELIGIOUS GATHERING;
 (IV) A SPORTS MEETING EITHER AS COMPETITIORS OR AS SPECTATORS;
 (V) A PICNIC OR ANY OTHER SIMILAR FORM OF ORGANISED AMUSEMENTS OR RECREATION.
 THE FOLLOWING CONDITIONS ARE APPLICABLE TO THIS PERMIT.
 (A) THE HOLDER OF THIS PERMIT OR HIS EMPLOYEES SHALL, UPON PAYMENT OF THE FARE PRESCRIBED BY THIS PERMIT, FORTHWITH ISSUE A (A) THE HOLDER OF THIS PERMIT OF THIS LINE OF THE OF THE OF THE HOLDER OF THE HOLDER OF THE AMOUNT PAID.
 (B) THE HOLDER OF THIS PERMIT SHALL NOT, WHETHER BY AGREEMENT, HIRE PURCHASE AGREEMENT OR ANY OTHER MANNER ALLOW ANY OTHER PERSON TO UNDERTAKE TRANSPORT ON AUTHORITY GRANTED BY THIS PERMIT NOR SHALL HE ALLOW ANY OTHER PERSONS TO HAVE CONTROL OVER THE PERMIT IN ANY WAY WHATSOEVER. BOUTE TWENTY EIGHT BURLINGTON HEIGHTS TO CROSSMOOR STATION, CHATSWORTH, TO RAJMAHAL HOTEL, MONDI – MEREBANK WITH INTERCHANGEABILITY PASSENGERS AND THEIR PERSONAL EFFECTS. OUTWARDS: FROM THE CORNER OF HENLEY AND MIDMAR ROADS, ALONG HENLEY ROAD TO BURLINGTON DRIVE, INTO BURLINGTON DRIVE, ALONG BURLINGTON ROAD TO SHALLCROSS ROAD, INTO HIMALAYA DRIVE, INTO KLAARWATER ROAD, INTO GRANADA STREET, INTO ROADS 1101, 1124, 935 ALTERNATIVELY: ROADS 1101, 1124, 934, 917, CROSSMOOR STATION, UNIT 9, CHATSWORTH ALONG ROAD 917, ACROSS HIGGINSON HIGHWAY, INTO ROADS 601, 901, 751, 701, 601, 502, 501, THEN INTO ROADS 601, 336, R.K.KHAN HOSPITAL, XHATSGLEN STATION, INTO ROAD 336, ALONG ROAD 336 INTO C2, C3, C4 ALTERNATIVELY ALTERNATIVELY: ROAD C4, ALONG ROAD C4 INTO ROAD C7 ALTERNATIVELY: ROAD C4, INTO ROAD C5, INTO ROAD C7, ALONG ROAD C7, INTO ROAD 336, THEN INTO ROAD 301, WESTCLIFF STATION, ACROSS HIGGINSON HIGHWAY INTO ROAD 1020, ALONG ROAD 1020 INTO ROAD 1009, ALONG ROAD 1009 (CHILDREN'S CLINIC AND CITY TREASURERS OFFICE) THEN TURN BACK ON ROAD 1012, THEN INTO ROAD 1009, INTO ROAD 1020, ALONG ROAD 1020, ACROSS HIGGINSON HIGHWAY INTO ROAD 301, TO BAYVIEW STATION, ALONG ROAD 301 INTO ROAD 302, INTO ROAD 201, INTO ROAD 257, 1010, ALONG ROAD 101 TO HAVENSIDE STATION, INTO IMPALA DRIVE, THEN INTO MERANTI STREET, MOBENI HEIGHTS DRIVE, THEN INTO HIGGINSON HIGHWAY, GRIMSBY ROAD, SOUTH COAST ROAD, MEREBANK RAILEWAYS STATION. AI TERNATIVELY LEICESTER ROAD, PENDLEBURY ROAD, OVER THE BRIDGE INTO HIMALAYA DRIVE, INTO DHARWAR ROAD, BIKANER ROAD, BADULLA ROAD, TRAVENSCORE DRIVE, MONDI, RAJMAHAL ROAD TO TERMINAL POINT NEAR RAJMAHAL HOTEL. ALTERNATIVEL FROM VARIOUS BUS TERMINAL TO THEIR RESPECTIVE STATIONS AND RETURN AS AND WHEN REQUIRED IN CONJUNCTION WITH BAIL SERVICE. INWARDS ALONG RAJMAHAL ROAD, THEN VIA OUTWARDS ROUTE TO TERMINAL POINT INTO BURLINGTON DRIVE AT HENLEY AND MIDMAR ROAD. RAJMAHAL HOTEL TO MEREBANK STATION, UNIT 3B TERMINUS TO CHATSGLEN STATION, MOBENI HEIGHTS TO MEREBANK STATION, UNIT 10 TO WESTCLIFFE STATION. West CLIFFE STATION. MOBENI HEIGHTS TO HAVENSIDE STATION, UNIT 5A TERMINUS TO CHATSGLEN STATION, UNIT 1 TERMINUS TO HAVENSIDE STATION. UNIT 5A TERMINUS TO CHATSGLEN STATION, UNIT 1 TERMINUS TO BAYVIEW STATION UNIT 5B TERMINUS TO CHATSGLEN STATION, UNIT 2 TERMINUS TO BAYVIEW STATION, UNIT 5B TO CROSSMOOR STATION. UNIT 2 TERMINUS TO WESTCLIFFE STATION, UNIT 6/79 TERMINUS TO CROSSMOOR STATION, UNIT 3A TO CROSSMOOR STATION. UNIT 3B TERMINUS TO WESTCLIFFE STATION, UNIT 6/79 TERMINUS TO CROSSMOOR STATION, UNIT 3A TO CROSSMOOR STATION. UNIT 3B TERMINUS TO WESTCLIFFE STATION, SHALLCROSS TERMINUS TO STATION, BURLINGTON HEIGHTS TERMINUS TO CROSSMOOR STATION. BOUTE TWENTY NINE PASSENGERS AND THEIR PERSONAL EFFECTS CHATSWORTH UNIT 10 TO DURBAN-WESTVILLE UNIVERSITY OUTWARDS FROM BOAD 1021 INTO BOAD 1020 ALONG BOAD 1020 INTO BOADS 301, 302, 201, HIGGINSON HIGHWAY,



transport Department: Transport Province of KwaZulu-Natal GAZETTE LGKZNG20-2024-AUG

REGION: ALL

ALTERNATIVELY

ACI ENVENTEEL: ROADS 201, 257, 101, HIGGINSON HIGHWAY ALTERNATIVELY: ROADS 101, IMPALA DRIVE INTO HIGGINSON HIGHWAY INTO N2, ALONG N2 INTO N3 TO JAN SMUTS HIGHWAY TO DURBAN – WESTVILLE UNIVERSITY. INWARDS

DUBBAN WESTVILLE UNIVERSITY TO BOAD 1021 VIA THE ABOVE BOUTES

WITHIN THE RESTRICTION THAT ON TRIPS TO WESTVILLE UNIVERSITY NO PASSENGERS BE PICKED UP AFTER THE INTERSECTION OF N2 AND HIGGINSON HIGHWAY, AND ON ITS TRIPS FROM WESTVILLE UNIVERSITY NO PASSENGERS BE SET DOWN BEFORE THE INTERSECTION OF N2 AND HIGGINSON HIGHWAY

ROUTE THIRTY PASSENGERS AND THEIR PERSON EFFECTS

MONDI PAPER COMPANY MEREBANK TO DURBAN-WESTVILLE UNIVERSITY WITH INTERCHANGEABILITY. OUTWARDS:

FROM MONDI PAPER MILLS, TRAVENCORE DRIVE, INTO BADULLA DRIVE, INTO BIKANER, INTO DHARWAR ROAD, HIMALAYA ROAD, OVER THE BRIDGE INTO PENDLEBURY ROAD, LEICESTER ROAD.

ALTERNATIVELY: SOUTH COAST ROAD, GRIMSBY ROAD, HIGGINSON HIGHWAY INTO N2, ALONG N2 TO SLIPWAY, INTO N3, INTO JAN SMUTS HIGHWAY TO DURBAN-WESTVILLE UNIVERSITY. INWARDS:

INVERIOU. DURBAN-WESTVILLE UNIVERSITY TO MONDI PAPER MILLS VIA THE ABOVE ROUTE. ROUTE THIRTY ONE TERMINAL POINTS INNER: VICTORIA STREET BUS RANK, ALTERNATIVELY TERMINAL POINT SYDNEY ROAD BUS RANK LOADING BAY. OUTER: HIGH TENSION OVER HEAD POWER LINES IN ROAD 301, CHATSWORTH NEAR JUNCTION TO ROADS301 AND 326.

PASSENGERS WITH THEIR PERSONAL EFFECTS

OUTWARDS: FROM VICTORIA STREET BUS RANK ALONG VICTORIA STREET TO ITS JUNCTION WITH WARWICK AVENUE, ALONG WARWICK AVENUE TO ITS JUNCTION WITH BEREA ROAD, ALONG BEREA ROAD TO ITS JUNCTION WITH GALE STREET, ALONG GALE STREET TO ITS JUNCTION WITH UMBILO ROAD, ALONG UMBILO ROAD TO ITS JUNCTION WITH SARNIA ROAD, ALONG SARNIA ROAD TO ITS JUNCTION WITH EDWIN SWALES V C DRIVE, ALONG EDWIALES V C DRIVE TO ITS JUNCTION WITH SOUTH COAST ROAD TO ITS JUNCTION WITH GINSBY ROAD, ALONG GRINSBY ROAD TO ITS JUNCTION WITH HIGGINSON HIGHWAY, ALONG HIGGINSON HIGHWAY TO ITS JUNCTION WITH ROAD 301, ALONG ROAD 301 TO THE OUTER TERMINAL POINT. JUNCTION ALTERNATIVELY:

FROM VICTOBIA STREET BUS BANK, ALONG VICTOBIA STREET TO ITS JUNCTION WITH WARWICK AVENUE, ALONG WARWICK AVENUE TO ITS THOM WITH STREET STREET, ACROSS SMITH STREET TO ITS JUNCTION WITH SYDNEY ROAD ALONG SYDNEY ROAD, TO ITS JUNCTION WITH SYDNEY ROAD ALONG SYDNEY ROAD, TO ITS JUNCTION WITH CONGELLA ROAD, ALONG CONGELLA ROAD TO ITS JUNCTION WITH UMBILO ROAD, ALONG UMBILO ROAD, THENCE ALONG THE ROUTE HEREIN BEFORE PRESCRIBED TO THE OUTER TERMINAL. INWARDS:

INWARDS: FROM THE OUTER TERMINAL POINT ALONG ROAD 301 TO ITS JUNCTION WITH HIGGINSON HIGHWAY, ALONG HIGGINSON HIGHWAY TO ITS JUNCTION WITH GRIMSBY ROAD, ALOMG GRIMSBY ROAD TO ITS JUNCTION WITH SOUTH COAST ROAD, ALONG SOUTH COAST ROAD TO ITS JUNCTION WITH EDWIN SWALES V C DRIVE, ALONG EDWIN SWALES V C DRIVE TO ITS JUNCTION WITH SANNIA, ALONG SARNIA ROAD TO ITS JUNCTION WITH UMBILO ROAD, ALONG UMBILO ROAD TO ITS JUNCTION WITH GUE STREET, ALONG GALE STREET TO ITS JUNCTION WITH EREA ROAD TO ITS JUNCTION WITH WARWICK AVENUE, ALONG WARWICK AVENUE TO ITS JUNCTION WITH VICTORIA STREET, ALONG VICTORIA STREET ROAD TO ITS JUNCTION WITH WARWICK AVENUE, ALONG WARWICK AVENUE TO ITS JUNCTION WITH VICTORIA STREET, ALONG VICTORIA STREET TO VICTORIA STREET BUS RANK. ALTERNATIVELY:

ACTENNATIVELT: FROM OUTER TERMINAL POINT CONCERNED ALONG THE ROUTE PRESCRIBED ABOVE TO UMBILO ROAD AT ITS JUNCTION WITH CONGELLA ROAD, ALONG CONGELLA ROAD TO ITS JUNCTION WITH SYDNEY ROAD, ALONG SYDNEY ROAD TO ITS JUNCTION WITH SMITH STREET, ACROSS SMITH STREET TO ITS JUNCTION WITH WARWICK AVENUE, ALONG WARWICK AVENUE TO ITS JUNCTION WITH VICTORIA STREET, ALONG VICTORIA STREET TO THE WARDAL ADDREAD AND A VIEW ARAMICK AVENUE, ALONG WARWICK AVENUE TO ITS JUNCTION WITH VICTORIA STREET, ALONG VICTORIA STREET

TO THE VICTORIA STREET BUS RANK. SUBJECT TO THE RESTRICTION THAT ON THE JOURNEYS TO CHATSWORTH NO PASSENGERS BE SET DOWN UNTIL THE JUNCTION OF ROAD 201, CHATSWORTH AND HIGGINSON HIGHWAY IS REACHED AND THAT ON JOURNEYS FROM CHATSWORTH NO PASSENGERS B EPICKED UP AFTER PASSING THIS JUNCTION:

THAT THE SERVICES ARE TO BE COMMUNAL TIME TABLE:

THAT THE SERVICES ARE TO BE CONVINUEL TIME TABLE, POSITIONS ARE TO BE ROTATED ON A WEEKLY BALLOT; AND BUS RANK AT CHATSWORTH AND VICTORIA STREET BE IN CHARGE OF RANK MANAGERS TO BE APPOINTED ON MUTUAL AGREEMENT BETWEEN BUS OPERATORS CONCERNED. RELATIVE AUTHORITY SUBJECT TO REVIEW BY THIS BOARD AT ANY TIME.

BOUTE THRITY NINE FROM ROYAL PASSENGER SERVICE (PTY) LTD DEPOT 660 SUNSET AVENUS, WOODHURST, CHATSWORTH TO NORTHDENE. PROPOSED NEW PROCESS PLANT FOR NATIONAL CO-OPERATIVE DAIRIES LTD NORTHDENE)

OUTWARDS:

DEPART EROM 660 SUNSET AVENUE, TURN RIGHT INTO SUNSET AVENUE, PROCEED ALONG SUNSET AVENUE, TURN RIGHT INTO SAGITTARIUS DEPART FHOM 680 SUNSET AVENUE, TURN RIGHT INTO SUNSET AVENUE, PROCEED ALONG SUNSET AVENUE, TURN RIGHT INTO SAGI I TARIUS STREET, PROCEED ALONG SAGITTARIUS STREET, AND TURN RIGHT INTO FLORENCE NIGHTINGALE DRIVE, PROCEED ALONG FLORENCE NIGHTINGALE DRIVE AND TURN LEFT INTO CHATSWORTH CIRCLE PROCEED ALONG CHATSWORTH CIRCLE AND TURN LEFT INTO ARENA PARK DRIVE, PROCEED ALONG ARENA PARK DRIVE, INTO MOORCROSS DRIVE, PROCEED ALONG MOORCROSS DRIVE, TURN RIGHT INTO CROSSMOOR DRIVE, PROCEED ALONG CROSSMOOR DRIVE TURN RIGHT INTO GRANADA STREET, PROCEED ALONG GRANADA STREET, TURN LEFT INTO KLAARWATER ROAD, ALONG KLAARWATER ROAD, TURN RIGHT INTO MR 455, PROCEED ALONG MR 455 AND TURN RIGHT INTO OLD RICHMOND ROAD, PROCEED ALONG OLD RICHMOND ROAD, INTO SCHOOL LANE, ACCESS ROAD ENTRANCE AS TERMINAL POINT AT PROPOSED NEW PROCESS PLANT FOR NATIONAL CO-OPERATIVE DAIRIES LTD. INWARDS:

FROM NEW PROCESS PLANT FOR NATIONAL CO-OPERATIVE DAIRIES AT SCHOOL LANE, ACCESS ROAD, IN NORTHDENE PROCEED ALONG OLD FROM NEW PROCESS PLANT FOR NATIONAL CO-OPERATIVE DAIRIES AT SCHOOL LANE, ACCESS ROAD, IN NORTHDENE PROCEED ALONG CUD RICHMOND ROAD TURN LEFT INTO MR455 ALONG MR 455 TURN LEFT INTO KLARWATER ROAD, PROCEED ALONG KLAARWATER ROAD, TURN RIGHT INTO GRANADA STREET, PROCEED ALONG GRANADA STREET AND TURN LEFT INTO CROSSMOOR DRIVE, PROCEED ALONG CROSSMOOR DRIVE AND TURN LEFT INTO MOORCROSS DRIVE, PROCEED ALONG MOORCROSS DRIVE, INTO ARENA PARK DRIVE, PROCEED ALONG ARENA PARK DRIVE, TURN RIGHT INTO CHATSWORTH CIRCLE, PROCEED ALONG CHATSWORTH CIRCLE, TURN RIGHT INTO FLORENCE NIGHTINGALE DRIVE, PROCEED ALONG FLORENCE NIGHTINGALE DRIVE AND TURN LEFT INTO SAGITTARIUS STREET, PROCEED ALONG SAGITTARIUS STREET, AND TURN LEFT INTO ADDIG FLOHENGE NIGHTINGALE DRIVE AND TORN LEFT INTO SAGITTARIOS STREET, FROCEED ALDIG SAGITTARIOS STREET, AND TORN LEFT INTO SUNSET AVENUE, PROCEED ALONG SUNSET AVENUE AND TURN LEFT INTO 660 SUNSET AVENUE, ROYAL PASSENGER SERVICE (PTY) LTD DEPOT. ROUTE FORTY SIX FROM NEW PROCESS PLANT FOR NATIONAL CO-OPERATIVE DAIRIES LTD, NORTHDENE TO HARDEN AVENUE, SEAVIEW INDUSTRIAL AREA.

OUTWARDS

OUTWARDS: FROM NEW PROCESS PLANT FOR NATIONS CO-OPERATIVES DAIRIES LTD, AT SCHOOL LANE ACCESS ROAD, INTO OLD RICHMOND ROAD, ALONG OLD RICHMOND ROAD, TURN LEFT INTO MR455 ALONG MR 455 TURN LEFT INTO KLAARWATER ROAD, ALONG KLAARWATER ROAD, TURN RIGHT INTO GRANADA STREET, ALONG GRANADA STREET, TURN LEFT INTO CROSSMOOR DRIVE, TURN RIGHT INTO HIGHTERRACE, ALONG HIGH TERRACE, TURN LEFT INTO MOORCROSS DRIVE, ALONG MOORCROSS DRIVE, INTO ARENA PARK DRIVE, ALONG ARENA PARK DRIVE, TURN RIGHT INTO CHATSWORTH CIRCLE, ALONG CHATSWORTH CIRCLE TURN RIGHT INTO ROAD 337, ALONG ROAD 337 INTO OUTER RING THEN TURN LEFT INTO HIGGINSON HIGHWAY, ALONG HIGGINSON HIGHWAY, INTO GRIMSBY ROAD, ALONG GRIMSBY ROAD, TURN LEFT INTO SOUTH COAST ROAD, ALONG SOUTH COAST ROAD TURN LEFT INTO TRENT ROAD, ALONG TRENT ROAD, INTO MAHRAJH ROAD, (CLAIRWOOD RAILWAY STATION) ALONG MARAJH ROAD, TURN LEFT INTO SEAWARD ROAD, ALONG SEAWARD ROAD, INTO UMHLATUZANA ROAD, ALONG UMHLATUZANA ROAD, TURN LEFT INTO SOUTH COAST ROAD TURN LEFT INTO TRENT ROAD, ALONG SEAVIEW INDUSTRIAL AREA, TERMINAL POINT. SUBJECT TO PESTRICION THAN DO PASSENGERS BE PICKED UP OR SET DOWN ON SOLITH COAST ROAD. SUBJECT TO RESTRICTION THAT NO PASSENGERS BE PICKED UP OR SET DOWN ON SOUTH COAST ROAD INWARDS

INVARIOS. FROM HARDEN AVENUE, SEAVIEW INDUSTRIAL AREA, ALONG HARDEN AVENUE, TURN RIGHT TO MOWAT ROAD, ALONG MOWAT ROAD TURN RIGHT INTO UMHLATUZANA ROAD, ALONG UMHLATUZANA ROAD, INTO SEAWARD ROAD, ALONG SEAWARD ROAD, TURN RIGHT INTO MARAJH ROAD (CLAIRWOOD STATION) THEN INTO TRENT ROAD, ALONG TRENT ROAD, TURN RIGHT INTO SOUTH COAST ROAD, ALONG SOUTH COAST ROAD, TURN



		transport Department: Transport Province of KwaZulu-Natal		GAZETTE LGKZNG20-2024-AUG REGION: ALL	
1)	Application Nun	nber: APP0180737	2)	Gazette Number: LGKZNG20-2024-AUG	
3)	Applicant: NI KH ID NO. 41123102 Association: ZW		4)	Applicant Address: 5 TED ROAD FAIRMEAD PIETERMARITZBURG 3201	
5)	Existing Licence ID NO. NOT APP	Holder: NOT APPLICABLE	6)	Existing Licence Holder Address: NOT APPLICABLE	
7)	Type of applicat	ion: NEW OPERATING LICENCE	8)	Operating Licence Number: LGKZN0403000190	
9)	Vehicle Type: M		10)	1 X 17-35 (SEATED) + 0 (STANDING)	
11)	Region: UMGUN				
12.1		00051170 - ZWARTKOP TAXI ASSOCIATION.			
	1.1 FROM GUBE	SHE TO RETIEF STREET TERMINAL.			
		1 GUBESHE TERMINUS INTO AND ALONG P399 (M80), INTO AND ALONG BERG STREET TO TH		R139, INTO SWEETWATERS ROAD, INTO SWARTKOP ROAD, IN NER OF RETIEF AND BERG STREET.	то
	1.2 FROM RETIE	F STREET TERMINAL TO GUBESHE			
	LEFT INTO VICT	DM RETIEF STREET TERMINAL INTO BERG ST DRIA ROAD WHICH BECOMES WINSTON ROAD ROAD (M80), INTO M139, INTO ZM109, INTO P	O AND RIGHT INTO MA	T STREET, LEFT INTO BOOM STREET, RIGHT INTO RETIEF STF YORS WALK WHICH BECOMES SWARTKOP ROAD AND INTO 9 GUBESHE TERMINUS.	REET
12.2	22068T22068T00	051191 - HILTON COLLEGE TO PIETERMARITZ	BURG		
				RETURN TO N3 INTERSECTION AND RIGHT INTO N3, INTO DUN NGMARKET STREET AND LEFT INTO FREEDOM SQUARE(NEW	
				NTO BOSHOFF STREET, INTO CHATTERTON ROAD, INTO THE N D HILTON COLLEGE; AS PER THE FORWARD ROUTE IN REVER	
	FROM CITY TER RETURN TO HIL	MINAL (FREEDOM SQUARE), RIGHT INTO CH TON AND PROCEED TO HILTON COLLEGE AS	URCH STREET, AND LE PER THE FORWARD R	EFT INTO N3, INTO HILTON (QUARRY SHOPPING CENTRE), OUTE IN REVERSE.	
12.3	22068822068T00	051192 - ZAYEKA TO PIETERMARITZBURG			
		BHEKIZIZWE SCHOOL (D1132), INTO AND ALON VALK (M80), INTO AND ALONG BERG STREET		NTO MR139, INTO SWEETWATERS ROAD, INTO SWARTKOP RO CORNER OF RETIEF AND BERG STREET	DAD,
	VICTORIA ROAD		IT INTO MAYORS WALL	EFT INTO BOOM STREET, RIGHT INTO RETIEF STREET, LEFT IN K WHICH BECOMES SWARTKOP ROAD AND INTO SWEETWATE ZIZWE SCHOOL (D1132).	
12.4	22068T22068T00	051193 - 4.1 FROM BHOBHONOMA (D1130) TO	PIETERMARITZBURGH	H, RETIEF STREET TERMINAL.	
		I BHOBHONOMA, INTO AND ALONG P399 INTC (M80), INTO AND ALONG BERG STREET TO TH		INTO SWEETWATERS ROAD, INTO SWARTKOP ROAD, INTO NER OF RETIEF AND BERG STREET.	
	4.2 FROM RETIE	F STREET TERMINAL TO BHOBHONOMA (D11	30).		
	LEFT INTO VICT		O AND RIGHT INTO MA	T STREET, LEFT INTO BOOM STREET, RIGHT INTO RETIEF STF YORS WALK WHICH BECOMES SWARTKOP ROAD AND INTO) BHOBHONOMA	REET
12.5	22068T238N1W0	0051194 - 5.1 FROM EZIBONIVINI TO RETIEF S	TREET TERMINAL.		
	INBOUND: FROM WALK (M80), IN	I EZIBONIVINI, INTO AND ALONG P399 INTO ZI TO AND ALONG BERG STREET TO THE RANK /	M109, INTO MR139, INT AT THE CORNER OF RI	O SWEETWATERS ROAD, INTO SWARTKOP ROAD, INTO MAYO ETIEF AND BERG STREET.	ORS
	5.2 FROM RETIE	F STREET TERMINAL TO EZIBONIVINI (P142).			
	LEFT INTO VICT		O AND RIGHT INTO MA	T STREET, LEFT INTO BOOM STREET, RIGHT INTO RETIEF STF YORS WALK WHICH BECOMES SWARTKOP ROAD AND INTO) EZIBONIVINI.	REET
2.6		051197 - 6.1. FROM MBUTSHANA (A3683) TO H			
	INBOUND: FROM	1 MBUTSHANA, INTO P139 AND PROCED TO H	ILTON HOTEL DIRECT.		
	6.2. FROM HILTO	ON HOTEL TO MBUTSHANA (A3683).			
		OM HILTON HOTEL, INTO P 139 AND PROCEED) TO MBUTSHANA DIRE	ECT.	
2.7		0051200 - 7.1. FROM GUBESHE TERMINUS TO			
				AREL ORHTMANN ROAD, INTO DISTRICT ROAD, INTO WILSON TREET AND PROCEED TO SOMME STREET RANK.	
	1				
	7.2. FROM SOM	IE STREET RANK TO GUBESHE.			



transport Department: Transport Province of KwaZulu-Natal GAZETTE

LGKZNG20-2024-AUG

REGION: ALL

12.8 22068T238N1W00051202 - MBUTSHANA TO RETIEF STREET (PIETERMARITZBURG)

FROM MBUTSHANA, INTO AND ALONG P399 INTO ZM109, INTO MR139, INTO SWEETWATERS ROAD, INTO SWARTKOP ROAD, INTO MAYORS WALK (M80), INTO AND ALONG BERG STREET TO THE RANK AT THE CORNER OF RETIEF AND BERG STREET.

OUTBOUND FROM RETIEF STREET TERMINAL INTO BERG STREET, LEFT INTO EAST STREET, LEFT INTO BOOM STREET, RIGHT INTO RETIEF STREET, LEFT INTO VICTORIA ROAD WHICH BECOMES WINSTON ROAD AND RIGHT INTO MAYORS WALK WHICH BECOMES SWARTKOP ROAD AND INTO SWEETWATERS ROAD (M80), INTO M139, INTO ZM109, INTO P399 AND PROCEED TO MBUTSHANA.

		transport Department: Transport Province of KwaZulu-Natal		GAZETTE LGKZNG20-2024-AUG REGION: ALL
1)	Application Nun	nber: APP0180921	2)	Gazette Number: LGKZNG20-2024-AUG
3)	Applicant: S MA ID NO. 87082060 Association: TU		4)	Applicant Address: P.O BOX 418 TUGELA FERRY 3010
5)	Existing Licence ID NO. 68070554	e Holder: Z MADONDO 162081	6)	Existing Licence Holder Address: PO BOX 380 TUGELA FERRY KWAZULU- NATAL 3010
7)	Type of applicat LICENCE	ion: DECEASED TRANSFER AND NEW OPERATING	8)	Operating Licence Number: LGKZN0203000230
9)	Vehicle Type: M	IDIBUS	10)	1 X 22 (SEATED) + 0 (STANDING)
11)	Region: UMZINY	/ATHI		
12.1	FROM APPROVE	0052777 - TUGELA FERRY TO PIETERMARITZBURG ED TAXI RANK IN TUGELA FERRY INTO R33 PASS GREYTOW BURG TAXI RANK, RETURN ALONG FORWARD ROUTE IN RE		S NEW HANOVER INTO OLD GREYTOWN ROAD INTO
12.2		0052780 - TUGELA FERRY TO GREYTOWN ED TAXI RANK IN TUGELA FERRY INTO R33 ROADS, PASS KI	EATES D	DRIFT - INTO GREYTOWN TAXI RANK RETURN ALONG THE SAME
12.3		0052781 - TUGELA FERRY TO POMEROY ED TAXI RANK IN TUGELA FERRY INTO R33 AND PROCEED 1		EROY TAXI RANK, RETURN ALONG THE SAME ROUTE.
12.4	FROM APPROVE			NEW HANOVER INTO OLD GREYTOWN ROAD INTO N3 DROP OFF AND LOAD PASSENGERS, RETURN ALONG THE FORWARD ROUTE
12.5	FROM APPROVE	0052783 - TUGELA FERRY TO JOHANNESBURG: ED RANK IN TUGELA FERRY PASS POMEROY,DUNDEE PASS TO N3 PROCEED TO JOHANNESBURG TAXI RANK OFFLOAD		ASTLE PASS VOLKSRUST, STANDERTON PASS BALFOUR INTO AND RETURN ALONG THE FORWARD ROUTE IN RESERVE.

1			GAZETTE	
9	Department: Transport		LGKZNG20-2024-AUG	
4	Province of KwaZulu-Natal		REGION: ALL	
1)	Application Number: APP0180941	2)	Gazette Number: LGKZNG20-2024-AUG	
3)	Applicant: MA MBHELE ID NO. 6904035821088 Association: SWAYIMANA TAXI ASSOCIATION	4)	Applicant Address: 103 FIRST ROAD HANVILLE 3201	
5)	Existing Licence Holder: NOT APPLICABLE ID NO. NOT APPLICABLE	6)	Existing Licence Holder Address: NOT APPLICABLE	
7)	Type of application: NEW OPERATING LICENCE	8)	Operating Licence Number: LGKZN0403002592	
9)	Vehicle Type: MINIBUS TAXI	10)	1 X 9-16 (SEATED) + 0 (STANDING)	
11)	Region: UMGUNGUNDLOVU			
12.1	2100M921004R10049475 - SWAYIMANE TO DURBAN VIA HAMME	RSDALE AND PINET	DWN.	
	OUTBOUND FROM: APPROVED TAXI RANK AT SWAYIMANE, LEFT INTO P423 LEFT INTO NAGEL DAM RD (MR1-3), RIGHT INTO R 103 INTO KELLY RD TO APPROVED TAXI RANK AT HAMMERSDALE DROP OFF PASSENGERS. NO PICKING UP AT HAMMERSDALE. RETURN TO R 103 RIGHT ONTO N3, LEFT AT M13 TAKE PINETOWN / WESTMEAD OFF RAMP, LEFT INTO OLD MAIN RD, RIGHT INTO MODIE ST, RIGHT INTO HILL ST, LEFT INTO LINK RD TO APPROVED TAXI RANK AT PINETOWN. DROP OFF ONLY NO PICKING UP AT PINETOWN. INTO CHAPEL ST, RIGHT INTO CROMPTON ST, LEFT INTO M12, INTO M3, LEFT INTO M4, RIGHT INTO MARKET RD, RIGHT INTO UNIVERSITY AVE, RIGHT INTO LANCERS RD TO APPROVED RANK IN DURBAN, LANCERS RD RANK.			
	INBOUND FROM: LANCERS RD RANK DURBAN, LEFT INTO WAR 103, LEFT INTO NAGEL DAM RD, RIGHT INTO P423 TO APPROVE SWAYIMANE PERMITTED.	WICK AVE, LEFT ON ED TAXI RANK IN SW	TO N3 NORTHBOUND, TAKE CATO RIDGE OFF RAMP, RIGHT INTO R AYIMANE. DROP OFF ON ROADS D1017, D457, D 1019 AND D1013 IN	
	ALTERNATIVE INBOUND ROUTE:			
	FROM LANCERS RD RANK DURBAN, LEFT INTO WARWICK AVE R33 RIGHT INTO R614 RIGHT INTO WINDYHILL RD LEFT INTO D		ND, TAKE OFF RAMP AT GREYTOWN RD PIETERMARITZBURG INTO AXI RANK AT SWAYIMANE.	
12.2	2100M921006S10049477 - WARTBURG TO GREYTOWN.			
	OUTBOUND FROM: APPROVED TAXI RANK IN WARTBURG INTO RIGHT INTO R33, RIGHT ONTO SERGEANT ST, TO APPROVED T		O R614, RIGHT INTO NOODSBURG RD, LEFT INTO KHAMANZI RD, DWN.	
	INBOUND FROM: APPROVED TAXI RANK IN GREYTOWN, INTO S R614, INTO MILL RD TO APPROVED TAXI RANK IN WARTBURG.	SERGEANT ST INTO F	3 33 INTO KHAMANZI RD, INTO NOODSBURG RD, INTO D681, INTO	
12.3	2202L32100H310049474 - SWAYIMANE TO PIETERMARITZBURG.			
	OUTBOUND ROUTE: FROM APPROVED TAXI RANK AT SWAYIMA STREET, TURN RIGHT INTO RETIEF ST, RIGHT INTO BERG ST 1		INTO R614, LEFT INTO R33 INTO GREYTOWN RD, INTO CHURCH < NO.5.	
	INBOUND ROUTE: FROM CHURCH ST RANK NO 5 INTO EAST ST APPROVED TAXI RANK AT SWAYIMANE.	T, INTO CHURCH ST,	INTO GREYTOWN RD, INTO R33 RIGHT INTO R614 INTO P423 TO	
12.4	2100M92100H310049478 - WARTBURG TO NEW HANOVER			
	OUTBOUND ROUTE: FROM APPROVED TAXI RANK AT WARTBULEFT TO APPROVED TAXI RANK AT NEW HANOVER.	rg into mill RD, Le	FT INTO R 614, RIGHT INTO SCHROEDER'S RD, LEFT INTO R 33	
	INBOUND ROUTE: FROM APPROVED TAXI RANK AT NEW HANO RANK AT WARTBURG.	VER INTO R 33 INTO	SCHROEDER RD INTO R 614, INTO MILL RD TO APPROVED TAXI	
12.5	2100M92100H310049476 - WARTBURG TO DALTON.			
	FROM APPROVED TAXI RANK IN WARTBURG INTO MILL RD, RIG APPROVED TAXI RANK AT DALTON.	GHT INTO R 614, LEF	I INTO D681 INTO NOODSBURG RD LEFT INTO DALTON TO	
	INBOUND ROUTE.			
	FROM APPROVED TAXI RANK AT DALTON, INTO NOODSBURG F	RD INTO D681INTO R	614 INTO MILL RD TO APPROVED TAXI RANK AT WARTBURG.	

	transport Department: Transport Province of KwaZulu-Natal		GAZETTE LGKZNG20-2024-AUG REGION: ALL
1)	Application Number: APP0180954	2)	Gazette Number: LGKZNG20-2024-AUG
3)	Applicant: M MNCUBE ID NO. 5109095348086 Association: ESTCOURT DISTRICT TAXI ASSOCIATION	4)	Applicant Address: P.O. BOX 611 ESTCOURT
5)	Existing Licence Holder: NOT APPLICABLE ID NO. NOT APPLICABLE	6)	3310 Existing Licence Holder Address: NOT APPLICABLE
7)	Type of application: NEW OPERATING LICENCE	8)	Operating Licence Number: NOTAVAILABLE
9) 11)	Vehicle Type: MINIBUS Region: UTHUKELA	10)	1 X 15 (SEATED) + 0 (STANDING)
12.1	2202EK2202EN00050211 - WEMBEZI TO ESCOURT		
	FROM APPROVED TAXI RANK IN WEMBEZI TO APPROVED TAXI RANK Q. DEPO, FIVE ROOM, NKWEZELA, TURN LEFT TO LOCKSLOY, NEWL/ OFFLOADING TURN RIGHT INTO P29 NTABAMHLOPHE ROAD INTO M/ STREET INTO TAXI RANK, OFFLOADING AND LOADING AND RETURN	ANDS, LOADING ARTIN ROAD, H	G AND OFFLOADING AND TURN INTO C SECTION LOADING AND ELLET ROAD, CONNOR STREET AND TURN LEFT INTO ALEXANDRA
	ALTERNATIVE ROUTE		
	FROM P29 NTABAMHLOPHE ROAD, INTO HARRY MILLER ROAD, SUBV ALEXANDRA STREET INTO TAXI RANK. OFFLOADING, LOADING AND I	VAY ROAD, ALI RETURN THE F	BERT STREET, PHILLIP STREET, AND TURN RIGHT INTO ORWARD ROUTE IN REVERSE.
	SETTING DOWN AND PICKING UP PASSENGERS:		
	1. BACON FACTORY ROAD R103 INTO CONNOR STREET INTO ALEXAI 2. NARROWTEX INTO LOSKOP ROAD. 3. MASONITE INTO BROOMCLIFFE ROAD. 4. MASONITE INTO BANK ROAD. 5. MOSAIC INTO BANK ROAD.	NDRA STREET	INTO TAXI RANK.
12.2	2202EN2202DR10050199 - HLATHIKHULU TO MOOI RIVER		
	FROM HLATHIKHULU TAXI RANK, INTO P169, PROCEED TO P1-7, INTO ROUTE IN REVERSE.) K. P. X. 0088 M	1001 RIVER TAXI RANK AND RETURN ALONG THE FORWARD
12.3	2202EN2202EN00050177 - CHARTER: FROM ESTCOURT TAXI RANK TO PASSENGERS EN ROUTE.	D POINT WITHI	N THE PROVINCE KZN ONLY. NO PICKING OR SETTING DOWN OF
12.4	2202EN2202EN00050181 - CORNFIELDS TO ESCOURT FROM APPROVED TAXI RANK IN CORNFIELDS ALONG D489 LEFT INT ALEXANDRA STREET TO APPROVED TAXI RANK IN ALEXANDRA STRE RESTRICTION NUMBER 5, PICKING UP AND SETTING DOWN ENROUT	EET AND RETU	
	ALTERNATIVE ROUTE. FROM APPROVED TAXI RANK IN FRERE, TURN RIGHT INTO R103, INT APPROVED TAXI RANK IN ALEXANDRA STREET AND RETURN ALONG SETTING DOWN AND PICKING UP PASSENGERS. 1. BACON FACTORY ROAD R103 INTO CONNOR STREET INTO ALEXAI 2. NARROWTEX INTO LOSKOP ROAD. 3. MASONITE INTO BROOMCLIFFE ROAD. 4. MASONITE INTO BROMK ROAD. 5. MOSAIC INTO BANK ROAD.	FORWARD RC	DUTE IN REVERSE.
12.5	2202EN2202EN00050182 - DUTCH GOODHOME - ESTCOURT FROM APPROVED TAXI RANK IN D1246, DUTCH GOODHOME TURN RI PROCEED ALONG P29 OFFLOADING, PASS SHAYAMOYA, NEWLANDS ROAD, RICHMOND ROAD, CONNOR STREET, TURN LEFT TO ALEXANI FORWARD ROUTE IN REVERSE.	, LOCKSLOY, V	VEMBEZI TOWNSHIP ALONG P29 INTO MARTIN ROAD, HELLET
	ALTERNATIVE ROUTE FROM P29 INTO HARRY MILLER ROAD, ALBERT STREET, INTO PHILLI	P STREET AND	D ALONG ALEXANDRA STREET, INTO TAXI RANK.
12.6	2202EN2202EN00050183 - ESTCOURT TO MABHALONINI FROM APPROVED TAXI RANK IN MABHALONINI, INTO AND ALONG R1 STREET, INTO ALEXANDRA STREET, INTO ALEXANDRA STREET TAXI		
12.7	2202EN2202EN00050184 - ESIGODLWENI TO ESTCOURT FROM APPROVED TAXI RANK IN ESIGODLWENI, INTO R17, INTO AND STREET, INTO ALEXANDRA TAXI RANK AND RETURN ALONG FORWA		

		transport Department: Transport Province of KwaZulu-Natal		GAZETTE LGKZNG20-2024-AUG REGION: ALL
12.8	2202EN2202EN0	0050198 - HLATHIKHULU TO ESCOURT		
	POLICE STATIO	N, TURN TO P29 LOADING ALONG THE F	OUTE UP DUTCH GOODHOME, OFFLOADING	ONG P28-9 VIA NHLALAKAHLE NTABAMHLOPHE ONLY ALONG P29 INTO MARTIN ROAD, HELLET SCOURT AND RETURN ALONG FORWARD ROUTE
		ED TAXI RANK IN HLATHIKHULU P170, IN REET RANK ESCOURT, DIRECT AND RE	TO R103, INTO DRUMMOND ROAD, INTO ALBE FURN .	ERT STREET INTO HARDING STREET, INTO
		ED TAXI RANK IN HLATHIKHULU P171 IN DRA STREET INTO TAXI RANK ESCOUR		BWAY ROAD, ALBERT STREET, PHILLIP STREET,
			3 JOIN P379, PASSING KWADLAMINI, KWANDA STREET, ALEXANDRA STREET, INTO TAXI RAM	
		AND PICKING UP PASSENGERS:		
	2. NARROWTEX 3. MASONITE IN	INTO LOSKOP ROAD; TO BROOMCLIFFE ROAD; TO BANK ROAD; AND	INTO ALEXANDRA STREET INTO TAXI RANK.	
12.9		0050201 - ESCOURT HOSTEL TO ESCOU	RT	
	DRUMMOND RC			LBERT STREET, INTO EXTENSION ROAD, INTO TO THE HOSTEL TAXI RANK AND RETURN ALONG
12.10	FROM APPROVE NTABAMHLOPH	E ROAD, OFFLOADING ONLY, PASS SHA	9 LOADING AND OFFLOADING INTO EMTSHE YAMOYA, NEWLANDS, LOCKSLOY AND WEMB ALEXANDRA STREET INTO TAXI RANK AND RE	BEZI, INTO MARTIN ROAD, HELLET ROAD,
		HARRY MILLER ROAD, SUBWAY ROAD, OADING AND RETURN.	ALBERT STREET, PHILLIP STREET, ALONG AL	EXANDRA STREET INTO TAXI RANK
		HARRY MILLER ROAD, SUBWAY ROAD, OADING AND RETURN.	ALBERT STREET, PHILLIP STREET, ALONG AL	EXANDRA STREET INTO TAXI RANK
12.11	FROM MHUBHE AND TURN RIGH TURN LEFT INTO FROM MHUBHE	IT INTO P29 NTABAMHLOPHE ROAD, OF D ALEXANDRA STREET INTO TAXI RANK NI ALONG P17, DALTON, LOADING AND (FLOADING, INTO MARTIN ROAD, HELLET ROA AND RETURN ALONG THE FORWARD ROUTE DFFLOADING ALONG THE WAY, PASS GREYS	STONE, HILTON FARM, WEMBEZI OFFLOADING D, RICHMOND ROAD, CONNOR STREET, AND IN REVERSE. TONE, BLUE HAZE, INTO P29 NTABAMHLOPHE REET, INTO TAXI RANK, OFFLOADING, LOADING
		HARRY MILLER ROAD, RIGHT INTO SUE HE TAXI RANK AND RETURN.	WAY ROAD, RIGHT INTO ALBERT STREET, LE	FT INTO PHILLIP STREET, INTO ALEXANDRA
	FROM P29. INTO AND RETURN.) HARY MILLER ROAD, INTO SUBWAY RO	DAD, INTO ALBERT STREET INTO PHILLIPS STR	REET INTO ALEXANDRA STREET INTO TAXI RANK
12.12	2202EN2202EN0	0050205 - MDWEBU TO ESCOURT		
	LOCHSLOY, WE AND RETURN A	MBEZI, INTO MARTIN ROAD, HELLET RO LONG THE FORWARD IN REVERSE.	DNG D1382, LEFT INTO P29, PASS EMTSHEZI I AD, RICHMOND ROAD, CONNOR STREET, LEF	HIGH SCHOOL, SHAYAMOYA, NEWLANDS, TINTO ALEXANDRA STREET, INTO TAXI RANK
12.13		0050206 - PHAPHAKHULU TO ESCOURT		
	LOADING AND C	FFLOADING AND TURN RIGHT INTO R74	AGITTARIUS AVENUE, PHAPHAKHULU INTO F , INTO R103, INTO LORNE STREET, INTO HAR G, LOADING AND RETURN ALONG THE FORW	
12.14	2202EN2202EN0	0050207 - SHAYAMOYA TO ESCOURT.		
	LOADING AND C	FFLOADING, PASS SHAYAMOYA, NEWL	ANDS, LOCHSLOY, WEMBEZI, OFFLOADING C DAD, CONNOR STREET, INTO ALEXANDRA ST	
	ALTERNATIVE R	OUTE		
		HARRY MILLER ROAD, SUBWAY ROAD, THE FORWARD ROUTE IN REVERSE.	ALBERT STREET, ALONG ALEXANDRA STREE	T INTO THE TAXI RANK AND
		AND PICKING UP PASSENGERS:		
	STREET INTO 2.NARROWTEX	INTO LOSKOP ROAD. TO BROOMCLIFFE ROAD. TO BANK ROAD.	INTO ALEXANDRA	

		transport Department: Transport Province of KwaZulu-Nata	GAZETTE LGKZNG20-2024-AUG REGION: ALL
12.15	FROM APPROVE SCHOOL, INTO HELLET ROAD, F	P29, NTABAMHLOPHE ROAD, OFFLOA	DABA, MHLUNGWINI SCHOOL, A 1416, LOADING AND OFFLOADING INTO EMTSHEZI HIGH DING ONLY PASS SHAYAMOYA, NEWLANDS, LOCKSLOY, WEMBEZI INTO A MARTIN ROAD, ND TURN LEFT INTO ALEXANDRA STREET INTO THE TAXI RANK, OFFLOADING AND LOADING RSE.
	ALTERNATIVE FROM P29 INTO AND RETURN.	HARRY MILLER ROAD, SUBWAY ROAI), ALBERT STREET ALONG ALEXANDRA STREET, INTO THE TAXI RANK, OFFLOADING, LOADING
12.16	2202EN2202EN0	0050210 - SOBABILI TO ESCOURT	
	EMTSHEZI HIGH	SCHOOL, SHAYAMOYA, NEWLANDS,	ALONG D1241, LEFT INTO P29 NTABAMHLOPHE ROAD LOADING AND OFFLOADING. PASS .OCHSLOY, WEMBEZI INTO MARTIN ROAD, HELLET FT INTO ALEXANDRA STREET INTO THE TAXI RANK AND RETURN ALONG THE FORWARD ROUTE
	ALTRERANTIVE	ROUTE	
	FROM P29 INTO RETURN.	HARRY MILLER ROAD, SUBWAY ROAL), ALBERT STREET, PHILLIP STREET ALONG ALEXANDRA STREET INTO THE TAXI RANK AND
	SETTING DOWN	AND PICKING UP PASSENGERS:	
	STREET INTO 1 2.NARROWTEX I	NTO LOSKOP ROAD. O BROOMCLIFFE ROAD.	T INTO ALEXANDRA
	5.MOSAIC INTO		
12.17	FROM APPROVE WAY. UP TO WE		N AND TURN LEFT INTO P29 NTABAMHLOPHE ROAD LOADING AND OFFLOADING ALONG THE IARTIN ROAD, HELLET ROAD, RICHMOND ROAD, CONNOR STREET ,TURN INTO ALEXANDRA DRWARD ROUTE IN REVERSE.
12.18	FROM APPROVE STREET, LEFT IN ROAD, PROCEEI REVERSE ROUT ALTERNATIVE B FROM KHWEZI U STRAIGHT TILL I	NTO ALBERT STREET DROP/PICK ALO D STRAIGHT THEN RIGHT UNNAMED F 'ES TO ESTCOURT TAXI RANK. ACKWARD ROUTE: 'INNMAED ROADS WITH PASSENGERS	SSENGERS TURN RIGHT INTO ALEXANDRA STREET CROSSING ROBOTS TURN RIGHT PATERSON NG LEFT LORNE STREET CROSSING THE BRIDGE DROP/PICK PROCEED, TURN LEFT KEMPS IOAD TO KHWEZI DROPPING OFF PASSENGERS AND PICKING UP PASSENGERS ALONG ROAD IN INTO LEFT KEMPS ROAD, TURN RIGHT R103 CROSSING THE BRIDGE BECOMES LORNE STREET ET RIGHT PHILIP STREET THEN RIGHT INTO APPROVED TAXI RANK IN ESTCOURT

		transport Department: Transport Province of KwaZulu-Natal		GAZETTE LGKZNG20-2024-AUG REGION: ALL
1)	Application Nur	nber: APP0180984	2)	Gazette Number: LGKZNG20-2024-AUG
3)	Applicant: CZ S ID NO. 72092154 Association: CA		4)	Applicant Address: P O BOX 170 HIBBERDENE KWAZULU-NATAL
5)	Existing Licence ID NO. NOT APP	e Holder: NOT APPLICABLE PLICABLE	6)	4279 Existing Licence Holder Address: NOT APPLICABLE
7)	Type of applicat	tion: NEW OPERATING LICENCE	8)	Operating Licence Number: LGKZN1303000214
9)	Vehicle Type: M		10)	1 X 9-16 (SEATED) + 0 (STANDING)
11)	Region: DURBA			
12.1	INWARD JOURN FROM RANK NO HIGHWAY, LEFT ALONG THE N3, ROAD, RIGHT IN RETURN JOURN FROM CANONGA INTO CANONGA ROAD, RIGHT IN AND PROCEED RETURN JOURN FROM VICTORI/ FROM PICK UP I CANONGATE RC RIGHT INTO JAN PROCEED TO R	1.70 (DUNBAR ROAD) CATO MANOR TO DURBAN (CANONGAT 1.70 ON DUNBAR ROAD, ALONG DUNBAR ROAD, RIGHT INTO 1.10 D BRICKFIELD ROAD, LEFT INTO RANDLES ROAD, LEFT 1.10 D BRICKFIELD ROAD, LEFT INTO RANDLES ROAD, LEFT 1.10 CAN OFF-RAMP TO BEREA ROAD NORTH, ALONG 1.10 LEOPOLD STREET, INTO CANONGATE ROAD AND PROC 1.11 D AND STREET, INTO CANONGATE ROAD AND PROC 1.12 TO AD SOUTH TAXI RANK (DURBAN) TO STARTING POIN 1.15 CADD, INTO WESTERN FREEWAY (N3), WESTBOUND, LE 1.15 CAN, NO.70 ON DUNBAR ROAD. 1.14 STREET TAXI STOP TO STARTING POINT: RANK NO.70 (DU 1.15 POINT ON VICTORIA STREET, RIGHT INTO QUEEN STREET, 1.20 JAU, INTO THE WESTERN FREEWAY (N3) WESTBOUND, LEF 1.20 JAU, JAU, JAU, JAU, JAU, JAU, JAU, JAU,	WIGGIN INTO AN BEREA EED TO IT: RANH FT INTO V NBAR RO RIGHT IN T INTO A	IS ROAD, LEFT INTO BELLAIR ROAD, RIGHT INTO JAN SMUTS N ON-RAMP TO THE WESTERN FREEWAY, (N3), EASTBOUND, (N3), ROAD NORTH, INTO OLD DUTCH ROAD, RIGHT INTO MARKET THE END POINT AT CANONGATE SOUTH TAXI RANK. (NO:70 (DURBAR ROAD) CATO MANOR. AN OFF-RAMP TO BRICKFIELD ROAD, LEFT INTO BRICKFIELD VIGGINS ROAD, LEFT INTO DUNBAR ROAD, ALONG DUNBAR ROAD DAD) CATO MANOR.
12.2	21004R21004R00047727 - CATO MANOR TO DURBAN ROUTE 2 INWARD JOURNEY FROM RANK NO. 70 (DURBAR ROAD) CATO MANOR TO DURBAN (VICTORIA STREET TAXI STOP) FROM RANK NO. 70 (DURBAR ROAD, ALONG DUNBAR ROAD, RIGHT INTO WIGGINS ROAD, LEFT INTO BELLAIR ROAD, RIGHT INTO JAN SMUTS HIGHWAY, LEFT INTO BRICKFIELD ROAD, LEFT INTO RANDLES ROAD, LEFT INTO AN ONRAMP TO THE WESTERN FREEWAY (N3), EASTBOUND, ALONG THE N3, LEFT INTO AN OFF-RAMP T BEREA ROAD NORTH, RIGHT INTO BOTANIC GARDENS ROAD, LEFT INTO BREA ROAD, OUTH, INTO BEREA ROAD, INTO WEST STREET LEFT INTO FIELD STREET LEFT INTO QUEENS STREET RIGHT INTO VICTORIA STREET TO THE END OF POINT ON VICTORI/ STREET OPPOSITE SOLDIERS WAY BUS RANK. ALTERNATIVE - ROUTE FROM RANK NO.70 ON DUNBAR ROAD ALONG DUNBAR ROAD, LEFT INTO BOOTH ROAD INTO FRANCOIS ROAD, LEFT INTO UMBILO ROAD (RIGHT INTO BEREA ROAD INTO WEST STREET OR INTO GALE STREET, RIGHT INTO BOOTH ROAD INTO FRANCOIS ROAD, LEFT INTO UMBILO ROAD (RIGHT INTO BEREA ROAD INTO WEST STREET OR INTO GALE STREET, RIGHT INTO MOORE ROAD, LEFT INTO WARWICK AVENUE (ALONG WARWICK AVENUE, LEFT INTO CANONGATE ROAD AND PROCEED TO CANONGATE SOUTH TAXI RANK) OR (RIGHT INTO WAST STREET) - LEFT INTO FIELD STREET, LEFT INTO QUEEN STREET, RIGHT INTO VICTORIA STREET TO THE END POINT ON VICTORIA STREET OPPOSITE SOLDIERS WAY BUS RANK. RESTRICTED FROM PICKING UP ALONG BEREA ROAD SOUTH AND WEST STREET			



12.3

transport Department: Transport Province of KwaZulu-Natal GAZETTE

LGKZNG20-2024-AUG

REGION: ALL

21004R21004R200047785 - CATO MANOR (DUNBAR ROAD) TO DURBAN (CANNON GATE SOUTH) FROM RANK NO.70 DUNBAR ROAD, ALONG DUNBAR ROAD, CROSS OVER BOOTH ROAD, INTO RIDGE VIEW ROAD, LEFT INTO SUNDERLAND ROAD, LEFT INTO UMKUBAAN DRIVE, RETURN ALONG UMKUBAAN DRIVE, RIGHT INTO RIDGE VIEW ROAD, RIGHT INTO BOOTH ROAD, LEFT INTO BELLAIR ROAD, AND PROCEED ALONG BELLAIR ROAD TO THE RANK ON BELLAIR ROAD, AND PROCEED ALONG BELLAIR ROAD, RIGHT INTO JAN SMUTS HIGHWAY, LEFT INTO BRICKFIELD ROAD, LEFT INTO RANDLES ROAD, LEFT INTO AN ON-RAMP TO THE WESTERN FREEWAY (N3), EASTBOUND, ALONG THE N3, LEFT INTO AN OFF-RAMP TO BEREA ROAD NORTH INTO OLD DUTCH ROAD, RIGHT INTO MARKET STREET, RIGHT INTO LEOPOLD DUTC CANORGATE SOUTH TAYL BANK STREET, INTO CANONGATE SOUTH TAXI RANK.

ALTERNATIVE RIGHT INTO BOTANIC GARDENS ROAD, LEFT INTO BEREA ROAD SOUTH, INTO BEREA ROAD, INTO WEST STREET, LEFT INTO FIELD STREET, LEFT INTO QUEEN STREET, RIGHT INTO VICTORIA STREET TO THE END POINT ON VICTORIA STREET OPPOSITE SOLDIERS WAY BUS RANK AND RETURN AS PER 4.2 OR 4.4

RETURN FROM VICTORIA STREET TAXI STOP TO STARTING POINT: RANK NO: 70 (DUNBAR ROAD) CATO MANORS. FROM PICK UP POINT ON VICTORIA STREET, RIGHT INTO QUEEN STREET, RIGHT INTO RUSSEL STREET, LEFT INTO LEOPOLD STREET, INTO CANONGATE ROAD INTO THE WESTERN FREEWAY (N3), WESTBOUND, LEFT INTO AN OFF-RAMP TO BRICKFIELD ROAD, LEFT INTO BRICKFIELD, RIGHT INTO JAN SMUTS HIGHWAY, LEFT INTO BELLAIR ROAD, RIGHT INTO WIGGINS ROAD, LEFT INTO DUNBAR ROAD, ALONG DUNBAR ROAD AND PROCEED TO RANK NO: 70 DUNBAR.

INTO GALE STREET, RIGHT INTO MOORE ROAD, LEFT INTO WARWICK AVENUE, [ALONG WARWICK AVENUE, LEFT INTO CANONGATE ROAD AND PROCEED TO CANONGATE SOUTH TAXI RANK] AND RETURN AS PER 4.2

FROM CANONGATE SOUTH TAXI RANK, INTO CANONGATE ROAD, INTO WESTERN FREEWAY N3, WESTBOUND, LEFT INTO CANONGATE ROAD, INTO AN OFF-RAMP TO BRICKFIELD ROAD, RIGHT INTO JAN SMUTS HIGHWAY, LEFT INTO BELLAIR ROAD PROCEED LEFT INTO BOOTH ROAD, LEFT INTO RIDGE VIEW ROAD, LEFT INTO SUNDERLAND ROAD, LEFT INTO UMKUBAAN DRIVE, RETURN ALONG UMKUBAAN DRIVE, RIGHT INTO RIDGE VIEW ROAD, ACROSS BOOTH ROAD INTO DUNBAR ROAD AND PROCEED TO RANK NO: 70 ON DUNBAR ROAD.

	Depar Trans	nsport tment: port ice of KwaZulu-Natal		GAZETTE LGKZNG20-2024-AUG REGION: ALL
1)	Application Number: APR	P0180989	2)	Gazette Number: LGKZNG20-2024-AUG
3)	Applicant: ME NGCOBO ID NO. 7304035538080 Association: BERGVILLE	TAXI ASSOCIATION	4)	Applicant Address: P.O.BOX 397 BERGVILLE 3350
5)	Existing Licence Holder: ID NO. NOT APPLICABLE		6)	Existing Licence Holder Address: NOT APPLICABLE
7)	Type of application: NEW	OPERATING LICENCE	8)	Operating Licence Number: NOTAVAILABLE
9)	Vehicle Type: MINIBUS		10)	1 X 15 (SEATED) + 0 (STANDING)
11)	Region: UTHUKELA			
12.1	SCHOOL, ON THE SAME R	K STRAIGHT WITH P304, TURN RIGHT	EFT TO KINGSWAY, 1	N TO P304, TURN RIGHT TO P288, RETURN AT NTSHUKANGIHLALE TURN RIGHT TO TATHAM ROAD, TURN LEFT INTO WEST STREET,

	transport Department: Transport Province of KwaZulu-Natal		GAZETTE LGKZNG20-2024-AUG REGION: ALL		
1)	Application Number: APP0180998	2)	Gazette Number: LGKZNG20-2024-AUG		
3)	Applicant: ME NGCOBO ID NO. 7304035538080 Association: BERGVILLE TAXI ASSOCIATION	4)	Applicant Address: P.O BOX 397 BERGVILLE 3350		
5)	Existing Licence Holder: NOT APPLICABLE ID NO. NOT APPLICABLE	6)	Existing Licence Holder Address: NOT APPLICABLE		
7)	Type of application: NEW OPERATING LICENCE	8)	Operating Licence Number: NOTAVAILABLE		
9)	Vehicle Type: MINIBUS	10)	1 X 15 (SEATED) + 0 (STANDING)		
11)	Region: UTHUKELA				
12.1	2202DH2202DH00047598 - MAZIZINI- BERGVILLE FROM MAZIZINI TAXI RANK STRAIGHT WITH P304, TURN RIGHT INTO D1264, RETURN TO P304, TURN RIGHT TO P288, RETURN AT NTSHUKANGIHLALE SCHOOL, ON THE SAME ROUTE, TURN RIGHT TO P340, TURN LEFT TO KINGSWAY, TURN RIGHT TO TATHAM ROAD, TURN LEFT INTO WEST STREET, TO BERGVILLE TAXI RANK, DIRECT AND RETURN WITH THE SAME ROUTE.				
12.2	2202ER2202ER00047775 - BERGVILLE TO PIETERMARITZBURG FROM BERGVILLE TAXI RANK STRAIGHT WITH HIGH STREET, TURN F TURN RIGHT TO N3, TURN LEFT TO CHURCH STREET, TURN LEFT TO				

9	Department: Transport		LGKZNG20-2024-AUG
-	Province of KwaZulu-Natal		REGION: ALL
)	Application Number: APP0181000	2)	Gazette Number: LGKZNG20-2024-AUG
3)	Applicant: S ADAMS ID NO. 7808056145088 Association: AMAOTI TAXI OWNERS ASSOCIATION	4)	Applicant Address: 277 CUBA AREA AMAOTI INANDA 4309
5)	Existing Licence Holder: CN RADEBE ID NO. 8001130703085	6)	Existing Licence Holder Address: 277 CUBA AREA AMAOTI INANDA 4309
7)	Type of application: NORMAL TRANSFER	8)	Operating Licence Number: LGKZN1403003060
))	Vehicle Type: MINIBUS	10)	1 X 15 (SEATED) + 0 (STANDING)
11)	Region: GREATER NORTH		
12.1	2206RT2206LS00053486 - AMAOTI TO DURBAN FROM ANY OF THE INNER CIRCLE POINTS/RANKS (INTERNAL) ON RO LEFT INTO MR93, INTO KWAMASHU HIGHWAY (M25), INTO NORTH CO QUEEN STREET, RIGHT INTO FIELD STREET AND PROCEED TO SOLL WARWICK AVENUE, INTO CENTENARY ROAD AND PROCEED TO CEN ALTERNATIVE ROUTE ALONG THE ABOVE ROUTE INTO KWAMASHU HIGHWAY (M25), TURN ALONG THE ABOVE ROUTE INTO KWAMASHU HIGHWAY (M25), TURN ALONG THE N3, INTO OLD DUTCH ROAD, - (LEFT INTO CENTENARY F RIGHT INTO SOLDIER'S WAY, RIGHT INTO SOLDIER'S WAY TAXI RANI	AST ROAD (R DIER'S WAY TA TENARY ROAL RIGHT INTO T OAD AND PRO	02), INTO UMGENI ROAD – (INTO SOLDIER'S WAY, RIGHT INTO XI RANK), OR RIGHT INTO LEOPOLD STREET, RIGHT INTO TAXI RANK. HE ON-RAMP TO THE N2, LEFT INTO THE ON-RAMP TO THE N3,
	ALTERNATIVE ROUTE ALONG ROUTE (1) ABOVE, INTO KWAMASHU HIGHWAY (M25), TURN I OFF-RAMP TO INANDA ROAD (M21), INTO SEA COW LAKE ROAD, RIG ROAD (M21), ALONG THE OFF-RAMP, LEFT INTO UMGENI ROAD (M19 OR CENTENARY ROAD TAXI RANK USING ROUTE (1) ABOVE. FROM OHLANGE CASH AND CARRY ON WESTHAM DRIVE, ALONG TH THE ROAD WHICH GOES PASS OHLANGE HIGH SCHOOL ON THE SOI	RIGHT INTO TH HT INTO NORT (, ALONG M19) E ROAD LEADI	H COAST ROAD, OR, TURN LEFT INTO THE OFF-RAMP TO INANDA – INTO UMGENI ROAD (R102), AND PROCEED TO SOLDIER'S WAY NG TO D403, - (RIGHT ALONG AND LEFT INTO D403, OR, FOLLOW
	OF THE ROUTES DETAILED ABOVE. RETURN ROUTE: DURBAN TO AMAOTI FROM SOLDIER'S WAY TAXI RANK INTO FIELD STREET, INTO ALBER' HIGHWAY (M25), ALONG M25, INTO MAIN ROAD 93, ALONG MR93, TUI PROCEED TO ANY OF THE INNER CIRCLE POINTS OR INFORMAL RAI LANGALIBALELE SCHOOL ON THE FORWARD JOURNEY AND FROM S ALTERNATIVE ROUTE FROM SOLDIER'S WAY TAXI RANK INTO FIELD STREET, LEFT INTO LE	STREET, INTO IN RIGHT INTO IKS ON ROAD ETTING DOWN	D UMGENI ROAD, INTO NORTH COAST ROAD, INTO KWAMASHU D403, ALONG D403 PASSING LANGALIBALELE SCHOOL, AND D403 (MFEKA'S KRAAL), RESTRICTED FROM PICKING UP AT KWA I ON THE RETURN JOURNEY.
	N3 WESTERN FREEWAY, ALONG THE N3, LEFT INTO THE ON-RAMP T HIGHWAY (MR25), INTO MR93, AND CONTINUE AS PER THE RETURN RETURN ROUTE FROM CENTENARY ROAD TAXI RANK, RIGHT INTO MARKET ROAD LE NORTH COAST ROAD, INTO KWAMASHU HIGHWAY (M25), INTO MR93	O THE N2, INT ROUTE 1 ABO FT INTO ALICE	D N2, ALONG THE N2, LEFT INTO THE OFF-RAMP TO KWAMASHU /E. STREET, LEFT INTO ALBERT STREET, INTO UMGENI ROAD, INTO
2.2	2206RT2206LS00053488 - AMAOTI TO MOUNT EDGECOMBE FROM ANY OF THE INNER CIRCLE POINTS / INFORMAL RANKS (AMAC LANGALIBALELE SCHOOL, TUPN LEFT INTO MAIN ROAD 93, INTO KW N2, TURN LEFT INTO M41 OFF-RAMP, LEFT INTO METROPOLITAN RO	AMASHU HIGH	WAY (M25), LEFT INTO THE ON-RAMP TO THE N2, LEFT ALONG TH
2.3	2206RT2206U200053491 - AMAOTI TO VERULAM FROM AMAOTI (INNER CIRCLE POINTS) ZWELISHA INFORMAL RANK, SCHOOL, LEFT INTO MAIN ROAD 92, ALONG MR93 INTO KWAMASHU R102, RIGHT INTO WICKS STREET, TURN LEFT INTO TODD STREET, F IRELAND STREET AND RETURN.	HIGHWAY, LEF	T INTO THE ON-TAMP TO THE PROVINCIAL ROAD (R102), ALONG
2.4	2206RT2206U800053492 - AMAOTI TO UMHLANGA ROCKS		
	FROM ANY OF THE INNER CIRCLE POINTS / INFORMAL RANKS ON RC DRIVE, LEFT INTO LENHAM DRIVE, RIGHT INTO NORTHERN DRIVE, LI THE ON-RAMP TO M41, ALONG M41, LEFT INTO THE OFF-RAMP TO U M12, TURN RIGHT INTO LIGHTHOUSE ROAD, LEFT INTO TANAGER W.	EFT INTO PHO WHLANGA ROO	ENIX HIGHWAY, ALONG PHOENIX HIGHWAY, TURNING RIGHT INTO XKS DRIVE (M12), LEFT INTO UMHLANGA ROCKS DRIVE, ALONG
2.5	2206RT2206LS00053489 - 1. AMAOTI TO CROSS ROADS (KWAMASHU)		
	FROM AMAOTI (INNER CIRCLE POINTS), ALONG D403 PASS LANGALI HIGHWAY (M25), TURN LEFT INTO THE OFF-RAMP TO MALANDELA RO	BALELE SCHOO DAD / MR93 (CH	OL, LEFT INTO MAIN ROAD 93, ALONG MR93, INTO KWAMASHU ROSS ROADS) TAXI RANK AND RETURN ALONG THE SAME ROUTE.
	RETURN ROUTE 4		
	4.2. KWAMASHU CROSS ROADS TO AMAOTI		
	FROM KWAMASHU CROSS ROADS TAXI RANK (CORNER OF MALAND		193), INTO MALANDELA ROAD, LEFT INTO THE ON-RAMP TO GHT INTO D403, ALONG D403, PASSING LANGALIBALELE SCHOOL

~		transport		GAZETTE
2		Department:		
		Transport		
	ALL SUM	Province of KwaZulu-Natal		REGION: ALL
1)	Application Nur	nber: APP0155249	2)	Gazette Number: LGKZNG20-2024-AUG
3)	Applicant: SW E		4)	Applicant Address:
	ID NO. 88041353 Association: M	223084 FWALUME TAXI ASSOCIATION		WARD 10 NYANGWINI AREA MATHULINI TRIBAL AUTHORITY 4186
5)	Existing Licenc ID NO. NOT APP	e Holder: NOT APPLICABLE PLICABLE	6)	Existing Licence Holder Address: NOT APPLICABLE
7)	Type of applicat	tion: NEW OPERATING LICENCE	8)	Operating Licence Number: NOTAVAILABLE
ý 9)	Vehicle Type: M	IINIBUS	10)	1 X 15 (SEATED) + 0 (STANDING)
11)	Region: UGU-O	GWINI		
12.1	22064C21004R1	0049099 - MTWALUME TO DURBAN METRO		
	MOORE ROAD O	ME TAXI RANK, TURTON, ALONG ISIPOFU ROAD UP DFF-RAMP, RIGHT INTO WARWICK AVENUE, LEFT IN DAD AND WARWICK AVENUE AND RETURN AS PER	TO ETNA LANE A	IG THE N2, INTO M4 (ALBERT LUTHULI FREEWAY), LEFT INTO ND PROCEED TO AN APPROVED TAXI RANK AT THE CORNER OF
	STREET, RIGHT	OVED TAXI RANK AT THE CORNER OF WARWICK AV INTO MARKET ROAD, LEFT INTO MOORE ROAD, INT IN 1, TO THE MTWALUME TAXI RANK.	/ENUE AND CAO IO M4 (ALBERT L	NGATE ROAD, LEFT INTO WARWICK AVENUE, RIGHT INTO ALICE UTHULI FREEWAY) ALONG THE M4, INTO THE M2 AND PROCEED
12.2	22064C2100HE0	0049100 - MTWALUME TO PORT SHEPSTONE		
	RANK (DROP AN INTO REYNOLD		N ROAD, TURN R	HEPSTONE AND HIBBERDENE) LEFT INTO HIBBERDENE SPAR TAXI IGHT INTO BAISLY STREET, RIGHT INTO CONNOR STREET, LEFT SHEPSTONE TAXI RANK.
		DAD, RIGHT INTO ANGLICAN CHURCH ROAD, LEFT II	NTO NELSON MA	NDELA AVENUE, RIGHT INTO PORT SHEPSTONE TAXI RANK.
	OR ALONG MARBUI	RGH ROAD INTO INDUSTRIAL AREA, DROP AND PICH	K AND RETURN I	NTO PORT SHEPSTONE TAXI RANK ALONG THE SAME ROUTE.
	AND INTO ISIPO		, LEFT INTO ACK	EN STREET LEFT INTO DURBAN OLD MAIN ROAD TO HIBBERDENE AT TURTON INTO MTWALUME TAXI RANK.
		DFU ROAD TO MABHELENI SHAYA MOYA TAXI RANK	, DROP AND PICI	K UP, AND RETURN TO MTWALUME TAXI RANK.
	OR FROM MTWALU BAISLY STREET ROUTE INTO RE	, LEFT INTO CONNOR STREET ALONG RIGHT INTO F	IORITY ROAD, RI REYNOLD STREE	GHT INTO PORT SHEPSTONE OLD MAIN ROAD, RIGHT INTO T INTO PORT SHEPSTONE TAXI RANK AND RETURN ALONG SAME
12.3	22064C22063V0	0047687 - MTWALUME TO HIBBERDENE		
	ALONG MTWAL	JME TAXI RANK TO HIBBERDENE LEFT TURN INTO U IAY ALONG LEFT TURN INTO HIBBERDENE SPAR TA	JMZINTO OLD MA XI RANK.	AIN ROAD, RIGHT TURN INTO MTWALUME STATION 79 RIGHT TURN
12.4	22064C22066V1	0049101 - MTWALUME TO UMZINTO		
	INTO IFAFA BEA	ME TAXI RANK ALONG ISIPOFU OLD MAIN ROAD TO CH, NO R84 (DROP AND PICK UP) AND RETURN TO EST, RIGHT INTO UMZINTO AND PROCEED TO UMZII	N2 FREEWAY, AL	T INTO MTWALUME STATION, NO 79, LEFT INTO N2 FREEWAY, LEFT ONG N2, LEFT INTO PARK RYNIE AND PROCEED TO UMZINTO
	FROM MTWALU	ME TAXI RANK LEFT INTO AND ALONG UMZINTO OL ROAD AND PROCEED RIGHT INTO UMZINTO TAXI R/		EFT INTO ESPERANZA MAIN ROAD TO UMZINTO, RIGHT INTO
	RIGHT INTO PAI PROCEED ALON	IG THE SAME ROUTE TO UMZINTO.	TBURGH HOSPIT	TAL, RIGHT TURN INTO SCOTTBURGH TAXI RANK, DROP OFF, AND
	INTO N2 FREEW	DAD, R104 FROM UMZINTO, LEFT INTO PARK RYNIE	ROAD RIGHT INT VALUME WEST S	O N2 FREEWAY, LEFT INTO IFAFA BEACH, R84 DROP AND RETURN IDE OF MTWALUME R79 LEFT INTO PORT SHESPTONE OLD MAIN
		TAXI RANK ALONG MAIN ROAD RIGHT TURN INTO H	HIBBERDENE OL	D MAIN RIGHT INTO MTWALUME TAXI RANK.

		transport Department: Transport Province of KwaZulu-Natal		GAZETTE LGKZNG20-2024-AUG REGION: ALL
12.5	2206LS22066V10	0047685 - MTWALUME TO UMZINTO		
	IFAFA BEACH NO		VAY ALONG LEFT TURN INTO PARK RYNIE I	EFT TURN INTO N2 FREEWAY LEFT TURN INTO UMZINTO 104 ALONG WEST OF PARK RYNIE TO
	-OR-			
	RIGHT INTO UM SCOTTBURGH H	ME TAXI RANK LEFT TURN INTO UMZINTO O ZINTO MAIN ROAD ALONG RIGHT TURN INTO IOSPITAL RIGHT TURN INTO SCOTTBURGH I ROP OFF RENISHAW STATION BACK TO UM:	UMZINTO TAXI RANK OR RIGHT TURN INT HOSPITAL RIGHT TURN INTO SCOTTBURGH	O PARK RYNIE OLD MAIN ROAD ALONG
	BACK INTO N2 F			DNG LEFT TURN INTO IFAFA BEACH 84 DROP NTO PORT SHEPSTONE OLD MAIN ROAD
	-OR-			
	RETURN FROM RANK.	UMZINTO TAXI RANK ALONG MAIN ROAD RIG	GHT TURN INTO HIBBERDENE OLD MAIN RC	DAD ALONG RIGHT TURNS MTWALUME TAXI
12.6	2206LS22067A10	047684 - MTWALUME TO PORT SHEPSTONE		
	DROP AND PICK	UP THEN TURN LEFT INTO PORT SHEPSTO LEFT TURN INTO REYNOLD STREET ALONG	NE OLD MAIN ROAD ALONG RIGHT TURN IN	N LEFT INTO HIBBERDENE SPAR TAXI RANK NTO BAISLY STREET RIGHT TURN INTO CONNOR JUE ALONG RIGHT TURN INTO PORT
	-OR-			
	ALONG OLD MAI PORT SHEPSTO	N ROAD, RIGHT TURN INTO ANGLICAN CHU NE TAXI RANK OR ALONG MARBURGH ROAI	RCH ROAD ALONG LEFT TURN INTO NELSC D INTO FACTORIES DROP AND PICK BACK I	ON MANDELA AVENUE ALONG RIGHT TURN INTO INTO PORT SHEPSTONETAXI RANK.

		transport Department: Transport Province of KwaZulu-Natal		GAZETTE LGKZNG20-2024-AUG REGION: ALL
1)	Application Nun	nber: APP0154682	2)	Gazette Number: LGKZNG20-2024-AUG
3)	Applicant: SR Z ID NO. 83022856 Association: IZI		4)	Applicant Address: PO BOX 101 IZINGOLWENI 4260
5)	Existing Licence ID NO. NOT APP	e Holder: NOT APPLICABLE PLICABLE	6)	Existing Licence Holder Address: NOT APPLICABLE
7)	Type of applicat	ion: NEW OPERATING LICENCE	8)	Operating Licence Number: NOTAVAILABLE
9)	Vehicle Type: M	INIBUS	-, 10)	1 X 15 (SEATED) + 0 (STANDING)
11)	Region: UGU-O		,	
, 12.1	21008S21004R10	0050684 - IZINGOLWENI TO DURBAN		
				.EFT INTO M4. PROCEED ALONG M4 TO DURBAN APPROVED TAXI
		D, LOAD AND RETURN ALONG THE FORWARD ROUTE I	N REVERSE.	
12.2	21008S21008S00	0050687 - IZINGOLWENI TO EDEN STORE		
	FROM IZINGOLV REVERSE.	VENI TAXI RANK TAKE P284 TO EDEN STORE APPROVI	ED TAXI RANK	. OFFLOAD, LOAD AND RETURN ALONG THE FORWARD ROUTE IN
12.3	21008S21008S00	0050709 - IZINGOLWENI RURAL TO HARDING		
	FROM IZINGOLV		G N2-22 INTO	HARDING TAXI RANK.OFFLOAD, LOAD AND RETURN ALONG THE
12.4	21008S21008S00	0050719 - IZINGOLWENI TO MARGATE		
	FROM IZINGOLV ROUTE.	VENI TAXI RANK TAKE P284 AND TURN LEFT TO P732 A	AND STRAIGH	T TO MARGATE TAXI RANK AND RETURN ALONG THE SAME
12.5	21008S21008S00	0050736 - IZINGOLWENI TO ORIBI FLATS		
	FROM IZINGOLV	VENI TAXI RANK TURN TO N2-22 ORIBI FLATS AND RET	URN ALONG	THE SAME ROUTE.
12.6	21008S21008S00	0050769 - IZINGOLWENI TO THONJENI / MAHLABATHIN	l.	
	FROM IZINGOLV	VENI TAXI RANK, TURN LEFT TO N2-22, TURN RIGHT TO	2 D860 TO TH	ONJENI / MAHLABATHINI AND RETURN ALONG THE SAME ROUTE.
12.7		0050773 - IZINGOLWENI TO THUNGWA TAXI RANK.		
	FROM IZINGOLV	VENI TAXI RANK TURN LEFT TO N2-22, TURN RIGHT TO TE IN REVERSE.	D1084 TO TH	UNGWA TAXI RANK. OFFLOAD, LOAD AND RETURN ALONG THE
12.8	21008S2100HE1	0050765 - IZINGOLWENI TO PORT SHEPSTONE TAXI RA	ANK.	
	FROM IZINGOLV		2 STRAIGHT 1	HROUGH TO PORT SHEPSTONE TAXI RANK AND RETURN ALONG
12.9	22064C2206LS10	0050681 - IZINGOLWENI TO CHIBINI		
		ED TAXI RANK IN IZINGOLWENI TURN RIGHT INTO P284 13 THE FORWARD ROUTE IN REVERSE.	I,INTO N2,TUF	IN LEFT INTO P58, TO CHIBINI TAXI RANK. OFF LOAD, LOAD AND
12.10		00050609 - IZINGOLWENI TO GCILIMA BAMBULA		
		ED TAXI RANK IN IZINGOLWENI, INTO P284. PROCEED A		NTO APPROVED TAXI RANK BAMBULA TAXI RANK, TURN LEFT TO WARD ROUTE IN REVERSE.

		transport		GAZETTE
0		Department:		LGKZNG20-2024-AUG
-		Transport		
	Sum Sum	Province of KwaZulu-Natal		REGION: ALL
1)	Application Nu	mber: APP0154456	2)	Gazette Number: LGKZNG20-2024-AUG
3)	Applicant: TO 0 ID NO. 6508310 Association: IZ		4)	Applicant Address: PO BOX 356 PORT SHEPSTONE 4240
5)	Existing Licence ID NO. NOT APP	e Holder: NOT APPLICABLE PLICABLE	6)	Existing Licence Holder Address: NOT APPLICABLE
7)	Type of applica	tion: NEW OPERATING LICENCE	8)	Operating Licence Number: NOTAVAILABLE
9)	Vehicle Type: N	IINIBUS	10)	1 X 15 (SEATED) + 0 (STANDING)
11)	Region: UGU-O	GWINI		
12.1	I 21008S21004R10050684 - IZINGOLWENI TO DURBAN FROM APPROVED TAXI RANK IN IZINGOLWENI, TURN LEFT INTO N2-22, AND TURN LEFT INTO M4. PROCEED ALONG M4 TO DURBAN APPROVED TAXI RANK. OFFLOAD, LOAD AND RETURN ALONG THE FORWARD ROUTE IN REVERSE.			
12.2	21008S21008S0	0050687 - IZINGOLWENI TO EDEN STORE		
	FROM IZINGOLWENI TAXI RANK TAKE P284 TO EDEN STORE APPROVED TAXI RANK. OFFLOAD, LOAD AND RETURN ALONG THE FORWARD ROUTE IN REVERSE.			
12.3	21008S21008S0	0050709 - IZINGOLWENI RURAL TO HARDING		
		WENI TAXI RANK TURN LEFT TO N2-22.PROCEED A ITE IN REVERSE.	LONG N2-22 INTO	HARDING TAXI RANK.OFFLOAD, LOAD AND RETURN ALONG THE
12.4	21008S21008S0	0050719 - IZINGOLWENI TO MARGATE		
	FROM IZINGOL	WENI TAXI RANK TAKE P284 AND TURN LEFT TO P7	732 AND STRAIGH	T TO MARGATE TAXI RANK AND RETURN ALONG THE SAME
12.5	21008S21008S0	0050736 - IZINGOLWENI TO ORIBI FLATS		
	FROM IZINGOL	WENI TAXI RANK TURN TO N2-22 ORIBI FLATS AND	RETURN ALONG	THE SAME ROUTE.
12.6	21008S21008S0	0050769 - IZINGOLWENI TO THONJENI / MAHLABA	THINI.	
	FROM IZINGOL	WENI TAXI RANK, TURN LEFT TO N2-22, TURN RIGH	IT TO D860 TO TH	ONJENI / MAHLABATHINI AND RETURN ALONG THE SAME ROUTE.
12.7	21008S21008S0	0050773 - IZINGOLWENI TO THUNGWA TAXI RANK.		
		WENI TAXI RANK TURN LEFT TO N2-22, TURN RIGH JTE IN REVERSE.	T TO D1084 TO TH	IUNGWA TAXI RANK. OFFLOAD, LOAD AND RETURN ALONG THE
12.8	21008S2100HE1	0050765 - IZINGOLWENI TO PORT SHEPSTONE TAX	XI RANK.	
	FROM IZINGOL		N2-22 STRAIGHT	THROUGH TO PORT SHEPSTONE TAXI RANK AND RETURN ALONG
12.9	22064C2206LS1	0050681 - IZINGOLWENI TO CHIBINI		
		ED TAXI RANK IN IZINGOLWENI TURN RIGHT INTO G THE FORWARD ROUTE IN REVERSE.	P284,INTO N2,TUF	IN LEFT INTO P58, TO CHIBINI TAXI RANK. OFF LOAD, LOAD AND
12.10	2209WC2209WC	C00050609 - IZINGOLWENI TO GCILIMA BAMBULA		
		ED TAXI RANK IN IZINGOLWENI, INTO P284. PROCE GCILIMA TAXI RANK, OFFLOAD, LOAD AND RETURI		NTO APPROVED TAXI RANK BAMBULA TAXI RANK, TURN LEFT TO RWARD ROUTE IN REVERSE.

		transport Department: Transport Province of KwaZulu-Natal		GAZETTE LGKZNG20-2024-AUG REGION: ALL	
1)	Application Nu	mber: APP0156251	2)	Gazette Number: LGKZNG20-2024-AUG	
3)	Applicant: SC E ID NO. 7201020 Association: Th		4)	Applicant Address: PO BOX 663 HARDING 4680	
5)	Existing Licence ID NO. NOT API	e Holder: NOT APPLICABLE PLICABLE	6)	Existing Licence Holder Address: NOT APPLICABLE	
7)	Type of applica	tion: NEW OPERATING LICENCE	8)	Operating Licence Number: NOTAVAILABLE	
9)	Vehicle Type: M	IINIBUS	10)	1 X 15 (SEATED) + 0 (STANDING)	
11)	Region: UGU-O	GWINI			
12.1	22026D22026D00052010 - HARDING TAXI RANK TO EGUGWINI.				
	STREET UNTIL	APPROACHING THE LIVINGSTONE / HAWKINS STREET I	NTERSECTIO	ACHING THE INTERSECTION, TURN LEFT INTO LIVINGSTONE IN; TURN RIGHT INTO HAWKINS STREET LEADING TO N2. E LEFT TO UMZIMKULU ROAD AND PROCEED INTO APPROVED ITE IN REVERSE.	
12.2	22026D22026D0	0052011 - HARDING TO KWA-JALI			
	STREET UNTIL	APPROACHING THE LIVINGSTONE / HAWKINS STREET I	NTERSECTION NG TO THE L	ACHING THE INTERSECTION, TURN LEFT INTO LIVINGSTONE NI; AND TURN RIGHT INTO HAWKINS STREET LEADING TO N2. EFT (WEZA ROAD), PROCEED AGAIN INTO APPROVED TAXI RANK N REVERSE.	
12.3	FROM APPROV STREET UNTIL ALONG N2 AND	APPROACHING THE LIVINGSTONE / HAWKINS STREET I	NTERSECTIO	ACHING THE INTERSECTION, YOU TURN LEFT INTO LIVINGSTONE DN; TURN RIGHT INTO HAWKINS STREET LEADING TO N2. PROCEED WEZI (WEZA ROAD). OFFLOAD, LOAD AND RETURN ALONG THE	
12.4	22026D22026D0	0052013 - HARDING TAXI RANK TO WEZA SAWMILL.			
	STREET UNTIL	YOU APPROACH THE LIVINGSTONE / HAWKINS STREET NG N2 AND TURN LEFT (WEZA ROAD) INTO APPROVED ⁻	INTERSECT	ACHING THE INTERSECTION, TURN LEFT INTO LIVINGSTONE ION; TURN RIGHT INTO HAWKINS STREET LEADING TO N2. I SAWMILL. OFFLOAD, LOAD AND RETURN ALONG THE FORWARD	
12.5	22026D22026D0	0052014 - HARDING TAXI RANK TO KWA MBOTHO.			
	STREET UNTIL	APPROACHING THE LIVINGSTONE / HAWKINS STREET II TURN RIGHT (EAST), PROCEED INTO APPROVED TAXI I	NTERSECTIO	ACHING THE INTERSECTION TURN LEFT INTO LIVINGSTONE NI, TURN RIGHT INTO HAWKINS STREET LEADING TO N2. PROCEED MBOTHO. OFFLOAD, LOAD AND RETURN ALONG THE FORWARD	
12.6	22026D22026D0	0052015 - HARDING TO SANTOMBE			
	STREET UNTIL	APPROACHING LIVINGSTONE / HAWKINS STREET INTEF TURN RIGHT (EAST), PROCEED INTO APPROVED TAXI I	RSECTION, T	ACHING THE INTERSECTION, TURN LEFT INTO LIVINGSTONE URN RIGHT INTO HAWKINS STREET LEADING TO N2. PROCEED TOMBE. OFFLOAD, LOAD AND RETURN ALONG THE FORWARD	
12.7	22026D22026D0	0052016 - HARDING TAXI RANK TO NYUSWA.			
	STREET UNTIL PROCEED ALO	YOU APPROACH THE LIVINGSTONE / HAWKINS STREET	INTERSECT	ACHING THE INTERSECTION, YOU TURN LEFT INTO LIVINGSTONE ION: TURN RIGHT INTO HAWKINS STREET LEADING TO N2. INK IN NYUSWA. OFFLOAD, LOAD AND RETURN ALONG THE	
12.8	22026D22026D0	0052017 - HARDING TO RIETVLEI			
	FROM APPROVED TAXI RANK IN HARDING TURN LEFT TO FIELD STREET UPON REACHING THE INTERSECTION, TURN LEFT INTO LIVINGSTONE STREET UNTIL APPROACHING THE LIVINGSTONE/HAWKINS STREET INTERSECTION; TURN RIGHT INTO HAWKINS STREET LEADING TO N2. PROCEED ALONG N2 AND TURN LEFT (WEZA) PROCEED UNTIL YOU JOIN R56 (MANUBER) AND TURN RIGHT AND PROCEED INTO APPROVED TAXI RANK IN RIETVLEI, OFFLOAD, LOAD AND RETURN ALONG THE FORWARD ROUTE IN REVERSE.				
12.9	22026D22026D0	0052019 - HARDING TO KWA-GQIGQA			
	FROM APPROVED TAXI RANK IN HARDING TURN LEFT TO FIELD STREET UPON REACHING THE INTERSECTION, LEFT INTO LIVINGSTONE STREET UNTIL APPROACHING THE LIVINGSTONE / HAWKINS STREET INTERSECTION, TURN RIGHT INTO HAWKINS STREET LEADING TO N2. AT HAWKINS STREET TURN LEFT AND PROCEED ALONG BIZANA ROAD UNTIL YOU TURN TO THE LEFT TO KWA-GQIGQA ROAD P327 AND PROCEED INTO APPROVED TAXI RANK. OFFLOAD, LOAD AND RETURN ALONG THE FORWARD ROUTE IN REVERSE.				
12.10	22026D22026D0	0052020 - HARDING TO KWAMACHI			
	LEFT INTO LIVIN	NGSTONE STREET UNTIL YOU APPROACH THE LIVINGS	TONE / HAW	G THE LIVINGSTONE / FIELD STREET INTERSECTION, YOU TURN KINS STREET YOU TURN TO THE LEFT AND PROCEED WITH BIZANA D APPROVED TAXI RANK. OFFLOAD, LOAD AND RETURN ALONG	

		transport Department: Transport Province of KwaZulu-Natal		GAZETTE LGKZNG20-2024-AUG REGION: ALL
1)	Application Nur	nber: APP0181032	2)	Gazette Number: LGKZNG20-2024-AUG
3)	Applicant: JE ZO ID NO. 77090853 Association: DA		4)	Applicant Address: 14 WONDODER RD WEMBLEY PIETERMARITZBURG 3201
5)	Existing Licence ID NO. NOT APP	e Holder: NOT APPLICABLE PLICABLE	6)	Existing Licence Holder Address: NOT APPLICABLE
7)	Type of applicat	tion: NEW OPERATING LICENCE	8)	Operating Licence Number: NOTAVAILABLE
9)	Vehicle Type: M	IINIBUS	10)	1 X 15 (SEATED) + 0 (STANDING)
11)	Region: UMGUN	NGUNDLOVU	,	
12.1	INBOUND: FROM OUTBOUND: FR	0049464 - DALTON TO DURBAN /I DALTON RANK NO.1 (KPX0051) VIA P503, P63, P424 OM DURBAN VIA N3, OHRTMANN, GREYTOWN, MR6,		
12.2	INBOUND: FROM	0049465 - DALTON TO TONGAAT // DALTON RANK NO.1 (KPX0051) VIA P581, P156, MR2 OM TONGAAT VIA (P2-2), MR25, P181 TO DALTON RA		
12.3	INBOUND: FROM	0049469 - NEW HANOVER TO DALTON // NEW HANOVER RANK- MR6 (KPX0050) VIA MR6, P15 OM DALTON RANK NO.1 (KPX0050) VIA: P156, MR6 TO		
12.4	INBOUND: FROM	0049470 - NJENGABANTU TO DALTON / NJENGABANTU VIA P278, P158, P156 TO DALTON R OM DALTON RANK NO.1 (KPX0051) VIA P156, P158, P		
12.5	INBOUND: FROM			WN - P12, P294, N3) TO GREYTOWN AND JOHANNESBURG. WN) MR6, P159, P342 TO DALTON (KPX0051).
12.6	OUTBOUND: FROM GREYTOWN AND JOHANNESBURG VIA (N3, P294, P12 – GREYTOWN) MR6, P159, P342 TO DALTON (KPX0051). 23800Y2100H300049462 - DALTON TO PIETERMARITZBURG INBOUND FROM: DALTON – RANK NO.1 (KPX0051) VIA P503, P36, MR52, P424, MR6, GREYTOWN, CHURCH, OLD MARKET TO LONGMARKET - ADJACENT CAPITAL CENTRE CAR PARK RANK NO.4, (KPC0083). OUTBOUND: FROM LONGMARKET STREET - ADJACENT CAPITAL CENTRE CAR PARK NO.4 (KPC0083), VIA LONGMARKET, EAST, CHURCH, GREYTOWN, MR6, P424, MR25, P36, P503 TO DALTON RANK NO.4 (KPX0051).			

		transport Department: Transport Province of KwaZulu-Natal		GAZETTE LGKZNG20-2024-AUG REGION: ALL
1)	Application Nun	nber: APP0181034	2)	Gazette Number: LGKZNG20-2024-AUG
3)	Applicant: BB Z ID NO. 60022507 Association: GF		4)	Applicant Address: 97 OLYMPIA WAY NORTHDALE PMB 3201
5)	Existing Licence ID NO. NOT APF	• Holder: NOT APPLICABLE ·LICABLE	6)	Existing Licence Holder Address: NOT APPLICABLE
7)	Type of applicat	ion: NEW OPERATING LICENCE	8)	Operating Licence Number: NOTAVAILABLE
9)	Vehicle Type: M	INIBUS	10)	1 X 15 (SEATED) + 0 (STANDING)
11)	Region: UMGUN	IGUNDLOVU		
12.1	22069N22068T00	053433 - BISLEY TO PIETERMARITZBURG		
	INBOUND: FROM ORIBI ROAD TERMINUS-OPPOSITE ORIBI VALLEY (KPR0109) VIA: ORIBI, LONG, BUCKLEY, BOWKER, ORIBI, KING EDWARD, DURBAN, COMMERCIAL, LONGMARKET, RETIEF, PIETERMARITZ, BISHOFF, CHURCH, OLD MARKET. OUTBOUND: FROM CITY TERMINAL-BUS/TAXI SERVICE (KPC0003)VIA: COMMERCIAL, DURBAN, KING EDWARD, ORIBITO TO ORIBI ROAD TERMINUS- OPPOSITE ORIBI VILLAGE (KPR0109).			

		transport Department: Transport Province of KwaZulu-Natal		GAZETTE LGKZNG20-2024-AUG REGION: ALL
1)	Application Nur	nber: APP0181035	2)	Gazette Number: LGKZNG20-2024-AUG
3)	Applicant: BB Z ID NO. 60022507 Association: GF		4)	Applicant Address: 97 OLYMPIA WAY NORTHDALE PMB 3201
5)	Existing Licence ID NO. NOT APP	e Holder : NOT APPLICABLE ² LICABLE	6)	Existing Licence Holder Address: NOT APPLICABLE
7)	Type of applicat	tion: NEW OPERATING LICENCE	8)	Operating Licence Number: NOTAVAILABLE
9)	Vehicle Type: M	INIBUS	10)	1 X 14 (SEATED) + 0 (STANDING)
11)	Region: UMGUN	IGUNDLOVU		
12.1	22069N22068T00	0053433 - BISLEY TO PIETERMARITZBURG		
	INBOUND: FROM ORIBI ROAD TERMINUS-OPPOSITE ORIBI VALLEY (KPR0109) VIA: ORIBI, LONG, BUCKLEY, BOWKER, ORIBI, KING EDWARD, DURBAN, COMMERCIAL, LONGMARKET, RETIEF, PIETERMARITZ, BISHOFF, CHURCH, OLD MARKET. OUTBOUND: FROM CITY TERMINAL-BUS/TAXI SERVICE (KPC0003)VIA: COMMERCIAL, DURBAN, KING EDWARD, ORIBITO TO ORIBI ROAD TERMINUS- OPPOSITE ORIBI VILLAGE (KPR0109).			

		transport Department: Transport Province of KwaZulu-Natal		GAZETTE LGKZNG20-2024-AUG REGION: ALL
1)	Application Nun	ber: APP0181063	2)	Gazette Number: LGKZNG20-2024-AUG
3)	Applicant: SX N ID NO. 91060661 Association: KW		4)	Applicant Address: PO BOX 284 KWAMBONAMBI 3915
5)	Existing Licence ID NO. 55090404	e Holder: RZ MFEKAYI 24082	6)	Existing Licence Holder Address: PO BOX 81847 EMPANGENI 3880
7)	Type of applicat	ion: NORMAL TRANSFER	8)	Operating Licence Number: LGKZN0703001803
9)	Vehicle Type: M	INIBUS	10)	1 X 15 (SEATED) + 0 (STANDING)
11)	Region: KING C	ETSHWAYO		
12.1	FROM KWAMBO ROAD TO P497, AND TURN TO R	TURN RIGHT TO P511 TO BHUBHUBHU & MTHWANA	THEN TURN BA	THE ROAD (REGIA STREET), TURN LEFT TO P232, GO UP THE CK TO P497, AGAIN PASS ZONZA, MBABE & MABHUYENI, GO DOWN RN RIGHT TO MAIN STREET, GO TO A-RANK EMPANGENI,
12.2	FROM KWAMBO TURN LEFT TO N		LENI, TURN LEFT	THE ROAD (REGIA STREET), TURN RIGHT TO P232, GO DOWN "TO D249, GO UP THE ROAD TURNING LEFT TO KRUGERRAND ITH PASSENGERS
12.3	FROM SOKHULL	0055891 - SOKHULU TO KWAMBONAMBI I TAXI RANK, GO DOWN MAPHELANE ROAD, PASS (EWAY, GO UP P232 ROAD, TURN LEFT TO REGIA S		IIIL, PASS MALANGA PAN, PASS QEDUSIZI BOTTLE STORE, GO N THE ROAD TO KWAMBONAMBI TAXI RANK.
12.4	2207UV22074410055893 - KWAMBONAMBI TO MTUBATUBAT FROM KWAMBONAMBI TAXI RANK IN REGIA STREET AT KWAMBONAMBI, GO DOWN THE ROAD (REGIA STREET), TURN RIGHT INTO P232, GO DOWN THE ROAD, TURN LEFT INTO N2 FREEWAY, PASS PENICUICK, TEZA, SAFARI, KWAMSANI. ALTERNATIVE: FROM KWAMBONAMBI TAXI RANK IN REGIA STREET AT KWAMBONAMBI, GO DOWN THE ROAD (REGIA STREET), TURN RIGHT INTO P232, GO DOWN THE ROAD, TURN LEFT ONTO N2 FREEWAY, PASS PENICUICK, TEZA, SAFARI, KWAMSANI, TURN RIGHT INTO R618, RIGHT INTO P232, GO DOWN THE ROAD, TURN LEFT ONTO N2 FREEWAY, PASS PENICUICK, TEZA, SAFARI, KWAMSANI, TURN RIGHT INTO R618, RIGHT INTO P232, GO DOWN THE ROAD, TURN LEFT ONTO N2 FREEWAY, PASS PENICUICK, TEZA, SAFARI, KWAMSANI, TURN RIGHT INTO R618, RIGHT INTO THE PLATZA RANK, OFFLOAD AND RETURN WITHOUT PASSENGERS.			

		transport Department: Transport Province of KwaZulu-Natal		GAZETTE LGKZNG20-2024-AUG REGION: ALL
1)	Application Num	ber: APP0181078	2)	Gazette Number: LGKZNG20-2024-AUG
3)	Applicant: MA NO ID NO. 760827570 Association: IZIN		4)	Applicant Address: P.O BOX 90 IZINGOLWENI 4260
5)	Existing Licence ID NO. NOT APPI	Holder: NOT APPLICABLE LICABLE	6)	Existing Licence Holder Address: NOT APPLICABLE
7)	Type of applicati	on: NEW OPERATING LICENCE	8)	Operating Licence Number: LGKZN1003000801
9)	Vehicle Type: MI	NIBUS	10)	1 X 15 (SEATED) + 0 (STANDING)
11)	Region: UGU-OG	WINI		
12.1	21008S21008S000	050687 - IZINGOLWENI TO EDEN STORE		
	FROM IZINGOLW REVERSE.	ENI TAXI RANK TAKE P284 TO EDEN STORE APPROVE	D TAXI RANK	. OFFLOAD, LOAD AND RETURN ALONG THE FORWARD ROUTE IN
12.2	21008S21008S00050732 - FROM IZINGOLWENI TAXI RANK TAKE P284, TURN LEFT TO P57 ROAD AND INTO BIZANA TAXI RANK. OFFLOAD, LOAD AND RETURN ALONG THE FORWARD ROUTE IN REVERSE.			
12.3	21008S21008S000	050736 - IZINGOLWENI TO ORIBI FLATS		
	FROM IZINGOLW	ENI TAXI RANK TURN TO N2-22 ORIBI FLATS AND RET	JRN ALONG	THE SAME ROUTE.
12.4	21008S2100HE10	050765 - IZINGOLWENI TO PORT SHEPSTONE TAXI RA	NK.	
	FROM IZINGOLW THE SAME ROUT		2 STRAIGHT 1	THROUGH TO PORT SHEPSTONE TAXI RANK AND RETURN ALONG
12.5	21008S21008S000	050769 - IZINGOLWENI TO THONJENI / MAHLABATHINI		
	FROM IZINGOLW	ENI TAXI RANK, TURN LEFT TO N2-22, TURN RIGHT TO	D860 TO TH	ONJENI / MAHLABATHINI AND RETURN ALONG THE SAME ROUTE.
12.6	21008S21008S000	050773 - IZINGOLWENI TO THUNGWA TAXI RANK.		
	FROM IZINGOLW FORWARD ROUT		D1084 TO TH	UNGWA TAXI RANK. OFFLOAD, LOAD AND RETURN ALONG THE
12.7	2209WC2209WC0	0050609 - IZINGOLWENI TO GCILIMA BAMBULA		
		D TAXI RANK IN IZINGOLWENI, INTO P284. PROCEED A CILIMA TAXI RANK, OFFLOAD, LOAD AND RETURN ALC		NTO APPROVED TAXI RANK BAMBULA TAXI RANK, TURN LEFT TO
12.8		050681 - IZINGOLWENI TO CHIBINI		
		D TAXI RANK IN IZINGOLWENI TURN RIGHT INTO P284, THE FORWARD ROUTE IN REVERSE.	INTO N2,TUF	IN LEFT INTO P58, TO CHIBINI TAXI RANK. OFF LOAD, LOAD AND
12.9	21008S21004R10	050684 - IZINGOLWENI TO DURBAN		
		D TAXI RANK IN IZINGOLWENI, TURN LEFT INTO N2-22, LOAD AND RETURN ALONG THE FORWARD ROUTE IN		EFT INTO M4. PROCEED ALONG M4 TO DURBAN APPROVED TAXI
12.10	21008S21008S000	050709 - IZINGOLWENI RURAL TO HARDING		
	FROM IZINGOLWENI TAXI RANK TURN LEFT TO N2-22.PROCEED ALONG N2-22 INTO HARDING TAXI RANK.OFFLOAD, LOAD AND RETURN ALONG THE FORWARD ROUTE IN REVERSE.			
12.11	21008S21008S000	050719 - IZINGOLWENI TO MARGATE		
	FROM IZINGOLW ROUTE.	ENI TAXI RANK TAKE P284 AND TURN LEFT TO P732 A	ND STRAIGH	T TO MARGATE TAXI RANK AND RETURN ALONG THE SAME

		transport Department: Transport Province of KwaZulu-Natal		GAZETTE LGKZNG20-2024-AUG REGION: ALL
1)	Application Nur	nber: APP0181085	2)	Gazette Number: LGKZNG20-2024-AUG
3)	Applicant: BG M ID NO. 6806061 Association: SV		4)	Applicant Address: P O BOX 645 WARTBURG 3233
5)	Existing Licenc ID NO. NOT APP	e Holder: NOT APPLICABLE PLICABLE	6)	Existing Licence Holder Address: NOT APPLICABLE
7)	Type of applica	tion: NEW OPERATING LICENCE	8)	Operating Licence Number: NOTAVAILABLE
9)	Vehicle Type: N	IINIBUS	10)	1 X 15 (SEATED) + 0 (STANDING)
11)	Region: UMGUN	NGUNDLOVU		
12.1	2100M921004R1	0049475 - SWAYIMANE TO DURBAN VIA HAMMERSDAI	LE AND PINETO	DWN.
	OUTBOUND FROM: APPROVED TAXI RANK AT SWAYIMANE, LEFT INTO P423 LEFT INTO NAGEL DAM RD (MR1-3), RIGHT INTO R 103 INTO KELLY RD TO APPROVED TAXI RANK AT HAMMERSDALE DROP OFF PASSENGERS. NO PICKING UP AT HAMMERSDALE. RETURN TO R 103 RIGHT ONTO N3, LEFT AT M13 TAKE PINETOWN / WESTMEAD OFF RAMP, LEFT INTO OLD MAIN RD, RIGHT INTO MOODIE ST, RIGHT INTO HILL ST, LEFT INTO LINK RD TO APPROVED TAXI RANK AT PINETOWN. DROP OFF ONLY NO PICKING UP AT PINETOWN. INTO CHAPEL ST, RIGHT INTO CROMPTON ST, LEFT INTO M13, INTO N3, LEFT INTO M4, RIGHT INTO MARKET RD, RIGHT INTO UNIVERSITY AVE, RIGHT INTO LANCERS RD TO APPROVED RANK IN DURBAN, LANCERS RD RANK.			
	INBOUND FROM: LANCERS RD RANK DURBAN, LEFT INTO WARWICK AVE, LEFT ONTO N3 NORTHBOUND, TAKE CATO RIDGE OFF RAMP, RIGHT INTO 103, LEFT INTO NAGEL DAM RD, RIGHT INTO P423 TO APPROVED TAXI RANK IN SWAYIMANE. DROP OFF ON ROADS D1017, D457, D 1019 AND D1013 I SWAYIMANE PERMITTED.			TO N3 NORTHBOUND, TAKE CATO RIDGE OFF RAMP, RIGHT INTO R AYIMANE. DROP OFF ON ROADS D1017, D457, D 1019 AND D1013 IN
	ALTERNATIVE INBOUND ROUTE:			
		S RD RANK DURBAN, LEFT INTO WARWICK AVE INTO N D R614 RIGHT INTO WINDYHILL RD LEFT INTO D599 TC		ND, TAKE OFF RAMP AT GREYTOWN RD PIETERMARITZBURG INTO AXI RANK AT SWAYIMANE.
12.2	2100M921006S1	0049477 - WARTBURG TO GREYTOWN.		
		DM: APPROVED TAXI RANK IN WARTBURG INTO MILL I 3, RIGHT ONTO SERGEANT ST, TO APPROVED TAXI R/		D R614, RIGHT INTO NOODSBURG RD, LEFT INTO KHAMANZI RD, DWN.
		I: APPROVED TAXI RANK IN GREYTOWN, INTO SERGE . RD TO APPROVED TAXI RANK IN WARTBURG.	ANT ST INTO F	8 33 INTO KHAMANZI RD, INTO NOODSBURG RD, INTO D681, INTO
12.3	2100M92100H31	0049476 - WARTBURG TO DALTON.		
		ED TAXI RANK IN WARTBURG INTO MILL RD, RIGHT IN II RANK AT DALTON.	TO R 614, LEFT	INTO D681 INTO NOODSBURG RD LEFT INTO DALTON TO
	INBOUND ROUT	E.		
	FROM APPROV	ED TAXI RANK AT DALTON, INTO NOODSBURG RD INT	O D681INTO R	614 INTO MILL RD TO APPROVED TAXI RANK AT WARTBURG.
12.4	2100M92100H31	0049478 - WARTBURG TO NEW HANOVER		
		UTE: FROM APPROVED TAXI RANK AT WARTBURG IN IVED TAXI RANK AT NEW HANOVER.	ΓΟ MILL RD, LE	FT INTO R 614, RIGHT INTO SCHROEDER'S RD, LEFT INTO R 33
	INBOUND ROUT RANK AT WART		NTO R 33 INTO	SCHROEDER RD INTO R 614, INTO MILL RD TO APPROVED TAXI
12.5	2100M92100H31	0049479 - WARTBURG TO PIETERMARITZBURG		
	OUTBOUND ROUTE: FROM APPROVED TAXI RANK AT WARTBURG INTO MILL RD, LEFT INTO R614, LEFT INTO R33 INTO OLD GREYTOWN RD, INTO CHURCH ST, LEFT INTO MARKET ST RANK DROP OFF AT MARKET RANK, LEFT INTO LONG MARKET ST, LEFT INTO RETIEF ST, RIGHT INTO BERG ST TO CHURCH ST RANK NO 5 BELOW EAST ST. INBOUND ROUTE: FROM CHURCH ST RANK NO 5 INTO EAST ST, INTO CHURCH ST, NITO GREYTOWN RD, INTO R33 RIGHT INTO R614 TO APPROVED TAXI RANK AT WARTBURG.			
12.6	2202L32100H310	0049474 - SWAYIMANE TO PIETERMARITZBURG.		
		UTE: FROM APPROVED TAXI RANK AT SWAYIMANE IN RIGHT INTO RETIEF ST, RIGHT INTO BERG ST TO CHU		INTO R614, LEFT INTO R33 INTO GREYTOWN RD, INTO CHURCH (NO.5.
		E: FROM CHURCH ST RANK NO 5 INTO EAST ST, INTO I RANK AT SWAYIMANE.	CHURCH ST,	NTO GREYTOWN RD, INTO R33 RIGHT INTO R614 INTO P423 TO

		transport Department:		GAZETTE LGKZNG20-2024-AUG
-		Transport Province of KwaZulu-Natal		REGION: ALL
1)	Application Nur	nber: APP0181088	2)	Gazette Number: LGKZNG20-2024-AUG
3)	Applicant: BG M ID NO. 68060615 Association: SV		4)	Applicant Address: P O BOX 645 WARTBURG 3233
5)	Existing Licence ID NO. NOT APP	e Holder: NOT APPLICABLE PLICABLE	6)	Existing Licence Holder Address: NOT APPLICABLE
7)	Type of applicat	tion: NEW OPERATING LICENCE	8)	Operating Licence Number: NOTAVAILABLE
9)	Vehicle Type: M	INIBUS	10)	1 X 15 (SEATED) + 0 (STANDING)
11)	Region: UMGUN	IGUNDLOVU		
12.1	2100M921004R1	0049475 - SWAYIMANE TO DURBAN VIA HAMMERSDA	ALE AND PINETO	DWN.
	APPROVED TAX AT M13 TAKE PI APPROVED TAX	I RANK AT HAMMERSDALE DROP OFF PASSENGERS NETOWN / WESTMEAD OFF RAMP, LEFT INTO OLD N I RANK AT PINETOWN. DROP OFF ONLY NO PICKING	6. NO PICKING U IAIN RD, RIGHT & UP AT PINETO	ITO NAGEL DAM RD (MR1-3), RIGHT INTO R 103 INTO KELLY RD TO P AT HAMMERSDALE. RETURN TO R 103 RIGHT ONTO N3, LEFT INTO MOODIE ST, RIGHT INTO HILL ST, LEFT INTO LINK RD TO WN. INTO CHAPEL ST, RIGHT INTO CROMPTON ST, LEFT INTO M13, GHT INTO LANCERS RD TO APPROVED RANK IN DURBAN, LANCERS
	INBOUND FROM 103, LEFT INTO SWAYIMANE PE	NAGEL DAM RD, RIGHT INTO P423 TO APPROVED TA	(AVE, LEFT ON XI RANK IN SW	TO N3 NORTHBOUND, TAKE CATO RIDGE OFF RAMP, RIGHT INTO R AYIMANE. DROP OFF ON ROADS D1017, D457, D 1019 AND D1013 IN
	ALTERNATIVE I	NBOUND ROUTE:		
		S RD RANK DURBAN, LEFT INTO WARWICK AVE INTO PR614 RIGHT INTO WINDYHILL RD LEFT INTO D599 T		ND, TAKE OFF RAMP AT GREYTOWN RD PIETERMARITZBURG INTO AXI RANK AT SWAYIMANE.
12.2	2100M921006S1	0049477 - WARTBURG TO GREYTOWN.		
	OUTBOUND FRO RIGHT INTO R33	DM: APPROVED TAXI RANK IN WARTBURG INTO MILL 8, RIGHT ONTO SERGEANT ST, TO APPROVED TAXI F	RD, RIGHT INT RANK IN GREYT	D R614, RIGHT INTO NOODSBURG RD, LEFT INTO KHAMANZI RD, DWN.
	INBOUND FROM R614, INTO MILL	: APPROVED TAXI RANK IN GREYTOWN, INTO SERG . RD TO APPROVED TAXI RANK IN WARTBURG.	EANT ST INTO F	3 33 INTO KHAMANZI RD, INTO NOODSBURG RD, INTO D681, INTO
12.3	2100M92100H31	0049476 - WARTBURG TO DALTON.		
		ED TAXI RANK IN WARTBURG INTO MILL RD, RIGHT II II RANK AT DALTON.	NTO R 614, LEFT	INTO D681 INTO NOODSBURG RD LEFT INTO DALTON TO
	INBOUND ROUT	E.		
	FROM APPROVE	ED TAXI RANK AT DALTON, INTO NOODSBURG RD IN	TO D681INTO R	614 INTO MILL RD TO APPROVED TAXI RANK AT WARTBURG.
12.4	2100M92100H31	0049478 - WARTBURG TO NEW HANOVER		
		UTE: FROM APPROVED TAXI RANK AT WARTBURG IN IVED TAXI RANK AT NEW HANOVER.	NTO MILL RD, LE	FT INTO R 614, RIGHT INTO SCHROEDER'S RD, LEFT INTO R 33
	RANK AT WART	BURG.	INTO R 33 INTO	SCHROEDER RD INTO R 614, INTO MILL RD TO APPROVED TAXI
12.5	2100M92100H31	0049479 - WARTBURG TO PIETERMARITZBURG		
	CHURCH ST, LE TO CHURCH ST INTO R33 RIGHT	FT INTO MARKET ST RANK DROP OFF AT MARKET R RANK NO 5 BELOW EAST ST. INBOUND ROUTE: FRO INTO R614 TO APPROVED TAXI RANK AT WARTBUR	ANK, LEFT INTO	FT INTO R614, LEFT INTO R33 INTO OLD GREYTOWN RD, INTO LONG MARKET ST, LEFT INTO RETIEF ST, RIGHT INTO BERG ST RANK NO 5 INTO EAST ST, INTO CHURCH ST, INTO GREYTOWN RD,
12.6	2202L32100H310	0049474 - SWAYIMANE TO PIETERMARITZBURG.		
		UTE: FROM APPROVED TAXI RANK AT SWAYIMANE II RIGHT INTO RETIEF ST, RIGHT INTO BERG ST TO CH		INTO R614, LEFT INTO R33 INTO GREYTOWN RD, INTO CHURCH (NO.5.
	INBOUND ROUT APPROVED TAX	E: FROM CHURCH ST RANK NO 5 INTO EAST ST, INT I RANK AT SWAYIMANE.	O CHURCH ST,	NTO GREYTOWN RD, INTO R33 RIGHT INTO R614 INTO P423 TO

		transport Department: Transport Province of KwaZulu-Natal		GAZETTE LGKZNG20-2024-AUG REGION: ALL			
	SUR SUR						
1) 3)	Applicant: M M ID NO. 8102015		2) 4)	Gazette Number: LGKZNG20-2024-AUG Applicant Address: P O BOX 263 WINTERTON 3340			
5)	Existing Licence ID NO. NOT API	e Holder: NOT APPLICABLE PLICABLE	6)	Existing Licence Holder Address: NOT APPLICABLE			
7)	Type of applica	tion: NEW OPERATING LICENCE	8)	Operating Licence Number: NOTAVAILABLE			
9)	Vehicle Type: N	IINIBUS	10)	1 X 13 (SEATED) + 0 (STANDING)			
11)	Region: UTHUK	ELA					
12.1	2202EV2100MV	00141064 - WINTERTON TO EMASWAZINI					
			URNING RIGHT TO D1	87, INTO AND PROCEED TO EMASWAZINI TAXI RANK, LOAD AND			
12.2		G FORWARD ROUTE IN REVERSE. 10141073 - WINTERTON TO LADYSMITH					
		TON TAXI RANK USING P11, TURN RIGHT TO I					
12.3		10141072 - WINTERTON TO ESTCOURT		F101, TORIN HIGHT TO F30 AND BACK			
	FROM WINTER	TON TAXI RANK TO USING P11, TURN RIGHT	TO JOIN N3. TUBN LEF	T TO P1-9			
	ALTERNATIVE F						
12.4	FROM WINTERTON TAXI RANK INTO WEMBEZI USING P212 TURN LEFT TO P10-1 ROAD AND TURN RIGHT TO D752 AND BACK 2202EV2202ER00141049 - WINTERTON TO BERGVILLE						
12.5	FROM WINTERTON TAXI RANK TO BERGVILLE TAXI, INTO P11 AND PASSING D117 AND D115 AND PROCEED TO BERGVILLE TAXI RANK. 2202EV2202EV00141057 - FROM WINTERTON TO EKUPHUMULENI						
	FROM WINTERTON TAXI RANK USING P11 TURNING RIGHT TO D57 TO EKUPHUMULENI TAXI RANK.						
12.6		00141061 - WINTERTON TO EMAMPEMVINI					
	FROM WINTER	TON TAXI RANK TO EMAMPEMVINI INTO P11	TURNING RIGHT TO P1	82 AND INTO D144 AND RETURN ALONG FORWARD ROUTE IN			
12.7	2202EV2202EV0	00141067 - WINTERTON TO EMHLWAZINI					
	TO EMHLWAZIN	II TAXI RANK OFFLOAD AND LOAD AND RETU		URN RIGHT TO P10-2 AND TURNING LEFT TO P394 AND PROCEED ROUTE IN REVERSE.			
12.8		00141068 - WINTERTON TO EMMAUS					
10.0	_		RNING TO P180-0, TURN	ING RIGHT TO P10-2 AND TURNING TO P394 AND BACK.			
12.9		00141069 - FROM WINTERTON TO ENGOBA					
12.10		ION TAXI RANK TO ENGOBA USING P212 TUP 00141071 - WINTERTON TO SPIQENKOP	INING RIGHT TO P180-	01,TURNING RIGHT TO P10-2 AND TURNING TO P394 AND BACK.			
12.10				RTHER DOWN TURN T1 P181 AND TURN TO P30 AND BACK.			
12.11		00141075 - CONDITIONS/RESTRICTIONS	NIN NIGHT TO POUV FUI	ATTER DOWN TURN TEFTOT AND TURN TO P30 AND BACK.			
			I Y AT DESIGNATED TA	XI RANK OR TAXI STOP, WHICH SHALL EXCLUDE BUS STOPS.			
	2.ENTRY OR RA			MISSION OF THE LANDLORD, A COPY OF WHICH MUST BE SUPPLIED			
		, THE PICKING UP OR SETTING DOWN OF PA		N A COMMON ROUTE, AS CONTEMPLATED BY SECTION 88 (2) (B) OF ROUTE IS NOT PERMITTED. A COPY OF SUCH AGREEMENT MUST			
		4.AT RANKS, WHETHER ON -STREET OR OFF-STREET, ONLY THE TAXIS THAT CAN BE ACCOMMODATED IN THE DEMARCATED AREA MAY OCCUPY THE RANK, EXCESS VEHICLES MUST HOLD ELSEWHERE AT DESIGNATED HOLDING AREAS.					
	5.RANK PERMIT TOWNS AND CI		ODUCED IN RESPECT	OF ALL RANKS IN MUNICIPAL ARREARS, IN PARTICULAR MAJOR			
	GOOD FAITH AI CONFLICT DUE	ND THAT SUCH ROUTE WILL BE INVALID SHO	OULD IT TRANSPIRE TH INCORRECT OR FALSE	CONDITION THAT IT HAS BEEN APPROVED AND ALLOCATED IN AT THE ROUTE OR PORTION THEREOF WILL, OR HAS CAUSED INFORMATION SUPPLIED TO THE BOARD OR AS A RESULT OF AN HE BOARD FOR CORRECTION.			
10.1-		MUST BE COVERED BY MOTOR VEHICLE INS	SURANCE AS WELL AS	PERSONAL LIABILITY INSURANCE.			
12.12		10141050 - WINTERTON TO COLENSO					
		TON TAXI RANK USING P11 TURNING LEFT TO RETURN ALONG FORWARD ROUTE RESERVE		ND P1-10 AND PROCEEDING TO COLENSO TAXI RANK OFF LOAD			

Transport Province of KwaZulu-Natal ReGION: ALL ReGION: ALL ReGION: ALL Applicant for the province of KwaZulu-Natal Construct the second seco	2		transport					
3 Applicant PF YENDE 4) Applicant Address: 10 DO. SON 2683 Son 2683 WINTERTON 35 Existing Licence Holder: NOT APPLICABLE 6) Existing Licence Holder Address: 7) Type of application: NEW OPERATING LICENCE 9) Operating Licence Number: NOTAVAILABLE 7) Type of application: NEW OPERATING LICENCE 9) Operating Licence Number: NOTAVAILABLE 9) Vehicle Type: MINBUS 10) 1 X 13 (SEATED) + 0 (STANDING) 111 Region: UTHIVELA 10) 1 X 13 (SEATED) + 0 (STANDING) 121 2022EV22000W001404- WINTERTON TO EMASWAZIN FROM WINTERTON TAX RANK TO EMASWAZIN FROM WINTERTON TAX RANK TO EMASWAZIN INTO PROCURM RIGHT TO DIS7. INTO AND PROCEED TO EMASWAZIN TAXI RANK LOAD AND RENOTE ON TAXI RANK TO ESITOUHT IN RIGHT TO DORD. TURN RIGHT TO P19, TURN RIGHT TO P30 AND BACK 122 2022EV2202END101407- WINTERTON TO EXEMPLICA FROM WINTERTON TAXI RANK TO EMMORPHICH TAXI RANK 124 2022EV2202END141494- WINTERTON TO EMAPHICAL RANK TO JON NO, TURN RIGHT TO P1-8 125 2022EV2202EV0014067- ROW WINTERTON TO EMAPHICAL RANK TO DISTO EKRIPHUMULENI FROM WINTERTON TAXI RANK TO EMARCH LIXANI NTO P11 AND PASISNG D117 AND D115 AND D10 TURN RIGHT TO D10-2 AND TURN RIGHT TO D10-4 <th>Z</th> <th>ALL ALL ALL ALL ALL ALL ALL ALL ALL ALL</th> <th>Transport</th> <th></th> <th></th> <th></th>	Z	ALL	Transport					
 Applicant: PF YENDE Applicant: PF YENDE Applicant: Address: Association: WINTERTON TAXI ASSOCIATION Stating Licence Holder: NOT APPLICABLE Existing Licence Holder: NOT APPLICABLE Existing Licence Holder: NOT APPLICABLE Type of application: NEW OPERATING LICENCE Operating Licence Holder: NOTAVALLABLE Pethicit Type: MINBUS 10 NO. ROY APPLICABLE Operating Licence Holder: NOTAVALLABLE Pethicit Type: MINBUS 11 Region: UTH WELLA 12 2020 V220200100014 (04 - WINTERTON TO EMASWAZINI INTO PRIZIUNING RIGHT TO DI87.INTO AND PROCEED TO EMASWAZINI TAXI RANK,LOAD AND RETURN NON FORCE TO TAXI RANK TO EMASWAZINI INTO PRIZIUNING RIGHT TO DI87.INTO AND PROCEED TO EMASWAZINI TAXI RANK,LOAD AND RETURN NON FORCE TO TAXI RANK TO BENOVULE IN REVENSE. 12 2020 V22020010101073 - WINTERTON TO LANYSWITH FROM WINTERTON TAXI RANK TO USING P11, TURN RIGHT TO DI00, TURN RIGHT TO P18, TURN RIGHT TO P30 AND BACK 12 2020 V22020010101073 - WINTERTON TO LANYSWITH FROM WINTERTON TAXI RANK TO USING P11, TURN RIGHT TO DI00, TURN RIGHT TO P18, TURN RIGHT TO D752 AND BACK 12 2020 V22020010101073 - WINTERTON TO EMAPHUAL RIGHT TO D105 TO RUPHUMULENI TAXI RANK. 12 2020 V22020010101073 - ROW WINTERTON TO EMAPHUAL RIGHT TO D157 TO RUPHUMULENI TAXI RANK. 12 2020 V2202001001075 - FROM WINTERTON TO EMAPHUAU RIGHT TO D157 TO RUPHUMULENI TAXI RANK. 12 2020 V2202001010107 - ROW WINTERTON TO EMAPHUAU RIGHT TO D157 TO RUPHUMULENI TAXI RANK. 12 2020 V220200101010 - RUPHUMULENI RIGHT TO D157 TO RUPHUMULENI TAXI RANK. 13 2020 V22020020010101 - RUPHUMULENI RIGHT TO D157 TO RUPHUMULENI TAXI RANK. 14 2020 V22020020010101 - RUPHUMULENI RIGHT TO D150 TO RUPHUMULENI TAXI RANK. 15 2020 V22020020010101 - RUPHUMULENI RIGHT TO D150 TO RUPHUMULENI TAXI RANK. 16 2020 V22020010101 - RUPHUMULENI RIGHT TO D150 TO RUPHUMUMURI TAXI RANK.<	1)	Application Nun	nber: APP0181090	2)	Gazette Number: LGKZNG20-2024-AUG	\neg		
S) Existing Leence Holder: NOT APPLICABLE 6) Existing Leence Holder Address: NOT APPLICABLE 7) Type of application: NEW OPERATING LICENCE 8) Operating Licence Number: NOTAVAILABLE 10) Region: UTHUKELA 10) 1 X 13 (SEATED) + 0 (STANDING) 112.1 22020/22020/0014/03-7 WINTERTON TO EMASWAZINI INTO P212/TURNING RIGHT TO D187.INTO AND PROCEED TO EMASWAZINI TAXI RANK LOAD AND REFURM ALONS FORWARD ROUTE IN REVENSE. 12.2 22020/22020/014/01/3 - WINTERTON TO LOANSWAZINI INTO P212/TURNING RIGHT TO D187.INTO AND PROCEED TO EMASWAZINI TAXI RANK LOAD AND REFURM ALONS FORWARD ROUTE IN REVENSE. 12.3 22020/22020/014/01/3 - WINTERTON TO LOANSYMITH PROM WINTERTON TAXI RANK TO USING P11, TURN RIGHT TO JOIN NS, TURN RIGHT TO P18, TURN RIGHT TO D79.0 AND BACK 12.4 22020/22020/014/01/3 - WINTERTON TO ESTCOURT PROM WINTERTON TAXI RANK TO USING P11, TURNI RIGHT TO JOIN NS, TURN RIGHT TO P1-9 ALTERNATIVE ROUTE PROM WINTERTON TAXI RANK TO BENCHLE TAXI, INTO P11 AND PASSING D117 AND D15 AND PROCEED TO BERGVILLE TAXI RANK. 12.4 22020/22020/0014/067 - FROM WINTERTON TO EMAVPHUMULENT PROM WINTERTON TAXI RANK TO BEMAVULE TAXI, INTO P11 AND PASSING D117 AND D15 AND PROCEED TO BERGVILLE TAXI RANK. 12.4 22020/22020/0014/061 - WINTERTON TO EMAVPHUMULENT PROM WINTERTON TAXI RANK TO BEMAVULE AVAIL PROVIDENT PROMITING TO P18-0 AND RUTH TO P10-2 AND TURNING EFT TO P394 AND ARCK PROM WINTERTON TAXI RANK TO BEMAVULE AVAIL PROVIDENT PROMATING TO P180-0 TURNING RIGHT TO P10-2 AND TURNING TO P394 AND BA		Applicant: PF YI	ENDE 595080	,	Applicant Address: P O BOX 263 WINTERTON			
 9) Vehicle Type: MINIBUS 10) 1 X 13 (SEATED) + 0 (STANDING) 11 Region: UTHUKELA 12.1 22205/2202004003104-WINTERTON TO EMASWAZINI 12.2 20205/220201041017-XXI RAWK TO EMASWAZINI INTO P212, TURNING RIGHT TO D187,INTO AND PROCEED TO EMASWAZINI TAXI RANKLOAD AND RETURN X LONG PORVMAND FOUTE IN REVENSE. 12.2 20205/22020110141073 - WINTERTON TO LADYSMITH 12.3 20205/22020110141073 - WINTERTON TO LADYSMITH 12.4 20205/22020110141073 - WINTERTON TO LADYSMITH 12.5 20205/22020110141073 - WINTERTON TO LADYSMITH 12.6 20205/22020110141073 - WINTERTON TO LADYSMITH 12.7 20205/22020110141073 - WINTERTON TO BERGVILLE 12.8 20205/22020110141074 12.8 20205/22020511014107 12.7 20205/22020511014107 12.8 20205/22020511014107 12.	5)			6)				
 FROM WINTERTON TAX RANK TO EMASWAZINI INTO P212, TURNING RIGHT TO D187, INTO AND PROCEED TO EMASWAZINI TAXI RANK LOAD AND RETURN ALONG FORWARD ROUTE IN REVERSE. 12.202020202011011073 - WINTERTON TO LADYSMITH FROM WINTERTON TAXI RANK USING P11, TURN RIGHT TO R00, TURN RIGHT TO P181, TURN RIGHT TO P30 AND BACK 12.3 2020212020E1011073 - WINTERTON TO ESTCOURT FROM WINTERTON TAXI RANK TO USING P11, TURN RIGHT TO JOIN N3, TURN LEFT TO P1-9 ALTERNATIVE ROUTE FROM WINTERTON TAXI RANK TO USING P11, TURN RIGHT TO JOIN N3, TURN LEFT TO P1-9 ALTERNATIVE ROUTE FROM WINTERTON TAXI RANK TO BERGVILLE TAXI INTO YIA RANK INTO WEMBEZI USING P212 TURN LEFT TO P1-1 ROAD AND TURN RIGHT TO D752 AND BACK 12.4 2020EV2020ER0011409 - WINTERTON TO BERGVILLE FROM WINTERTON TAXI RANK TO BERGVILLE TAXI, INTO P11 AND PASSING D117 AND D115 AND PROCEED TO BERGVILLE TAXI RANK. 12.6 2020EV2020EV00141057 - FROM WINTERTON TO EMAVPEMVINI FROM WINTERTON TAXI RANK USING P111 TURNING RIGHT TO D75 TO EKUPHUMULENI TAXI RANK. 12.6 2020EV2020EV00141057 - WINTERTON TO EMAVPEMVINI FROM WINTERTON TAXI RANK NO BELGAD AND LOAD AND D111 TURNING RIGHT TO P182 AND INTO D144 AND RETURN ALONG FORWARD ROUTE IN REVERSE. 12.7 2020EV2020EV00141067 - WINTERTON TO EMAVPEMVINI FROM WINTERTON TAXI RANK TO EMAMPEMVINI INTO P111 TURNING RIGHT TO P182 AND TURNING LEFT TO P394 AND PROCEET TO EMHLWA2INI TAXI RANK OFELADA AND LOAD AND EP12 TURNING TO P180-0, TURNING RIGHT TO P10-2 AND TURNING LEFT TO P394 AND PROCEET TO EMHLWA2INI TAXI RANK OFELADA AND LOAD AND RETURN ALONG FORWARD ROUTE IN REVERSE. 12.8 2020EV2020EV00141067 - WINTERTON TO EMAMPEMVINI INTO P111 TURNING RIGHT TO P10-2 AND TURNING TO P394 AND BACK. 12.9 2020EV2020EV00141067 - WINTERTON TO EMAMPEMVINI WITO P11 TURNING RIGHT TO P10-2 AND TURNING TO P394 AND BACK. 12.1 2020EV2020EV00141067 - FROM WINTERTON TO EMAMPEMVINI WITO P11 TURNING RIGHT TO P10	9)	Vehicle Type: M	INIBUS	,				
IPETURN ALONG FORWARD ROUTE IN REVERSE. 12.2 22022V2202DH1014073 - WINTERTON TO LADYSMITH FROM WINTERTON TAX IRANK USING P11, TURN RIGHT TO R600, TURN RIGHT TO P181, TURN RIGHT TO P30 AND BACK 12.3 2202EV2202DH1014072 - WINTERTON TO ESTCOURT FROM WINTERTON TAXI RANK TO USING P11, TURN RIGHT TO ADION N3, TURN LEFT TO P1-9 ALTERRATIVE ROUTE FROM WINTERTON TAXI RANK TO WEMBEZI USING P212 TURN LEFT TO P10-1 ROAD AND TURN RIGHT TO D752 AND BACK 12.4 2202EV2202DE0101409 - WINTERTON TO BERGVILLE FROM WINTERTON TAXI RANK NO BERGVILLE TAXI, INTO P11 AND PASSING D117 AND D115 AND PROCEED TO BERGVILLE TAXI RANK. 12.5 2202EV2202EW0014061 - WINTERTON TO EXUPHUMULENI FROM WINTERTON TAXI RANK WING P11 TURNING RIGHT TO D57 TO EKUPHUMULENI TAXI RANK. 12.6 2202EV2202EV0014061 - WINTERTON TO EMAMPEMVINI FROM WINTERTON TAXI RANK TO EMAMADE AND RETURN ALONG FORWARD ROUTE IN REVERSE. 12.7 2202EV2202EV0014067 - WINTERTON TO EMALWAZINI FROM WINTERTON TAXI RANK TO EMAMADE AND RETURN ALONG FORWARD ROUTE IN REVERSE. 12.8 2202EV2202EV0014060 - FOM WINTERTON TO EMALWAZINI<	12.1	2202EV2100MV0	0141064 - WINTERTON TO EMASWAZINI					
 FROM WINTERTON TAXI RANK USING P11, TURN RIGHT TO R600, TURN RIGHT TO P181, TURN RIGHT TO P30 AND BACK 2202EV2202EN0141072 - WINTERTON TO ESTCOURT FROM WINTERTON TAXI RANK TO USING P11, TURN RIGHT TO JOIN N3, TURN LEFT TO P1-9 ALTERNATIVE ROUTE FROM WINTERTON TAXI RANK TO WEMBEZI USING P212 TURN LEFT TO P1-0 FLOAD AND TURN RIGHT TO D752 AND BACK 2202EV2202EN00141049 - WINTERTON TO BERGVILLE FROM WINTERTON TAXI RANK TO BERGVILLE TAXI, INTO P11 AND P11 AND PASSING D117 AND D115 AND PROCEED TO BERGVILLE TAXI RANK. 2202EV2202EV00141067 - FROM WINTERTON TO EKUPHUMULENI FROM WINTERTON TAXI RANK TO BERGVILLE TAXI, INTO P11 AND P35 ING D117 AND D115 AND PROCEED TO BERGVILLE TAXI RANK. 2202EV2202EV00141067 - FROM WINTERTON TO EKUPHUMULENI FROM WINTERTON TAXI RANK TO BERGVILLE TAXI, INTO P11 TURNING RIGHT TO P182 AND INTO D144 AND RETURN ALONG FORWARD ROUTE IN REVERSE. 2202EV2202EV00141067 - WINTERTON TO EMAMPEMVINI FROM WINTERTON TAXI RANK TO EMAMPEMVINI INTO P11 TURNING RIGHT TO P180-0 TURN RIGHT TO P10-2 AND TURNING LEFT TO P394 AND PROCEED TO EMELWAZINI FROM WINTERTON TAXI RANK OFELODA AND LOAD AND RETURN ALONG FORWARD ROUTE IN REVERSE. 2202EV2202EV00141069 - FROM WINTERTON TO EMMAUS FROM WINTERTON TAXI RANK OFELODA AND LOAD AND RETURN ALONG FORWARD ROUTE IN REVERSE. 2202EV2202EV00141069 - FROM WINTERTON TO EMGODA 2202EV2202EV00141069 - FROM WINTERTON TO SPIGENKOP PROM WINTERTON TAXI RANK TO SPIGUENKOP PR		RETURN ALONG	FORWARD ROUTE IN REVERSE.	TURNING RIGHT TO D18,	87, INTO AND PROCEED TO EMASWAZINI TAXI RANK, LOAD AND			
 12.3 2202EV2202EN10141072 - WINTERTON TO ESTCOURT FROM WINTERTON TAXI RANK TO USING P11, TURN RIGHT TO JOIN N3, TURN LEFT TO P1-9 ALTERNATIVE ROUTE FROM WINTERTON TAXI RANK INTO WEMBEZI USING P212 TURN LEFT TO P10-1 ROAD AND TURN RIGHT TO D752 AND BACK 12.4 2202EV2202ER00141049 - WINTERTON TO BERGVILLE FROM WINTERTON TAXI RANK TO BERGVILLE TAXI, INTO P11 AND PASSING D117 AND D115 AND PROCEED TO BERGVILLE TAXI RANK. 12.5 202EV2202EV00141067 - FROM WINTERTON TO EKUPHUMULENI FROM WINTERTON TAXI RANK TO BERGVILLE TAXI, INTO P11 AND PASSING D117 AND D115 AND PROCEED TO BERGVILLE TAXI RANK. 12.6 202EV2202EV00141067 - FROM WINTERTON TO EKUPHUMULENI FROM WINTERTON TAXI RANK USING P11 TURNING RIGHT TO D57 TO EKUPHUMULENI TAXI RANK. 12.6 202EV2202EV00141067 - WINTERTON TO EMAMPEMVINI INTO P11 TURNING RIGHT TO P182 AND INTO D144 AND RETURN ALONG FORWARD ROUTE IN REVESE. 12.7 202EV2202EV00141067 - WINTERTON TO EMAMPEMVINI INTO P11 TURNING RIGHT TO P182 AND INTO D144 AND RETURN ALONG FORWARD ROUTE IN REVESE. 12.8 202EV2202EV00141067 - WINTERTON TO EMAMAZINI USING P212 TURNING TO P180-0 TURN RIGHT TO P10-2 AND TURNING LEFT TO P394 AND PROCEE TO EMMILWAZINI USING P212 TURNING TO P180-0 TURN RIGHT TO P10-2 AND TURNING LEFT TO P394 AND PROCEE TO EMMILWAZINI USING P212 TURNING TO P180-0 TURNING RIGHT TO P10-2 AND TURNING TO P394 AND BACK. 12.10 202EV2202EV00141069 - FROM WINTERTON TO EMGADA P212 TURNING TO P180-0, TURNING RIGHT TO P10-2 AND TURNING TO P394 AND BACK. 12.10 202EV2202EV00141069 - FROM WINTERTON TO DEMOGRA P212 TURNING RIGHT TO P180-0, TURNING RIGHT TO P10-2 AND TURNING TO P394 AND BACK. 12.11 2022EV2202EV00141069 - FROM WINTERTON TO DEMOGRA P212 TURNING RIGHT TO P180-0, TURNING RIGHT TO P10-2 AND TURNING TO P394 AND BACK. 12.12 2022EV2202EV00141069 - FROM WINTERTON TO DEMOGRA P212 TURNING RIGHT TO P180-0, TURNING RIGHT TO P10-2 AND TURNING TO P394 AND BACK. <l< td=""><td>12.2</td><td></td><td></td><td></td><th></th><td></td></l<>	12.2							
 FROM WINTERTON TAXI RANK TO USING P11, TURN RIGHT TO JOIN N3, TURN LEFT TO P1-9 AL TERNATIVE ROUTE FROM WINTERTON TAXI RANK INTO WEMBEZI USING P212 TURN LEFT TO P10-1 ROAD AND TURN RIGHT TO D752 AND BACK 12.4 2202EV2202ER00141067 - VINITERTON TO BERGVILLE TAXI, INTO P11 AND PASSING D117 AND D115 AND PROCEED TO BERGVILLE TAXI, RANK. 12.5 2202EV2202EV00141067 - FROM WINTERTON TO EKUPHUMULENI FROM WINTERTON TAXI RANK USING P11 TURNING RIGHT TO D57 TO EKUPHUMULENI TAXI RANK. 12.6 2202EV2202EV00141061 - WINTERTON TO EMAMPEMVINI FROM WINTERTON TAXI RANK USING P11 TURNING RIGHT TO D57 TO EKUPHUMULENI TAXI RANK. 12.7 2202EV202EV00141061 - WINTERTON TO EMAMPEMVINI INTO P11 TURNING RIGHT TO P182 AND INTO D144 AND RETURN ALONG FORWARD ROUTE IN REVERSE. 12.7 2202EV2202EV00141067 - WINTERTON TO EMALWAZINI FROM WINTERTON TAXI RANK TO EMALWAZINI USING P212 TURNING TO P180-0 TURN RIGHT TO P10-2 AND TURNING LEFT TO P394 AND PROCEE 12.8 2202EV2202EV20141066 - WINTERTON TO EMALUS FROM WINTERTON TAXI RANK TO EMALWAZINI USING P212 TURNING TO P180-0 TURN RIGHT TO P10-2 AND TURNING TO P394 AND BACK. 12.9 2202EV2202EV20141066 - FROM WINTERTON TO EMALUS FROM WINTERTON TAXI RANK TO EMALUS USING P212 TURNING RIGHT TO P180-0, TURNING RIGHT TO P10-2 AND TURNING TO P394 AND BACK. 12.9 2202EV2202EV20141067 - WINTERTON TO SPIOEMKOP FROM WINTERTON TAXI RANK TO EMAGUS USING P11 TURN RIGHT TO P180-0, TURNING RIGHT TO P10-2 AND TURNING TO P394 AND BACK. 12.9 2202EV2202EV20141067 - WINTERTON TO SPIOEMKOP FROM WINTERTON TAXI RANK TO SPIONKOP USING P11 TURNING RIGHT TO P180-0, TURNING RIGHT TO P10-2 AND TURNING TO P394 AND BACK. 12.1 2202EV2202EV2014107 - WINTERTON TO SPIOEMKOP FROM WINTERTON TAXI RANK TO SPIONKOP USING P11 TURNING RIGHT TO P180-0, TURNING RIGHT TO P10-2 AND TURNING TO P394 AND BACK. 12.1 2202EV2202EV2014107 - ONDITIONS RESTRICTONS <	12.3			R600, TURN RIGHT TO	P181, TURN RIGHT TO P30 AND BACK	\neg		
A LTERNATIVE ROUTE FROM WINTERTON TAXI RANK INTO WEMBEZI USING P212 TURN LEFT TO P10-1 ROAD AND TURN RIGHT TO D752 AND BACK 12.4 2202EV2202EV0014069 - WINTERTON TO BERGVILLE FROM WINTERTON TAXI RANK TO BERGVILLE TAXI, INTO P11 AND PASSING D117 AND D115 AND PROCEED TO BERGVILLE TAXI RANK. 12.5 2202EV2202EV00141051 - FROM WINTERTON TO BERGWILLE TAXI, INTO P11 AND PASSING D117 AND D115 AND PROCEED TO BERGVILLE TAXI RANK. 12.6 2202EV2202EV00141051 - WINTERTON TO EXUMPLAMULENI FROM WINTERTON TAXI RANK USING P11 TURNING RIGHT TO D57 TO EXUPHUMULENI TAXI RANK. 12.7 2202EV202EV00141061 - WINTERTON TO EMAMPEMVINI FROM WINTERTON TAXI RANK TO EMAMPEMVINI INTO P11 TURNING RIGHT TO P182 AND INTO D144 AND RETURN ALONG FORWARD ROUTE IN REVERSE. 12.8 2202EV202EV00141067 - WINTERTON TO EMILIWAZINI FROM WINTERTON TAXI RANK TO EMILWAZINI USING P212 TURNING TO P180-0 TURN RIGHT TO P10-2 AND TURNING LEFT TO P394 AND PROCEE TO EMILWAZINI TAXI RANK OFLOAD AND LOAD AND RETURN ALONG FORWARD ROUTE IN REVERSE. 12.8 2202EV2202EV00141068 - WINTERTON TO EMMAUS FROM WINTERTON TAXI RANK TO EMMAUS USING P212 TURNING TO P180-0 TURN RIGHT TO P10-2 AND TURNING TO P394 AND BACK. 12.9 2202EV2202EV0141068 - WINTERTON TO ENGGBA FROM WINTERTON TAXI RANK TO SEIGENKOP FROM WINTERTON TAXI RANK TO SEIGENKOP FROM WINTERTON TAXI RANK TO SEIGENKOP FROM WINTERTON TAXI RANK TO SPICENKOP FROM WINTERTON TAXI RANK TO SPICENKOP FRO	12.0				T TO P1-9			
FROM WINTERTON TAXI RANK INTO WEMBEZI USING P212 TURN LEFT TO P10-1 ROAD AND TURN RIGHT TO D752 AND BACK 12.4 2020EV2022ER00141049 - WINTERTON TO BERGVILLE FROM WINTERTON TAXI RANK TO BERGVILLE TAXI, INTO P11 AND PASSING D117 AND D115 AND PROCEED TO BERGVILLE TAXI RANK. 12.5 2020EV2022EV00141067 - FROM WINTERTON TO EKUPHUMULENI FROM WINTERTON TAXI RANK USING P11 TURNING RIGHT TO D51 TO EKUPHUMULENI TAXI RANK. 12.6 2020EV2022EV00141061 - WINTERTON TO EMAMPEMVINI INTO P11 TURNING RIGHT TO P182 AND INTO D144 AND RETURN ALONG FORWARD ROUTE IN REVERSE. 12.7 2020EV2022EV00141067 - WINTERTON TO EMAMPEMVINI INTO P11 TURNING RIGHT TO P182 AND INTO D144 AND RETURN ALONG FORWARD ROUTE IN REVERSE. 12.7 2020EV2022EV00141067 - WINTERTON TO EMHLWAZINI FROM WINTERTON TAXI RANK TO EMAMPEMVINI USING P212 TURNING TO P180-0 TURN RIGHT TO P162 AND TURNING LEFT TO P394 AND PROCEED TO BERGVILLE YAXI RANK TO EMAMJU USING P212 TURNING TO P180-0 TURN RIGHT TO P162 AND TURNING LEFT TO P394 AND BACK. 12.8 2020EV2020EV0014068 - WINTERTON TO EMAMJUS FROM WINTERTON TAXI RANK TO EMAMJUS USING P212 TURNING TO P180-0,TURNING RIGHT TO P162 AND TURNING TO P394 AND BACK. 12.9 2020EV2020EV0014071 - WINTERTON TO SPICENKOP FROM WINTERTON TAXI RANK TO SPICONKOP USING P11 TURN RIGHT TO P180-01,TURNING RIGHT TO P162 AND TURNING TO P394 AND BACK. 12.10 2020EV2020EV00141071 - WINTERTON TO SPICONKOP FROM								
 12.4 202EV2202ER00141049 - WINTERTON TO BERGVILLE FROM WINTERTON TAXI RANK TO BERGVILLE TAXI, INTO P11 AND PASSING D117 AND D115 AND PROCEED TO BERGVILLE TAXI RANK. 12.5 202EV2202EV00141057 - FROM WINTERTON TO EKUPHUMULENI FROM WINTERTON TAXI RANK USING P11 TURNING RIGHT TO D5 TO EKUPHUMULENI TAXI RANK. 12.6 202EV2202EV00141067 - WINTERTON TO EMAMPEMVINI FROM WINTERTON TAXI RANK TO EMAMPEMVINI INTO P11 TURNING RIGHT TO P182 AND INTO D144 AND RETURN ALONG FORWARD ROUTE IN REVERSE. 12.7 202EV2202EV00141067 - WINTERTON TO EMHLWAZINI FROM WINTERTON TAXI RANK TO EMHLWAZINI USING P212 TURNING TO P180-0 TURN RIGHT TO P10-2 AND TURNING LEFT TO P394 AND PROCEED TO EMRLWAZINI TAXI RANK OF ELOAD AND LCAD AND AND NETURNI ALONG FORWARD ROUTE IN REVERSE. 12.8 202EV2202EV00141067 - WINTERTON TO EMHLWAZINI USING P212 TURNING TO P180-0 TURN RIGHT TO P10-2 AND TURNING LEFT TO P394 AND PROCEED TO EMRLWAZINI TAXI RANK OF EMMAUS USING P212 TURNING TO P180-0,TURNING RIGHT TO P10-2 AND TURNING TO P394 AND BACK. 12.9 202EV2202EV00141069 - FROM WINTERTON TO EMGAUS FROM WINTERTON TAXI RANK TO EMMAUS USING P212 TURNING TO P180-0,TURNING RIGHT TO P10-2 AND TURNING TO P394 AND BACK. 12.10 202EV2202EV00141067 - WINTERTON TO SPICENKOP FROM WINTERTON TAXI RANK TO ENGOBA USING P212 TURNING RIGHT TO P180-0,TURNING RIGHT TO P10-2 AND TURNING TO P394 AND BACK. 12.11 202EV2202EV00141073 - CONDITIONS/RESTRICTIONS 1.PASSENGERS MAY BE PICKED UP AND/OR SET DOWN ONLY AT DESIGNATED TAXI RANK OR TAXI STOP, WHICH SHALL EXCLUDE BUS STOPS. 2.ENTRY OR RANNING ON PRIVATE PROPERTY IS NOT PERMITTED WITHOUT THERMISSION OF THE LANDLORD, A COPY OF WHICH MUST BE SUPPLIED TO THE BOARD. 3. WITHOUT HAVING ENTERED DNTO AN ARREEMENT WITH OTHER OPERATORS ON 3UCH ROUTE. S CONTEMPLATED BY SECTION 80 (2) IE ACT 202 000, THE PACKING USING PASSENGERS ON SUCH								
12.5 2202EV2202EV00141057 - FROM WINTERTON TO EKUPHUMULENI FROM WINTERTON TAXI RANK USING P11 TURNING RIGHT TO D57 TO EKUPHUMULENI TAXI RANK. 2202EV2202EV00141061 - WINTERTON TO EMAMPEMVINI FROM WINTERTON TAXI RANK TO EMAMPEMVINI INTO P11 TURNING RIGHT TO P182 AND INTO D144 AND RETURN ALONG FORWARD ROUTE IN REVERSE. 2202EV2202EV00141067 - WINTERTON TO EMAMPEMVINI INTO P11 TURNING RIGHT TO P182 AND INTO D144 AND RETURN ALONG FORWARD ROUTE IN REVERSE. 12.7 2202EV2202EV00141067 - WINTERTON TO EMHUWAZINI FROM WINTERTON TAXI RANK TO EMALWAZINI USING P212 TURNING TO P180-0 TURN RIGHT TO P10-2 AND TURNING LEFT TO P394 AND PROCEE TO EMHUWAZINI TAXI RANK TO EMALWAZINI USING P212 TURNING TO P180-0, TURNING RIGHT TO P10-2 AND TURNING LEFT TO P394 AND DACK 12.8 2202EV2202EV00141088 - WINTERTON TO EMMAUS FROM WINTERTON TAXI RANK TO EMMAUS FROM WINTERTON TAXI RANK TO EMMAUS USING P212 TURNING TO P180-0, TURNING RIGHT TO P10-2 AND TURNING TO P394 AND BACK. 12.9 12.9 2202EV2202EV00141069 - FROM WINTERTON TO SPIOENCOP FROM WINTERTON TAXI RANK TO SPIOENCOP FROM WINTERTON TAXI RANK TO SPIOENCOP ENDMWING TO P390A KD P312 TURNING RIGHT TO P180-0, TURNING RIGHT TO P10-2 AND TURNING TO P394 AND BACK. 12.10 2202EV2202EV00141071 - WINTERTON TO SPIOENCOP FROM WINTERTON TAXI RANK TO SPIOENCOP FROM WINTERTON TAXI RANK TO SPIOENCP USING P11 TURN RIGHT TO P600 FURTHER DOWN TURN T1 P181 AND TURN TO P30 AND BACK. 12.11 2202EV2202EV00	12.4					-		
 12.5 202EV2022EV00141057 - FROM WINTERTON TO EKUPHUMULENI FROM WINTERTON TAXI RANK USING P11 TURNING RIGHT TO D57 TO EKUPHUMULENI TAXI RANK. 12.6 202EV202EV00141061 - WINTERTON TO EMAMPEMVINI FROM WINTERTON TAXI RANK TO EMAMPEMVINI INTO P11 TURNING RIGHT TO P182 AND INTO D144 AND RETURN ALONG FORWARD ROUTE IN REVERSE. 12.7 202EV202EV00141067 - WINTERTON TO EMHUWAZINI FROM WINTERTON TAXI RANK TO EMAMPEMVINI USING P212 TURNING TO P180-0 TURN RIGHT TO P10-2 AND TURNING LEFT TO P394 AND PROCEE TO EMHUWAZINI TAXI RANK FO EMALWAZINI USING P212 TURNING TO P180-0 TURN RIGHT TO P10-2 AND TURNING LEFT TO P394 AND PROCEE TO EMHUWAZINI TAXI RANK TO EMMAUS FROM WINTERTON TAXI RANK TO EMMAUS USING P212 TURNING TO P180-0,TURNING RIGHT TO P10-2 AND TURNING TO P394 AND BACK. 12.9 202EV202EV00141069 - FROM WINTERTON TO ENGOBA FROM WINTERTON TAXI RANK TO SPIORKOP EROM WINTERTON TAXI RANK TO SPIORKOP USING P11 TURN RIGHT TO P180-0,TURNING RIGHT TO P10-2 AND TURNING TO P394 AND BACK. 12.10 202EV202EV00141073 - UNDITIONS/RESTRICTIONS 1.PASSENGERS MAY BE PICKED UP AND/OR SET DOWN ONLY AT DESIGNATED TAXI RANK OR TAXI STOP, WHICH SHALL EXCLUDE BUS STOPS. 2.ENTRY OR RANKING ON PRIVATE PROPERTY IS NOT PERMITTED WITHOUT PERMISSION OF THE LANDLORD, A COPY OF WHICH MUST BE SUPF TO THE BOARD BEFORE ISSUE OPERATING LICENSE. 3.WITHOUT HAVING ENTERED ON SETTING DOWN ONLY AT DESIGNATED TAXI RANK OR TAXI STOP, WHICH SHALL EXCLUDE BUS STOPS. 2.ENTRY OR RANKING ON PRIVATE PROPERTY IS NOT PERMITTED WITHOUT PERMISSION OF THE LANDLORD, A COPY OF WHICH MUST BE SUPF TO THE BOARD BEFORE ISSUE OPERATING LICENSE. 3.WITHOUT HAVING ENTERED OR OFF-STREET, ONLY THE TA		FROM WINTERT	ON TAXI RANK TO BERGVILLE TAXI, INTO F	P11 AND PASSING D117	AND D115 AND PROCEED TO BERGVILLE TAXI RANK.			
 12.6 2202EV2202EV20141061 - WINTERTON TO EMAMPEMVINI FROM WINTERTON TAXI RANK TO EMAMPEMVINI INTO P11 TURNING RIGHT TO P182 AND INTO D144 AND RETURN ALONG FORWARD ROUTE IN REVERSE. 12.7 2202EV2202EV20141067 - WINTERTON TO EMHLWAZINI FROM WINTERTON TAXI RANK TO EMHLWAZINI USING P212 TURNING TO P180-0 TURN RIGHT TO P10-2 AND TURNING LEFT TO P394 AND PROCEE TO EMHLWAZINI TAXI RANK OFFLOAD AND LOAD AND RETURN ALONG FORWARD ROUTE IN REVERSE. 2202EV2202EV20141068 - WINTERTON TO EMMAUS FROM WINTERTON TAXI RANK TO EMMAUS USING P212 TURNING TO P180-0,TURNING RIGHT TO P10-2 AND TURNING TO P394 AND BACK. 12.8 2202EV2202EV00141069 - FROM WINTERTON TO EMG0BA FROM WINTERTON TAXI RANK TO EMAUS USING P212 TURNING TO P180-0,TURNING RIGHT TO P10-2 AND TURNING TO P394 AND BACK. 12.9 2202EV2202EV00141079 - FROM WINTERTON TO ENGOBA FROM WINTERTON TAXI RANK TO EMOBA USING P212 TURNING RIGHT TO P180-01,TURNING RIGHT TO P10-2 AND TURNING TO P394 AND BACK. 12.10 2202EV2202EV00141071 - WINTERTON TO SIGOBA USING P212 TURNING RIGHT TO P180-01,TURNING RIGHT TO P10-2 AND TURNING TO P394 AND BACK. 12.11 2202EV2202EV00141071 - WINTERTON TO SIGOBA USING P212 TURNING RIGHT TO P180-01,TURNING RIGHT TO P10-2 AND TURNING TO P394 AND BACK. 12.11 2202EV2202EV00141071 - WINTERTON TO SIGOBA USING P212 TURNING RIGHT TO P180-01,TURNING RIGHT TO P10-2 AND TURNING TO P394 AND BACK. 12.11 2202EV2202EV00141075 - CONDITIONS/RESTRICTIONS 1.PASSENGERS MAY BE PICKED UP AND/OR SET DOWN ONLY AT DESIGNATED TAXI RANK OR TAXI STOP, WHICH SHALL EXCLUDE BUS STOPS. 2.ENTRY OR RANKING ON PRIVATE PROPERTY IS NOT PERMITTED WITHOUT PERMISSION OF THE LANDLORD, A COPY OF WHICH MUST BE SUPF TO THE BOARD DEFORE ISSUE OPERATING LICENSE. 3.WITHOUT HAVING ENTRERED IN TO REFERE ON STERET ON OF-STREET. ONLY THE TAXIS THAT CAN BE ACCOMMODATED IN THE DEM	12.5							
 FROM WINTERTON TAXI RANK TO EMAMPEMVINI INTO P11 TURNING RIGHT TO P182 AND INTO D144 AND RETURN ALONG FORWARD ROUTE IN REVERSE. 2202EV2202EV00141067 - WINTERTON TO EMHLWAZINI FROM WINTERTON TAXI RANK OF EMHLWAZINI USING P212 TURNING TO P180-0 TURN RIGHT TO P10-2 AND TURNING LEFT TO P394 AND PROCEE TO EMHLWAZINI TAXI RANK OF EDAD AND LOAD AND RETURN ALONG FORWARD ROUTE IN REVERSE. 2202EV2202EV00141068 - WINTERTON TO EMMLWS FROM WINTERTON TAXI RANK TO EMMAUS USING P212 TURNING TO P180-0, TURNING RIGHT TO P10-2 AND TURNING TO P394 AND BACK. 2202EV2202EV00141068 - WINTERTON TO EMMAUS FROM WINTERTON TAXI RANK TO EMMAUS USING P212 TURNING RIGHT TO P180-01, TURNING RIGHT TO P10-2 AND TURNING TO P394 AND BACK. 2202EV2202EV00141069 - FROM WINTERTON TO ENGOBA FROM WINTERTON TAXI RANK TO EMGOBA USING P212 TURNING RIGHT TO P180-01, TURNING RIGHT TO P10-2 AND TURNING TO P394 AND BACK. 2202EV2202EV00141071 - WINTERTON TO SPIOENKOP FROM WINTERTON TAXI RANK TO SPIONKOP USING P11 TURN RIGHT TO P180-01, TURNING RIGHT TO P10-2 AND TURNING TO P394 AND BACK. 2202EV2202EV00141075 - CONDITIONS/RESTRICTIONS 1.PASSENGERS MAY BE PICKED UP AND/OR SET DOWN ONLY AT DESIGNATED TAXI RANK OR TAXI STOP, WHICH SHALL EXCLUDE BUS STOPS. 2.ENTRY OR RANKING ON PRIVATE PROPERTY IS NOT PERMITTED WITHOUT PERMISSION OF THE LANDLORD, A COPY OF WHICH MUST BE SUPP TO THE BOARD BEFORE ISSUE OPERATING LICENSE. 3.WITHOUT HAVING ENTERED INTO AN AGREEMENT WITH OTHER OPERATORS ON A COMMON ROUTE, AS CONTEMPLATED BY SECTION 88 (2) (E ACT 20 C 2000, THE PICKING UP OR SETTING DOWN OF PASSENGERS ON SUCH ROUTE IS NOT PERMITTED. A COPY OF SUCH AGREEMENT MUS BE SUPPLIED TO THE BOARD. 4.AT RANKS, WHETHER ON -STREET OR OFF-STREET, ONLY THE TAXIS THAT CAN BE ACCOMMODATED IN THE DEMARCATED AREA MAY OCCUP THE RANK, SWHETHER ON STREET ON OFF-STREET, ONLY THE TAXIS THAT C	FROM WINTERTON TAXI RANK USING P11 TURNING RIGHT TO D57 TO EKUPHUMULENI TAXI RANK.							
 REVERSE. 12.7 2202EV2202EV00141067 · WINTERTON TO EMHLWAZINI FROM WINTERTON TAXI RANK TO EMHLWAZINI USING P212 TURNING TO P180-0 TURN RIGHT TO P10-2 AND TURNING LEFT TO P394 AND PROCEE TO EMHLWAZINI TAXI RANK OFFLOAD AND LOAD AND RETURN ALONG FORWARD ROUTE IN REVERSE. 12.8 2202EV2202EV00141068 · WINTERTON TO EMMAUS FROM WINTERTON TAXI RANK TO EMMAUS USING P212 TURNING TO P180-0, TURNING RIGHT TO P10-2 AND TURNING TO P394 AND BACK. 12.9 2202EV2202EV00141069 · FROM WINTERTON TO EMGOBA FROM WINTERTON TAXI RANK TO EMGOBA USING P212 TURNING RIGHT TO P180-0, TURNING RIGHT TO P10-2 AND TURNING TO P394 AND BACK. 12.10 2202EV2202EV00141071 · WINTERTON TO SPIOENKOP FROM WINTERTON TAXI RANK TO SPIOENKOP FROM WINTERTON TAXI RANK TO SPIOENKOP FROM WINTERTON TAXI RANK TO SPIOENKOP I.PASSENGERS MAY BE PICKED UP AND/OR SET DOWN ONLY AT DESIGNATED TAXI RANK OR TAXI STOP, WHICH SHALL EXCLUDE BUS STOPS. 2.ENTRY OR RANKING ON PRIVATE PROPERTY IS NOT PERMITTED WITHOUT PERMISSION OF THE LANDLORD, A COPY OF WHICH MUST BE SUPP TO THE BOARD BEFORE ISSUE OPERATING LICENSE. 3.WITHOUT HAVING ENTERED INTO AN AGREEMENT WITH OTHER OPERATORS ON A COMMON ROUTE, AS CONTEMPLATED BY SECTION 88 (2) (E ACT 22 OF 2000, THE PICKING UP OR SETTING DOWN OF PASSENGERS ON SUCH ROUTE IS NOT PERMITTED. A COPY OF SUCH AGREEMENT MUS BE SUPPLIED TO THE BOARD. 4.AT RANKS, WHETHER ON -STREET OR OFF-STREET, ONLY THE TAXIS THAT CAN BE ACCOMMODATED IN THE BEARAGATED AREA MAY OCCUP THE RANK, SCESS VEHICLES MUST HOLD ELSEWHERE AT DESIGNATED HOLDING AREAS. 5.RANK PERMITS OR LETTERS OF AUTHORITY MUST BE PRODUCED IN RESPECT TO THE CONDITION THAE BEAR AMAY OCCUP THE RANK, SCESS VEHICLES MUST HOLD ELSEWHERE AT DESIGNATED HOLDING AREAS. 6.THE ALLOCATION OF ANY ROUTE OR PORTION OF A ROUTE IS SUBJECT TO THE CONDITION THAE THAR BARA ANAY OCCUP THE RANK, SCEES	12.6			TURNING RIGHT TO P1	82 AND INTO D144 AND RETURN ALONG FORWARD ROUTE IN			
 FROM WINTERTON TAXI RANK TO EMILWAZINI USING P212 TURNING TO P180-0 TURN RIGHT TO P10-2 AND TURNING LEFT TO P394 AND PROCEE TO EMILWAZINI TAXI RANK OFFLOAD AND LOAD AND RETURN ALONG FORWARD ROUTE IN REVERSE. 2202EV2202EV00141069 - WINTERTON TO EMMAUS FROM WINTERTON TAXI RANK TO EMMAUS USING P212 TURNING TO P180-0,TURNING RIGHT TO P10-2 AND TURNING TO P394 AND BACK. 2202EV2202EV00141069 - FROM WINTERTON TO ENGOBA FROM WINTERTON TAXI RANK TO EMGOBA USING P212 TURNING RIGHT TO P180-01,TURNING RIGHT TO P10-2 AND TURNING TO P394 AND BACK. 2202EV2202EV00141071 - WINTERTON TO SPIOENKOP FROM WINTERTON TAXI RANK TO SPIOENKOP FROM WINTERTON TAXI RANK TO SPIOENKOP FROM WINTERTON TAXI RANK TO SPIOENKOP I.PASSENGERS MAY BE PICKED UP AND/OR SET DOWN ONLY AT DESIGNATED TAXI RANK OR TAXI STOP, WHICH SHALL EXCLUDE BUS STOPS. 2.ENTRY OR RANKING ON PRIVATE PROPERTY IS NOT PERMITTED WITHOUT PERMISSION OF THE LANDLORD, A COPY OF WHICH MUST BE SUPF TO THE BOARD BEFORE ISSUE OPERATING LICENSE. 3.WITHOUT HAVING ENTERED INTO AN AGREEMENT WITH OTHER OPERATORS ON A COMMON ROUTE, AS CONTEMPLATED BY SECTION 88 (2) (E ACT 22 CF 2000, THE PICKING UP OR SETTING DOWN OF PASSENGERS ON SUCH ROUTE IS NOT PERMITTED. A COPY OF SUCH AGREEMENT MUST BE SUPPLIED TO THE BOARD. 4.AT RANKS, WHETHER ON -STREET OR OFF-STREET, ONLY THE TAXIS THAT CAN BE ACCOMMODATED IN THE DEMARCATED AREA MAY OCCUP THE RANK, EXCESS VEHICLES MUST HOLD ELSEWHERE AT DESIGNATED HOLDING AREAS. 5.RANK PERMITS OR LETTERS OF AUTHORITY MUST BE PRODUCED IN RESPECT OF ALL RANKS IN MUNICIPAL ARREARS, IN PARTICULAR MAJ OCCUP THE RANK, EXCESS VEHICLES MUST HOLD ELSEWHERE AT DESIGNATED TO THE CONDITION THAT IT HAS BEEN APPROVED AND ALLCOATED IN GOOD FAITH AND THAT SUCH ROUTE WILL BE INVALID SHOULD IT TRANSPIRE THAT THE ROUTE OR PORTION THEREOF WILL, OF HAS CAUSED ON INCORRECT OR FLASE. 5.RANK PERMI		REVERSE.				_		
 12.8 2202EV2202EV20141068 - WINTERTON TO EMMAUS FROM WINTERTON TAXI RANK TO EMMAUS USING P212 TURNING TO P180-0,TURNING RIGHT TO P10-2 AND TURNING TO P394 AND BACK. 12.9 2202EV2202EV20141069 - FROM WINTERTON TO ENGOBA FROM WINTERTON TAXI RANK TO ENGOBA USING P212 TURNING RIGHT TO P180-01,TURNING RIGHT TO P10-2 AND TURNING TO P394 AND BACK. 12.10 2202EV2202EV20141071 - WINTERTON TO SPIOENKOP FROM WINTERTON TAXI RANK TO SPIONKOP USING P11 TURN RIGHT TO P600 FURTHER DOWN TURN T1 P181 AND TURN TO P30 AND BACK. 12.11 2202EV2202EV20141075 - CONDITIONS/RESTRICTIONS 1.PASSENGERS MAY BE PICKED UP AND/OR SET DOWN ONLY AT DESIGNATED TAXI RANK OR TAXI STOP, WHICH SHALL EXCLUDE BUS STOPS. 2.ENTRY OR RANKING ON PRIVATE PROPERTY IS NOT PERMITTED WITHOUT PERMISSION OF THE LANDLORD, A COPY OF WHICH MUST BE SUPP TO THE BOARD BEFORE ISSUE OPERATING LICENSE. 3. WITHOUT HAVING ENTERED INTO AN AGREEMENT WITH OTHER OPERATORS ON A COMMON ROUTE, AS CONTEMPLATED BY SECTION 88 (2) (E ACT 22 OF 2000, THE PICKING UP OR SETTING DOWN OF PASSENGERS ON SUCH ROUTE IS NOT PERMITTED. A COPY OF SUCH AGREEMENT MUS BE SUPPLIED TO THE BOARD. 4.AT RANKS, WHETHER ON -STREET OR OFF-STREET, ONLY THE TAXIS THAT CAN BE ACCOMMODATED IN THE DEMARCATED AREA MAY OCCUP THE RANK, EXCESS VEHICLES MUST HOLD ELSEWHERE AT DESIGNATED HOLDING AREAS. 5.RANK PERMITS OR LETTERS OF AUTHORITY MUST BE PRODUCED IN RESPECT OF ALL RANKS IN MUNICIPAL ARREARS, IN PARTICULAR MAJOF TOWNS AND CITES. 6.THE ALLOCATION OF ANY ROUTE OR PORTION OF A ROUTE IS SUBJECT TO THE CONDITION THAT IT HAS BEEN APPROVED AND ALLOCATED IN GOOD FAITH AND THAT SUCH ROUTE WITH DET BE PRODUCED IN RESPECT OF ALL RANKS IN MUNICIPAL ARREARS, IN PARTICULAR MAJOF TOWNS AND CITES. 6.THE ALLOCATION OF ANY ROUTE OR PORTION OF A ROUTE IS SUBJECT TO THE CONDITION THAT IT HAS BEEN APPROVED AND ALLOCATED IN GOOD FAITH AND THAT SUCH ROUTE WITH ONT E BONDALD IT TRANSPIRE THAT THE ROUTE OR PORTI	12.7	FROM WINTERT	ON TAXI RANK TO EMHLWAZINI USING P21			,		
 FROM WINTERTON TAXI RANK TO EMMAUS USING P212 TURNING TO P180-0, TURNING RIGHT TO P10-2 AND TURNING TO P394 AND BACK. 12.9 2202EV2202EV00141069 - FROM WINTERTON TO ENGOBA FROM WINTERTON TAXI RANK TO ENGOBA USING P212 TURNING RIGHT TO P180-01, TURNING RIGHT TO P10-2 AND TURNING TO P394 AND BACK. 12.10 2202EV2202EV00141071 - WINTERTON TO SPIOENKOP FROM WINTERTON TAXI RANK TO SPIONKOP USING P11 TURN RIGHT TO P600 FURTHER DOWN TURN T1 P181 AND TURN TO P30 AND BACK. 12.11 2202EV2202EV00141075 - CONDITIONS/RESTRICTIONS 1.PASSENGERS MAY BE PICKED UP AND/OR SET DOWN ONLY AT DESIGNATED TAXI RANK OR TAXI STOP, WHICH SHALL EXCLUDE BUS STOPS. 2.ENTRY OR RANKING ON PRIVATE PROPERTY IS NOT PERMITTED WITHOUT PERMISSION OF THE LANDLORD, A COPY OF WHICH MUST BE SUPP TO THE BOARD BEFORE ISSUE OPERATING LICENSE. 3.WITHOUT HAVING ENTERED INTO AN AGREEMENT WITH OTHER OPERATORS ON A COMMON ROUTE, AS CONTEMPLATED BY SECTION 88 (2) (E ACT 22 OF 2000, THE PICKING UP OR SETTING DOWN OF PASSENGERS ON SUCH ROUTE IS NOT PERMITTED. A COPY OF SUCH AGREEMENT MUS BE SUPPLIED TO THE BOARD. 4.AT RANKS, WHETHER ON -STREET OR OFF-STREET, ONLY THE TAXIS THAT CAN BE ACCOMMODATED IN THE DEMARCATED AREA MAY OCCUP THE RANK, EXCESS VEHICLES MUST HOLD ELSEWHERE AT DESIGNATED HOLDING AREAS. 5.RANK PERMITS OR LETTERS OF AUTHORITY MUST BE PRODUCED IN RESPECT OF ALL RANKS IN MUNICIPAL ARREARS, IN PARTICULAR MAJOP TOWNS AND CITIES. 6.THE ALLOCATION OF ANY ROUTE OR PORTION OF A ROUTE IS SUBJECT TO THE CONDITION THAT IT HERE ON PROVED AND ALLOCATED IN GOOD FATH AND THAT SUCH ROUTE WILL BE INVALID SHOULD IT TRANSPIRE THAT THE ROUTE OR PORTION THAT BE OPERATION. SUPPLIED TO THE BOARD OR AS A RESULT OF ERROR. IN SUCH INSTANCE THEO PRATING NUCH APPROVED AND ALLOCATED IN GOOD FATH AND THAT SUCH ROUTE WILL BE INVALID SHOULD IT TRANSPIRE THAT THE ROUTE OR PORTION THERE OPERATING LICENSE MUST BE RETURNED TO THE BOARD FOR CORRECTION. 7.THE VEHICLE MUST BE	12.8			URN ALONG FORWARD	ROUTE IN REVERSE.	_		
 12.9 2202EV2202EV20141069 - FROM WINTERTON TO ENGOBA FROM WINTERTON TAXI RANK TO ENGOBA USING P212 TURNING RIGHT TO P180-01, TURNING RIGHT TO P10-2 AND TURNING TO P394 AND BACK. 12.10 2202EV2202EV20141071 - WINTERTON TO SPIOENKOP FROM WINTERTON TAXI RANK TO SPIONKOP USING P11 TURN RIGHT TO P600 FURTHER DOWN TURN T1 P181 AND TURN TO P30 AND BACK. 12.11 2202EV2202EV20141075 - CONDITIONS/RESTRICTIONS 1.PASSENGERS MAY BE PICKED UP AND/OR SET DOWN ONLY AT DESIGNATED TAXI RANK OR TAXI STOP, WHICH SHALL EXCLUDE BUS STOPS. 2.ENTRY OR RANKING ON PRIVATE PROPERTY IS NOT PERMITTED WITHOUT PERMISSION OF THE LANDLORD, A COPY OF WHICH MUST BE SUPP TO THE BOARD BEFORE ISSUE OPERATING LICENSE. 3.WITHOUT HAVING ENTERED INTO AN AGREEMENT WITH OTHER OPERATORS ON A COMMON ROUTE, AS CONTEMPLATED BY SECTION 88 (2) (E ACT 22 OF 2000, THE PICKING UP OR SETTING DOWN OF PASSENGERS ON SUCH ROUTE IS NOT PERMITTED. A COPY OF SUCH AGREEMENT MUST BE SUPPLIED TO THE BOARD. 4.AT RANKS, WHETHER ON -STREET OR OFF-STREET, ONLY THE TAXIS THAT CAN BE ACCOMMODATED IN THE DEMARCATED AREA MAY OCCUP THE RANK, EXCESS VEHICLES MUST HOLD ELSEWHERE AT DESIGNATED HOLDING AREAS. 5.RANK PERMITS OR LETTERS OF AUTHORITY MUST BE PRODUCED IN RESPECT OF ALL RANKS IN MUNICIPAL ARREARS, IN PARTICULAR MAJOR TOWNS AND CITIES. 6.THE ALLOCATION OF ANY ROUTE OR PORTION OF A ROUTE IS SUBJECT TO THE CONDITION THAT IT HAS BEEN APPROVED AND ALLOCATED IN GOOD FAITH AND THAT SUCH ROUTE WILL BE INVALID SHOULD IT TRANSPIRE THAT THE ROUTE OR PORTION THEREOF WILL, OR HAS CAUSED ON INCORRECT OR FALSE INFORMATION SUPPLIED TO THE BOARD OR AS A RESULT OF. ERROR. IN SUCH INSTANCE THE OPERATOR SUMST DE RETURNED TO THE BOARD OR AS A RESULT OF. ERROR. IN SUCH INSTANCE THE OPERATOR UNCORRECT OR PLASE INFORMATION SUPPLIED TO THE BOARD OR AS A RESULT OF. ERROR. IN SUCH INSTANCE THE OPERATOR LICE INSURANCE AS WELL AS PERSONAL LIABILITY INSURANCE. 12.12 2202EV2202EY10141050 - WINTERTON T				IBNING TO P180-0 TUBN	JING BIGHT TO P10-2 AND TUBNING TO P394 AND BACK			
 12.10 2202EV2202EV00141071 - WINTERTON TO SPIOENKOP FROM WINTERTON TAXI RANK TO SPIONKOP USING P11 TURN RIGHT TO P600 FURTHER DOWN TURN T1 P181 AND TURN TO P30 AND BACK. 12.11 2202EV2202EV00141075 - CONDITIONS/RESTRICTIONS 1.PASSENGERS MAY BE PICKED UP AND/OR SET DOWN ONLY AT DESIGNATED TAXI RANK OR TAXI STOP, WHICH SHALL EXCLUDE BUS STOPS. 2.ENTRY OR RANKING ON PRIVATE PROPERTY IS NOT PERMITTED WITHOUT PERMISSION OF THE LANDLORD, A COPY OF WHICH MUST BE SUPP TO THE BOARD BEFORE ISSUE OPERATING LICENSE. 3.WITHOUT HAVING ENTERED INTO AN AGREEMENT WITH OTHER OPERATORS ON A COMMON ROUTE, AS CONTEMPLATED BY SECTION 88 (2) (E ACT 22 OF 2000, THE PICKING UP OR SETTING DOWN OF PASSENGERS ON SUCH ROUTE IS NOT PERMITTED. A COPY OF SUCH AGREEMENT MUST BE SUPPLIED TO THE BOARD. 4.AT RANKS, WHETHER ON -STREET OR OFF-STREET, ONLY THE TAXIS THAT CAN BE ACCOMMODATED IN THE DEMARCATED AREA MAY OCCUP THE RANK, EXCESS VEHICLES MUST HOLD ELSEWHERE AT DESIGNATED HOLDING AREAS. 5.RANK PERMITS OR LETTERS OF AUTHORITY MUST BE PRODUCED IN RESPECT OF ALL RANKS IN MUNICIPAL ARREARS, IN PARTICULAR MAJOF TOWNS AND CITIES. 6.THE ALLOCATION OF ANY ROUTE OR PORTION OF A ROUTE IS SUBJECT TO THE CONDITION THAT IT HAS BEEN APPROVED AND ALLOCATED IN GOOD FAITH AND THAT SUCH ROUTE WILL BE INVALID SHOULD IT TRANSPIRE THAT THE ROUTE OR PORTION THEREOF WILL, OR HAS CAUSED CONFLICT DUE TO IT HAVING BEEN APPROVED BASED ON INCORRECT OF THE SUBJECT TO THE BOARD OR AS A RESULT OF ARRAYING SUPLIED TO THE BOARD OR AS A RESULT OF A REALS IN FORMATION SUPLIED TO THE BOARD OR AS A RESULT OF ARRAYING SUPLIED TO THE BOARD OR AS A RESULT OF ARRAYING SUPLIED TO THE BOARD OR AS A RESULT OF ARROY. 7.THE VEHICLE MUST BE COVERED BY MOTOR VEHICLE INSURANCE AS WELL AS PERSONAL LIABILITY INSURANCE. 12.12 2202EV2202EY10141050 - WINTERTON TO COLENSO FROM WINTERTON TAXI RANK USING P11 TURNING LEFT TO P294 PASSING D32 AND P1-10 AND PROCEEDING TAXI RANK OFF LOAD <	12.9					-		
 FROM WINTERTON TAXI RANK TO SPIONKOP USING P11 TURN RIGHT TO P600 FURTHER DOWN TURN T1 P181 AND TURN TO P30 AND BACK. 12.11 2202EV2202EV00141075 - CONDITIONS/RESTRICTIONS 1.PASSENGERS MAY BE PICKED UP AND/OR SET DOWN ONLY AT DESIGNATED TAXI RANK OR TAXI STOP, WHICH SHALL EXCLUDE BUS STOPS. 2.ENTRY OR RANKING ON PRIVATE PROPERTY IS NOT PERMITTED WITHOUT PERMISSION OF THE LANDLORD, A COPY OF WHICH MUST BE SUPF TO THE BOARD BEFORE ISSUE OPERATING LICENSE. 3.WITHOUT HAVING ENTERED INTO AN AGREEMENT WITH OTHER OPERATORS ON A COMMON ROUTE, AS CONTEMPLATED BY SECTION 88 (2) (E ACT 22 OF 2000, THE PICKING UP OR SETTING DOWN OF PASSENGERS ON SUCH ROUTE IS NOT PERMITTED. A COPY OF SUCH AGREEMENT MUST BE SUPPLIED TO THE BOARD. 4.AT RANKS, WHETHER ON -STREET OR OFF-STREET, ONLY THE TAXIS THAT CAN BE ACCOMMODATED IN THE DEMARCATED AREA MAY OCCUP THE RANK, EXCESS VEHICLES MUST HOLD ELSEWHERE AT DESIGNATED HOLDING AREAS. 5.RANK PERMITS OR LETTERS OF AUTHORITY MUST BE PRODUCED IN RESPECT OF ALL RANKS IN MUNICIPAL ARREARS, IN PARTICULAR MAJOF TOWNS AND CITIES. 6.THE ALLOCATION OF ANY ROUTE OR PORTION OF A ROUTE IS SUBJECT TO THE CONDITION THAT IT HAS BEEN APPROVED AND ALLOCATED IN GOOD FAITH AND THAT SUCH ROUTE WILL BE INVALID SHOULD IT TRANSPIRE THAT THE ROUTE OR PORTION OF AS A RESULT OF A FAUSE INFORMATION SUPPLIED TO THE BOARD OR AS A RESULT OF SUBJECT TO THE BOARD FOR CORRECTION. 7.THE VEHICLE MUST BE COVERED BY MOTOR VEHICLE INSURANCE AS WELL AS PERSONAL LIABILITY INSURANCE. 12.12 2202EV2202EY10141050 - WINTERTON TO COLENSO FROM WINTERTON TAXI RANK USING P11 TURNING LEFT TO P294 PASSING D32 AND P1-10 AND PROCEEDING TO COLENSO TAXI RANK OFF LOAD 		FROM WINTERT	ON TAXI RANK TO ENGOBA USING P212 TU	JRNING RIGHT TO P180-0	01, TURNING RIGHT TO P10-2 AND TURNING TO P394 AND BACK.			
 12.11 2202EV2202EV00141075 - CONDITIONS/RESTRICTIONS 1.PASSENGERS MAY BE PICKED UP AND/OR SET DOWN ONLY AT DESIGNATED TAXI RANK OR TAXI STOP, WHICH SHALL EXCLUDE BUS STOPS. 2.ENTRY OR RANKING ON PRIVATE PROPERTY IS NOT PERMITTED WITHOUT PERMISSION OF THE LANDLORD, A COPY OF WHICH MUST BE SUPP TO THE BOARD BEFORE ISSUE OPERATING LICENSE. 3.WITHOUT HAVING ENTERED INTO AN AGREEMENT WITH OTHER OPERATORS ON A COMMON ROUTE, AS CONTEMPLATED BY SECTION 88 (2) (E ACT 22 OF 2000, THE PICKING UP OR SETTING DOWN OF PASSENGERS ON SUCH ROUTE IS NOT PERMITTED. A COPY OF SUCH AGREEMENT MUS BE SUPPLIED TO THE BOARD. 4.AT RANKS, WHETHER ON -STREET OR OFF-STREET, ONLY THE TAXIS THAT CAN BE ACCOMMODATED IN THE DEMARCATED AREA MAY OCCUP THE RANK, EXCESS VEHICLES MUST HOLD ELSEWHERE AT DESIGNATED HOLDING AREAS. 5.RANK PERMITS OR LETTERS OF AUTHORITY MUST BE PRODUCED IN RESPECT OF ALL RANKS IN MUNICIPAL ARREARS, IN PARTICULAR MAJOF TOWNS AND CITIES. 6.THE ALLOCATION OF ANY ROUTE OR PORTION OF A ROUTE IS SUBJECT TO THE CONDITION THAT IT HAS BEEN APPROVED AND ALLOCATED IN GOOD FAITH AND THAT SUCH ROUTE WILL BE INVALID SHOULD IT TRANSPIRE THAT THE ROUTE OR PORTION THAS DEAL APPROVED AND ALLOCATED IN GOOD FAITH AND THAT SUCH ROUTE WILL BE INVALID SHOULD IT TRANSPIRE THAT THE ROUTE OR PORTION THAS DEAD ALLOCATED IN GOOD FAITH AND THAT SUCH ROUTE WILL BE INVALID SHOULD IT TRANSPIRE THAT THE ROUTE OR PORTION THEREOF WILL, OR HAS CAUSED CONFLICT DUE TO IT HAVING BEEN APPROVED BASED ON INCORRECT OR FALSE INFORMATION SUPPLIED TO THE BOARD OR AS A RESULT OF . ERROR. IN SUCH INSTANCE THE OPERATING LICENSE MUST BE RETURNED TO THE BOARD FOR CORRECTION. 7.THE VEHICLE MUST BE COVERED BY MOTOR VEHICLE INSURANCE AS WELL AS PERSONAL LIABILITY INSURANCE. 12.12 2202EV2202EY101411050 - WINTERTON TO COLENSO FROM WINTERTON TAXI RANK USING P11 TURNING LEFT TO P294 PASSING D32 AND P1-10 AND PROCEEDING TO COLENSO TAXI RANK OFF LOAD 	12.10	2202EV2202EV0	0141071 - WINTERTON TO SPIOENKOP					
 2. ENTRY OR RANKING ON PRIVATE PROPERTY IS NOT PERMITTED WITHOUT PERMISSION OF THE LANDLORD, A COPY OF WHICH MUST BE SUPFICIENT TO THE BOARD BEFORE ISSUE OPERATING LICENSE. 3. WITHOUT HAVING ENTERED INTO AN AGREEMENT WITH OTHER OPERATORS ON A COMMON ROUTE, AS CONTEMPLATED BY SECTION 88 (2) (E ACT 22 OF 2000, THE PICKING UP OR SETTING DOWN OF PASSENGERS ON SUCH ROUTE IS NOT PERMITTED. A COPY OF SUCH AGREEMENT MUST BE SUPPLIED TO THE BOARD. 4. AT RANKS, WHETHER ON -STREET OR OFF-STREET, ONLY THE TAXIS THAT CAN BE ACCOMMODATED IN THE DEMARCATED AREA MAY OCCUP THE RANK, EXCESS VEHICLES MUST HOLD ELSEWHERE AT DESIGNATED HOLDING AREAS. 5. RANK PERMITS OR LETTERS OF AUTHORITY MUST BE PRODUCED IN RESPECT OF ALL RANKS IN MUNICIPAL ARREARS, IN PARTICULAR MAJOR TOWNS AND CITIES. 6. THE ALLOCATION OF ANY ROUTE OR PORTION OF A ROUTE IS SUBJECT TO THE CONDITION THAT IT HAS BEEN APPROVED AND ALLOCATED IN GOOD FAITH AND THAT SUCH ROUTE WILL BE INVALID SHOULD IT TRANSPIRE THAT THE ROUTE OR PORTION THEREOF WILL, OR HAS CAUSED CONFLICT DUE TO IT HAVING BEEN APPROVED BASED ON INCORRECT OR FALSE INFORMATION SUPPLIED TO THE BOARD OR AS A RESULT OF ERROR. IN SUCH INSTANCE THE OPERATING LICENSE MUST BE RETURNED TO THE BOARD FOR CORRECTION. 7. THE VEHICLE MUST BE COVERED BY MOTOR VEHICLE INSURANCE AS WELL AS PERSONAL LIABILITY INSURANCE. 12.12 2202EV2202EY10141050 - WINTERTON TO COLENSO FROM WINTERTON TAXI RANK USING P11 TURNING LEFT TO P294 PASSING D32 AND P1-10 AND PROCEEDING TO COLENSO TAXI RANK OFF LOAD 	12.11			URN RIGHT TO P600 FUF	RTHER DOWN TURN T1 P181 AND TURN TO P30 AND BACK.	_		
 2.ENTRY OR RANKING ON PRIVATE PROPERTY IS NOT PERMITTED WITHOUT PERMISSION OF THE LANDLORD, A COPY OF WHICH MUST BE SUPPORT TO THE BOARD BEFORE ISSUE OPERATING LICENSE. 3.WITHOUT HAVING ENTERED INTO AN AGREEMENT WITH OTHER OPERATORS ON A COMMON ROUTE, AS CONTEMPLATED BY SECTION 88 (2) (E ACT 22 OF 2000, THE PICKING UP OR SETTING DOWN OF PASSENGERS ON SUCH ROUTE IS NOT PERMITTED. A COPY OF SUCH AGREEMENT MUST BE SUPPLIED TO THE BOARD. 4.AT RANKS, WHETHER ON -STREET OR OFF-STREET, ONLY THE TAXIS THAT CAN BE ACCOMMODATED IN THE DEMARCATED AREA MAY OCCUP THE RANK, EXCESS VEHICLES MUST HOLD ELSEWHERE AT DESIGNATED HOLDING AREAS. 5.RANK PERMITS OR LETTERS OF AUTHORITY MUST BE PRODUCED IN RESPECT OF ALL RANKS IN MUNICIPAL ARREARS, IN PARTICULAR MAJOR TOWNS AND CITIES. 6.THE ALLOCATION OF ANY ROUTE OR PORTION OF A ROUTE IS SUBJECT TO THE CONDITION THAT IT HAS BEEN APPROVED AND ALLOCATED IN GOOD FAITH AND THAT SUCH ROUTE WILL BE INVALID SHOULD IT TRANSPIRE THAT THE ROUTE OR PORTION THEREOF WILL, OR HAS CAUSED CONFLICT DUE TO IT HAVING BEEN APPROVED BASED ON INCORRECT OR FALSE INFORMATION SUPPLIED TO THE BOARD OR AS A RESULT OF. ERROR. IN SUCH INSTANCE THE OPERATING LICENSE MUST BE RETURNED TO THE BOARD FOR CORRECTION. 7.THE VEHICLE MUST BE COVERED BY MOTOR VEHICLE INSURANCE AS WELL AS PERSONAL LIABILITY INSURANCE. 12.12 2202EV2202EY10141050 - WINTERTON TO COLENSO FROM WINTERTON TAXI RANK USING P11 TURNING LEFT TO P294 PASSING D32 AND P1-10 AND PROCEEDING TO COLENSO TAXI RANK OFF LOAD 		1.PASSENGERS	MAY BE PICKED UP AND/OR SET DOWN O	NLY AT DESIGNATED TA	XI RANK OR TAXI STOP, WHICH SHALL EXCLUDE BUS STOPS.			
ACT 22 OF 2000, THE PICKING UP OR SETTING DOWN OF PASSENGERS ON SUCH ROUTE IS NOT PERMITTED. A COPY OF SUCH AGREEMENT MUS BE SUPPLIED TO THE BOARD. 4.AT RANKS, WHETHER ON -STREET OR OFF-STREET, ONLY THE TAXIS THAT CAN BE ACCOMMODATED IN THE DEMARCATED AREA MAY OCCUP THE RANK, EXCESS VEHICLES MUST HOLD ELSEWHERE AT DESIGNATED HOLDING AREAS. 5.RANK PERMITS OR LETTERS OF AUTHORITY MUST BE PRODUCED IN RESPECT OF ALL RANKS IN MUNICIPAL ARREARS, IN PARTICULAR MAJOF TOWNS AND CITIES. 6.THE ALLOCATION OF ANY ROUTE OR PORTION OF A ROUTE IS SUBJECT TO THE CONDITION THAT IT HAS BEEN APPROVED AND ALLOCATED IN GOOD FAITH AND THAT SUCH ROUTE WILL BE INVALID SHOULD IT TRANSPIRE THAT THE ROUTE OR PORTION THEREOF WILL, OR HAS CAUSED CONFLICT DUE TO IT HAVING BEEN APPROVED BASED ON INCORRECT OR FALSE INFORMATION SUPPLIED TO THE BOARD OR AS A RESULT OF ERROR. IN SUCH INSTANCE THE OPERATING LICENSE MUST BE RETURNED TO THE BOARD FOR CORRECTION. 7.THE VEHICLE MUST BE COVERED BY MOTOR VEHICLE INSURANCE AS WELL AS PERSONAL LIABILITY INSURANCE. 12.12 2202EV2202EY10141050 - WINTERTON TO COLENSO FROM WINTERTON TAXI RANK USING P11 TURNING LEFT TO P294 PASSING D32 AND P1-10 AND PROCEEDING TO COLENSO TAXI RANK OFF LOAD		2. ENTRY OR RANKING ON PRIVATE PROPERTY IS NOT PERMITTED WITHOUT PERMISSION OF THE LANDLORD, A COPY OF WHICH MUST BE SUPPLIED TO THE BOARD BEFORE ISSUE OPERATING LICENSE.						
THE RANK, EXCESS VEHICLES MUST HOLD ELSEWHERE AT DESIGNATED HOLDING AREAS. 5.RANK PERMITS OR LETTERS OF AUTHORITY MUST BE PRODUCED IN RESPECT OF ALL RANKS IN MUNICIPAL ARREARS, IN PARTICULAR MAJOF TOWNS AND CITIES. 6.THE ALLOCATION OF ANY ROUTE OR PORTION OF A ROUTE IS SUBJECT TO THE CONDITION THAT IT HAS BEEN APPROVED AND ALLOCATED IN GOOD FAITH AND THAT SUCH ROUTE WILL BE INVALID SHOULD IT TRANSPIRE THAT THE ROUTE OR PORTION THAT EVENTS. 6.THE ALLOCATION OF ANY ROUTE WILL BE INVALID SHOULD IT TRANSPIRE THAT THE ROUTE OR PORTION THEREOF WILL, OR HAS CAUSED CONFLICT DUE TO IT HAVING BEEN APPROVED BASED ON INCORRECT OR FALSE INFORMATION SUPPLIED TO THE BOARD OR AS A RESULT OF JERROR. IN SUCH INSTANCE THE OPERATING LICENSE MUST BE RETURNED TO THE BOARD FOR CORRECTION. 7.THE VEHICLE MUST BE COVERED BY MOTOR VEHICLE INSURANCE AS WELL AS PERSONAL LIABILITY INSURANCE. 12.12 22022EV2202EY10141050 - WINTERTON TO COLENSO FROM WINTERTON TAXI RANK USING P11 TURNING LEFT TO P294 PASSING D32 AND P1-10 AND PROCEEDING TO COLENSO TAXI RANK OFF LOAD		3.WITHOUT HAVING ENTERED INTO AN AGREEMENT WITH OTHER OPERATORS ON A COMMON ROUTE, AS CONTEMPLATED BY SECTION 88 (2) (B) OF ACT 22 OF 2000, THE PICKING UP OR SETTING DOWN OF PASSENGERS ON SUCH ROUTE IS NOT PERMITTED. A COPY OF SUCH AGREEMENT MUST BE SUPPLIED TO THE BOARD.						
TOWNS AND CITIES. 6. THE ALLOCATION OF ANY ROUTE OR PORTION OF A ROUTE IS SUBJECT TO THE CONDITION THAT IT HAS BEEN APPROVED AND ALLOCATED IN GOOD FAITH AND THAT SUCH ROUTE WILL BE INVALID SHOULD IT TRANSPIRE THAT THE ROUTE OR PORTION THEREOF WILL, OR HAS CAUSED CONFLICT DUE TO IT HAVING BEEN APPROVED BASED ON INCORRECT OR FALSE INFORMATION SUPPLIED TO THE BOARD OR AS A RESULT OF ERROR. IN SUCH INSTANCE THE OPERATING LICENSE MUST BE RETURNED TO THE BOARD FOR CORRECTION. 7. THE VEHICLE MUST BE COVERED BY MOTOR VEHICLE INSURANCE AS WELL AS PERSONAL LIABILITY INSURANCE. 12.12 2202EV2202EY10141050 - WINTERTON TO COLENSO FROM WINTERTON TAXI RANK USING P11 TURNING LEFT TO P294 PASSING D32 AND P1-10 AND PROCEEDING TO COLENSO TAXI RANK OFF LOAD		4.AT RANKS, WHETHER ON -STREET OR OFF-STREET, ONLY THE TAXIS THAT CAN BE ACCOMMODATED IN THE DEMARCATED AREA MAY OCCUPY THE RANK, EXCESS VEHICLES MUST HOLD ELSEWHERE AT DESIGNATED HOLDING AREAS.						
GOOD FAITH AND THAT SUCH ROUTE WILL BE INVALID SHOULD IT TRANSPIRE THAT THE ROUTE OR PORTION THEREOF WILL, OR HAS CAUSED CONFLICT DUE TO IT HAVING BEEN APPROVED BASED ON INCORRECT OR FALSE INFORMATION SUPPLIED TO THE BOARD OR AS A RESULT OF ERROR. IN SUCH INSTANCE THE OPERATING LICENSE MUST BE RETURNED TO THE BOARD FOR CORRECTION. 7.THE VEHICLE MUST BE COVERED BY MOTOR VEHICLE INSURANCE AS WELL AS PERSONAL LIABILITY INSURANCE. 12.12 2202EV2202EY10141050 - WINTERTON TO COLENSO FROM WINTERTON TAXI RANK USING P11 TURNING LEFT TO P294 PASSING D32 AND P1-10 AND PROCEEDING TO COLENSO TAXI RANK OFF LOAD		5. RANK PERMITS OR LETTERS OF AUTHORITY MUST BE PRODUCED IN RESPECT OF ALL RANKS IN MUNICIPAL ARREARS, IN PARTICULAR MAJOR TOWNS AND CITIES.						
12.12 2202EV2202EY10141050 - WINTERTON TO COLENSO FROM WINTERTON TAXI RANK USING P11 TURNING LEFT TO P294 PASSING D32 AND P1-10 AND PROCEEDING TO COLENSO TAXI RANK OFF LOAD		CONFLICT DUE TO IT HAVING BEEN APPROVED BASED ON INCORRECT OR FALSE INFORMATION SUPPLIED TO THE BOARD OR AS A RESULT OF AN						
FROM WINTERTON TAXI RANK USING P11 TURNING LEFT TO P294 PASSING D32 AND P1-10 AND PROCEEDING TO COLENSO TAXI RANK OFF LOAD	12.12							
parts constructed in the north and not the neutron in the neutron of the neutron	12.12							

		transport Department: Transport Province of KwaZulu-Natal		GAZETTE LGKZNG20-2024-AUG REGION: ALL			
1)	Application Nu	mber: APP0181105	2)	Gazette Number: LGKZNG20-2024-AUG			
3)	Applicant: KM M ID NO. 7702195 Association: W		4)	Applicant Address: EMASWAZINI TRIBAL AUTHORITY P O BOX 395 WINTERTON 3340			
5)	Existing Licence ID NO. NOT APP	e Holder: NOT APPLICABLE PLICABLE	6)	Existing Licence Holder Address: NOT APPLICABLE			
7)	Type of applica	tion: NEW OPERATING LICENCE	8)	Operating Licence Number: NOTAVAILABLE			
9)	Vehicle Type: N		10)	1 X 15 (SEATED) + 0 (STANDING)			
11)	Region: UTHUK		10,				
, 12.1	2202EV2100MV	00141064 - WINTERTON TO EMASWAZINI					
		TON TAXI RANK TO EMASWAZINI INTO P212,TU 3 FORWARD ROUTE IN REVERSE.	RNING RIGHT TO D18	7,INTO AND PROCEED TO EMASWAZINI TAXI RANK,LOAD AND			
12.2	2202EV2202DH1	10141073 - WINTERTON TO LADYSMITH					
	FROM WINTER	TON TAXI RANK USING P11, TURN RIGHT TO RE	500, TURN RIGHT TO F	P181, TURN RIGHT TO P30 AND BACK			
12.3	2202EV2202EN1	10141072 - WINTERTON TO ESTCOURT					
	FROM WINTER	TON TAXI RANK TO USING P11, TURN RIGHT TO	D JOIN N3, TURN LEFT	TO P1-9			
	ALTERNATIVE F	ROUTE					
	FROM WINTER	TON TAXI RANK INTO WEMBEZI USING P212 TU	JBN LEFT TO P10-1 R	DAD AND TURN BIGHT TO D752 AND BACK			
12.4	-	00141049 - WINTERTON TO BERGVILLE					
	FROM WINTER	TON TAXI RANK TO BERGVILLE TAXI, INTO P11	AND PASSING D117 A	ND D115 AND PROCEED TO BERGVILLE TAXI RANK.			
12.5		00141057 - FROM WINTERTON TO EKUPHUMUL					
FROM WINTERTON TAXI RANK USING P11 TURNING RIGHT TO D57 TO EKUPHUMULENI TAXI RANK.							
12.6	2202EV2202EV0	00141061 - WINTERTON TO EMAMPEMVINI					
	FROM WINTERT REVERSE.	TON TAXI RANK TO EMAMPEMVINI INTO P11 TU	JRNING RIGHT TO P18	2 AND INTO D144 AND RETURN ALONG FORWARD ROUTE IN			
12.7	2202EV2202EV0	00141067 - WINTERTON TO EMHLWAZINI					
		TON TAXI RANK TO EMHLWAZINI USING P212 T II TAXI RANK OFFLOAD AND LOAD AND RETUR		JRN RIGHT TO P10-2 AND TURNING LEFT TO P394 AND PROCEED ROUTE IN REVERSE.			
12.8	2202EV2202EV0	00141068 - WINTERTON TO EMMAUS					
	FROM WINTER	TON TAXI RANK TO EMMAUS USING P212 TURN	NING TO P180-0, TURN	NG RIGHT TO P10-2 AND TURNING TO P394 AND BACK.			
12.9	2202EV2202EV0	00141069 - FROM WINTERTON TO ENGOBA					
	FROM WINTER	TON TAXI RANK TO ENGOBA USING P212 TURN	IING RIGHT TO P180-0	1, TURNING RIGHT TO P10-2 AND TURNING TO P394 AND BACK.			
12.10	2202EV2202EV0	00141071 - WINTERTON TO SPIOENKOP					
12.11		TON TAXI RANK TO SPIONKOP USING P11 TURI 00141075 - CONDITIONS/RESTRICTIONS	N RIGHT TO P600 FUR	THER DOWN TURN T1 P181 AND TURN TO P30 AND BACK.			
	1.PASSENGERS	S MAY BE PICKED UP AND/OR SET DOWN ONLY	AT DESIGNATED TAX	KI RANK OR TAXI STOP, WHICH SHALL EXCLUDE BUS STOPS.			
	2. ENTRY OR RANKING ON PRIVATE PROPERTY IS NOT PERMITTED WITHOUT PERMISSION OF THE LANDLORD, A COPY OF WHICH MUST BE SUPPLIED TO THE BOARD BEFORE ISSUE OPERATING LICENSE.						
	3. WITHOUT HAVING ENTERED INTO AN AGREEMENT WITH OTHER OPERATORS ON A COMMON ROUTE, AS CONTEMPLATED BY SECTION 88 (2) (B) OF ACT 22 OF 2000, THE PICKING UP OR SETTING DOWN OF PASSENGERS ON SUCH ROUTE IS NOT PERMITTED. A COPY OF SUCH AGREEMENT MUST BE SUPPLIED TO THE BOARD.						
	4 AT RANKS, WHETHER ON -STREET OR OFF-STREET, ONLY THE TAXIS THAT CAN BE ACCOMMODATED IN THE DEMARCATED AREA MAY OCCUPY THE RANK, EXCESS VEHICLES MUST HOLD ELSEWHERE AT DESIGNATED HOLDING AREAS.						
	5. RANK PERMITS OR LETTERS OF AUTHORITY MUST BE PRODUCED IN RESPECT OF ALL RANKS IN MUNICIPAL ARREARS, IN PARTICULAR MAJOR TOWNS AND CITIES.						
	GOOD FAITH AN CONFLICT DUE	6. THE ALLOCATION OF ANY ROUTE OR PORTION OF A ROUTE IS SUBJECT TO THE CONDITION THAT IT HAS BEEN APPROVED AND ALLOCATED IN GOOD FAITH AND THAT SUCH ROUTE WILL BE INVALID SHOULD IT TRANSPIRE THAT THE ROUTE OR PORTION THEREOF WILL, OR HAS CAUSED CONFLICT DUE TO IT HAVING BEEN APPROVED BASED ON INCORRECT OR FALSE INFORMATION SUPPLIED TO THE BOARD OR AS A RESULT OF AN ERROR. IN SUCH INSTANCE THE OPERATING LICENSE MUST BE RETURNED TO THE BOARD FOR CORRECTION.					
	7.THE VEHICLE	MUST BE COVERED BY MOTOR VEHICLE INSU	IRANCE AS WELL AS I	PERSONAL LIABILITY INSURANCE.			
12.12	2202EV2202EY1	10141050 - WINTERTON TO COLENSO					
		FON TAXI RANK USING P11 TURNING LEFT TO I RETURN ALONG FORWARD ROUTE RESERVE.	P294 PASSING D32 AN	ID P1-10 AND PROCEEDING TO COLENSO TAXI RANK OFF LOAD			

Image: Construction of the second s			transport Department: Transport Provide Additional Ad		GAZETTE LGKZNG20-2024-AUG REGION: ALL				
3 Applicant Adverse: ID O. Service 7882/080 Association: WINTERTON TAXI ASSOCIATION 4 Applicant Adverse: Vehicle 7082/0802/0802/0802/0802/0802/0802/0802/		SURE SURE	Province of KwaZulu-Natal		HEGION. ALL				
5) Existing Licence Holder NOT APPLICABLE 6) Existing Licence Holder Address: NOT APPLICABLE 7) Type of application: NEW OPERATING LICENCE a) Operating Licence Number: NOTAVAILABLE 9) Vehicle Type: MINIBUS 10) 1 X 15 (SEATED) + 0 (STANDING) 11) Region: UTHUKELA 10) 1 X 15 (SEATED) + 0 (STANDING) 12:1 22022EV2004V0014004- WINTERTON TO EMASWAZINI NTO P212 TURNING RIGHT TO D187,INTO AND PROCEED TO EMASWAZINI TAXI RANK LODA AN ETURN ALONG TOWARD ROUTE IN REVERSE 12:2 22022EV2022EV0140107-***********************************		Applicant: FK M ID NO. 8608275	AZIBUKO 262089		Applicant Address: EMASWAZINI TRIBAL AUTHORITY P O BOX 395 WINTERTON				
9 Vehicle Type: MINIBUS 10 Region: UTHURELA 11 2020:22010000011004 - WINTERTON TO EMASWAZINI 12 2020:220200000011004 - WINTERTON TO EMASWAZINI 12 2020:220200000110140 - WINTERTON TO EMASWAZINI TO 212,TURNING RIGHT TO D137,INTO AND PROCEED TO EMASWAZINI TAXI RANKLOAD AN 12 2020:220200110141073 - WINTERTON TO LADYSMITH 13 2020:2202000110141073 - WINTERTON TO LADYSMITH 14 PROM WINTERTON TAXI RANK USING P11, TURN RIGHT TO R80, TURN RIGHT TO P181, TURN RIGHT TO P30 AND BACK 12 2020:220200110141073 - WINTERTON TO LADYSMITH 15 2020:220200110141073 - WINTERTON TO LADYSMITH 15 2020:2202001101407 - WINTERTON TO LADYSMITH 16 PROM WINTERTON TAXI RANK TO USING P11, TURN RIGHT TO P181, TURN RIGHT TO P180, AND BACK 12 2020:2202001101407 - WINTERTON TO BERGVILLE 17 PROM WINTERTON TAXI RANK TO USING P11, TURN RIGHT TO P10-1 ROAD AND TURN RIGHT TO D752 AND BACK 12 2020:22020E00014106 - WINTERTON TO EMAPWAWIN 17 PROM WINTERTON TAXI RANK USING P11, TURN RIGHT TO P10-1 ROAD AND TURN RIGHT TO D752 AND BACK 12 2020:22020E00014106 - WINTERTON TO EMAPWAWINI 18 2020:2202020200014106 - WINTERTON TO EMAPWAWINI 19 PROM WINTERTON TAXI RANK USING P11 TURNING RIGHT TO P10-1 ROAD AND TURN RIGHT TO D124 AND RETURN ALONG FORWARD ROUTE IN 18 2020:2202020200014106 - WINTERTON TO EMAPWAWINI 19 PROM WINTERTON TAXI RANK TO BERGVILLE TAXI INTO P11 TURNING RIGHT TO P180.0 TURN RIGHT TO P10-2 AND TURNING LEFT TO P394 AND PROC 12 2020:2202020014106 - WINTERTON TO EMALWAZIN 14 2020:220202020014106 - WINTERTON TO EMALWAZIN 15 2020:22020202014106 - WINTERTON TO EMALWAZIN 15 2020:2202020014106 - WINTERTON TO EMALWAZIN 15 2020:22020202014106 - WINTERTON TO EMALWAZIN 15 2020:22020202014106 - WINTERTON TO EMALWAZIN 15 2020:22020202014106 - WINTERTON TO EMALWAZIN 15 2020:2202020014106 - WINTERTON TO EMALWAZIN 15 2020:2202020014106 - WINTERTON TO EMALWAZIN 15 2020:22020014106 - WINTERTON TO EMALWAZIN 15 2020:22020014107 - WINTERTON TO EMALWAZIN 15 P10 WINTERTON TAXI RANK TO EMALWAZIN 15 P10 WINTERTON TAXI RANK TO EMALWAZIN 15 P10 P10-2 AND TURNING TO P180.0 TURN	5)			6)	Existing Licence Holder Address:				
FROM WINTERTON TAXI RANK TO EMASWAZINI INTO P212.TURNING RIGHT TO D187.INTO AND PROCEED TO EMASWAZINI TAXI RANKLOAD AN 122 22020222020H1014073. WINTERTON TO LADYSMITH FROM WINTERTON TAXI RANK USING P11, TURN RIGHT TO R800, TURN RIGHT TO P181, TURN RIGHT TO P30 AND BACK 12.3 22020222020H10141072. WINTERTON TO ESTCOURT FROM WINTERTON TAXI RANK TO USING P11, TURN RIGHT TO A000, TURN RIGHT TO P1-9 ALTERNATIVE ROUTE FROM WINTERTON TAXI RANK TO USING P11, TURN RIGHT TO P1-1 ROAD AND TURN RIGHT TO D752 AND BACK 12.4 2202022020E10014109. 2202022020E10014109. WINTERTON TAXI RANK TO BERGVILLE FROM WINTERTON TAXI RANK TO BERGVILLE TAXI, INTO P11 AND PASSING D117 AND D115 AND PROCEED TO BERGVILLE TAXI RANK. 12.6 2202022020200141067. FROM WINTERTON TAXI RANK TO EMAGULLE TAXI, INTO P11 AND PASSING D117 AND D115 AND PROCEED TO BERGVILLE TAXI RANK. 12.6 2202022020200141067. FROM WINTERTON TAXI RANK TO EMAMPENVINI FROM WINTERTON TAXI RANK TO EMAMPENVINI INTO P11 TURNING RIGHT TO P182 AND INTO D144 AND RETURN ALONG FORWARD ROUTE IN REVERSE. 12.7 2202020202000141067. 12.8 2202020202000141067. FROW WINTERTON TAXI RANK TO EMAGUSUNI USING P212 TURNING TO P180-0 TURNING RIGHT TO P10-2 AND TURNING TO P394 AND PAOC TO TO EMAWAZD MUNTERTON TAXI RANK KO FLOADAWD RETURN ALONG FORWARD ROUTE IN REVERSE.	9)	Vehicle Type: M	INIBUS	,					
 FROM WINTERTON TAXI RANK USING P11, TURN RIGHT TO R000, TURN RIGHT TO P181, TURN RIGHT TO P30 AND BACK 2020242202EN10141072 - WINTERTON TO ESTCOURT FROM WINTERTON TAXI RANK TO USING P11, TURN RIGHT TO JOIN N3, TURN LEFT TO P1-9 ALTERNATIVE ROUTE FROM WINTERTON TAXI RANK INTO WEMBEZI USING P212 TURN LEFT TO P10-1 ROAD AND TURN RIGHT TO D752 AND BACK 2020242202ER00141049 - WINTERTON TO BERGVILLE FROM WINTERTON TAXI RANK TO BERGVILLE TAXI, INTO P11 AND PASSING D117 AND D115 AND PROCEED TO BERGVILLE TAXI RANK. 20202420202EV00141057 - FROM WINTERTON TO BERGVILLE FROM WINTERTON TAXI RANK TO BERGVILLE TAXI, INTO P11 AND PASSING D117 AND D115 AND PROCEED TO BERGVILLE TAXI RANK. 20202420202EV00141057 - FROM WINTERTON TO EKUPHUMULENI FROM WINTERTON TAXI RANK TO BERGVILLE TAXI, INTO P11 AND PASSING D117 AND D145 AND PROCEED TO BERGVILLE TAXI RANK. 202024202EV00141057 - WINTERTON TO EMAMPEMVINI FROM WINTERTON TAXI RANK TO EMAMPEMVINI INTO P11 TURNING RIGHT TO P182 AND INTO D144 AND RETURN ALONG FORWARD ROUTE IN REVERSE. 2020242022EV00141067 - WINTERTON TO EMHUMAZINI USING P212 TURNING TO P180-01 TURN RIGHT TO P10-2 AND TURNING LEFT TO P394 AND PROC TO EMALWAZINI USING P212 TURNING TO P180-01 TURNING RIGHT TO P10-2 AND TURNING LEFT TO P394 AND BACK. 2020242202EV00141089 - FROM WINTERTON TO EMAMUS FROM WINTERTON TAXI RANK TO EMAMUS USING P212 TURNING TO P180-01 TURNING RIGHT TO P10-2 AND TURNING TO P394 AND BACK. 2020242202EV00141089 - FROM WINTERTON TO EMAMUS FROM WINTERTON TAXI RANK TO EMAMUS USING P212 TURNING TO P180-01 TURNING RIGHT TO P10-2 AND TURNING TO P394 AND BACK. 210 202042202EV0014107 - WINTERTON TO EMAMUS FROM WINTERTON TAXI RANK TO ENDORMAP P212 TURNING TO P180-01 TURNING RIGHT TO P10-2 AND TURNING TO P394 AND BACK. 2202422022EV0014107 - WIN	· ·	FROM WINTERT	ON TAXI RANK TO EMASWAZINI INTO P212,TUF	RNING RIGHT TO D187	7,INTO AND PROCEED TO EMASWAZINI TAXI RANK,LOAD AND				
FROM WINTERTON TAXI RANK TO USING P11, TURN RIGHT TO JOIN N3, TURN LEFT TO P1-9 ALTERNATIVE ROUTE FROM WINTERTON TAXI RANK INTO WEMBEZI USING P212 TURN LEFT TO P10-1 ROAD AND TURN RIGHT TO D752 AND BACK 124 2202EV2202EV0014104 - WINTERTON TO BERGVILLE PROM WINTERTON TAXI RANK INTO WEMBEZI USING P212 TURN LEFT TO P10-1 ROAD AND TURN RIGHT TO D752 AND BACK 125 2202EV2202EV00141067 - FROM WINTERTON TO ENDPHUMULENI PROM WINTERTON TAXI RANK USING P111 TURNING RIGHT TO D57 TO EKUPHUMULENI TAXI RANK. 126 2202EV2202EV00141067 - WINTERTON TO EMAMPEMINI PROM WINTERTON TAXI RANK TO EMHEWAZINI USING P212 TURNING RIGHT TO P182 AND INTO D144 AND RETURN ALONG FORWARD ROUTE IN REVERSE. 127 2202EV202EV00141067 - WINTERTON TO EMAMAZINI FROM WINTERTON TAXI RANK TO EMMAUS P120 TURNING RIGHT TO P10-2 AND TURNING LEFT TO P394 AND PACC TO EMHLWAZINI TAXI RANK TO EMAMAUS USING P212 TURNING TO P180-0 TURNING RIGHT TO P10-2 AND TURNING TO P394 AND BACK. 128 2202EV202EV00141067 - WINTERTON TO EMAMUS 1210 2202EV202EV00141067 - WINTERTON TO EMAMAUS 1211 2202EV202EV00141067 - WINTERTON TO TO EMAMPENTING 12202EV202EV00141067 - WINTERTON TO		FROM WINTERT	ON TAXI RANK USING P11, TURN RIGHT TO R60	00, TURN RIGHT TO P	181, TURN RIGHT TO P30 AND BACK				
 12.4 2202EV2202ER00141049 - WINTERTON TO BERGVILLE 12.5 2202EV2202EV00141057 - FROM WINTERTON TO EKUPHUMULENI 12.6 2202EV2202EV00141057 - FROM WINTERTON TO EKUPHUMULENI 12.6 2202EV2202EV00141057 - FROM WINTERTON TO EKUPHUMULENI 12.6 2202EV2202EV00141051 - WINTERTON TO EMMPEMVINI 12.6 FROM WINTERTON TAXI RANK USING P11 TURNING RIGHT TO D57 TO EKUPHUMULENI TAXI RANK. 12.7 2202EV2202EV00141061 - WINTERTON TO EMMPEMVINI 12.7 FROM WINTERTON TAXI RANK TO EMMPEMVINI INTO P111 TURNING RIGHT TO P182 AND INTO D144 AND RETURN ALONG FORWARD ROUTE IN REVERSE. 12.7 2202EV2202EV00141067 - WINTERTON TO EMHLWAZINI 12.8 FROM WINTERTON TAXI RANK TO EMHLWAZINI USING P212 TURNING TO P180-0 TURN RIGHT TO P10-2 AND TURNING LEFT TO P394 AND PROC 12.8 2202EV2202EV00141068 - WINTERTON TO EMMAUS 12.9 FROM WINTERTON TAXI RANK TO EMMAUS 12.10 EMMULENT TAXI RANK TO EMMAUS 12.11 2202EV2202EV00141069 - FROM WINTERTON TO EMMAUS 12.12 2202EV2202EV00141069 - FROM WINTERTON TO EMMAUS 12.13 EV202EV20014107 - WINTERTON TO SPIOENKOP 12.14 EV202EV20014107 - WINTERTON TO SPIONKOP USING P11 TURN RIGHT TO P180-0, TURNING RIGHT TO P10-2 AND TURNING TO P30 AND BACK. 12.10 2202EV202EV0014107 - WINTERTON TO SPIONKOP USING P11 TURN RIGHT TO P180-01 TURN TI P181 AND TURN TO P30 AND BACK. 12.11 2202EV202EV0014107 - CONDITIONS/RESTRICTIONS 1.14 S202EV202EV0014107 - WINTERTON TO SPIONKOP USING P11 TURN RIGHT TO P180-01 TURN TAXI STOP, WHICH SHALL EXCLUDE BUS STOPS 2.ENTRY OR RAWKING ON PRIVATE PROPERTY IS NOT PERMITTED WITHOUT PERMISSION OF THE LANDLORD, A COPY OF WHICH MUST BE DOWN ONLY AT DESIGNATED TAXI RANK OT PASK TO PA SETTING DUCENTING 3.WITHOUT HAVING ENTERED INTO AN AGREEMENT WITH OTHER OPERATORS ON A COMMON ROUTE, AS CONTEMPLATED BY SECTION 88 (2) ACT 22 OF 2000, THE PICK	12.3	FROM WINTERT	FROM WINTERTON TAXI RANK TO USING P11, TURN RIGHT TO JOIN N3, TURN LEFT TO P1-9						
12.5 2202EV2202EV00141057 - FROM WINTERTON TO EKUPHUMULENI FROM WINTERTON TAXI RANK USING P11 TURNING RIGHT TO D57 TO EKUPHUMULENI TAXI RANK. 12.6 2202EV2202EV00141061 - WINTERTON TO EMAMPEMVINI FROM WINTERTON TAXI RANK TO EMAMPEMVINI INTO P11 TURNING RIGHT TO P182 AND INTO D144 AND RETURN ALONG FORWARD ROUTE IN REVERSE. 12.7 12.7 2202EV2202EV00141067 - WINTERTON TO EMHLWAZINI FROM WINTERTON TAXI RANK TO EMALWAZINI USING P212 TURNING TO P180-0 TURN RIGHT TO P10-2 AND TURNING LEFT TO P384 AND PROC TO EMHLWAZINI TAXI RANK TO EMALWAZINI USING P212 TURNING TO P180-0 TURN RIGHT TO P10-2 AND TURNING LEFT TO P384 AND PROC 12.8 2202EV2202EV00141088 - WINTERTON TO EMMAUS FROM WINTERTON TAXI RANK TO EMMAUS 1202EV2202EV00141089 - FROM WINTERTON TO EMGOBA FROM WINTERTON TAXI RANK TO EMOBAU USING P212 TURNING TO P180-01, TURNING RIGHT TO P10-2 AND TURNING TO P394 AND BACK. 12.10 2202EV2202EV00141071 - WINTERTON TO SPIOENKOP FROM WINTERTON TAXI RANK TO ENGOBA USING P212 TURNING RIGHT TO P180-01, TURNING RIGHT TO P10-2 AND TURNING TO P394 AND BACK. 12.11 2202EV2202EV00141075 - CONDITIONS/RESTRICTIONS 12.11 2202EV2202EV00141075 - CONDITIONS/RESTRICTIONS 12.12 2202EV2202EV00141075 - CONDITIONS/RESTRICTIONS 12.13 2202EV2202EV00141075 - CONDITIONS/RESTRICTIONS 12.14	12.4	2202EV2202ER0							
 12.6 2202EV2202EV00141061 - WINTERTON TO EMAMPEMVINI FROM WINTERTON TAXI PANK TO EMAMPEMVINI INTO P11 TURNING RIGHT TO P182 AND INTO D144 AND RETURN ALONG FORWARD ROUTE IN REVERSE. 12.7 2202EV2202EV0141067 - WINTERTON TO EMHLWAZINI FROM WINTERTON TAXI RANK TO EMHLWAZINI USING P212 TURNING TO P180-0 TURN RIGHT TO P10-2 AND TURNING LEFT TO P394 AND PROC TO EMHLWAZINI TAXI RANK OFELOAD AND LOAD AND RETURN ALONG FORWARD ROUTE IN REVERSE. 12.8 2202EV2202EV00141068 - WINTERTON TO EMMAUS FROM WINTERTON TAXI RANK TO EMMAUS USING P212 TURNING TO P180-0,TURNING RIGHT TO P10-2 AND TURNING TO P394 AND BACK. 12.9 2202EV2202EV00141069 - FROM WINTERTON TO EMGOBA FROM WINTERTON TAXI RANK TO EMGOBA USING P212 TURNING RIGHT TO P180-01,TURNING RIGHT TO P10-2 AND TURNING TO P394 AND BACK. 12.10 2202EV2202EV00141071 - WINTERTON TO SPIOENKOP FROM WINTERTON TAXI RANK TO EMGOBA USING P212 TURNING RIGHT TO P180-01,TURNING RIGHT TO P10-2 AND TURNING TO P394 AND BACK. 12.11 2202EV2202EV00141071 - WINTERTON TO SPIOENKOP FROM WINTERTON TAXI RANK TO SPIONKOP USING P11 TURN RIGHT TO P600 FURTHER DOWN TURN T1 P181 AND TURN TO P30 AND BACK. 12.11 2202EV2202EV00141075 - CONDITIONS/RESTRICTIONS 12.11 2202EV2202EV00141075 - CONDITIONS/RESTRICTIONS 2.2.E.TIRY OR RANKING ON PRIVATE PROPERTY IS NOT PERMITTED WITHOUT PERMISSION OF THE LANDLORD, A COPY OF WHICH MUST BE SU TO THE BOARD BEFORE ISSUE OPERATING LICENSE. 3.WITHOUT HAVING ENTERED INTO AN AGREEMENT WITH OTHER OPERATORS ON A COMMON ROUTE, AS CONTEMPLATED BY SECTION 88 (2) ACT 22 OF 2000, THE PICKING UP OR SETTING DOWN OF PASSENGERS ON SUCH ROUTE IS NOT PERMITTED. A COPY OF SUCH AGREEMENT M BE SUPPLIED TO THE BOARD. 4.AT RANKS, WHETHER ON -STREET OR OFF-STREET, ONLY THE TAXIS THAT CAN BE ACCOMMODATED IN THE DEMARCATED AREA MAY OCCI THE RANK, EXCESS VEHICLES MUST HOLD ELSEWHERE AT DESIGNATED HOLDING AREAS. 5.RANK PERMITS OR LETTERS OF AUTHORITY MUST BE PRODUCED IN RESPECT OF ALL RANKS IN	12.5	2202EV2202EV0	2202EV2202EV00141057 - FROM WINTERTON TO EKUPHUMULENI						
 FROM WINTERTON TAXI RANK TO EMHUWAZINI USING P212 TURNING TO P180-0 TURN RIGHT TO P10-2 AND TURNING LEFT TO P394 AND PROC TO EMHUWAZINI TAXI RANK OFLOAD AND LOAD AND RETURN ALONG FORWARD ROUTE IN REVERSE. 12.8 2202EV2202EV00141089 - WINTERTON TO EMMAUS FROM WINTERTON TAXI RANK TO EMMAUS USING P212 TURNING TO P180-0, TURNING RIGHT TO P10-2 AND TURNING TO P394 AND BACK. 12.9 2202EV2202EV00141069 - FROM WINTERTON TO ENGOBA FROM WINTERTON TAXI RANK TO ENGOBA USING P212 TURNING RIGHT TO P180-01, TURNING RIGHT TO P10-2 AND TURNING TO P394 AND BACK. 12.10 2202EV2202EV00141071 - WINTERTON TO SPICENKOP FROM WINTERTON TAXI RANK TO SPICENKOP USING P11 TURN RIGHT TO P600 FURTHER DOWN TURN T1 P181 AND TURN TO P30 AND BACK. 12.11 2202EV2202EV00141075 - CONDITIONS/RESTRICTIONS 1.PASSENGERS MAY BE PICKED UP AND/OR SET DOWN ONLY AT DESIGNATED TAXI RANK OR TAXI STOP, WHICH SHALL EXCLUDE BUS STOPS 2.ENTRY OR RANKING ON PRIVATE PROPERTY IS NOT PERMITTED WITHOUT PERMISSION OF THE LANDLORD, A COPY OF WHICH MUST BE SU TO THE BOARD BEFORE ISSUE OPERATING LICENSE. 3.WITHOUT HAVING ENTERED INTO AN AGREEMENT WITH OTHER OPERATORS ON A COMMON ROUTE, AS CONTEMPLATED BY SECTION 88 (2) ACT 22 02 2000, THE PICKING UP OR SETTING DOWN OF PASSENGERS ON SUCH ROUTE IS NOT PERMITTED. A COPY OF SUCH AGREEMENT WITH OTHER OPERATORS ON A COMMON ADUTE, AS CONTEMPLATED BY SECTION 88 (2) ACT 22 07 2000, THE PICKING UP OR SETTING DOWN OF PASSENGERS ON SUCH ROUTE IS NOT PERMITTED. A COPY OF SUCH AGREEMENT WITH OT HE RANK, EXCESS VEHICLES MUST HOLD ELSEWHERE AT DESIGNATED HOLDING AREAS. <	12.6	2202EV2202EV0 FROM WINTERT	2202EV2202EV00141061 - WINTERTON TO EMAMPEMVINI FROM WINTERTON TAXI RANK TO EMAMPEMVINI INTO P11 TURNING RIGHT TO P182 AND INTO D144 AND RETURN ALONG FORWARD ROUTE IN						
 FROM WINTERTON TAXI RANK TO EMMAUS USING P212 TURNING TO P180-0, TURNING RIGHT TO P10-2 AND TURNING TO P394 AND BACK. 2202EV2202EV20141069 - FROM WINTERTON TO ENGOBA FROM WINTERTON TAXI RANK TO ENGOBA USING P212 TURNING RIGHT TO P180-01, TURNING RIGHT TO P10-2 AND TURNING TO P394 AND BACK. 2202EV2202EV20141071 - WINTERTON TO SPIOENKOP FROM WINTERTON TAXI RANK TO SPIONKOP USING P11 TURN RIGHT TO P600 FURTHER DOWN TURN T1 P181 AND TURN TO P30 AND BACK. 12.10 2202EV2202EV20141075 - CONDITIONS/RESTRICTIONS 1.PASSENGERS MAY BE PICKED UP AND/OR SET DOWN ONLY AT DESIGNATED TAXI RANK OR TAXI STOP, WHICH SHALL EXCLUDE BUS STOPS 2.ENTRY OR RANKING ON PRIVATE PROPERTY IS NOT PERMITTED WITHOUT PERMISSION OF THE LANDLORD, A COPY OF WHICH MUST BE SU TO THE BOARD BEFORE ISSUE OPERATING LICENSE. 3.WITHOUT HAVING ENTERED INTO AN AGREEMENT WITH OTHER OPERATORS ON A COMMON ROUTE, AS CONTEMPLATED BY SECTION 88 (2) ACT 22 OF 2000, THE PICKING UP OR SETTING DOWN OF PASSENGERS ON SUCH ROUTE IS NOT PERMITTED. A COPY OF SUCH AGREEMENT N BE SUPPLIED TO THE BOARD. 4.AT RANKS, WHETHER ON -STREET OR OFF-STREET, ONLY THE TAXIS THAT CAN BE ACCOMMODATED IN THE DEMARCATED AREA MAY OCCU THE RANK, EXCESS VEHICLES MUST HOLD ELSEWHERE AT DESIGNATED HOLDING AREAS. 5.RANK PERMITS OR LETTERS OF AUTHORITY MUST BE PRODUCED IN RESPECT OF ALL RANKS IN MUNICIPAL ARREARS, IN PARTICULAR MAJU TOWNS AND CITIES. 6.THE ALLOCATION OF ANY ROUTE OR PORTION OF A ROUTE IS SUBJECT TO THE CONDITION THAT IT HAS BEEN APPROVED AND ALLOCATED GOOD FAITH AND THAT SUCH ROUTE WILL BE INVALID SHOULD IT TRANSPIRE THAT THE ROUTE OR PORTION THEREOF WILL, OR HAS CAUSE CONFLICT DUE'T OT HALD AND FOR DOTION OF A ROUTE WILL BE INVALID SHOULD IT TRANSPIRE THAT THE ROUTE OR PORTION THEREOF WILL, OR HAS CAUSE CONFLICT DUE'T OT THAT SUCH ROUTE WILL BE INVALID SHOULD IT TRANSPIRE THAT THE ROUTE OR PORTION THEREOF WILL, OR HAS CAUSE CONFLICT DUE'T OT THAT SUCH ROUTE WILL BE	12.7	FROM WINTERT	ON TAXI RANK TO EMHLWAZINI USING P212 TU						
 FROM WINTERTON TAXI RANK TO ENGOBA USING P212 TURNING RIGHT TO P180-01, TURNING RIGHT TO P10-2 AND TURNING TO P394 AND BAC 12.10 2202EV2022EV20141071 - WINTERTON TO SPIOENKOP FROM WINTERTON TAXI RANK TO SPIONKOP USING P11 TURN RIGHT TO P600 FURTHER DOWN TURN T1 P181 AND TURN TO P30 AND BACK. 12.11 2202EV20141075 - CONDITIONS/RESTRICTIONS 1.PASSENGERS MAY BE PICKED UP AND/OR SET DOWN ONLY AT DESIGNATED TAXI RANK OR TAXI STOP, WHICH SHALL EXCLUDE BUS STOPS 2.ENTRY OR RANKING ON PRIVATE PROPERTY IS NOT PERMITTED WITHOUT PERMISSION OF THE LANDLORD, A COPY OF WHICH MUST BE SU TO THE BOARD BEFORE ISSUE OPERATING LICENSE. 3.WITHOUT HAVING ENTERED INTO AN AGREEMENT WITH OTHER OPERATORS ON A COMMON ROUTE, AS CONTEMPLATED BY SECTION 88 (2) ACT 22 OF 2000, THE PICKING UP OR SETTING DOWN OF PASSENGERS ON SUCH ROUTE IS NOT PERMITTED. A COPY OF SUCH AGREEMENT N BE SUPPLIED TO THE BOARD. 4.AT RANKS, WHETHER ON -STREET OR OFF-STREET, ONLY THE TAXIS THAT CAN BE ACCOMMODATED IN THE DEMARCATED AREA MAY OCCU THE RANK, EXCESS VEHICLES MUST HOLD ELSEWHERE AT DESIGNATED HOLDING AREAS. 5.RANK PERMITS OR LETTERS OF AUTHORITY MUST BE PRODUCED IN RESPECT OF ALL RANKS IN MUNICIPAL ARREARS, IN PARTICULAR MAJY TOWNS AND CITIES. 6.THE ALLOCATION OF ANY ROUTE OR PORTION OF A ROUTE IS SUBJECT TO THE CONDITION THAT IT HAS BEEN APPROVED AND ALLOCATED GOOD FAITH AND THAT SUCH ROUTE WILL BE INVALID SHOULD IT TRANSPIRE THAT THE ROUTE OR PORTION THEREOF WILL, OR HAS CAUSE CONFLICT DUE TO IT HAVING BEEN APPROVED BASED ON INCORRECT OR FLASE INFORMATION SUPPLIED TO THE BOARD OR AS A RESULT C ERROR. IN SUCH INSTANCE THE OPERATING LICENSE MUST BE RETURNED TO THE BOARD FOR CORRECTION. 7.THE VEHICLE MUST BE COVERED BY MOTOR VEHICLE INSURANCE AS WELL AS PERSONAL LIABILITY INSURANCE. 12.12 2202EV202EY10141050 - WINTERTON TO COLENSO 		FROM WINTERT	ON TAXI RANK TO EMMAUS USING P212 TURN	ING TO P180-0,TURNI	NG RIGHT TO P10-2 AND TURNING TO P394 AND BACK.				
 FROM WINTERTON TAXI RANK TO SPIONKOP USING P11 TURN RIGHT TO P600 FURTHER DOWN TURN T1 P181 AND TURN TO P30 AND BACK. 12.11 2202EV2202EV00141075 - CONDITIONS/RESTRICTIONS 1.PASSENGERS MAY BE PICKED UP AND/OR SET DOWN ONLY AT DESIGNATED TAXI RANK OR TAXI STOP, WHICH SHALL EXCLUDE BUS STOPS 2.ENTRY OR RANKING ON PRIVATE PROPERTY IS NOT PERMITTED WITHOUT PERMISSION OF THE LANDLORD, A COPY OF WHICH MUST BE SU TO THE BOARD BEFORE ISSUE OPERATING LICENSE. 3.WITHOUT HAVING ENTERED INTO AN AGREEMENT WITH OTHER OPERATORS ON A COMMON ROUTE, AS CONTEMPLATED BY SECTION 88 (2) ACT 22 OF 2000, THE PICKING UP OR SETTING DOWN OF PASSENGERS ON SUCH ROUTE IS NOT PERMITTED. A COPY OF SUCH AGREEMENT N BE SUPPLIED TO THE BOARD. 4.AT RANKS, WHETHER ON -STREET OR OFF-STREET, ONLY THE TAXIS THAT CAN BE ACCOMMODATED IN THE DEMARCATED AREA MAY OCCUT THE RANK, EXCESS VEHICLES MUST HOLD ELSEWHERE AT DESIGNATED HOLDING AREAS. 5.RANK PERMITS OR LETTERS OF AUTHORITY MUST BE PRODUCED IN RESPECT OF ALL RANKS IN MUNICIPAL ARREARS, IN PARTICULAR MAJY TOWNS AND CITIES. 6.THE ALLOCATION OF ANY ROUTE OR PORTION OF A ROUTE IS SUBJECT TO THE CONDITION THAT IT HAS BEEN APPROVED AND ALLOCATED GOOD FAITH AND THAT SUCH ROUTE WILL BE INVALID SHOULD IT TRANSPIRE THAT THE ROUTE OR PORTION THEREOF WILL, OR HAS CAUSE CONFLICT DUE TO IT HAVING BEEN APPROVED BASED ON INCORRECT OR FALSE INFORMATION SUPPLIED TO THE BOARD OR AS A RESULT OF ERROR. IN SUCH INSTANCE THE OPERATING LICENSE MUST BE RETURNED TO THE BOARD FOR CORRECTION. 7.THE VEHICLE MUST BE COVERED BY MOTOR VEHICLE INSURANCE AS WELL AS PERSONAL LIABILITY INSURANCE. 12.12 2202EV202EY10141050 - WINTERTON TO COLENSO 		FROM WINTERT	ON TAXI RANK TO ENGOBA USING P212 TURNI	NG RIGHT TO P180-0	1,TURNING RIGHT TO P10-2 AND TURNING TO P394 AND BACK.				
 1.PASSENGERS MAY BE PICKED UP AND/OR SET DOWN ONLY AT DESIGNATED TAXI RANK OR TAXI STOP, WHICH SHALL EXCLUDE BUS STOPS 2.ENTRY OR RANKING ON PRIVATE PROPERTY IS NOT PERMITTED WITHOUT PERMISSION OF THE LANDLORD, A COPY OF WHICH MUST BE SU TO THE BOARD BEFORE ISSUE OPERATING LICENSE. 3.WITHOUT HAVING ENTERED INTO AN AGREEMENT WITH OTHER OPERATORS ON A COMMON ROUTE, AS CONTEMPLATED BY SECTION 88 (2) ACT 22 OF 2000, THE PICKING UP OR SETTING DOWN OF PASSENGERS ON SUCH ROUTE IS NOT PERMITTED. A COPY OF SUCH AGREEMENT W BE SUPPLIED TO THE BOARD. 4.AT RANKS, WHETHER ON -STREET OR OFF-STREET, ONLY THE TAXIS THAT CAN BE ACCOMMODATED IN THE DEMARCATED AREA MAY OCCU THE RANK, EXCESS VEHICLES MUST HOLD ELSEWHERE AT DESIGNATED HOLDING AREAS. 5.RANK PERMITS OR LETTERS OF AUTHORITY MUST BE PRODUCED IN RESPECT OF ALL RANKS IN MUNICIPAL ARREARS, IN PARTICULAR MAJA TOWNS AND CITIES. 6.THE ALLOCATION OF ANY ROUTE OR PORTION OF A ROUTE IS SUBJECT TO THE CONDITION THAT IT HAS BEEN APPROVED AND ALLOCATED GOOD FAITH AND THAT SUCH ROUTE WILL BE INVALID SHOULD IT TRANSPIRE THAT THE ROUTE OR PORTION THEREOF WILL, OR HAS CAUSE CONFLICT DUE TO IT HAVING BEEN APPROVED BASED ON INCORRECT OR FALSE INFORMATION SUPPLIED TO THE BOARD OR AS A RESULT O ERROR. IN SUCH INSTANCE THE OPERATING LICENSE MUST BE RETURNED TO THE BOARD FOR CORRECTION. 7.THE VEHICLE MUST BE COVERED BY MOTOR VEHICLE INSURANCE AS WELL AS PERSONAL LIABILITY INSURANCE. 12.12 2202EV2202EY10141050 - WINTERTON TO COLENSO 		FROM WINTERT	ON TAXI RANK TO SPIONKOP USING P11 TURN	I RIGHT TO P600 FUR	THER DOWN TURN T1 P181 AND TURN TO P30 AND BACK.				
ACT 22 OF 2000, THE PICKING UP OR SETTING DOWN OF PASSENGERS ON SUCH ROUTE IS NOT PERMITTED. A COPY OF SUCH AGREEMENT M BE SUPPLIED TO THE BOARD. 4.AT RANKS, WHETHER ON -STREET OR OFF-STREET, ONLY THE TAXIS THAT CAN BE ACCOMMODATED IN THE DEMARCATED AREA MAY OCCU THE RANK, EXCESS VEHICLES MUST HOLD ELSEWHERE AT DESIGNATED HOLDING AREAS. 5.RANK PERMITS OR LETTERS OF AUTHORITY MUST BE PRODUCED IN RESPECT OF ALL RANKS IN MUNICIPAL ARREARS, IN PARTICULAR MAJI TOWNS AND CITIES. 6.THE ALLOCATION OF ANY ROUTE OR PORTION OF A ROUTE IS SUBJECT TO THE CONDITION THAT IT HAS BEEN APPROVED AND ALLOCATED GOOD FAITH AND THAT SUCH ROUTE WILL BE INVALID SHOULD IT TRANSPIRE THAT THE ROUTE OR PORTION THEREOF WILL, OR HAS CAUSE CONFLICT DUE TO IT HAVING BEEN APPROVED BASED ON INCORRECT OR FALSE INFORMATION SUPPLIED TO THE BOARD OR AS A RESULT O ERROR. IN SUCH INSTANCE THE OPERATING LICENSE MUST BE RETURNED TO THE BOARD FOR CORRECTION. 7.THE VEHICLE MUST BE COVERED BY MOTOR VEHICLE INSURANCE AS WELL AS PERSONAL LIABILITY INSURANCE. 12.12 2202EV2202EY10141050 - WINTERTON TO COLENSO	12.11	1.PASSENGERS MAY BE PICKED UP AND/OR SET DOWN ONLY AT DESIGNATED TAXI RANK OR TAXI STOP, WHICH SHALL EXCLUDE BUS STOPS. 2.ENTRY OR RANKING ON PRIVATE PROPERTY IS NOT PERMITTED WITHOUT PERMISSION OF THE LANDLORD, A COPY OF WHICH MUST BE SUPPLIED							
THE RANK, EXCESS VEHICLES MUST HOLD ELSEWHERE AT DESIGNATED HOLDING AREAS. S.RANK PERMITS OR LETTERS OF AUTHORITY MUST BE PRODUCED IN RESPECT OF ALL RANKS IN MUNICIPAL ARREARS, IN PARTICULAR MAJA TOWNS AND CITIES. 6.THE ALLOCATION OF ANY ROUTE OR PORTION OF A ROUTE IS SUBJECT TO THE CONDITION THAT IT HAS BEEN APPROVED AND ALLOCATED GOOD FAITH AND THAT SUCH ROUTE WILL BE INVALID SHOULD IT TRANSPIRE THAT THE ROUTE OR PORTION THEREOF WILL, OR HAS CAUSE CONFLICT DUE TO IT HAVING BEEN APPROVED BASED ON INCORRECT OR FALSE INFORMATION SUPPLIED TO THE BOARD OR AS A RESULT OF ERROR. IN SUCH INSTANCE THE OPERATING LICENSE MUST BE RETURNED TO THE BOARD FOR CORRECTION. 7.THE VEHICLE MUST BE COVERED BY MOTOR VEHICLE INSURANCE AS WELL AS PERSONAL LIABILITY INSURANCE. 12.12 2202EV2202EY10141050 - WINTERTON TO COLENSO		ACT 22 OF 2000							
TOWNS AND CITIES. 6. THE ALLOCATION OF ANY ROUTE OR PORTION OF A ROUTE IS SUBJECT TO THE CONDITION THAT IT HAS BEEN APPROVED AND ALLOCATED GOOD FAITH AND THAT SUCH ROUTE WILL BE INVALID SHOULD IT TRANSPIRE THAT THE ROUTE OR PORTION THEREOF WILL, OR HAS CAUSE CONFLICT DUE TO IT HAVING BEEN APPROVED BASED ON INCORRECT OR FALSE INFORMATION SUPPLIED TO THE BOARD OR AS A RESULT O ERROR. IN SUCH INSTANCE THE OPERATING LICENSE MUST BE RETURNED TO THE BOARD FOR CORRECTION. 7. THE VEHICLE MUST BE COVERED BY MOTOR VEHICLE INSURANCE AS WELL AS PERSONAL LIABILITY INSURANCE. 12.12 2202EV2202EY10141050 - WINTERTON TO COLENSO		THE RANK, EXC							
ERROR. IN SUCH INSTANCE THE OPERATING LICENSE MUST BE RETURNED TO THE BOARD FOR CORRECTION. 7.THE VEHICLE MUST BE COVERED BY MOTOR VEHICLE INSURANCE AS WELL AS PERSONAL LIABILITY INSURANCE. 12.12 2202EV2202EY10141050 - WINTERTON TO COLENSO		CONDITION THAT IT HAS BEEN APPROVED AND ALLOCATED IN T THE ROUTE OR PORTION THEREOF WILL, OR HAS CAUSED NFORMATION SUPPLIED TO THE BOARD OR AS A RESULT OF AN							
		ERROR. IN SUC 7.THE VEHICLE	H INSTANCE THE OPERATING LICENSE MUST E MUST BE COVERED BY MOTOR VEHICLE INSU	BE RETURNED TO THE	E BOARD FOR CORRECTION.				
AND LOADING RETURN ALONG FORWARD ROUTE RESERVE.	12.12	FROM WINTERT	ON TAXI RANK USING P11 TURNING LEFT TO P	294 PASSING D32 AN	D P1-10 AND PROCEEDING TO COLENSO TAXI RANK OFF LOAD				

ð		transport Department:		GAZETTE LGKZNG20-2024-AUG		
4	Statement State	Transport Province of KwaZulu-Natal		REGION: ALL		
1)	Application Nu	mber: APP0181117	2)	Gazette Number: LGKZNG20-2024-AUG		
3)	Applicant: FK M ID NO. 8608275 Association: W		4)	Applicant Address: P O BOX 395 WINTERTON 3340		
5)	Existing Licence ID NO. NOT API	e Holder: NOT APPLICABLE PLICABLE	6)	Existing Licence Holder Address: NOT APPLICABLE		
7)	Type of applica	tion: NEW OPERATING LICENCE	8)	Operating Licence Number: NOTAVAILABLE		
9)	Vehicle Type: N	IINIBUS	10)	1 X 14 (SEATED) + 0 (STANDING)		
11)	Region: UTHUK	KELA				
12.1	2202EV2100MV	00141064 - WINTERTON TO EMASWAZINI				
		TON TAXI RANK TO EMASWAZINI INTO P212,TU G FORWARD ROUTE IN REVERSE.	RNING RIGHT TO D18	37,INTO AND PROCEED TO EMASWAZINI TAXI RANK,LOAD AND		
12.2		10141073 - WINTERTON TO LADYSMITH				
	FROM WINTER	TON TAXI RANK USING P11, TURN RIGHT TO RE	600. TURN RIGHT TO	P181. TURN RIGHT TO P30 AND BACK		
12.3		10141072 - WINTERTON TO ESTCOURT	,			
	FROM WINTER	TON TAXI RANK TO USING P11, TURN RIGHT TO	D JOIN N3, TURN LEF	T TO P1-9		
	ALTERNATIVE F	ROUTE				
	FROM WINTER	TON TAXI RANK INTO WEMBEZI USING P212 TU	JBN LEFT TO P10-1 B	OAD AND TURN RIGHT TO D752 AND BACK		
12.4	-	00141049 - WINTERTON TO BERGVILLE				
	FROM WINTER	TON TAXI RANK TO BERGVILLE TAXI, INTO P11	AND PASSING D117	AND D115 AND PROCEED TO BERGVILLE TAXI RANK.		
12.5	2202EV2202EV00141057 - FROM WINTERTON TO EKUPHUMULENI					
	FROM WINTERTON TAXI RANK USING P11 TURNING RIGHT TO D57 TO EKUPHUMULENI TAXI RANK.					
12.6	2202EV2202EV0	00141061 - WINTERTON TO EMAMPEMVINI				
	FROM WINTER	TON TAXI RANK TO EMAMPEMVINI INTO P11 TU	IRNING RIGHT TO P1	82 AND INTO D144 AND RETURN ALONG FORWARD ROUTE IN		
12.7	-	00141067 - WINTERTON TO EMHLWAZINI				
		TON TAXI RANK TO EMHLWAZINI USING P212 T II TAXI RANK OFFLOAD AND LOAD AND RETUR		URN RIGHT TO P10-2 AND TURNING LEFT TO P394 AND PROCEED ROUTE IN REVERSE.		
12.8	2202EV2202EV0	00141068 - WINTERTON TO EMMAUS				
			NING TO P180-0, TURN	ING RIGHT TO P10-2 AND TURNING TO P394 AND BACK.		
12.9	2202EV2202EV0	00141069 - FROM WINTERTON TO ENGOBA				
			IING RIGHT TO P180-	01,TURNING RIGHT TO P10-2 AND TURNING TO P394 AND BACK.		
12.10		00141071 - WINTERTON TO SPIOENKOP				
12.11		TON TAXI RANK TO SPIONKOP USING P11 TURI 00141075 - CONDITIONS/RESTRICTIONS	N RIGHT TO P600 FUR	RTHER DOWN TURN T1 P181 AND TURN TO P30 AND BACK.		
12.11						
				XI RANK OR TAXI STOP, WHICH SHALL EXCLUDE BUS STOPS.		
		ANKING ON PRIVATE PROPERTY IS NOT PERMI BEFORE ISSUE OPERATING LICENSE.	TTED WITHOUT PERI	VISSION OF THE LANDLORD, A COPY OF WHICH MUST BE SUPPLIED		
		, THE PICKING UP OR SETTING DOWN OF PAS		N A COMMON ROUTE, AS CONTEMPLATED BY SECTION 88 (2) (B) OF ROUTE IS NOT PERMITTED. A COPY OF SUCH AGREEMENT MUST		
	4.AT RANKS, WHETHER ON -STREET OR OFF-STREET, ONLY THE TAXIS THAT CAN BE ACCOMMODATED IN THE DEMARCATED AREA MAY OCCUPY THE RANK, EXCESS VEHICLES MUST HOLD ELSEWHERE AT DESIGNATED HOLDING AREAS.					
	5.RANK PERMIT TOWNS AND CI		DUCED IN RESPECT (OF ALL RANKS IN MUNICIPAL ARREARS, IN PARTICULAR MAJOR		
	GOOD FAITH AI CONFLICT DUE	ND THAT SUCH ROUTE WILL BE INVALID SHOU	LD IT TRANSPIRE THA CORRECT OR FALSE	CONDITION THAT IT HAS BEEN APPROVED AND ALLOCATED IN AT THE ROUTE OR PORTION THEREOF WILL, OR HAS CAUSED INFORMATION SUPPLIED TO THE BOARD OR AS A RESULT OF AN HE BOARD FOR CORRECTION.		
		MUST BE COVERED BY MOTOR VEHICLE INSU	IRANCE AS WELL AS	PERSONAL LIABILITY INSURANCE.		
12.12	2202EV2202EY1	10141050 - WINTERTON TO COLENSO				
		TON TAXI RANK USING P11 TURNING LEFT TO I RETURN ALONG FORWARD ROUTE RESERVE.	P294 PASSING D32 AI	ND P1-10 AND PROCEEDING TO COLENSO TAXI RANK OFF LOAD		

		transport Department: Transport Province of KwaZulu-Natal			GAZETTE LGKZNG20-2024-AUG REGION: ALL	
1)	Application Nun	nber: APP0181119	2)		Gazette Number: LGKZNG20-2024-AUG	
3)	Applicant: FK M ID NO. 86082752 Association: WI		4)		Applicant Address: P O BOX 395 WINTERTON 3340	
5)	Existing Licence ID NO. NOT APP	Holder: NOT APPLICABLE	6)		Existing Licence Holder Address: NOT APPLICABLE	
7) 9) 11)	Type of applicat Vehicle Type: M Region: UTHUK		8) 10)		Operating Licence Number: NOTAVAILABLE 1 X 14 (SEATED) + 0 (STANDING)	
12.1	2202EV2100MV0	0141064 - WINTERTON TO EMASWAZINI				
	RETURN ALONG	FORWARD ROUTE IN REVERSE.	TURNING RIGHT TO D1	87	INTO AND PROCEED TO EMASWAZINI TAXI RANK, LOAD AND	
12.2	2202EV2202DH1	0141073 - WINTERTON TO LADYSMITH				
10.5		ON TAXI RANK USING P11, TURN RIGHT TO	0 R600, TURN RIGHT TO	P1	181, TURN RIGHT TO P30 AND BACK	
12.3		0141072 - WINTERTON TO ESTCOURT				
		ON TAXI RANK TO USING P11, TURN RIGHT	I TO JOIN N3, TURN LEF	- ľ .	IU P1-9	
	ALTERNATIVE R	OUTE				
12.4	FROM WINTERTON TAXI RANK INTO WEMBEZI USING P212 TURN LEFT TO P10-1 ROAD AND TURN RIGHT TO D752 AND BACK 2202EV2202ER00141049 - WINTERTON TO BERGVILLE					
12.4						
12.5	FROM WINTERTON TAXI RANK TO BERGVILLE TAXI, INTO P11 AND PASSING D117 AND D115 AND PROCEED TO BERGVILLE TAXI RANK. 2202EV2202EV00141057 - FROM WINTERTON TO EKUPHUMULENI					
		ON TAXI RANK USING P11 TURNING RIGHT		11 F		
12.6		0141061 - WINTERTON TO EMAMPEMVINI				
	FROM WINTERT REVERSE.	ON TAXI RANK TO EMAMPEMVINI INTO P11	TURNING RIGHT TO P1	182	2 AND INTO D144 AND RETURN ALONG FORWARD ROUTE IN	
12.7	2202EV2202EV0	0141067 - WINTERTON TO EMHLWAZINI				
		ON TAXI RANK TO EMHLWAZINI USING P21 TAXI RANK OFFLOAD AND LOAD AND RET			RN RIGHT TO P10-2 AND TURNING LEFT TO P394 AND PROCEED OUTE IN REVERSE.	
12.8	2202EV2202EV0	0141068 - WINTERTON TO EMMAUS				
	-		JRNING TO P180-0,TURI	NIN	NG RIGHT TO P10-2 AND TURNING TO P394 AND BACK.	
12.9		0141069 - FROM WINTERTON TO ENGOBA				
12.10		ON TAXI RANK TO ENGOBA USING P212 TU 0141071 - WINTERTON TO SPIOENKOP	JRNING RIGHT TO P180-	-01	,TURNING RIGHT TO P10-2 AND TURNING TO P394 AND BACK.	
12.10				107		
12.11		0141075 - CONDITIONS/RESTRICTIONS	UNIN NIGHT TU POULFU	rd I	THER DOWN TURN T1 P181 AND TURN TO P30 AND BACK.	
	1.PASSENGERS	MAY BE PICKED UP AND/OR SET DOWN O	NLY AT DESIGNATED TA	AXI	I RANK OR TAXI STOP, WHICH SHALL EXCLUDE BUS STOPS.	
	2.ENTRY OR RAI				SSION OF THE LANDLORD, A COPY OF WHICH MUST BE SUPPLIED	
		THE PICKING UP OR SETTING DOWN OF F			A COMMON ROUTE, AS CONTEMPLATED BY SECTION 88 (2) (B) OF DUTE IS NOT PERMITTED. A COPY OF SUCH AGREEMENT MUST	
	4 AT RANKS, WHETHER ON -STREET OR OFF-STREET, ONLY THE TAXIS THAT CAN BE ACCOMMODATED IN THE DEMARCATED AREA MAY OCCUPY THE RANK, EXCESS VEHICLES MUST HOLD ELSEWHERE AT DESIGNATED HOLDING AREAS.					
	5.RANK PERMIT TOWNS AND CIT		RODUCED IN RESPECT	OF	F ALL RANKS IN MUNICIPAL ARREARS, IN PARTICULAR MAJOR	
	GOOD FAITH AN	D THAT SUCH ROUTE WILL BE INVALID SH	OULD IT TRANSPIRE TH	iat E in	CONDITION THAT IT HAS BEEN APPROVED AND ALLOCATED IN T THE ROUTE OR PORTION THEREOF WILL, OR HAS CAUSED WFORMATION SUPPLED TO THE BOARD OR AS A RESULT OF AN E BOARD FOR CORRECTION.	
12.12		MUST BE COVERED BY MOTOR VEHICLE IN 0141050 - WINTERTON TO COLENSO	NSURANCE AS WELL AS	S PI	ERSONAL LIABILITY INSURANCE.	
14.12						
		ON TAXI RANK USING P11 TURNING LEFT ETURN ALONG FORWARD ROUTE RESERV		AINL	D P1-10 AND PROCEEDING TO COLENSO TAXI RANK OFF LOAD	

		transport Department: Transport Province of KwaZulu-Natal		GAZETTE LGKZNG20-2024-AUG REGION: ALL
1)	Application Nun	nber: APP0181142	2)	Gazette Number: LGKZNG20-2024-AUG
3)	Applicant: VZG ID NO. 65123155 Association: BH		4)	Applicant Address: 070487,R614 NOODSBURG ROAD GREEN GATE AREA OZWATINI 3242
5)	Existing Licence ID NO. NOT APP	e Holder: NOT APPLICABLE LICABLE	6)	Existing Licence Holder Address: NOT APPLICABLE
7)	Type of applicat	ion: NEW OPERATING LICENCE	8)	Operating Licence Number: NOTAVAILABLE
9)	Vehicle Type: M	INIBUS	10)	1 X 15 (SEATED) + 0 (STANDING)
11)	Region: UMGUN	IGUNDLOVU		
12.1	22068T2202H110	047615 - BHAMSHELA TO TONGAAT		
	INBOUND FROM	BHAMSHELA (KPX0074) TO TONGAAT ROUTE: D1620, MR	25, (P2-2)	
	OUTBOUND FRO	OM TONGAAT TO BHAMSHELA (KPX0074) ROUTE: (P2-2), N	IR25, D162	20.
12.2	22068T22068T00	047604 - BHAMSHELA TO PIETERMARITZBURG (VIA WART	(BURG	
		VARD) FROM: (ORIGIN): BHAMSHELA (KPX0074)VIA: D160, STREET RANK NO.2 PATON TO GINMAN (KPC0047).	MR25, P42	24, GREYTOWN, CHURCH, EAST, PIETERMARITZ TO (DESTINATION):
		TURN) FROM (ORIGIN): PIETERMARITZ STREET RANK NO 16, P424, MR25, D1620TO (DESTINATION): BHAMSHELA (KF		N TO GINMAN (KPC0047) VIA: PIETERMARITZ, RITIEF, CHURCH,
12.3	22068T22068T00	047610 - BHAMSHELA TO WARTBURG		
	INBOUND FROM	BHAMSHELA (KPX0074)TO WARTBURG RANK NO.2- OFF	ROAD TO	MR25 (KPX0053) ROUTE: D1620,MR25
	OUTBOUND FRO	DM WARTBURG RANK NO.2- OFF ROAD TO MR25 (KPX005	3) TO BHA	MSHELA (KPX0074) ROUTE: MR25, D1620.
12.4	22068T22068T00	047612 - BHAMSHELA TO DALTON		
	INBOUND FROM	BHAMSHELA (KPX0074) TO DALTON RANK NO.2 (KPX0052	2) D1620, M	/R25, P63, P156, P342.
	OUTBOUND FRO	OM DALTON RANK NO.2 (KPX0052) TO BHAMSHELA (KPX00	074) ROUT	E: 342, P156, P63, MR25, D1620.
12.5	22068T22068T00	047614 - BHAMSHELA TO GREYTOWN		
		I BHAMSHELA (KPX0074) TO GREYTOWN ROUTE: D1620, I (DESTINATION): BHAMSHELA ROUTE: (MR6), P159, P342, I		, P156, P342, P156, P342, P159, (MR6) OUTBOUND FROM (ORIGIN): MR25, D1620.
12.6	22068T2206LS10	047621 - BHAMSHELA TO DURBAN		
	INBOUND FROM BHAMSHE D1620, MR25, (P	ELA (KPX0074) TO DURBAN 2-2,P426,N2)		
	OUTBOUND FROM DURBAN	TO BHAMSHELA (KPX0074) ROUTE: (N2,P426,P2-2), MR25	, D1620 AL	TERNATE ROUTINGS

		transport		GAZETTE			
2		Department:		LGKZNG20-2024-AUG			
4		Transport Province of KwaZulu-Natal		REGION: ALL			
1)	Application Nur	mber: APP0181148	2)	Gazette Number: LGKZNG20-2024-AUG			
3)	ID NO. 2023/589	SIBUSILE HOLDINGS PTY(LTD) 2098/07 RYHEID TAXI ASSOCIATION	4)	Applicant Address: P.O BOX 354 CORONATION VRYHEID 3107			
5)	Existing Licenc ID NO. NOT APP	e Holder: NOT APPLICABLE PLICABLE	6)	Existing Licence Holder Address: NOT APPLICABLE			
7)	Type of applica	tion: NEW OPERATING LICENCE	8)	Operating Licence Number: LGKZN0803000027			
9)	Vehicle Type: N	IINIBUS	10)	1 X 15 (SEATED) + 0 (STANDING)			
11)	Region: ZULUL	AND					
12.1	2100M12206KG1	10047701 - VRYHEID PLAZA TAXI RANK TO MS/	AHWENI TAXI RANK				
		CONTINUE AND TURN RIGHT INTO P274, COM		A TAXI RANK IN VRYHEID INTO STRETCH CRESCENT ROAD, TURN YATHI POST OFFICE AND CONTINUE TO MSAHWENI STORE TAXI			
12.2	2100M12100M10	00047987 - VRYHEID PLAZA TO SKOLBERG					
) PLAZA TAXI RANK INTO CHURCH STREET, TU LBERG TAXI RANK AND RETURN.	URN RIGHT INTO EMME	ET STREET, JOIN R33, CONTINUE WITH THE SAME ROAD AND TURN			
12.3		0047989 - BHEKUZULU TO VRYHEID					
	THE SAME ROA	.D AND JOIN CHURCH STREET, CONTINUE WIT T INTO SOUTH STREET, CONTINUE WITH THE	'H SAME ROAD AND TU	NTO R69, TURN RIGHT INTO STRETCH CRESCENT , CONTINUE WITH IRN LEFT INTO WEST STREET, CONTINUE WITH THE SAME ROAD N RIGHT INTO STRETCH CRESCENT AND TURN LEFT INTO			
12.4	2100M12207J50	0047986 - VRYHEID PLAZA TO DANNY DALTON	N				
	FROM VRYHEID PLAZA TAXI RANK INTO CHURCH STREET, CONTINUE WITH THE SAME ROAD, JOIN R34, CONTINUE WITH THE SAME ROAD, TO DANN DALTON AND RETURN ALONG THE SAME ROUTE.						
12.5	2207J52207J500	0047993 - VRYHEID TO SKHWEBEZI					
12.6	THEN TURN RIG	PLAZA TAXI RANK INTO CRESCENT ROAD TU GHT INTO SKHWEBEZI TAXI RANK DIRECT AND 0047692 - VRYHEID TO WANDERERS & WOLM.	D RETURN.	INTINUE WITH THE SAME ROAD THEN TURN RIGHT INTO R618			
12.0	FROM RAILWAY STREET, LEFT I PASSING GREY STREET, INTO D	Y STATION, TURN RIGHT INTO STRETCH CRES NTO JOUBERT STREET, THEN RIGHT AGAIN IN 'LINGSTAD THEN RIGHT TO R51 PASSING BAL DE VILLIERS, INTO WANDERERS STREET,TAXI	CENT, TO CHURCH ST NTO PIENAAR STREET FOUR TO JOIN N3 PAS	REET, INTO R34 AND TURN RIGHT INTO N11 INTO LAINGSNEK , IN VOLKRUST, THEN CONTINUE WITH R23 PAST STANDERTON, SING HEIDELBERG TURN LEFT TO M2 WEST,TURN INTO RISSIK			
12.7	FROM VRYHEID PASS GLENCOE	E, CONTINUE WITH THE SAME ROAD AND JOIN		OME R33 CONTINUE WITH SAME ROAD PASS DUNDEE JOIN R602 NITH THE SAME ROAD UNTIL REACHING LADYSMITH TAXI RANK,			
12.8		ISING THE SAME ROUTE 0047693 - VRYHEID PLAZA TAXI RANK TO NON	IGOMA				
	FROM VRYHEID	PLAZA TAXI RANK INTO STRETCH CRESCEN	T ROAD, TURN LEFT IN	ITO R66, CONTINUE WITH THE SAME ROAD, TURN RIGHT INTO NG R66 INTO NONGOMA TAXI RANK AND RETURN USING THE SAME			
12.9	-	10047695 - VRYHEID PLAZA TAXI RANK TO MA	HLABATHINI				
		AXI RANK INTO CHURCH STREET, INTO R34 CO TO MAHLABATHINI THEN PROCEED TO MASHO		ME ROAD TURN LEFT INTO R66 AND CONTINUE WITH R66, THEN RETURN USING THE SAME ROUTE			
12.10	2100M121005B1	0047696 - VRYHEID PLAZA TAXI RANK TO EMP	PANGENI				
	ROAD, PASS ME			EFT INTO EAST STREET INTO R34 AND CONTINUE WITH THE SAME TURN RIGHT INTO EMPANGENI TAXI RANK AND RETURN.			
12.11	2100M12206LS1	0047697 - VRYHEID PLAZA TAXI RANK TO DUF	RBAN				
	PASS GINGINDL AND TURN RIGH INTO UMGENI R RETURN JOURN	LOVU TILL JOIN N2 PROCEED ALONG N2, PASS HT INTO LEOPARD STREET THEN JOIN BEREA GOAD AGAIN INTO NEW DURBAN STATION TAX NEY: SAME AS FORWARD JOURNEY	S BALLITO THEN CONT ROAD, CONTINUE INT	UE ALONG R34, PASS MELMOTH JOINING R66, PASS ESHOWE, INUE ALONG THE COAST THEN TURN LEFT INTO UMGENI ROAD O NEW MARKET TURN INTO OLD FORT ROAD THEN TURN LEFT			
12.12	FROM VRYHEID	10047698 - VRYHEID PLAZA TO PONGOLA) PLAZA TAXI RANK INTO STRETCH CRESCEN N LEFT INTO N2 AND PROCEED UNTIL REACHI		9, CONTINUE ALONG R69, PASS LOUWSBURG, CONTINUE ALONG			

		transport Department:	GAZETTE LGKZNG20-2024-AUG
		Transport	REGION: ALL
	ALLAND ALLAND	Province of KwaZulu-Natal	HEGION. ALL
12.13	2100M12207J810	0047699 - VRYHEID PLAZA TO PAULPIETT	ERSBURG.
		PLAZA TAXI RANK INTO STRETCH CRES IT INTO PAULPIETTERSBURG TAXI RANK	CENT ROAD, TURN LEFT INTO R69, TURN LEFT INTO P34/4, CONTINUE WITH THE SAME ROAD
	RETURN.		
	TURN RIGHT IN	PLAZA TAXI RANK, INTO CHURCH STREE TO PAULPIETTERSBURG TAXI RANK ANE IEY: SAME AS FORWARD JOURNEY.	T, TURN RIGHT INTO EMMET STREET, JOIN R33, CONTINUE WITH THE SAME ROAD AND RETURN.
12.14	2100M121004P1	0047700 - VRYHEID PLAZA TAXI RANK TO	DUNDEE.
		PLAZA TAXI RANK, TURN RIGHT INTO CH RN RIGHT INTO DUNDEE TAXI RANK AND	URCH STREET, CONTINUE ALONG CHURCH STREET, JOIN R34 BECOMING R33, INTO AND RETURN.
	RETURN JOURN	IEY: SAME AS FORWARD JOURNEY.	
12.15	2207J52100M100	0047988 - VRYHEID PLAZA TO HLOBANE.	
	FROM VRYHEID TAXI RANK.	PLAZA TAXI RANK INTO STRETCH CRES	CENT ROAD, TURN LEFT INTO R69 AND TURN RIGHT INTO P49 AND PROCEED TO HLOBANE
12.16	2207J52207GY10	0121010 - VRYHEID TO NQUTHU.	
		TAXI RANK INTO CHURCH STREET AND WITH THE SAME ROAD AND TURN LEFT I	IOIN R34,CONTINUE WITH THE SAME ROAD AND TURN LEFT AT BLOOD RIVER INTO NOUTHU TAXI RANK.
	RETURN JOURN	IEY: SAME AS FORWARD JOURNEY.	
	TURN RIGHT IN		T THEN TURN LEFT INTO EAST STREET AND JOIN R34 CONTINUE WITH THE SAME ROAD AND D INTO EMONDLO AND CONTINUE PASS MONDLO AND TURN LEFT INTO P54 CONTINUE WITH INK.
	RETURN JOURN	IEY SAME AS FORWARD JOURNEY.	
12.17	2207J52207EP10	121012 - VRYHEID TO NKANDLA.	
	BLOODRIVER,C		T,AND JOIN R34,CONTINUE WITH THE SAME ROAD AND TURN LEFT INTO P54 AT QUTHU CONTINUE WITH THE SAME ROAD AND TURN RIGHT INTO FORT LUWIS,CONTINUE
	RETURN JOURN	IEY: SAME AS FORWARD JOURNEY.	
12.18	2100M12100F51	0047694 - VRYHEID PLAZA TAXI RANK TO	NEWCASTLE.
		TAXI RANK INTO CHURCH STREET,INTO NING ALLEN STREET, PROCEED INTO NE	R33 TURN RIGHT AT BLOOD RIVER, PASS UTRCHT, THEN TURN LEFT INTO R23 THEN TURN WCASTLE TAXI RANK AND RETURN.
	RETURN JOURN	IEY: SAME AS FORWARD JOURNEY.	

Light Region: Light R		GAZETTE			transport	-
Province of KwaZulu-Natal REGION: ALL 10 Application Number: APP0181154 2) Gazette Number: LGK2NG20-2024-AUG 31 Application: ESBUSIELE HOLDINGS PTY(LTD) 4) Application: Secondary 32 Application: ESBUSIELE HOLDINGS PTY(LTD) 4) Application: Secondary 35 Existing Licence Holder: NOT APPLICABLE 6) Existing Licence Holder: NOT APPLICABLE 6) 36 Existing Licence Holder: NOT APPLICABLE 6) Diversity Control (Control (Contro (Contro (Control (Control (Control (Control (Contro (Control (Co					Department:	2
 Applicant: EGIBUGE HOLDINGS PTY(LTD) Applicant: Address: Applicant: Address: Association: VRYHEID TAXI ASSOCIATION Applicant Address: CORONATION VRYHEID TAXI ASSOCIATION Existing Licence Holder: NOT APPLICABLE Existing Licence Holder: NOT APPLICABLE Existing Licence Holder: NOT APPLICABLE Type of application: NEW OPERATING LICENCE Operating Licence Number: LGKZN0803000028 Vehicle Type: MINIBUS Type of application: NEW OPERATING LICENCE Operating Licence Number: LGKZN0803000028 Vehicle Type: MINIBUS Tay and the taxing the taxing the taxing the taxing taxing the taxing taxin		REGION: ALL		ılu-Natal		4
 ID NO. 2023/68098/07 Association: VRYHEID TAXI ASSOCIATION CORDANTION VRYHEID Steining Licence Holder: NOT APPLICABLE Existing Licence Holder: NOT APPLICABLE ID NO. NOT APPLICABLE Type of application: NEW OPERATING LICENCE Operating Licence Holder Address: ID NO. NOT APPLICABLE Type of application: NEW OPERATING LICENCE Operating Licence Holder Address: ID NO. NOT APPLICABLE Type of application: NEW OPERATING LICENCE Operating Licence Holder Address: ID NO. NOT APPLICABLE Type of application: NEW OPERATING LICENCE Operating Licence Holder Address: ID NO. NOT APPLICABLE Type of application: NEW OPERATING LICENCE Operating Licence Holder Address: ID NO. NOT APPLICABLE Totomic Network OPERATING LICENCE ID NO. 2023 TAXI RANK TO MAMYENI TAXI RANK TO MANYENI TAXI RANK TA 14 (SEATED) + 0 (STANDING) Tati Zolomic Network OPERATING LICENCE ID NO. 2023 TAXI RANK NOT OPERATING LICENCE ID NOR CONTINUE TO MAMYENI TAXI RANK TO MANYENI TAXI RANK TAXI RANK TAXI RANK NOT REGISTRATIC TAXI RANK NOT CHURCH STREET, TURN RIGHT INTO EMMET STREET, JOIN RSJ, CONTINUE WITH THE SAME ROAD AND TURN RIGHT INTO STRETCH CRESCENT AND TURN LEFT INTO THE SAME ROAD AND TURN RIGHT INTO STRETCH CRESCENT AND TURN LEFT INTO STRETCH CRESCENT		Gazette Number: LGKZNG20-2024-AUG	2)		Application Number: APP0181154	1)
ID NO. ŇOT APPLICABLE NOT APPLICABLE 7 Type of application: NEW OPERATING LICENCE e) Operating Licence Number: LGKZN0803000028 9) Vehicle Type: MINIBUS 10) 1 X 14 (SEATED) + 0 (STANDING) 111 Togon: ZULULAND 10) 1 X 14 (SEATED) + 0 (STANDING) 121 Togon: ZULULAND 10) 1 X 14 (SEATED) + 0 (STANDING) 122 Togon: ZULULAND NOT APPLICABLE AND TURN RIGHT INTO PERA, CONTINUE AND TURN RIGHT INTO PERA, CONTINUE AND PASS MAYATHI POST OFFICE AND CONTINUE WITH THE SAME ROAD. 122 Togon: ZOM120007987 - VENHEID PLAZA TAXI RANK NO CHURCH STREET, TURN RIGHT INTO EMMET STREET, JOIN R33, CONTINUE WITH THE SAME ROAD. TIND SCULEERG TAXI RANK AND RETURN. 122 TOGN: ZOM20500007989 - EVERUZULU TO YAVHEID PLAZA FOM BHERIZULU TAXI RANK INTO R99, TURN RIGHT INTO STRETCH CRESCENT, CONTINUE WITH THE SAME ROAD AND TURN LEFT INTO STRETCH CRESCENT, CONTINUE WITH THE SAME ROAD AND TURN RIGHT INTO STRETCH CRESCENT AND TURN LEFT INTO SHOUTE: 124 TOGN: ZOM2000986 - VENHEID PLAZA TO DANNY DALTON FEON BHERIZULU TAXI RANK INCOMENT SERVICENCE TAXI RANK INCOMENT SET STREET, CONTINUE WITH THE SAME ROAD, JOIN R94, CONTINUE WITH THE SAME ROAD, JOIN LEFT INTO SUDJECS TO THOUSE WITH THE SAME ROAD THEN TURN RIGHT INTO STRETCH CRESCENT ROAD TURN RIGHT INTO THIN RIGHT INTO NI INTO THE SAME ROAD, J		P.O BOX 354 CORONATION VRYHEID	4)		D NO. 2023/589098/07	3)
 a) Vehicle Type: MINIBUS 10) 1 X 14 (SEATED) + 0 (STANDING) Region: ZULULAND 121 2100M1220KG10047701 - VRYHEID PLAZA TAXI RANK TO MSAHWENI TAXI RANK 121 2100M1220KG10047701 - VRYHEID PLAZA TAXI RANK TO MSAHWENI TAXI RANK 122 2100M1210M100047887 - VRYHEID PLAZA TAXI RANK TO MSAHWENI TAXI RANK NO PHYEID PLAZA TAXI RANK IN VRYHEID PLAZA TAXI RANK NO MSAHWENI TAXI RANK NO PHYEID PLAZA TAXI RANK NO TO MSAHWENI STOF RANK AND RETURN. 122 2100M1210M100047887 - VRYHEID PLAZA TO SKOLBERG 123 2100M1210M10047887 - VRYHEID PLAZA TO SKOLBERG 124 1200M1210M00047887 - VRYHEID PLAZA TO SKOLBERG 125 2207,92207,92071989 - BHEKUZULU TO VRYHEID PLAZAFROM BHEKUZULU TAXI RANK INTO R89, TURN RIGHT INTO STRETCH CRESCENT , CONT 124 125 2207,92207,9207105004789 - BHEKUZULU TO VRYHEID PLAZAFROM BHEKUZULU TAXI RANK INTO R89, TURN RIGHT INTO STRETCH CRESCENT AND TURN LEFT INTO MEST STREET, CONTINUE WITH THE SAME ROAD AND TURN RIGHT INTO STRETCH CRESCENT AND TURN LEFT INTO BUTH STREET CONTINUE WITH THE SAME ROAD AND TURN RIGHT INTO STRETCH CRESCENT AND TURN LEFT INTO BUTH STREET CONTINUE WITH THE SAME ROAD AND TURN RIGHT INTO STRETCH CRESCENT AND TURN LEFT INTO MSTRETCH CRESCENT ROAT TURN WITH THE SAME ROAD, JOIN R34, CONTINUE WITH THE SAME ROAD, TAXI RANK INTO CRESCENT ROAT TURN LEFT INTO R80 CONTINUE WITH THE SAME ROAD THEN TURN RIGHT INTO ITTERS RUMPERS S WOLMARANS (WANDERERS & WOLMARANS) 125 2207,92207,920047989 - VRYHEID TO SKHWEBEZI THAN DRETCH AND FETURN. 126 2100M11000FT10077892 - VRYHEID TO SKHWEBEZI THAN DRETCH AND FETURN. 127 2207,92207,920047989 - VRYHEID TO SKHWEBEZI TAND RETURN STRET INTO R84 MUTH THE SAME ROAD THEN TURN RIGHT INTO INT INTO INTERT RETURN RESET, TO CURCUL STREET, INTO R84 AND TURN			6)	BLE		5)
 11) Region: 2ULULAND 121 2100M12208K310047701 - VRYHEID PLAZA TAXI RANK TO MSAHWENI TAXI RANK 122 1210M12208K310047701 - VRYHEID PLAZA TAXI RANK TO MSAHWENI TAXI RANK AND KILL 123 1200M1210M100047867 - VRYHEID PLAZA TO SKOLBERG 124 1210M1210M100047867 - VRYHEID PLAZA TO SKOLBERG 125 1201M1210M100047867 - VRYHEID PLAZA TO SKOLBERG 126 FINITO SKOLBERG TAXI RANK INTO CHURCH STREET, TURN RIGHT INTO EMMET STREET, JOIN R33, CONTINUE WITH THE SAME ROAD, LEFT INTO SKOLBERG TAXI RANK KIN TO CHURCH STREET, URN RIGHT INTO EMMET STREET, JOIN R33, CONTINUE WITH THE SAME ROAD, LEFT INTO SKOLBERG THANK TO WYTHEID PLAZA TO SKOLBERG TAXI RANK KIN TO GHURCH STREET, CURN RIGHT INTO EMMET STREET, JOIN R33, CONTINUE WITH THE SAME ROAD AND TURN SKOLBERG TAXI RANK KIN TARK TO WYTHEID PLAZAFROM BHEKUZULU TAXI RANK INTO R88, TURN RIGHT INTO STRETCH CRESCENT, CONT 126 207.02207.050007398 - BHEKUZULU TO VITYHEID 127 RANK TO WYTHEID PLAZA TO DANNY DALTON 128 PROMA DAN JOIN CHURCH STREET, CONTINUE WITH THE SAME ROAD AND TURN RIGHT INTO STRETCH CRESCENT AND TURN LEFT INTO STRETCH CRESCENT AND TURN LEFT INTO MEST STREET, CONTINUE WITH THE SAME ROAD, JOIN R34, CONTINUE WITH THE SAME ROAD, THEN TURN RIGHT INTO STREET, CONTINUE WITH THE SAME ROAD AND TURN RIGHT INTO THE TURN RIGHT INTO THE ROAD FURN. 129 2207.02201500074993 - VRYHEID TO WANDERERS & WOLMARANS (WANDERERS & WOLMARANS) 1200M11000FT10047892 - VRYHEID TO WANDERERS TRADA DUTUR RIGHT INTO THE SAME ROAD TURN RIGHT INTO THE ROAD ROUTE 1200M1200FT10047892 - VRYHEID RUAZA TAXI RANK NO CONTINUE WITH THE SAME ROAD TURN RIGHT INTO THE RIGHT INTO STREET, TAXI		Operating Licence Number: LGKZN0803000028	8)	ICENCE	Type of application: NEW OPERATING LICENC	7)
 17.7 2000 12206KG10047701 - VRYHEID PLAZA TAXI RANK TO MSAHWENI TAXI RANK KI RANK KI NANK IN VRYHEID INTO STRETCH CRESCENT FOOL LEFT INTO R08, CONTINUE AND TURN RIGHT INTO P274, CONTINUE AND PASS MNYATHI POST OFFICE AND CONTINUE TO MSAHWENI STOF RANK AND RETURN. 12.2 2100M12006K010047087 - VRYHEID PLAZA TO SKOLBERG 12.3 2007J2000100047387 - VRYHEID PLAZA TO SKOLBERG 12.4 2100M1200K10047387 - VRYHEID PLAZA TO SKOLBERG 12.3 2007J2000100047387 - VRYHEID PLAZA TO SKOLBERG 12.3 2007J2000100047387 - VRYHEID PLAZA TO SKOLBERG 12.4 2007J21000100047387 - VRYHEID PLAZA TO SKOLBERG 12.4 2007J21000100047387 - VRYHEID PLAZA TO SKOLBERG 12.5 2007J2207J300047989 - VRYHEID PLAZA TO VRYHEID PLAZARFON BYEKIZJUL TAXI RANK KITO RRD, TURN RIGHT INTO STRETCH CRESCENT, CONT THE SKME ROAD AND JOIN CHURCH STREET, CONTINUE WITH SAME ROAD AND TURN RIGHT INTO STRETCH CRESCENT, CONT THE SKME ROAD AND JOIN CHURCH STREET, CONTINUE WITH SAME ROAD AND TURN RIGHT INTO STRETCH CRESCENT AND TURN LEFT INT BHEKIZJUL TAXI RANK. 12.4 2100M12207J500047989 - VRYHEID PLAZA TO DANNY DALTON 12.5 200J5220J500047989 - VRYHEID TAXI RANK INTO CHURCH STREET, CONTINUE WITH THE SAME ROAD, JOIN R94, CONTINUE WITH THE SAME ROAD, DALTON AND RETURN RUNN THE SAME ROUTE. 12.5 200J5220J500047989 - VRYHEID TO SKHWEBEZI 12.6 100M100074798 - VRYHEID TO SKHWEBEZI 12.6 100M100074798 - VRYHEID TO SKHWEBEZI 12.6 100M100074798 - VRYHEID TO SKHWEBEZI 12.7 200J520074798 - VRYHEID TO SKHWEBEZI 12.7 200J520074798 - VRYHEID TO SKHWEBEZI 12.8 200J520074798 - VRYHEID TO SKHWEBEZI 12.9 200J520074798 - VRYHEID TO SKHWEBEZI 12.0 200J520074798 - VRYHEID TO SKHWEBEZI 12.0 200J520074798 - VRYHEID TO SKHWEBEZI 12.2 200J520074798 - VRYHEID TO SKHWEBEZI 12.2 200J520074798 - VRYHEID THEN		1 X 14 (SEATED) + 0 (STANDING)	10)		/ehicle Type: MINIBUS	9)
 FROM VRYHEID PLAZA TAXI RANK TO MSAHWENI TAXI RANK FROM VRYHEID PLAZA TAXI RANK IN VRYHEID INTO STRETCH CRESCENT ROZ INTO RANK AND RETURN. 2100M12100M100047867 - VRYHEID PLAZA TO SKOLBERG 2100M12100M100047867 - VRYHEID PLAZA TO SKOLBERG 2100M12100M100047867 - VRYHEID PLAZA TO SKOLBERG 2207J82207J800047867 - BEKUZULU TO VRYHEID 2207J82207J800047867 - BEKUZULU TAXI RANK TO VRYHEID 2207J8207J800047868 - BEKUZULU TAXI RANK TO VRYHEID PLAZAFOM BHEKUZULU TAXI RANK INTO R80, TURN RIGHT INTO STRETCH CRESCENT , CONTINUE WITH THE SAME ROAD AND TURN RIGHT INTO STRETCH CRESCENT AND TURN LEFT INTO BHEKUZULU TAXI RANK. 2207J820047868 - VRYHEID TO LAZA TO DANNY DALTON 2207J820047868 - VRYHEID TO LAZA TO DANNY DALTON 2207J820047868 - VRYHEID TO STRETCH CRESCENT ROAD TURN LEFT INTO R80 CONTINUE WITH THE SAME ROAD, DALTON AND RETURN ALONG THE SAME ROUTE. 2207J82023J80047989 - VRYHEID TO XANDERERS & WOLARANS (WANDERERS & WOLARANS) 2207J822023J80047989 - VRYHEID TO XANDERERS & WOLARANS (WANDERERS & WOLARANS) 2207J82022J180047897 - WRYHEID TO XANDERERS & WOLARANS (WANDERERS & WOLARANS) 2207J8202DH10121011 - VRYHEID TO XANDERERS & WOLARANS (WANDERERS & WOLARANS) 2207J8202DH10121011 - VRYHEID TO XANDERERS & WOLARANS (WANDERERS & WOLARANS) 2207J8202DH10121011 - VRYHEID TO KANDERERS & WOLARANS (WANDERERS & WOLARANS) 2207J8202DH10121011 - VRYHEID TO XANDERERS & WOLARANS (WANDERERS & WOLARANS) 2207J8202DH10121011 - VRYHEID TO XANDERERS & WOLARANS (W					Region: ZULULAND	11)
LEFT INTO R88, CONTINUE AND TURN RIGHT INTO P274, CONTINUE AND PASS MNYATHI POST OFFICE AND CONTINUE TO MSAHWENI STOF RAMK AND RETURN. 12.2 2100M12100M100047987 - VRYHEID PLAZA TO SKOLBERG FROM NYHEID PLAZA TAXI RAMK INTO CHURCH STREET, TURN RIGHT INTO EMMET STREET, JOIN R33, CONTINUE WITH THE SAME ROAD, LEFT INTO SKOLBERG TAXI RAMK AND RETURN. 12.3 2207/32207/300047989 - BHEKUZULU TO VRYHEID FROM MERUZULU TAN RANK TO VPHUED PLAZAFROM BHEKUZULU TAXI RAMK INTO R87, TURN RIGHT INTO STREETCH CRESCENT, CONTINUE WITH THE SAME ROAD AND JOIN CHURCH STREET, CONTINUE WITH SAME ROAD AND TURN RIGHT INTO STREETCH CRESCENT AND TURN ILEFT INTO BHEKUZULU TAXI RANK. 12.4 2100M12207/J500047986 - VRYHEID PLAZA TO DANNY DALTON FROM WRYHEID PLAZA TAXI RAMK NTO CHURCH STREET, CONTINUE WITH THE SAME ROAD, JOIN R34, CONTINUE WITH THE SAME ROAD. 12.4 2100M12207/J500047986 - VRYHEID TO SKHWEBEZI 12.5 2207/J5207/J500047986 - VRYHEID TO SKHWEBEZI 12.6 2207/J5207/J500047986 - VRYHEID TO SKHWEBEZI 12.6 2100M11000FT1004782 - VRYHEID TO SKHWEBEZI 12.6 2100M1207/J50047983 - VRYHEID TO SKHWEBEZI 12.6 2100M1200FT1004782 - VRYHEID TO SKHWEBEZI 12.6 2100M1200FT1047822 - VRYHEID TO SKHWEBEZI 12.6 2100M1200FT1047822 - VRYHEID TO SKHWEBEZI 12.6 2100M1200FT1047822 - VRYHEID TO SKHW			RANK	TAXI RANK TO MSAHWENI TAX	2100M12206KG10047701 - VRYHEID PLAZA TAXI RA	12.1
 FROM VRYHEID PLAZA TAXI RANK INTO CHURCH STREET, TURN RIGHT INTO EMMET STREET, JOIN R33, CONTINUE WITH THE SAME ROAD J. 2207J8207J500047989 - BHEKUZULU TO VRYHEID PLAZAFROM BHEKUZULU TAXI RANK INTO R69, TURN RIGHT INTO STRETCH CRESCENT, CONTINUE WITH SAME ROAD AND JOIN CHURCH STREET, CONTINUE WITH SAME ROAD AND TURN LEFT INTO WEST STREET, CONTINUE WITH THE SAME ROAD AND TURN LEFT INTO WEST STREET, CONTINUE WITH THE SAME ROAD AND TURN LEFT INTO WEST STREET, CONTINUE WITH THE SAME ROAD AND TURN LEFT INTO WEST STREET, CONTINUE WITH THE SAME ROAD AND TURN RIGHT INTO STRETCH CRESCENT AND TURN LEFT INTO BHEKUZULU TAXI RANK. 2124 2100M 1270J50007986 - VRYHEID PLAZA TO DANNY DALTON FROM VRYHEID PLAZA TAXI RANK INTO CHURCH STREET, CONTINUE WITH THE SAME ROAD, JOIN R34, CONTINUE WITH THE SAME ROAD, DALTON AND RETURN ALONG THE SAME ROUTE. 226 207J5227J500074989 - VRYHEID TO SKHWEBEZI FROM VRYHEID PLAZA TAXI RANK INTO CRESCENT ROAD TURN LEFT INTO R69 CONTINUE WITH THE SAME ROAD THEN TURN RIGHT INTO SKHWEBEZI TAXI RANK DIRECT AND RETURN. 220 JIS220J500074989 - VRYHEID TO SKHWEBEZI TAXI RANK DIRECT AND RETURN. 220 JIS220J500074989 - VRYHEID TO SKHWEBEZI TAXI RANK DIRECT AND RETURN. 220 JIS220J601021101 TOR SKIT TO R51 PASING BALFOUR TO CHURCH STREET, INTO R34 AND TURN RIGHT INTO N11 INTO LIANG STREET, LEFT INTO JOURNA STREET, THEN CONTINUE WITH R32 PAST STAND PASIS GREV LINGSTO THEN RYGHT THE STREET, THEN ROTTOR STREET, THEN CONTINUE WITH R32 PAST STAND PASIS GREV LINGSTO THEN RYGHT PASIS THEET, TAXI RANK IN OCHURCH STREET, INTO R34 AND TURN RIGHT INTO N11 INTO LIANG STREET, METO WITH SAME ROAD AND JOIN NA PASSING HEDELERG TINN LEFT TO WEST STREET TAXI DAWE ROAD AND TURN RIGHT INTO STREET AND JOIN RAY WITH BECOME R33 CONTINUE WITH SAME ROAD PASS DUNDEE JOT RAS CONTINUE WITH THE SAME ROAD TURN LEFT INTO R68, CONTINUE WITH THE SAME ROAD UNTIL REACHING LADYSMITH TAX AND RETURN USING THE SAME ROUTE 12					LEFT INTO R69, CONTINUE AND TURN RIGHT INTO	
 LEFT INTO SKOLBERG TAXI RANK AND RETURN. 2207/8207/3500047989 - BHEKUZULU TO VRYHEID 2207/8207/3500047989 - BHEKUZULU TAXI RANK TO VRYHEID PLAZAFROM BHEKUZULU TAXI RANK INTO R89, TURN RIGHT INTO STRETCH CRESCENT . CONTINUE WITH THE SAME ROAD AND TURN LEFT INTO WEST STREET, CONTINUE WITH THE SAME ROAD AND TURN LEFT INTO WEST STREET, CONTINUE WITH THE SAME ROAD AND TURN LEFT INTO MEST STREET, CONTINUE WITH THE SAME ROAD AND TURN LIGHT INTO STRETCH CRESCENT AND TURN LEFT INTO BHEKUZULU TAXI RANK. 2100012207J500047986 - VRYHEID PLAZA TO DANNY DALTON PROM VRYHEID PLAZA TAXI RANK INTO CHURCH STREET, CONTINUE WITH THE SAME ROAD, JOIN R34, CONTINUE WITH THE SAME ROAD, THE SAME ROAD, THE SAME ROAD TAXIN DIRECT AND RETURN. 2100011000FT10047892 - VRYHEID TO WANDERERS & WOLMARANS (WANDERERS & WOLMARANS) PROM RALWAY STATION, TURN RIGHT INTO STREETCH CRESCENT, TO CHURCH STREET, INTO RAA AND TURN RIGHT INTO N11 INTO LAINS STREET, THE SAME ROAD THE RAAD PAST STANDE PASISONG GREY LINGSZED THIOSI TO LADYSMITH TO SA SAND STREET, TAXIN DIRECT AND JOIN N3 PASIS STANDE THE SAME ROAD PASS DINDEE SAME ROUTE 21000112000FT10047892 - VRYHEID FLAZA TAXI RANK NO NONGOMA TAXI RANK AND RETURN USING THE SAME ROAD THE SAME ROAD				TO SKOLBERG	2100M12100M100047987 - VRYHEID PLAZA TO SKO	12.2
 12.3 2207,362007,3500047989 - BHEKUZULU TO VRYHEID PLAZAFROM BHEKUZULU TAXI RANK INTO R89, TURN RIGHT INTO STRETCH CRESCENT. CONT THE SAME ROAD AND JOIN CHURCH STREET. CONTINUE WITH SAME ROAD AND TURN RIGHT INTO STRETCH CRESCENT. CONT HE BKAUZULU TAXI RANK. 12.4 2100M12207J500047986 - VRYHEID PLAZA TO DANNY DALTON FROM VRYHEID PLAZA TAXI RANK INTO CHURCH STREET. CONTINUE WITH THE SAME ROAD, JOIN R34, CONTINUE WITH THE SAME ROAD. TO DALTON AND RETURN ALONG THE SAME ROUTE. 12.5 2207J500047989 - VRYHEID TO SKHWEBEZI FROM VRYHEID PLAZA TAXI RANK INTO CHURCH STREET, CONTINUE WITH THE SAME ROAD, JOIN R34, CONTINUE WITH THE SAME ROAD. TO DALTON AND RETURN ALONG THE SAME ROUTE. 12.5 2207J500047989 - VRYHEID TO SKHWEBEZI FROM VRYHEID PLAZA TAXI RANK INTO CRESCENT ROAD TURN LEFT INTO R89 CONTINUE WITH THE SAME ROAD THEN TURN RIGHT INTO SKHWEBEZI TAXI RANK DIRCE TAXID RETURN. 12.6 2100M11000FT10047692 - VRYHEID TO WANDERERS REGCT AND RETURN. 12.6 2100M11000FT10047692 - VRYHEID TO WANDERERS REGCT AND RETURN. 12.7 2207J52007J500047993 - VRYHEID TO WANDERERS REGCT AND RETURN. 12.6 2100M11000FT10047692 - VRYHEID TO WANDERERS REGCT AND RETURN. 12.7 2100M11000FT10047692 - VRYHEID TO WANDERERS REGCT AND RETURN. 12.8 2207J52002DH10121011 - VRYHEID TO WANDERERS REGCT TO CHURCH STREET. INV CHRUST, THEN CONTINUE WITH R23 PAST STANDE PASSING GREYLINGSTAD THEN RIGHT TOR STIFCTCH CRESCENT. TO CHURCH STREET. INV CHRUST, THEN CONTINUE WITH R23 PAST STANDE PASSING GREYLINGSTAD THEN RIGHT TOR STIFCTCH CRESCENT TO JOIN R94 WITH BECOME R33 CONTINUE WITH R23 PAST STANDE PASSING GREYLINGSTAD THEN RIGHT TOR STIFETS AND JOIN R34 WITH BECOME R33 CONTINUE WITH SAME ROAD PASS DUNDEE. 12.7 2207J5202DH10121011 - VRYHEID PLAZA TAXI RANK NO NONGOMA 12.8 2207J52100FK10047695 - VRYHEID PLAZA TAXI RANK NO NONGOMA 12.9 2100M12007695 - VRYHEID PLAZA TAXI RANK NO NONGOMA 12.100M1	AND TURN	ET STREET, JOIN R33, CONTINUE WITH THE SAME ROAD AN	to emme			
 THE SAME ROAD AND JOIN CHURCH STREET, CONTINUE WITH SAME ROAD AND TURN IRIT INTO WEST STREET, CONTINUE WITH THE SAME ROAD AND TURN RIGHT INTO STREETCH CRESCENT AND TURN LEFT INT BHEKUZULU TAXI RANK. 12.4 2100M12207J500047986 - VRYHEID PLAZA TO DANNY DALTON FROM VRYHEID PLAZA TAXI RANK INTO CHURCH STREET, CONTINUE WITH THE SAME ROAD, JOIN R34, CONTINUE WITH THE SAME ROAD, TAXI RANK MOR OF UND SKHWEBEZI 12.5 2207J52007J500047983 - VRYHEID TO SKHWEBEZI FROM VRYHEID PLAZA TAXI RANK INTO CHURCH STREET, CONTINUE WITH THE SAME ROAD, JOIN R34, CONTINUE WITH THE SAME ROAD, THEN TURN RIGHT INTO SKHWEBEZI 12.6 2100M12000F110047892 - VRYHEID TO SKHWEBEZI TAXI RANK DIRECT AND RETURN. 12.6 2100M11000F110047892 - VRYHEID TO WANDERERS A WOLMARANS (WANDERERS & WOLMARANS) FROM VRAWEID PLAZA TAXI RANK INTO CRESCENT ROAD TURN LEFT INTO R69 CONTINUE WITH THE SAME ROAD THEN TURN RIGHT INTO INTERT THE CREATED RETURN. 12.6 2100M11000F110047892 - VRYHEID TO WANDERERS & WOLMARANS (WANDERERS & WOLMARANS) FROM RALWAY STATION. TURN RIGHT INTO STRETCH CRESCENT TO CHURCH STREET, INTO R44 AND TURN RIGHT INTO N11 INTO LAINGS STREET. INTO JONESTAD THEN RIGHT TO N51 PASSING BALFOUNT JOIN STREET INTO JUNIE WITH R29 PAST STANDD PASSING GREY LUNGSTAD THEN RIGHT TO N51 PASSING BALFOUNT JOIN N535ING TURN LEFT INTO ME WEST TURN INTO IS STREET, INTO BALF TO AWEST DIVERSING BALFOUNT JOIN N535ING THEN CHURCH STREET AND JOIN N535ING HEIOLIBERG TURN LEFT TO ME WEST TURN INTO IS STREET, INTO DE VILLIERS, INTO WANDERERS STREET, TAXI RANK IN JOHANNESBURG, AND RETURN USING THE SAME ROAD PASS DUNDEE JO PASS GLENCOE, CONTINUE WITH THE SAME ROAD AND JOIN N11 AND CONTINUE WITH THE SAME ROAD ANS DUNSING THE SAME ROAD PASS DUNDEE JO PASS GLENCOE, CONTINUE WITH THE SAME ROAD AND JOIN N11 AND CONTINUE WITH THE SAME ROAD UNTIL REACHING LADYSMITH TAX AND RETURN USING THE SAME ROAD AND JOIN N11 AND CONTINUE WITH THE SAME ROAD AND USING THE SAM						12.3
 FROM VRYHEID PLAZA TAXI RANK INTO CHURCH STREET, CONTINUE WITH THE SAME ROAD, JOIN R34, CONTINUE WITH THE SAME ROAD, T DALTOM AND RETURN ALONG THE SAME ROUTE. 2207J52007J500047933 - VRYHEID TO SKHWEBEZI FROM VRYHEID PLAZA TAXI RANK INTO CRESCENT ROAD TURN LEFT INTO R69 CONTINUE WITH THE SAME ROAD THEN TURN RIGHT INTO SKHWEBEZI TAXI RANK DIRECT AND RETURN. 2100111000F110047692 - VRYHEID TO WANDERERS & WOLMARANS (WANDERERS & WOLMARANS) FROM RAILWAY STATION, TURN RIGHT INTO STRETCH CRESCENT, TO CHURCH STREET, INTO R34 AND TURN RIGHT INTO N11 INTO LAINGS STREET, LEFT INTO JOUBERT STREET. THEN RIGHT TO STRETCH CRESCENT, TO CHURCH STREET, INTO R34 AND TURN RIGHT INTO N11 INTO LAINGS STREET, LEFT INTO JOUBERT STREET. THEN RIGHT TO STRETCH CRESCENT, TO CHURCH STREET, INTO R34 AND RETURN USING THE SAME ROUTE 2207J52202DH10121011 - VRYHEID TO LADYSMITH FROM VRYHEID PLAZA TAXI RANK INTO CHURCH STREET AND JOIN R34 WITH BECOME R33 CONTINUE WITH RESAME ROUTE 2207J52100FK10047693 - VRYHEID TO LADYSMITH FROM VRYHEID PLAZA TAXI RANK INTO STRETCH CRESCENT ROAD, TURN UEWTH THE SAME ROAD VASS DUNDEE JC PASS GLENCCE, CONTINUE WITH THE SAME ROUTE 2207J52100FK10047693 - VRYHEID PLAZA TAXI RANK TO NONGOMA FROM VRYHEID PLAZA TAXI RANK INTO STRETCH CRESCENT ROAD, TURN LEFT INTO R66, CONTINUE WITH THE SAME ROAD, TURN RIGHT R618, PASS NGOME POLICE STATION THEN TURN RIGHT INTO R66, PROCEED ALONG R66 INTO NONGOMA TAXI RANK AND RETURN USING ROUTE 2100M12206YW10047695 - VRYHEID PLAZA TAXI RANK TO MAHLABATHINI FROM VRYHEID PLAZA TAXI RANK INTO STRETCH CRESCENT ROAD, TURN RIGHT INTO R66, CONTINUE WITH THE SAME ROAD CONTINUE WITH R6 ROUTE 2100M12206YW10047695 - VRYHEID PLAZA TAXI RANK TO MAHLABATHINI FROM VRYHEID PLAZA TAXI RANK NOT STRETCH CRESCENT ROAD, TURN RIGHT INTO R66, AND CONTINUE WITH R6 ROUTE 2100M12206YW10047695 - VRYHEID PLAZA TA	IE ROAD	JRN LEFT INTO WEST STREET, CONTINUE WITH THE SAME F	D AND TU	ET, CONTINUE WITH SAME RO.	THE SAME ROAD AND JOIN CHURCH STREET, CON AND TURN LEFT INTO SOUTH STREET, CONTINUE	
DALTON AND RETURN ALONG THE SAME ROUTE. 12.5 2207J52207J500047993 - VRYHEID TO SKHWEBEZI FROM VRYHEID PLAZA TAXI RANK INTO CRESCENT ROAD TURN LEFT INTO R69 CONTINUE WITH THE SAME ROAD THEN TURN RIGHT INTO I THEW TURN RIGHT INTO SKHWEBEZI TAXI RANK DIRECT AND RETURN. 12.6 2100M11000FT10047692 - VRYHEID TO WANDERERS & WOLMARANS (WANDERERS & WOLMARANS) FROM RAILWAY STATION, TURN RIGHT INTO STRETCH CRESCENT, TO CHURCH STREET, INTO RAVA AND TURN RIGHT INTO INTO LAINGS STREET, LEFT INTO JOUBERT STREET, THEN RIGHT AGAIN INTO PIENARA STREET, IN VOLKRUST, THEN CONTINUE WITH R29 PAST STAND PASSING GREYLINGSTAD THEN RIGHT TO R51 PASSING BALFOUR TO JOIN N3 PASSING HEIDELEERG TURN LEFT TO M2 WEST, TURN INTO I STREET, INTO DE VILLIERS, INTO WANDERERS STREET, TAXI RANK IN JOHANNESBURG, AND RETURN USING THE SAME ROUTE 12.7 2207J52202DH0121011 - VRYHEID TO LADYSMITH FROM VRYHEID PLAZA TAXI RANK INTO CHURCH STREET AND JOIN R34 WITH BECOME R33 CONTINUE WITH SAME ROAD PASS DUNDEE JC PASS GLENCOE, CONTINUE WITH THE SAME ROAD AND JOIN N11 AND CONTINUE WITH THE SAME ROAD UNTIL REACHING LADYSMITH TAX AND RETURN USING THE SAME ROUTE 12.8 2207J522100FK10047693 - VRYHEID PLAZA TAXI RANK TO NONGOMA FROM VRYHEID PLAZA TAXI RANK INTO STRETCH CRESCENT ROAD, TURN LEFT INTO R66, CONTINUE WITH THE SAME ROAD, TURN RIGHT R0UTE 12.9 2100M1220EYV10047695 - VRYHEID PLAZA TAXI RANK TO MAHLBASTHINI FROM VRYHEID PLAZA TAXI RANK INTO STRETCH CRESCENT ROAD, TURN LEFT INTO R66 AND CONTINUE WITH THE SAME ROAD CONTINUE WITH THE SAME ROAD CONTINUE WITH THE SAME ROAD TURN LEFT INTO R66 AND CONTINUE W				O DANNY DALTON	2100M12207J500047986 - VRYHEID PLAZA TO DANI	12.4
 FROM VPYHEID PLAZA TAXI RANK INTO CRESCENT ROAD TURN LEFT INTO R69 CONTINUE WITH THE SAME ROAD THEN TURN RIGHT INTO THEN TURN RIGHT INTO SKHWEBEZI TAXI RANK DIRECT AND RETURN. 12.6 2100M11000FT10047692 - VRYHEID TO WANDERERS & WOLMARANS (WANDERERS & WOLMARANS) FROM RAILWAY STATION, TURN RIGHT INTO STRETCH CRESCENT, TO CHURCH STREET, INTO R34 AND TURN RIGHT INTO N11 INTO LAINGS STREET, LEFT INTO JOUBERT STREET, THEN RIGHT TO R1 PASSING BALFOUR TO JOIN N3 PASSING HEIDELBERG TURN LEFT TO WZ WEST, TURN INTO F STREET, INTO N10 JOUNGST STREET, INTO WANDERERS STREET, TAKI RANK IN TO PICAMAR STREET, INTO N10 KWITH R32 PAST STANDE PASSING REULIERS, INTO VULLERS, TURN USING THE SAME ROUTE 12.7 2207J52202DH10121011 - VRYHEID TO LADYSMITH FROM VRYHEID PLAZA TAXI RANK INTO CHURCH STREET AND JOIN R34 WITH BECOME R33 CONTINUE WITH SAME ROAD PASS DUNDEE JC PASS GLENCE, CONTINUE WITH THE SAME ROAD AND JOIN N11 AND CONTINUE WITH THE SAME ROAD DASS DUNDEE JC PASS GLENCE, CONTINUE WITH THE SAME ROAD AND JOIN N11 AND CONTINUE WITH THE SAME ROAD DASS DUNDEE JC PASS GLENCE, CONTINUE WITH THE SAME ROAD, TURN RIGHT TAX AND RETURN USING THE SAME ROATE 12.8 2207J52100FK10047693 - VRYHEID PLAZA TAXI RANK TO NONGOMA FROM VRYHEID PLAZA TAXI RANK INTO STRETCH CRESCENT ROAD, TURN LEFT INTO R66, CONTINUE WITH THE SAME ROAD, TURN RIGHT R16, PASS NGOME POLICE STATION THEN TURN RIGHT INTO R66, PROCEED ALONG R66 INTO NONGOMA TAXI RANK AND RETURN USING THE SAME ROAD CONTINUE WITH R6 TURN SING THE SAME ROAD, TURN RIGHT INTO R66, PROCEED ALONG R66 INTO NONGOMA TAXI RANK AND RETURN USING THE SAME ROAD TURN LEFT INTO R66 AND CONTINUE WITH R6 TURN RIGHT INTO MAHLABATHINI FROM VRYHEID PLAZA TAXI RANK INTO CHURCH STREET, INTO R34 CONTINUE WITH THE SAME ROAD TURN LEFT INTO R66 AND CONTINUE WITH R6 TURN RIGHT INTO LEPLAZA TAXI RANK IN VRYHEID NO STRETCH CRESCENT, TURN LEFT INTO R66 AND CONTINUE WITH R04 TURN MAHLABATHINI THEN PROCEED TO MASHOAN TAXI RANK	TO DANNY	AME ROAD, JOIN R34, CONTINUE WITH THE SAME ROAD, TO	H THE SA			
THEN TURN RIGHT INTO SKHWEBEZI TAXI RANK DIRECT AND RETURN. 12.6 2100M11000FT10047692 - VRYHEID TO WANDERERS & WOLMARANS (WANDERERS & WOLMARANS) FROM RAILWAY STATION, TURN RIGHT INTO STRETCH CRESCENT, TO CHURCH STREET, INTO DATION, TURN RIGHT INTO FIRET, HEN RIGHT AGAIN INTO PIENAAR STREET, IN VOLKRUST, THEN CONTINUE WITH R23 PAST STANDE PASSING GREYLINGSTAD THEN RIGHT TO R51 PASSING BALFOUR TO JOIN A9 PASSING HEIDELBERG TURN LEFT TO M2 WEST, TURN INTO F STREET, INTO DE VILLIERS, INTO WANDERERS STREET, TAXI RANK IN JOHANNESBURG, AND RETURN USING THE SAME ROUTE 12.7 2207J52202DH10121011 - VRYHEID TO LADYSMITH FROM VRYHEID PLAZA TAXI RANK INTO CHURCH STREET AND JOIN R34 WITH BECOME R33 CONTINUE WITH SAME ROAD PASS DUNDEE JC PASS GLENCOE, CONTINUE WITH THE SAME ROAD AND JOIN N11 AND CONTINUE WITH THE SAME ROAD UNTIL REACHING LADYSMITH TAX AND RETURN USING THE SAME ROUTE 12.8 2207J52100FK10047693 - VRYHEID PLAZA TAXI RANK TO NONGOMA FROM VRYHEID PLAZA TAXI, RANK INTO STRETCH CRESCENT ROAD, TURN LEFT INTO R66, CONTINUE WITH THE SAME ROAD, TURN RIGHT R618, PASS NGOME POLICE STATION THEN TURN RIGHT INTO R66, PROCEED ALONG R66 INTO NONGOMA TAXI RANK AND RETURN USING ROUTE 12.9 2100M12206YW10047695 - VRYHEID PLAZA TAXI RANK TO MAHLABATHINI FROM VRYHEID PLAZA TAXI RANK INTO CHURCH STREET, INTO R34 CONTINUE WITH THE SAME ROAD TURN LEFT INTO R66 AND CONTINUE WITH R6 TURN RIGHT INTO MAHLABATHINI THEN PROCEED TO MASHOMA TAXI RANK AND RETURN USING THE SAME ROUTE 12.10 2100M12206YW10047696 - VRYHEID PLAZA TAXI RANK TO EMPANGENI FROM VRYHEID PLAZA TAXI RANK IN VRYHEID INTO STRETCH CRESCENT, TURN LEFT INTO EAST STREET INTO R34 AND CONTINUE WITH TA ROAD, PASS MELLMOTH TURN LEF				/EBEZI	2207J52207J500047993 - VRYHEID TO SKHWEBEZI	12.5
 FROM RAILWAY STATION, TURN RIGHT INTO STRETCH CRESCENT, TO CHURCH STREET, INTO R34 AND TURN RIGHT INTO N11 INTO LAINGS STREET, LEFT INTO JOUBERT STREET, THEN RIGHT AGAIN INTO PIENAAR STREET, IN VOLKRUST, THEN CONTINUE WITH R23 PAST STANDE PASSING GREYLINGSTAD THEN RIGHT TO RST PASSING BALFOUR TO JOIN NO PASSING HEIDELBERG TURN LEFT TO M2 WEST, TURN INTO F STREET, INTO DE VILLIERS, INTO WANDERERS STREET, TAXI RANK IN JOHANNESBURG, AND RETURN USING THE SAME ROUTE 12.7 2207J52202DH10121011 - VRYHEID TO LADYSMITH FROM VRYHEID PLAZA TAXI RANK INTO CHURCH STREET AND JOIN R34 WITH BECOME R33 CONTINUE WITH SAME ROAD PASS DUNDEE JO PASS GLENCOE, CONTINUE WITH THE SAME ROAD AND JOIN N11 AND CONTINUE WITH THE SAME ROAD DASS DUNDEE JO PASS GLENCOE, CONTINUE WITH THE SAME ROAD AND JOIN N11 AND CONTINUE WITH THE SAME ROAD DASS DUNDEE JO PASS GLENCOE, CONTINUE WITH THE SAME ROAD AND JOIN N11 AND CONTINUE WITH THE SAME ROAD, TURN RIGHT RAA AND RETURN USING THE SAME ROAD. 12.8 2207J52100FK10047693 - VRYHEID PLAZA TAXI RANK TO NONGOMA FROM VRYHEID PLAZA TAXI RANK INTO STRETCH CRESCENT ROAD, TURN LEFT INTO R66, CONTINUE WITH THE SAME ROAD, TURN RIGHT R618, PASS NGOME POLICE STATION THEN TURN RIGHT INTO R86, PROCEED ALONG R66 INTO NONGOMA TAXI RANK AND RETURN USING ROUTE 12.9 2100M12206YW10047695 - VRYHEID PLAZA TAXI RANK TO MAHLABATHINI FROM PLAZA TAXI RANK INTO CHURCH STREET, INTO R34 CONTINUE WITH THE SAME ROAD TURN LEFT INTO R66 AND CONTINUE WITH R6 TURN RIGHT INTO MALABATHINI THEN PROCEED TO MASHONA TAXI RANK AND RETURN USING THE SAME ROUTE 12.10 2100M12206YW10047695 - VRYHEID PLAZA TAXI RANK TO EMPANGENI FROM VRYHEID PLAZA TAXI RANK IN VRYHEID INTO STRETCH CRESCENT, TURN LEFT INTO EAST STREET INTO R34 AND CONTINUE WITH R6 TURN RIGHT INTO R44 AND CONTINUE WITH THE SAME ROAD AND TURN RIGHT INTO R34 AND CONTINUE WITH TROADA, PASS MELMOTH JOIN REFT ON KWALINI, CONTINUE THE SAME ROAD AND TURN RIGHT INTO R34 AND CONTINUE WITH TROADA, PASS MELMOTH JOIN	R618			RANK DIRECT AND RETURN.	THEN TURN RIGHT INTO SKHWEBEZI TAXI RANK D	10.0
 FROM VRYHEID PLAZA TAXI RANK INTO CHURCH STREET AND JOIN R34 WITH BECOME R33 CONTINUE WITH SAME ROAD PASS DUNDEE JC PASS GLENCOE, CONTINUE WITH THE SAME ROAD AND JOIN N11 AND CONTINUE WITH THE SAME ROAD UNTIL REACHING LADYSMITH TAX AND RETURN USING THE SAME ROUTE 12.8 2207J52100FK10047693 - VRYHEID PLAZA TAXI RANK TO NONGOMA FROM VRYHEID PLAZA TAXI RANK INTO STRETCH CRESCENT ROAD, TURN LEFT INTO R66, CONTINUE WITH THE SAME ROAD, TURN RIGHT R618, PASS NGOME POLICE STATION THEN TURN RIGHT INTO R66, PROCEED ALONG R66 INTO NONGOMA TAXI RANK AND RETURN USING TROUTE 12.9 2100M12206YW10047695 - VRYHEID PLAZA TAXI RANK TO MAHLABATHINI FROM PLAZA TAXI RANK INTO CHURCH STREET, INTO R34 CONTINUE WITH THE SAME ROAD TURN LEFT INTO R66 AND CONTINUE WITH R6 TURN RIGHT INTO MAHLABATHINI THEN PROCEED TO MASHONA TAXI RANK AND RETURN USING THE SAME ROAD TURN LEFT INTO R66 AND CONTINUE WITH R6 TURN RIGHT INTO MAHLABATHINI THEN PROCEED TO MASHONA TAXI RANK AND RETURN USING THE SAME ROUTE 12.10 2100M121005B10047696 - VRYHEID PLAZA TAXI RANK TO EMPANGENI FROM VRYHEID PLAZA TAXI RANK IN VRYHEID INTO STRETCH CRESCENT, TURN LEFT INTO EAST STREET INTO R34 AND CONTINUE WITH TR ROAD, PASS MELMOTH TURN LEFT INTO NKWALINI, CONTINUE THE SAME ROAD AND TURN RIGHT INTO EMPANGENI TROA SHELMOTH TURN LEFT INTO NKWALINI, CONTINUE THE SAME ROAD AND TURN RIGHT INTO EMPANGENI TAXI RANK AND RETURN RETURN JOURNEY: SAME AS FORWARD JOURNEY. 12.11 2100M12206LS10047697 - VRYHEID PLAZA TAXI RANK TO DURBAN FROM VRYHEID PLAZA TAXI RANK LEFT INTO EAST STREET INTO R34 AND CONTINUE ALONG R34, PASS MELMOTH JOINING R66, PASS ESH PASS GINGINDLOVU TILL JOIN N2 PROCEED ALONG N2, PASS BALLITO THEN CONTINUE ALONG R34, PASS MELMOTH JOINING R66, PASS ESH PASS GINGINDLOVU TILL JOIN N2 PROCEED ALONG N2, PASS BALLITO THEN CONTINUE ALONG R34, PASS MELMOTH JOINING R66, PASS ESH PASS GINGINDLOVU TILL JOIN N2 PROCEED ALONG N2, PASS BALLITO THEN CONTINUE ALONG R34, PASS MELMOTH JOINING R66, PASS ESH P	ERTON,	TREET, INTO R34 AND TURN RIGHT INTO N11 INTO LAINGSNI , IN VOLKRUST, THEN CONTINUE WITH R23 PAST STANDER SING HEIDELBERG TURN LEFT TO M2 WEST,TURN INTO RIS	URCH ST STREET N N3 PAS	O STRETCH CRESCENT, TO C EN RIGHT AGAIN INTO PIENAA R51 PASSING BALFOUR TO JC ERS STREET,TAXI RANK IN JC	FROM RAILWAY STATION, TURN RIGHT INTO STRE STREET, LEFT INTO JOUBERT STREET, THEN RIGH PASSING GREYLINGSTAD THEN RIGHT TO R51 PA STREET, INTO DE VILLIERS, INTO WANDERERS ST	12.0
 AND RETURN USING THE SAME ROUTE 12.8 2207J52100FK10047693 - VRYHEID PLAZA TAXI RANK TO NONGOMA FROM VRYHEID PLAZA TAXI RANK INTO STRETCH CRESCENT ROAD, TURN LEFT INTO R66, CONTINUE WITH THE SAME ROAD, TURN RIGHT R618, PASS NGOME POLICE STATION THEN TURN RIGHT INTO R66, PROCEED ALONG R66 INTO NONGOMA TAXI RANK AND RETURN USING 'ROUTE 12.9 2100M12206YW10047695 - VRYHEID PLAZA TAXI RANK TO MAHLABATHINI FROM PLAZA TAXI RANK INTO CHURCH STREET, INTO R34 CONTINUE WITH THE SAME ROAD TURN LEFT INTO R66 AND CONTINUE WITH R6 TURN RIGHT INTO MAHLABATHINI THEN PROCEED TO MASHONA TAXI RANK AND RETURN USING THE SAME ROUTE 12.10 2100M121005B10047696 - VRYHEID PLAZA TAXI RANK TO EMPANGENI FROM VRYHEID PLAZA TAXI RANK IN VRYHEID INTO STRETCH CRESCENT, TURN LEFT INTO EAST STREET INTO R34 AND CONTINUE WITH TR ROAD, PASS MELMOTH TURN LEFT TO NKWALINI, CONTINUE THE SAME ROAD AND TURN RIGHT INTO EMPANGENI TAXI RANK AND RETURN ADD RETURN AND DOWNEY'. 12.11 2100M12206LS10047697 - VRYHEID PLAZA TAXI RANK TO DURBAN FROM VRYHEID PLAZA TAXI RANK LEFT INTO EAST STREET INTO R34 AND CONTINUE THE SAME ROAD AND TURN RIGHT INTO EMPANGENI TAXI RANK AND RETURN ADD RETURN JOURNEY'. SAME AS FORWARD JOURNEY'. 12.11 2100M12206LS10047697 - VRYHEID PLAZA TAXI RANK TO DURBAN FROM VRYHEID PLAZA TAXI RANK LEFT INTO EAST STREET INTO R34 AND CONTINUE ALONG R34, PASS MELMOTH JOINING R66, PASS ESH PASS GINGINDLOVU TILL JOIN N2 PROCEED ALONG N2, PASS BALINTO THEN CONTINUE ALONG R34, PASS MELMOTH JOINING R66, PASS ESH PASS GINGINDLOVU TILL JOIN N2 PROCEED ALONG N2, PASS BALINTO THEN CONTINUE ALONG R34, PASS MELMOTH JOINING R66, PASS ESH PASS GINGINDLOVU TILL JOIN N2 PROCEED ALONG N2, PASS BALINTO THEN CONTINUE ALONG R34, PASS MELMOTH JOINING R66, PASS ESH PASS GINGINDLOVU TILL JOIN N2 PROCEED ALONG N2, PASS BALINTO THEN CONTINUE ALONG R34, PASS MELMOTH JOINING R66, PASS ESH PASS GINGINDLOVU TILL JOIN N2 PROCEED ALONG N2, PASS BALINTO THEN CONTINUE ALONG R14 COAST				URCH STREET AND JOIN R34	FROM VRYHEID PLAZA TAXI RANK INTO CHURCH S	12.7
 FROM VRYHEID PLAZA TAXI RANK INTO STRETCH CRESCENT ROAD, TURN LEFT INTO R66, CONTINUE WITH THE SAME ROAD, TURN RIGHT R618, PASS NGOME POLICE STATION THEN TURN RIGHT INTO R66, PROCEED ALONG R66 INTO NONGOMA TAXI RANK AND RETURN USING ROUTE 12.9 2100M12206YW10047695 - VRYHEID PLAZA TAXI RANK TO MAHLABATHINI FROM PLAZA TAXI RANK INTO CHURCH STREET, INTO R34 CONTINUE WITH THE SAME ROAD TURN LEFT INTO R66 AND CONTINUE WITH R6 TURN RIGHT INTO MAHLABATHINI THEN PROCEED TO MASHONA TAXI RANK AND RETURN USING THE SAME ROUTE 12.10 2100M121005B10047696 - VRYHEID PLAZA TAXI RANK TO EMPANGENI FROM VRYHEID PLAZA TAXI RANK IN VRYHEID INTO STRETCH CRESCENT, TURN LEFT INTO EAST STREET INTO R34 AND CONTINUE WITH TH R0AD, PASS MELMOTH TURN LEFT TO NKWALINI, CONTINUE THE SAME ROAD AND TURN RIGHT INTO EMPANGENI TAXI RANK AND RETURN JOURNEY: SAME AS FORWARD JOURNEY. 12.11 2100M12206LS10047697 - VRYHEID PLAZA TAXI RANK TO DURBAN FROM VRYHEID PLAZA TAXI RANK LEFT INTO EAST STREET INTO R34 AND CONTINUE ALONG R34, PASS MELMOTH JOINING R66, PASS ESH PASS GINGINDLOVU TILL JOIN N2 PROCEED ALONG N2, PASS BALLITO THEN CONTINUE ALONG R34, PASS MELMOTH JOINING R66, PASS ESH PASS GINGINDLOVU TILL JOIN N2 PROCEED ALONG N2, PASS BALLITO THEN CONTINUE ALONG R34, PASS MELMOTH JOINING R66, PASS ESH PASS GINGINDLOVU TILL JOIN N2 PROCEED ALONG N2, PASS BALLITO THEN CONTINUE ALONG R34, PASS MELMOTH JOINING R66, PASS ESH PASS GINGINDLOVU TILL JOIN N2 PROCEED ALONG N2, PASS BALLITO THEN CONTINUE ALONG R34, PASS MELMOTH JOINING R66, PASS ESH PASS GINGINDLOVU TILL JOIN N2 PROCEED ALONG N2, PASS BALLITO THEN CONTINUE ALONG R34, PASS MELMOTH JOINING R66, PASS ESH PASS GINGINDLOVU TILL JOIN N2 PROCEED ALONG N2, PASS BALLITO THEN CONTINUE ALONG R34, PASS MELMOTH JOINING R66, PASS ESH PASS GINGINDLOVU TILL JOIN N2 PROCEED ALONG N2, PASS BALLITO THEN CONTINUE ALONG R34, PASS MELMOTH JOINING R66, PASS ESH PASS GINGINDLOVU TILL JOIN N2 PROCEED ALONG N3, PASH AND RETURN. RETUR						12.0
 12.9 2100M12206YW10047695 - VRYHEID PLAZA TAXI RANK TO MAHLABATHINI FROM PLAZA TAXI RANK INTO CHURCH STREET, INTO R34 CONTINUE WITH THE SAME ROAD TURN LEFT INTO R66 AND CONTINUE WITH R6 TURN RIGHT INTO MAHLABATHINI THEN PROCEED TO MASHONA TAXI RANK AND RETURN USING THE SAME ROUTE 12.10 2100M121005B10047696 - VRYHEID PLAZA TAXI RANK TO EMPANGENI FROM VRYHEID PLAZA TAXI RANK IN VRYHEID INTO STRETCH CRESCENT, TURN LEFT INTO EAST STREET INTO R34 AND CONTINUE WITH T ROAD, PASS MELMOTH TURN LEFT TO NKWALINI, CONTINUE THE SAME ROAD AND TURN RIGHT INTO EMPANGENI TAXI RANK AND RETURN RETURN JOURNEY: SAME AS FORWARD JOURNEY. 12.11 2100M12206LS10047697 - VRYHEID PLAZA TAXI RANK TO DURBAN FROM VRYHEID PLAZA TAXI RANK LEFT INTO EAST STREET INTO R34 AND CONTINUE ALONG R34, PASS MELMOTH JOINING R66, PASS ESH PASS GINGINDLOVU TILL JOIN N2 PROCEED ALONG N2, PASS BALLITO THEN CONTINUE ALONG R34, PASS MELMOTH JOINING R66, PASS ESH PASS GINGINDLOVU TILL JOIN N2 PROCEED ALONG N2, PASS BALLITO THEN CONTINUE ALONG RHE COAST THEN TURN LEFT INTO UMGEN AND TURN RIGHT INTO LEOPARD STREET THEN JOIN BEREA ROAD, CONTINUE INTO NEW MARKET TURN INTO OLD FORT ROAD THEN TURN INTO UMGENI ROAD AGAIN INTO NEW DURBAN STATION TAXI RANK AND RETURN. RETURN JOURNEY: SAME AS FORWARD JOURNEY 12.12 2100M12100HB10047698 - VRYHEID PLAZA TO PONGOLA 				RETCH CRESCENT ROAD, TU	FROM VRYHEID PLAZA TAXI RANK INTO STRETCH R618, PASS NGOME POLICE STATION THEN TURN	12.0
FROM PLAZA TAXI RANK INTO CHURCH STREET, INTO R34 CONTINUE WITH THE SAME ROAD TURN LEFT INTO R66 AND CONTINUE WITH R6 TURN RIGHT INTO MAHLABATHINI THEN PROCEED TO MASHONA TAXI RANK AND RETURN USING THE SAME ROUTE 12.10 2100M121005B10047696 - VRYHEID PLAZA TAXI RANK TO EMPANGENI FROM VRYHEID PLAZA TAXI RANK IN VRYHEID INTO STRETCH CRESCENT, TURN LEFT INTO EAST STREET INTO R34 AND CONTINUE WITH T ROAD, PASS MELMOTH TURN LEFT TO NKWALINI, CONTINUE THE SAME ROAD AND TURN RIGHT INTO EMPANGENI TAXI RANK AND RETURN RETURN JOURNEY: SAME AS FORWARD JOURNEY. 12.11 2100M12206LS10047697 - VRYHEID PLAZA TAXI RANK TO DURBAN FROM VRYHEID PLAZA TAXI RANK LEFT INTO EAST STREET INTO R34 AND CONTINUE ALONG R34, PASS MELMOTH JOINING R66, PASS ESH PASS GINGINDLOVU TILL JOIN N2 PROCEED ALONG N2, PASS BALLITO THEN CONTINUE ALONG R34, PASS MELMOTH JOINING R66, PASS ESH PASS GINGINDLOVU TILL JOIN N2 PROCEED ALONG N2, PASS BALLITO THEN CONTINUE ALONG R34, PASS MELMOTH JOINING R66, PASS ESH PASS GINGINDLOVU TILL JOIN N2 PROCEED ALONG N2, PASS BALLITO THEN CONTINUE ALONG R34, PASS MELMOTH JOINING R66, PASS ESH PASS GINGINDLOVU TILL JOIN N2 PROCEED ALONG N2, PASS BALLITO THEN CONTINUE ALONG R34, PASS MELMOTH JOINING R66, PASS ESH PASS GINGINDLOVU TILL JOIN N2 PROCEED ALONG N2, PASS BALLITO THEN CONTINUE ALONG R34, PASS MELMOTH JOINING R66, PASS ESH PASS GINGINDLOVU TILL JOIN N2 PROCEED ALONG N2, PASS BALINOT THEN CONTINUE ALONG THE COAST THEN TURN LEFT INTO UMGEN AND TURN RIGHT INTO LEOPARD STREET THEN JOIN BEREA ROAD, CONTINUE ALONG R84, PASS MELMOTH JOIN DER THEN TURN INTO UMGENI ROAD AGAIN INTO NEW DURBAN STATION TAXI RANK AND RETURN. RETURN JOURNEY: SAME AS FORWARD JOURNEY 12.12 2100M12100HB10047698 - VRYHEID PLAZA TO PONGOLA				TAXI RANK TO MAHLABATHIN		12.9
 FROM VRYHEID PLAZA TAXI RANK IN VRYHEID INTO STRETCH CRESCENT, TURN LEFT INTO EAST STREET INTO R34 AND CONTINUE WITH T ROAD, PASS MELMOTH TURN LEFT TO NKWALINI, CONTINUE THE SAME ROAD AND TURN RIGHT INTO EMPANGENI TAXI RANK AND RETURN RETURN JOURNEY: SAME AS FORWARD JOURNEY. 12.11 2100M12206LS10047697 - VRYHEID PLAZA TAXI RANK TO DURBAN FROM VRYHEID PLAZA TAXI RANK LEFT INTO EAST STREET INTO R34 AND CONTINUE ALONG R34, PASS MELMOTH JOINING R66, PASS ESH PASS GINGINDLOVU TILL JOIN N2 PROCEED ALONG N2, PASS BALLITO THEN CONTINUE ALONG R34, PASS MELMOTH JOINING R66, PASS ESH PASS GINGINDLOVU TILL JOIN N2 PROCEED ALONG N2, PASS BALLITO THEN CONTINUE ALONG THE COAST THEN TURN LEFT INTO UMGEN AND TURN RIGHT INTO LEOPARD STREET THEN JOIN BEREA ROAD, CONTINUE ALONG THE COAST THEN TURN LEFT INTO UMGEN INTO UMGENI ROAD AGAIN INTO NEW DURBAN STATION TAXI RANK AND RETURN. RETURN JOURNEY: SAME AS FORWARD JOURNEY 12.12 2100M12100HB10047698 - VRYHEID PLAZA TO PONGOLA 	6, THEN			REET, INTO R34 CONTINUE W	FROM PLAZA TAXI RANK INTO CHURCH STREET, II	
ROAD, PASS MELMOTH TURN LEFT TO NKWALINI, CONTINUE THE SAME ROAD AND TURN RIGHT INTO EMPANGENI TAXI RANK AND RETURN RETURN JOURNEY: SAME AS FORWARD JOURNEY. 12.11 2100M12206LS10047697 - VRYHEID PLAZA TAXI RANK TO DURBAN FROM VRYHEID PLAZA TAXI RANK LEFT INTO EAST STREET INTO R34 AND CONTINUE ALONG R34, PASS MELMOTH JOINING R66, PASS ESH PASS GINGINDLOVU TILL JOIN X2 PROCEED ALONG N2, PASS BALLITO THEN CONTINUE ALONG THE COAST THEN TURN LEFT INTO UMGEN AND TURN RIGHT INTO LEOPARD STREET THEN JOIN BEREA ROAD, CONTINUE INTO NEW MARKET TURN INTO OLD FORT ROAD THEN TURN INTO UMGENI ROAD AGAIN INTO NEW DURBAN STATION TAXI RANK AND RETURN. T2.12 2100M12100HB10047698 - VRYHEID PLAZA TO PONGOLA				AXI RANK TO EMPANGENI	2100M121005B10047696 - VRYHEID PLAZA TAXI RA	12.10
FROM VRYHEID PLAZA TAXI RANK LEFT INTO EAST STREET INTO R34 AND CONTINUE ALONG R34, PASS MELMOTH JOINING R66, PASS ESH PASS GINGINDLOVU TILL JOIN N2 PROCEED ALONG N2, PASS BALLITO THEN CONTINUE ALONG THE COAST THEN TURN LEFT INTO UMGEN AND TURN RIGHT INTO LEOPARD STREET THEN JOIN BEREA ROAD, CONTINUE INTO NEW MARKET TURN INTO OLD FORT ROAD THEN TURN INTO UMGENI ROAD AGAIN INTO NEW DURBAN STATION TAXI RANK AND RETURN. RETURN JOURNEY: SAME AS FORWARD JOURNEY 12.12 2100M12100HB10047698 - VRYHEID PLAZA TO PONGOLA				VALINI, CONTINUE THE SAME	ROAD, PASS MELMOTH TURN LEFT TO NKWALINI,	
PASS GINGINDLOVU TILL JOIN N2 PROCEED ALONG N2, PASS BALLITO THEN CONTINUE ALONG THE COAST THEN TURN LEFT INTO UMGEN AND TURN RIGHT INTO LEOPARD STREET THEN JOIN BEREA ROAD, CONTINUE INTO NEW MARKET TURN INTO OLD FORT ROAD THEN TURN INTO UMGENI ROAD AGAIN INTO NEW DURBAN STATION TAXI RANK AND RETURN. RETURN JOURNEY: SAME AS FORWARD JOURNEY 12.12 2100M12100HB10047698 - VRYHEID PLAZA TO PONGOLA				AXI RANK TO DURBAN	2100M12206LS10047697 - VRYHEID PLAZA TAXI RA	12.11
	II ROAD	TINUE ALONG THE COAST THEN TURN LEFT INTO UMGENI R TO NEW MARKET TURN INTO OLD FORT ROAD THEN TURN L	EN CONT	D ALONG N2, PASS BALLITO T THEN JOIN BEREA ROAD, CON BAN STATION TAXI RANK ANE JURNEY	PASS GINGINDLOVU TILL JOIN N2 PROCEED ALON AND TURN RIGHT INTO LEOPARD STREET THEN J INTO UMGENI ROAD AGAIN INTO NEW DURBAN ST RETURN JOURNEY: SAME AS FORWARD JOURNEY	
FROM VRYHEID PLAZA TAXI RANK INTO STRETCH CRESCENT, TURN LEFT INTO R69, CONTINUE ALONG R69, PASS LOUWSBURG, CONTINUE R69 THEN TURN LEFT INTO N2 AND PROCEED UNTIL REACHING PONGOLA TAXI RANK, AND RETURN.	E ALONG			RETCH CRESCENT, TURN LEF	FROM VRYHEID PLAZA TAXI RANK INTO STRETCH	12.12
RETURN JOURNEY: SAME AS FORWARD.					RETURN JOURNEY: SAME AS FORWARD.	

		transport	GAZETTE
		Department:	LGKZNG20-2024-AUG
		Transport	BEGION: ALL
	SISTERING SISTE	Province of KwaZulu-Natal	REGION: ALL
12.13	2100M12207J810	0047699 - VRYHEID PLAZA TO PAULPIETTERSE	BURG.
		PLAZA TAXI RANK INTO STRETCH CRESCENT IT INTO PAULPIETTERSBURG TAXI RANK.	ROAD, TURN LEFT INTO R69, TURN LEFT INTO P34/4, CONTINUE WITH THE SAME ROAD
	RETURN.		
	TURN RIGHT IN	PLAZA TAXI RANK, INTO CHURCH STREET, TU TO PAULPIETTERSBURG TAXI RANK AND RET IEY: SAME AS FORWARD JOURNEY.	JRN RIGHT INTO EMMET STREET, JOIN R33, CONTINUE WITH THE SAME ROAD AND URN.
12.14	2100M121004P1	0047700 - VRYHEID PLAZA TAXI RANK TO DUN	NDEE.
		PLAZA TAXI RANK, TURN RIGHT INTO CHURC RN RIGHT INTO DUNDEE TAXI RANK AND RET	H STREET, CONTINUE ALONG CHURCH STREET, JOIN R34 BECOMING R33, INTO AND URN.
	RETURN JOURN	EY: SAME AS FORWARD JOURNEY.	
12.15	2207J52100M100	0047988 - VRYHEID PLAZA TO HLOBANE.	
	FROM VRYHEID TAXI RANK.	PLAZA TAXI RANK INTO STRETCH CRESCENT	ROAD, TURN LEFT INTO R69 AND TURN RIGHT INTO P49 AND PROCEED TO HLOBANE
12.16	2207J52207GY10	0121010 - VRYHEID TO NQUTHU.	
		TAXI RANK INTO CHURCH STREET AND JOIN WITH THE SAME ROAD AND TURN LEFT INTO	R34,CONTINUE WITH THE SAME ROAD AND TURN LEFT AT BLOOD RIVER INTO NQUTHU TAXI RANK.
	RETURN JOURN	EY: SAME AS FORWARD JOURNEY.	
	TURN RIGHT IN		EN TURN LEFT INTO EAST STREET AND JOIN R34 CONTINUE WITH THE SAME ROAD AND TO EMONDLO AND CONTINUE PASS MONDLO AND TURN LEFT INTO P54 CONTINUE WITH
	RETURN JOURN	EY SAME AS FORWARD JOURNEY.	
12.17	2207J52207EP10	0121012 - VRYHEID TO NKANDLA.	
	BLOODRIVER,C		D JOIN R34,CONTINUE WITH THE SAME ROAD AND TURN LEFT INTO P54 AT IU CONTINUE WITH THE SAME ROAD AND TURN RIGHT INTO FORT LUWIS,CONTINUE
	RETURN JOURN	EY: SAME AS FORWARD JOURNEY.	
12.18	2100M12100F51	0047694 - VRYHEID PLAZA TAXI RANK TO NEW	/CASTLE.
		TAXI RANK INTO CHURCH STREET, INTO R33 NING ALLEN STREET, PROCEED INTO NEWCA	TURN RIGHT AT BLOOD RIVER, PASS UTRCHT, THEN TURN LEFT INTO R23 THEN TURN STLE TAXI RANK AND RETURN.
	RETURN JOURN	EY: SAME AS FORWARD JOURNEY.	

	transport Department: Transport Province of KwaZulu-Natal		GAZETTE LGKZNG20-2024-AUG REGION: ALL	
1)	Application Number: APP0181171	2)	Gazette Number: LGKZNG20-2024-AUG	
3)	Applicant: HIS MTOLO ID NO. 6501185262087 Association: IMBALI 18,BB,& 14 TAXI ASSOCIATION	4)	Applicant Address: P.O.BOX 3175 PIETERMARITZBURG KWAZULU-NATAL	
5)	Existing Licence Holder: NOT APPLICABLE ID NO. NOT APPLICABLE	6)	3200 Existing Licence Holder Address: NOT APPLICABLE	
7)	Type of application: NEW OPERATING LICENCE	8)	Operating Licence Number: LGKZN0403000053	
9)	Vehicle Type: MINIBUS	10)	1 X 15 (SEATED) + 0 (STANDING)	
11)	Region: UMGUNGUNDLOVU			
	22069J238QHB00049432 - IMBALI UNIT BB TO SLATTER STREET PMB FROM TAXI RANK AT UNIT BB ALONG N1 ROAD, INTO N10 ROAD, INTO WILLOWFONTEIN ROAD, INTO FJ SITHOLE ROAD, LEFT INTO SUTHERLAND ROAD, RIGHT INTO EDENDALE ROAD, RIGHT INTO LONGMARKET STREET, (JABU NDLOVU STREET), LEFT INTO RETIEF STREET, LEFT INTO PIETERMARITZ STREET TO DESTINATION AT SLATTER STREET TAXI RANK PIETERMARITZBURG. RETURN. FROM SLATTER STREET TAXI RANK INTO PIETERMARITZ STREET TO WEST STREET TAXI RANK, RIGHT INTO LOOP STREET, INTO EDENDALE ROAD, LEFT INTO SUTHERLAND, RIGHT INTO FJ SITHOLE INTO WILLOWFONTEIN ROAD TO N10 INTO TAXI RANK AT UNIT BB. RESTRICTION NO PICKING UP AND DROPPING OFF ON ROUTE BETWEEN UNIT BB AND RANK IN PIETERMARITZBURG CENTRAL.			
12.2	 22069J238QHB00049433 - IMBALI UNIT 18 TO SLATTER STREET PMB FROM RANK AT IMBALI UNIT 18 ALONG ROAD T3 INTO WILLOWFONTEIN ROAD FROM HERE SAME ROUTE AS ROUTE 1: FROM TAXI RANK AT UNIT BB ALONG N1 ROAD, INTO N10 ROAD, INTO WILLOWFONTEIN ROAD,INTO FJ SITHOLE ROAD, LEFT INTO SUTHERLAND ROAD, RIGHT INTO EDENDALE ROAD, RIGHT INTO LONGMARKET STREET, (JABU NDLOVU STREET), LEFT INTO RETIEF STREET, LEFT INTO PIETERMARITZ STREET TO SLATTER STREET RANK PIETERMARITZBURG. RETURN FROM SLATTER STREET RANK INTO PIETERMARITZ STREET TO WEST STREET RANK, INTO WEST STREET, RIGHT INTO LOOP STREET, INTO EDENDALE ROAD LEFT INTO SUTHERLAND, RIGHT INTO FJ SITHOLE INTO WILLOWFONTEIN ROAD INTO T3 TO RANK IN UNIT 18 RESTRICTION SAME RESTRICTION AS IN ROUTE 1. 			

	transport Department: Transport Province of KwaZulu-Natal		GAZETTE LGKZNG20-2024-AUG REGION: ALL	
1)	Application Number: APP0181175	2)	Gazette Number: LGKZNG20-2024-AUG	
3)	Applicant: HIS MTOLO ID NO. 6501185262087 Association: IMBALI 18,BB,& 14 TAXI ASSOCIATION	4)	Applicant Address: P.O.BOX 3175 PIETERMARITZBURG KWAZULU-NATAL	
5)	Existing Licence Holder: NOT APPLICABLE ID NO. NOT APPLICABLE	6)	3200 Existing Licence Holder Address: NOT APPLICABLE	
7)	Type of application: NEW OPERATING LICENCE	8)	Operating Licence Number: LGKZN0403002185	
9)	Vehicle Type: MINIBUS	10)	1 X 15 (SEATED) + 0 (STANDING)	
11)	Region: UMGUNGUNDLOVU			
	Image: 22069J238QHB00049432 - IMBALI UNIT BB TO SLATTER STREET PMB FROM TAXI RANK AT UNIT BB ALONG N1 ROAD, INTO N10 ROAD, INTO WILLOWFONTEIN ROAD, INTO FJ SITHOLE ROAD, LEFT INTO SUTHERLAND ROAD, RIGHT INTO EDENDALE ROAD, RIGHT INTO LONGMARKET STREET, (JABU NDLOVU STREET), LEFT INTO RETIEF STREET, LEFT INTO PIETERMARITZ STREET TO DESTINATION AT SLATTER STREET TAXI RANK PIETERMARITZBURG. RETURN. FROM SLATTER STREET TAXI RANK INTO PIETERMARITZ STREET TO WEST STREET TAXI RANK, RIGHT INTO LOOP STREET, INTO EDENDALE ROAD, LEFT INTO FJ SITHOLE INTO FJ SITHOLE INTO WILLOWFONTEIN ROAD TO N10 INTO TAXI RANK AT UNIT BB. RESTRICTION NO PICKING UP AND DROPPING OFF ON ROUTE BETWEEN UNIT BB AND RANK IN PIETERMARITZBURG CENTRAL.			
12.2	 2 22069J238QHB00049433 - IMBALI UNIT 18 TO SLATTER STREET PMB FROM RANK AT IMBALI UNIT 18 ALONG ROAD T3 INTO WILLOWFONTEIN ROAD FROM HERE SAME ROUTE AS ROUTE 1: FROM TAXI RANK AT UNIT BB ALONG N1 ROAD, INTO N10 ROAD, INTO WILLOWFONTEIN ROAD,INTO FJ SITHOLE ROAD, LEFT INTO SUTHERLAND ROAD, RIGHT INTO EDENDALE ROAD, RIGHT INTO LONGMARKET STREET, (JABU NDLOVU STREET), LEFT INTO RETIEF STREET, LEFT INTO PIETERMARITZ STREET TO SLATTER STREET RANK PIETERMARITZBURG. RETURN FROM SLATTER STREET RANK INTO PIETERMARITZ STREET TO WEST STREET RANK, INTO WEST STREET, RIGHT INTO LOOP STREET, INTO EDENDALE ROAD LEFT INTO SUTHERLAND, RIGHT INTO FJ SITHOLE INTO WILLOWFONTEIN ROAD INTO T3 TO RANK IN UNIT 18 RESTRICTION SAME RESTRICTION AS IN ROUTE 1. 			

		transport Department: Transport Province of KwaZulu-Natal		GAZETTE LGKZNG20-2024-AUG REGION: ALL
1)	Application Nun	nber: APP0181186	2)	Gazette Number: LGKZNG20-2024-AUG
3)	Applicant: IM MI ID NO. 79030754 Association: HL		4)	Applicant Address: P.O BOX 1767 EMONDLO 3105
5)	Existing Licence ID NO. 57020656	e Holder: NJ MHLUNGU 517082	6)	Existing Licence Holder Address: P.O BOX 1337 EMONDLO 3105
7)	Type of applicat	tion: NORMAL TRANSFER	8)	Operating Licence Number: LGKZN0803001687
9)	Vehicle Type: M	INIBUS	10)	1 X 14 (SEATED) + 0 (STANDING)
11)	Region: ZULULA	AND		
12.1	FROM MVUHYAI REACH EMONDI INTO CHURCH S	LO, AT THE FOUR WAY STOP, TURN RIGHT AT GOE STREET, AND PROCEED INTO THE VRYHEID PLAZA	BINSIMBI ROAD, T	ET P258 WHICH IS MONDLO, NQUTU ROAD, TURN RIGHT UNTIL YOU URN LEFT R14 TO VRYHEID INTO VRYHEID ROAD, INTO R34, TURN UP AND RETURN,
12.2	2207XJ2206LS10	0054644 - MVUNYANE TO DURBAN		
	VRYHEID INTO F R23 INTO STAN	R34 AND PASS MELMOTH, TURN RIGHT INTO R34, F	PASS MELMOTH II RAMP BALLITO, I	258 AND PASS MONDLO, TURN RIGHT INTO R14 AND PASS NTO R32 AND PASS ESHOWE INTO R20, PASS GINGINDLOVU INTO NTO UMGENI ROAD, PASS DURBAN STATION INTO SOLDIERS WAY, IN ALONG THE SAME ROUTE.
12.3	2207XJ2207BP10	0054641 - MVUNYANE TO DUNDEE		
	PASS GRACE IN			258, TURN RIGHT MONDLO, AND PROCEED AND PASS NKANDE EE TAXI RANK AND PROCEED TO, TURN TO THE RANK, OFF LOAD
12.4	AND PICK UP AND HE FURN ALONG THE SAME HOUTE KZPRERC2728675 - MVUNYANE TO GERMISTON FROM MNVUNYANE TAXI RANK JOIN P199 BECOMING P258 PROCEED AND TURN RIGHT TO JOIN BLOODRIVER ROAD, CROSS R33 AND JOIN R34 PASS UTRECHT, TURN RIGHT TO N11 PROCEED PASS VOLKSRUST USING R23 CONTINUE PASS STANDERTON PASS BALFOUR TURN RIGHT TO JOIN N3 IN HEIDELBERG PROCEED ON N3 PASS VOSLOORUS PROCEED AND TAKE REFINERY ROAD OFFRAMP JOIN ALBANY ROAD, TURN LEFT TO JOIN JACK STREET AND PROCEED STRAIGHT TO RAILWAY STREET. DROP PASSENGERS, PICK PASSENGERS AND RETURN TO MVUNYANE TAXI RANK.			

		transport Department: Transport Province of KwaZulu-Natal		GAZETTE LGKZNG20-2024-AUG REGION: ALL	
1)	Application Nun	nber: APP0181189	2)	Gazette Number: LGKZNG20-2024-AUG	
3)	Applicant: MS B ID NO. 86052657 Association: HL		4)	Applicant Address: P.O.BOX 1465 EMONDLO 3105	
5)	Existing Licence ID NO. 79121261	e Holder: MP NGEMA 86088	6)	Existing Licence Holder Address: P O BOX 2570 EMONDLO, VRYHEID	
				3105	
7)	Type of applicat	ion: NORMAL TRANSFER	8)	Operating Licence Number: LGKZN0803001216	
9)	Vehicle Type: M	INIBUS	10)	1 X 15 (SEATED) + 0 (STANDING)	
11)	Region: ZULULA	AND			
12.2	REACH EMONDI		BINSIMBI ROAD, TU	T P258 WHICH IS MONDLO, NQUTU ROAD, TURN RIGHT UNTIL YOU JRN LEFT R14 TO VRYHEID INTO VRYHEID ROAD, INTO R34, TURN UP AND RETURN,	
		NE TAXI RANK JOIN P199, AT THE INTERSECTION, PICK UP PASSENGERS AND RETURN ALONG THE		P258 INTO R9, TURN LEFT AND PROCEED TO NQUTU TAXI RANK,	
12.3	FROM MVUNYAI TAKE R34, PASS STANDERTON, 1	UTRECHT, UNTIL YOU REACH N11, TURN RIGHT	TO VOLKSRUST, U TURN TO VOSLOOF	NQUTU, BLOODRIVER ROAD, TURN RIGHT AND PASS BLOODRIVER SING R23, CONTINUE ON P4/6, THAT BECOMES P4/5, CONTINUE RUS TAXI RANK, OFF LOAD PASSENGERS AND PROCEED ALONG TURN ALONG THE SAME ROUTE.	
12.4	4 2207XJ2206LS10054644 - MVUNYANE TO DURBAN FROM MNUVYANE TAXI RANK, JOIN P199 AT THE STOP SIGN, TURN RIGHT USING P258 AND PASS MONDLO, TURN RIGHT INTO R14 AND PASS VRYHEID INTO R34 AND PASS MELMOTH, TURN RIGHT INTO R34, PASS MELMOTH INTO R32 AND PASS ESHOWE INTO R20, PASS GINGINDLOVU INTO R23 INTO STANGER AND PASS INTO R15 INTO FREEWAY R28, OFF RAMP BALLITO, INTO UMGENI ROAD, PASS DURBAN STATION INTO SOLDIERS WAY, PROCEED TO BEREA MARKET AND INTO UNIVERSITY PARK TAXI RANK AND RETURN ALONG THE SAME ROUTE.				
12.5	FROM MVUNYAI R34, AND PASS		ROAD, TURN LEFT	HE INTERSECTION OF NQUTU TO BLOOD RIVER, PROCEED ALONG INTO N11 TURN LEFT SHORTLY AND TURN RIGHT INTO R84 INTO IME ROUTE.	
12.6	FROM MVUNYAI PASS GRACE IN			258, TURN RIGHT MONDLO, AND PROCEED AND PASS NKANDE EE TAXI RANK AND PROCEED TO, TURN TO THE RANK, OFF LOAD	

		transport Department: Transport Province of KwaZulu-Natal		GAZETTE LGKZNG20-2024-AUG REGION: ALL
1)	Application Nur	nber: APP0181190	2)	Gazette Number: LGKZNG20-2024-AUG
3)	Applicant: C MA ID NO. 92011009 Association: ES		4)	Applicant Address: P.O.BOX 793 ESTCOURT 3310
5)	Existing Licence ID NO. NOT APP	e Holder: NOT APPLICABLE PLICABLE	6)	Existing Licence Holder Address: NOT APPLICABLE
7)	Type of applicat	tion: NEW OPERATING LICENCE	8)	Operating Licence Number: NOTAVAILABLE
ý 9)	Vehicle Type: M	INIBUS	10)	1 X 15 (SEATED) + 0 (STANDING)
11)	Region: UTHUK	ELA		
12.1	2202EK2202EN0	0050211 - WEMBEZI TO ESCOURT		
	Q. DEPO, FIVE F OFFLOADING TI STREET INTO T. ALTERNATIVE F FROM P29 NTAE	ROOM, NKWEZELA, TURN LEFT TO LOCKSLOY, NEWLA JRN RIGHT INTO P29 NTABAMHLOPHE ROAD INTO MA AXI RANK, OFFLOADING AND LOADING AND RETURN / ROUTE BAMHLOPHE ROAD, INTO HARRY MILLER ROAD, SUBV	NDS, LOADING RTIN ROAD, H ALONG THE FC VAY ROAD, ALE	BERT STREET, PHILLIP STREET, AND TURN RIGHT INTO
	ALEXANDRA ST	REET INTO TAXI RANK. OFFLOADING, LOADING AND F	RETURN THE F	ORWARD ROUTE IN REVERSE.
	SETTING DOWN	AND PICKING UP PASSENGERS:		
	2. NARROWTEX		NDRA STREET	INTO TAXI RANK.
12.2	2202EN2202DR1	0050199 - HLATHIKHULU TO MOOI RIVER		
	ROUTE IN REVE	RSE.		1001 RIVER TAXI RANK AND RETURN ALONG THE FORWARD
12.3	PASSENGERS E			N THE PROVINCE KZN ONLY. NO PICKING OR SETTING DOWN OF
12.4	FROM APPROVU ALEXANDRA ST RESTRICTION N ALTERNATIVE F FROM APPROVU APPROVED TAX SETTING DOWN 1. BACON FACT 2. NARROWTEX 3. MASONITE IN 4. MASONITE IN	REET TO APPROVED TAXI RANK IN ALEXANDRA STRE IUMBER 5, PICKING UP AND SETTING DOWN ENROUTI OUTE. 50 TAXI RANK IN FRERE, TURN RIGHT INTO R103, INT I RANK IN ALEXANDRA STREET AND RETURN ALONG AND PICKING UP PASSENGERS. ORY ROAD R103 INTO CONNOR STREET INTO ALEXAN INTO LOSKOP ROAD. TO BANK ROAD.	et and retu E). O lorne stre Forward ro	
12.5	5. MOSAIC INTO	BANK ROAD. 0050182 - DUTCH GOODHOME - ESTCOURT		
12.5	FROM APPROVI PROCEED ALON ROAD, RICHMO FORWARD ROU	ED TAXI RANK IN D1246, DUTCH GOODHOME TURN RII IG P29 OFFLOADING, PASS SHAYAMOYA, NEWLANDS ND ROAD, CONNOR STREET, TURN LEFT TO ALEXANE TE IN REVERSE.	, LOCKSLOY, V	DADING TOWARDS ESCOURT PASS UMTSHEZI HIGH SCHOOL, /EMBEZI TOWNSHIP ALONG P29 INTO MARTIN ROAD, HELLET ITO TAXI RANK OFFLOAD AND LOAD AND RETURN ALONG
	ALTERNATIVE F FROM P29 INTO	OUTE HARRY MILLER ROAD, ALBERT STREET, INTO PHILLIF	STREET AND	ALONG ALEXANDRA STREET, INTO TAXI RANK.
12.6	2202EN2202EN0 FROM APPROVI	0050183 - ESTCOURT TO MABHALONINI	03, INTO DRUM	MOND ROAD, LEFT INTO ALBERT STREET, RIGHT INTO PHILLIP
12.7	FROM APPROV	0050184 - ESIGODLWENI TO ESTCOURT ED TAXI RANK IN ESIGODLWENI, INTO R17, INTO AND LEXANDRA TAXI RANK AND RETURN ALONG FORWAF		NTO LORNE STREET, INTO HARDING STREET, INTO ALEXANDRA
12.8		0050197 - GCINUSIZI TO ESCOURT		
	SCHOOL, PROC	EED ALONG P29 INTO MARTIN ROAD, INTO HELLET R LONG THE FORWARD ROUTE IN REVERSE.		ND OFFLOADING TOWARDS ESCOURT PASS MTSHEZI HIGH INOR STREET, LEFT INTO ALEXANDRA STREET, INTO TAXI RANK
	FROM P29 LEFT			O ALBERT STREET, LEFT INTO PHILLIP STREET INTO ALEXANDRA
	SETTING DOWN	AND PICKING UP PASSENGERS:		
		ORY ROAD R103 INTO CONNOR STREET INTO ALEXAN	NDRA STREET	
	2. NARROWTEX	INTO LOSKOP ROAD; TO BROOMCLIFFE ROAD;	UNA OTREET	

		Department: Transport	GAZETTE LGKZNG20-2024-AUG REGION: ALL
	SUM SUM	Province of KwaZulu-Natal	
F P R	ROM APPROVE	I, TURN TO P29 LOADING ALONG THE F	326, INTO P391, ALONG D1240, PROCEED ALONG P28-9 VIA NHLALAKAHLE NTABAMHLOPHE DUTE UP DUTCH GOODHOME, OFFLOADING ONLY ALONG P29 INTO MARTIN ROAD, HELLET NTO ALEXANDRA STREET INTO TAXI RANK ESCOURT AND RETURN ALONG FORWARD ROUTE
F		D TAXI RANK IN HLATHIKHULU P170, IN REET RANK ESCOURT, DIRECT AND RE	O R103, INTO DRUMMOND ROAD, INTO ALBERT STREET INTO HARDING STREET, INTO URN .
F	ROM APPROVE	D TAXI RANK IN HLATHIKHULU P171 IN DRA STREET INTO TAXI RANK ESCOUR	O R103, INTO P29, HARRY MILLER ROAD, SUBWAY ROAD, ALBERT STREET, PHILLIP STREET, AND RETURN.
F	ROM APPROVE		3 JOIN P379, PASSING KWADLAMINI, KWANDABA, JOIN P29, PROCEED TO HARRY MILLER TREET, ALEXANDRA STREET, INTO TAXI RANK ESCOURT. OFFLOADING, LOADING AND
s	SETTING DOWN	AND PICKING UP PASSENGERS:	
2 3 4	2. NARROWTEX 3. MASONITE INT	INTO LOSKOP ROAD; TO BROOMCLIFFE ROAD; TO BANK ROAD; AND	INTO ALEXANDRA STREET INTO TAXI RANK.
		0050200 - ESCOURT TO HOSPITAL.	
(F R	FROM ALEXAND R103), TO HOSF RANK. DR	RA TAXI RANK RIGHT INTO HARDING S ITAL TAXI RANK AND RETURN ALONG	REET, LEFT INTO ALBERT STREET, RIGHT INTO DRUMMOND ROAD, INTO LORNE STREET 103, INTO LORNE STREET, INTO HARDING STREET, INTO ALEXANDRA STREET INTO THE TAXI
E			NTO HARDING STREET, INTO THE R103 AND PROCEED TO COLITA AND RETURN ALONG THE
F	ROM APPROVE	E ROAD, OFFLOADING ONLY, PASS SHA	9 LOADING AND OFFLOADING INTO EMTSHEZI HIGH SCHOOL AND TURN RIGHT INTO P29 (AMOYA, NEWLANDS, LOCKSLOY AND WEMBEZI, INTO MARTIN ROAD, HELLET ROAD, LEXANDRA STREET INTO TAXI RANK AND RETURN THE FORWARD ROUTE IN REVERSE.
F	ROM P29 INTO DFFLOADING, LO	HARRY MILLER ROAD, SUBWAY ROAD, DADING AND RETURN.	ALBERT STREET, PHILLIP STREET, ALONG ALEXANDRA STREET INTO TAXI RANK
		HARRY MILLER ROAD, SUBWAY ROAD, DADING AND RETURN.	ALBERT STREET, PHILLIP STREET, ALONG ALEXANDRA STREET INTO TAXI RANK
F A T F R	FROM MHUBHEN AND TURN RIGH FURN LEFT INTC FROM MHUBHEN	T INTO P29 NTABAMHLOPHE ROAD, OF ALEXANDRA STREET INTO TAXI RANK II ALONG P17, DALTON, LOADING AND	OFFLOADING ALONG THE WAY. PASS GREYSTONE, HILTON FARM, WEMBEZI OFFLOADING 'LOADING, INTO MARTIN ROAD, HELLET ROAD, RICHMOND ROAD, CONNOR STREET, AND AND RETURN ALONG THE FORWARD ROUTE IN REVERSE. IFFLOADING ALONG THE WAY, PASS GREYSTONE, BLUE HAZE, INTO P29 NTABAMHLOPHE REET, AND TURN LEFT INTO ALEXANDRA STREET, INTO TAXI RANK, OFFLOADING, LOADING
		HARRY MILLER ROAD, RIGHT INTO SUI HE TAXI RANK AND RETURN.	WAY ROAD, RIGHT INTO ALBERT STREET, LEFT INTO PHILLIP STREET, INTO ALEXANDRA
	ROM P29. INTO AND RETURN.	HARY MILLER ROAD, INTO SUBWAY R	AD,INTO ALBERT STREET INTO PHILLIPS STREET INTO ALEXANDRA STREET INTO TAXI RANK
12.13 2	202EN2202EN0	0050205 - MDWEBU TO ESCOURT	
L L	OCHSLOY, WE		NIG D1382, LEFT INTO P29, PASS EMTSHEZI HIGH SCHOOL, SHAYAMOYA, NEWLANDS, AD, RICHMOND ROAD, CONNOR STREET, LEFT INTO ALEXANDRA STREET, INTO TAXI RANK
		0050206 - PHAPHAKHULU TO ESCOURT	
A	OADING AND O	FFLOADING AND TURN RIGHT INTO R7 REET INTO THE TAXI RANK, OFFLOADIN	AGITTARIUS AVENUE, PHAPHAKHULU INTO R74, WEENEN ROAD AND LEFT TO ESIGODLWENI, INTO R103, INTO LORNE STREET, INTO HARDING STREET AND TURN RIGHT INTO 3, LOADING AND RETURN ALONG THE FORWARD ROUTE IN REVERSE.
		0050207 - SHAYAMOYA TO ESCOURT.	
L	OADING AND O	FFLOADING, PASS SHAYAMOYA, NEW	D BOSHI, INTO SHAYAMOYA A, INTO SHAYAMOYA B, RIGHT INTO P29, NTABAMHLOPHE ROAD, ANDS, LOCHSLOY, WEMBEZI, OFFLOADING ONLY, ADL, CONNOR STREET, INTO ALEXANDRA STREET INTO THE TAXI RANK. OFFLOADING, N REVERSE.
	ALTERNATIVE R		
R	RETURN ALONG	THE FORWARD ROUTE IN REVERSE.	ALBERT STREET, ALONG ALEXANDRA STREET INTO THE TAXI RANK AND
		AND PICKING UP PASSENGERS:	
2 3 4	STREET INTO T NARROWTEX I	NTO LOSKOP ROAD. O BROOMCLIFFE ROAD. O BANK ROAD.	NTO ALEXANDRA

		transport Department: Transport Province of KwaZulu-Natal	GAZETTE LGKZNG20-2024-AUG REGION: ALL
12.16	FROM APPROVE SCHOOL, INTO HELLET ROAD, F	P29, NTABAMHLOPHE ROAD, OFFLOAD	ABA, MHLUNGWINI SCHOOL, A 1416, LOADING AND OFFLOADING INTO EMTSHEZI HIGH ING ONLY PASS SHAYAMOYA, NEWLANDS, LOCKSLOY, WEMBEZI INTO A MARTIN ROAD, ID TURN LEFT INTO ALEXANDRA STREET INTO THE TAXI RANK, OFFLOADING AND LOADING SE.
	ALTERNATIVE FROM P29 INTO AND RETURN.	HARRY MILLER ROAD, SUBWAY ROAD	ALBERT STREET ALONG ALEXANDRA STREET, INTO THE TAXI RANK, OFFLOADING, LOADING
12.17	2202EN2202EN0	0050210 - SOBABILI TO ESCOURT	
	EMTSHEZI HIGH	SCHOOL, SHAYAMOYA, NEWLANDS, L	LONG D1241, LEFT INTO P29 NTABAMHLOPHE ROAD LOADING AND OFFLOADING. PASS DCHSLOY, WEMBEZI INTO MARTIN ROAD, HELLET T INTO ALEXANDRA STREET INTO THE TAXI RANK AND RETURN ALONG THE FORWARD ROUTE
	ALTRERANTIVE	ROUTE	
	FROM P29 INTO RETURN.	HARRY MILLER ROAD, SUBWAY ROAD	ALBERT STREET, PHILLIP STREET ALONG ALEXANDRA STREET INTO THE TAXI RANK AND
	SETTING DOWN	AND PICKING UP PASSENGERS:	
	STREET INTO 1 2.NARROWTEX	INTO LOSKOP ROAD. "O BROOMCLIFFE ROAD. "O BANK ROAD.	INTO ALEXANDRA
12.18	FROM APPROVE WAY. UP TO WE		I AND TURN LEFT INTO P29 NTABAMHLOPHE ROAD LOADING AND OFFLOADING ALONG THE NTIN ROAD, HELLET ROAD, RICHMOND ROAD, CONNOR STREET ,TURN INTO ALEXANDRA RWARD ROUTE IN REVERSE.
12.19	FROM APPROVE STREET, LEFT II ROAD, PROCEE REVERSE ROUT ALTERNATIVE B FROM KHWEZI U STRAIGHT TILL	NTO ALBERT STREET DROP/PICK ALON D STRAIGHT THEN RIGHT UNNAMED R 'ES TO ESTCOURT TAXI RANK. ACKWARD ROUTE: JNNMAED ROADS WITH PASSENGERS	SENGERS TURN RIGHT INTO ALEXANDRA STREET CROSSING ROBOTS TURN RIGHT PATERSON G LEFT LORNE STREET CROSSING THE BRIDGE DROP/PICK PROCEED, TURN LEFT KEMPS DAD TO KHWEZI DROPPING OFF PASSENGERS AND PICKING UP PASSENGERS ALONG ROAD IN NTO LEFT KEMPS ROAD, TURN RIGHT R103 CROSSING THE BRIDGE BECOMES LORNE STREET T RIGHT PHILIP STREET THEN RIGHT INTO APPROVED TAXI RANK IN ESTCOURT

		transport Department: Transport Province of KwaZulu-Natal		GAZETTE LGKZNG20-2024-AUG REGION: ALL
1)	Application Nun	nber: APP0181191	2)	Gazette Number: LGKZNG20-2024-AUG
3)	Applicant: IM MI ID NO. 79030754 Association: HL		4)	Applicant Address: P.O BOX 1767 EMONDLO 3105
5)	Existing Licence ID NO. 57020656	e Holder: NJ MHLUNGU 317082	6)	Existing Licence Holder Address: P.O BOX 1337 EMONDLO 3105
7)	Type of applicat	ion: NORMAL TRANSFER	8)	Operating Licence Number: LGKZN0803001686
9)	Vehicle Type: M	INIBUS	10)	1 X 15 (SEATED) + 0 (STANDING)
11)	Region: ZULULA	AND		
12.1	FROM MVUHYAI REACH EMONDI		BINSIMBI ROAD, T	ET P258 WHICH IS MONDLO, NQUTU ROAD, TURN RIGHT UNTIL YOU JRN LEFT R14 TO VRYHEID INTO VRYHEID ROAD, INTO R34, TURN UP AND RETURN,
12.2	2207XJ2206LS10	0054644 - MVUNYANE TO DURBAN		
	VRYHEID INTO F R23 INTO STAN	R34 AND PASS MELMOTH, TURN RIGHT INTO R34,	PASS MELMOTH II F RAMP BALLITO, I	258 AND PASS MONDLO, TURN RIGHT INTO R14 AND PASS NTO R32 AND PASS ESHOWE INTO R20, PASS GINGINDLOVU INTO NTO UMGENI ROAD, PASS DURBAN STATION INTO SOLDIERS WAY, N ALONG THE SAME ROUTE.
12.3	2207XJ2207BP10	0054641 - MVUNYANE TO DUNDEE		
	PASS GRACE IN			258, TURN RIGHT MONDLO, AND PROCEED AND PASS NKANDE EE TAXI RANK AND PROCEED TO, TURN TO THE RANK, OFF LOAD
12.4	FROM MNVUNY UTRECHT, TURN HEIDELBERG PR	N RIGHT TO N11 PROCEED PASS VOLKSRUST US ROCEED ON N3 PASS VOSLOORUS PROCEED ANI	NG R23 CONTINUE D TAKE REFINERY	GHT TO JOIN BLOODRIVER ROAD, CROSS R33 AND JOIN R34 PASS PASS STANDERTON PASS BALFOUR TURN RIGHT TO JOIN N3 IN ROAD OFFRAMP JOIN ALBANY ROAD, TURN LEFT TO JOIN JACK { PASSENGERS AND RETURN TO MVUNYANE TAXI RANK.

		transport Department: Transport Province of KwaZulu-Natal		GAZETTE LGKZNG20-2024-AUG REGION: ALL
1)	Application Nur	nber: APP0181192	2)	Gazette Number: LGKZNG20-2024-AUG
3)	Applicant: MS S ID NO. 6803036 Association: ES		4)	Applicant Address: P O BOX 154 ESTCOURT
5)	Existing Licenc ID NO. NOT APP	e Holder: NOT APPLICABLE PLICABLE	6)	3310 Existing Licence Holder Address: NOT APPLICABLE
7)	Type of applica	tion: NEW OPERATING LICENCE	8)	Operating Licence Number: NOTAVAILABLE
9)	Vehicle Type: N	INIBUS	10)	1 X 15 (SEATED) + 0 (STANDING)
11)	Region: UTHUK	ELA		
12.1	2202EK2202EN0	0050211 - WEMBEZI TO ESCOURT		
	Q. DEPO, FIVE F	100M, NKWEZELA, TURN LEFT TO LOCKSLOY, NEWLA JRN RIGHT INTO P29 NTABAMHLOPHE ROAD INTO MA AXI RANK, OFFLOADING AND LOADING AND RETURN /	NDS, LOADING	AND WEMBEZI RANK, INTO LONGHOMES, MAHHASHINI, KHWEZI, V. 3 AND OFFLOADING AND TURN INTO C SECTION LOADING AND ELLET ROAD, CONNOR STREET AND TURN LEFT INTO ALEXANDRA RWARD ROUTE IN REVERSE.
	FROM P29 NTAE ALEXANDRA ST	BAMHLOPHE ROAD, INTO HARRY MILLER ROAD, SUBW REET INTO TAXI RANK. OFFLOADING, LOADING AND F	VAY ROAD, ALE RETURN THE F	BERT STREET, PHILLIP STREET, AND TURN RIGHT INTO DRWARD ROUTE IN REVERSE.
	SETTING DOWN	AND PICKING UP PASSENGERS:		
	2. NARROWTEX 3. MASONITE IN	ORY ROAD R103 INTO CONNOR STREET INTO ALEXAN INTO LOSKOP ROAD. TO BROOMCLIFFE ROAD. TO BANK ROAD. BANK ROAD.	NDRA STREET	INTO TAXI RANK.
12.2	2202EN2202DR1	0050199 - HLATHIKHULU TO MOOI RIVER		
	FROM HLATHIK ROUTE IN REVE		K. P. X. 0088 N	1001 RIVER TAXI RANK AND RETURN ALONG THE FORWARD
12.3	2202EN2202EN0 PASSENGERS E		POINT WITHI	N THE PROVINCE KZN ONLY. NO PICKING OR SETTING DOWN OF
12.4	FROM APPROVI ALEXANDRA ST RESTRICTION N	REET TO APPROVED TAXI RANK IN ALEXANDRA STRE UMBER 5, PICKING UP AND SETTING DOWN ENROUT	ET AND RETU	TO R103, INTO LORNE STREET, INTO HARDING STREET, INTO RN ALONG THE FORWARD ROUTE IN REVERSE (SUBJECT TO
	APPROVED TAX SETTING DOWN 1. BACON FACT 2. NARROWTEX 3. MASONITE IN	ED TAXI RANK IN FRERE, TURN RIGHT INTO R103, INTO I RANK IN ALEXANDRA STREET AND RETURN ALONG I AND PICKING UP PASSENGERS. ORY ROAD R103 INTO CONNOR STREET INTO ALEXAN INTO LOSKOP ROAD. TO BROMCLIFFE ROAD. TO BANK ROAD.	FORWARD RC	
12.5	FROM APPROVI PROCEED ALON ROAD, RICHMO	IG P29 OFFLOADING, PASS SHAYAMOYA, NEWLANDS,	, LOCKSLOY, V	DADING TOWARDS ESCOURT PASS UMTSHEZI HIGH SCHOOL, /EMBEZI TOWNSHIP ALONG P29 INTO MARTIN ROAD, HELLET ITO TAXI RANK OFFLOAD AND LOAD AND RETURN ALONG
	ALTERNATIVE F FROM P29 INTO	OUTE HARRY MILLER ROAD, ALBERT STREET, INTO PHILLIF	STREET AND	ALONG ALEXANDRA STREET, INTO TAXI RANK.
12.6	FROM APPROV	0050183 - ESTCOURT TO MABHALONINI ED TAXI RANK IN MABHALONINI, INTO AND ALONG R10 ILEXANDRA STREET, INTO ALEXANDRA STREET TAXI		MOND ROAD, LEFT INTO ALBERT STREET, RIGHT INTO PHILLIP TURN ALONG THE FORWARD ROUTE IN REVERSE.
12.7	FROM APPROV	0050184 - ESIGODLWENI TO ESTCOURT ED TAXI RANK IN ESIGODLWENI, INTO R17, INTO AND / ILEXANDRA TAXI RANK AND RETURN ALONG FORWAR		NTO LORNE STREET, INTO HARDING STREET, INTO ALEXANDRA IEVERSE.

		transport Department: Transport		GAZETTE LGKZNG20-2024-AUG
~	Automatical Static	Province of KwaZulu-Nata	1	REGION: ALL
12.8	2202EN2202EN0	00050197 - GCINUSIZI TO ESCOURT		
	SCHOOL, PROC		N RIGHT INTO P29, LOADING AND OFFLOADING TOV INTO HELLET ROAD, INTO CONNOR STREET, LEFT I RSE.	
	ALTERNATIVE F	ROUTE.		
		INTO HARRY MILLER ROAD, RIGHT IN ANK AND RETURN ALONG FORWARD	ITO SUBWAY ROAD, RIGHT INTO ALBERT STREET, L ROTE IN REVERSE.	EFT INTO PHILLIP STREET INTO ALEXANDRA
	SETTING DOWN	AND PICKING UP PASSENGERS:		
	2. NARROWTEX	INTO LOSKOP ROAD; TO BROOMCLIFFE ROAD;	ET INTO ALEXANDRA STREET INTO TAXI RANK.	
12.9	2202EN2202EN0	00050198 - HLATHIKHULU TO ESCOUR	г	
	POLICE STATIO	N, TURN TO P29 LOADING ALONG THE	C1326, INTO P391, ALONG D1240, PROCEED ALONG E ROUTE UP DUTCH GOODHOME, OFFLOADING ONL ET INTO ALEXANDRA STREET INTO TAXI RANK ESCO	Y ALONG P29 INTO MARTIN ROAD, HELLET
	FROM APPROVI	ED TAXI RANK IN HLATHIKHULU P170, REET RANK ESCOURT, DIRECT AND F	INTO R103, INTO DRUMMOND ROAD, INTO ALBERT S RETURN .	STREET INTO HARDING STREET, INTO
	FROM APPROVE ALONG ALEXAN	ED TAXI RANK IN HLATHIKHULU P171 IDRA STREET INTO TAXI RANK ESCOU	NTO R103, INTO P29, HARRY MILLER ROAD, SUBWA IRT AND RETURN.	Y ROAD, ALBERT STREET, PHILLIP STREET,
			P28 JOIN P379, PASSING KWADLAMINI, KWANDABA, P STREET, ALEXANDRA STREET, INTO TAXI RANK E	
	SETTING DOWN	I AND PICKING UP PASSENGERS:		
	2. NARROWTEX 3. MASONITE IN	INTO LOSKOP ROAD; TO BROOMCLIFFE ROAD; TO BANK ROAD; AND	ET INTO ALEXANDRA STREET INTO TAXI RANK.	
12.10	2202EN2202EN0	00050201 - ESCOURT HOSTEL TO ESC	DURT	
	DRUMMOND RC	T TAXI RANK INTO ALEXANDRA STREI DAD, LEFT INTO LORNE STREET, INTO ROUTE IN REVERSE	ET, RIGHT INTO HARDING STREET, LEFT INTO ALBEI R103, LEFT INTO KEMPS ROAD AND PROCEED TO T	RT STREET, INTO EXTENSION ROAD, INTO THE HOSTEL TAXI RANK AND RETURN ALONG
12.11	FROM APPROVI	E ROAD, OFFLOADING ONLY, PASS SI	NI 379 LOADING AND OFFLOADING INTO EMTSHEZI HI HAYAMOYA, NEWLANDS, LOCKSLOY AND WEMBEZI, O ALEXANDRA STREET INTO TAXI RANK AND RETUI	INTO MARTIN ROAD, HELLET ROAD,
		HARRY MILLER ROAD, SUBWAY ROA OADING AND RETURN.	D, ALBERT STREET, PHILLIP STREET, ALONG ALEXA	ANDRA STREET INTO TAXI RANK
		HARRY MILLER ROAD, SUBWAY ROA OADING AND RETURN.	D, ALBERT STREET, PHILLIP STREET, ALONG ALEXA	ANDRA STREET INTO TAXI RANK
12.12	FROM MHUBHE AND TURN RIGH TURN LEFT INTO FROM MHUBHE	HT INTO P29 NTABAMHLOPHE ROAD, (O ALEXANDRA STREET INTO TAXI RAI NI ALONG P17, DALTON, LOADING AN	ND OFFLOADING ALONG THE WAY. PASS GREYSTO DFFLOADING, INTO MARTIN ROAD, HELLET ROAD, R VK AND RETURN ALONG THE FORWARD ROUTE IN F D OFFLOADING ALONG THE WAY, PASS GREYSTON STREET, AND TURN LEFT INTO ALEXANDRA STREE	ICHMOND ROAD, CONNOR STREET, AND REVERSE. E, BLUE HAZE, INTO P29 NTABAMHLOPHE
		HARRY MILLER ROAD, RIGHT INTO S THE TAXI RANK AND RETURN.	UBWAY ROAD, RIGHT INTO ALBERT STREET, LEFT II	NTO PHILLIP STREET, INTO ALEXANDRA
	FROM P29. INTO AND RETURN.	D HARY MILLER ROAD, INTO SUBWAY	ROAD, INTO ALBERT STREET INTO PHILLIPS STREET	T INTO ALEXANDRA STREET INTO TAXI RANK
12.13	2202EN2202EN0	00050205 - MDWEBU TO ESCOURT		
	LOCHSLOY, WE		ALONG D1382, LEFT INTO P29, PASS EMTSHEZI HIGH ROAD, RICHMOND ROAD, CONNOR STREET, LEFT IN	
12.14	2202EN2202EN0	00050206 - PHAPHAKHULU TO ESCOU	ат — <u>— — — — — — — — — — — — — — — — — —</u>	
	LOADING AND C	OFFLOADING AND TURN RIGHT INTO F	D SAGITTARIUS AVENUE, PHAPHAKHULU INTO R74, 874, INTO R103, INTO LORNE STREET, INTO HARDING 91NG, LOADING AND RETURN ALONG THE FORWARD	G STREET AND TURN RIGHT INTO

		4	0.47FTF
M		transport	GAZETTE
Sh		Department:	LGKZNG20-2024-AUG
		Transport Province of KwaZulu-Natal	REGION: ALL
	States - States	Province of Kwazulu-Natai	
12.15	2202EN2202EN0	0050207 - SHAYAMOYA TO ESCOURT.	
	LOADING AND C	FFLOADING, PASS SHAYAMOYA, NEW	TO BOSHI, INTO SHAYAMOYA A, INTO SHAYAMOYA B , RIGHT INTO P29, NTABAMHLOPHE ROAD, LANDS, LOCHSLOY, WEMBEZI, OFFLOADING ONLY, NOAD, CONNOR STREET, INTO ALEXANDRA STREET INTO THE TAXI RANK. OFFLOADING, IN REVERSE.
	ALTERNATIVE R	OUTE	
		HARRY MILLER ROAD, SUBWAY ROAD THE FORWARD ROUTE IN REVERSE.	ALBERT STREET, ALONG ALEXANDRA STREET INTO THE TAXI RANK AND
	SETTING DOWN	AND PICKING UP PASSENGERS:	
		DRY ROAD R103 INTO CONNOR STREET	TINTO ALEXANDRA
		INTO LOSKOP ROAD.	
	4.MASONITE INT		
12.16	5.MOSAIC INTO	BANK ROAD. 0050208 - ESTCOURT TO ESTCOURT	
12.10	FROM APPROVE SCHOOL, INTO HELLET ROAD, I	ED TAXI RANK IN MVUNDLWENI KWAND P29, NTABAMHLOPHE ROAD, OFFLOAD	ABA, MHLUNGWINI SCHOOL, A 1416, LOADING AND OFFLOADING INTO EMTSHEZI HIGH ING ONLY PASS SHAYAMOYA, NEWLANDS, LOCKSLOY, WEMBEZI INTO A MARTIN ROAD, NO TURN LEFT INTO ALEXANDRA STREET INTO THE TAXI RANK, OFFLOADING AND LOADING ISE.
	ALTERNATIVE FROM P29 INTO AND RETURN.	HARRY MILLER ROAD, SUBWAY ROAD	ALBERT STREET ALONG ALEXANDRA STREET, INTO THE TAXI RANK, OFFLOADING, LOADING
12.17	2202EN2202EN0	0050210 - SOBABILI TO ESCOURT	
	EMTSHEZI HIGH	I SCHOOL, SHAYAMOYA, NEWLANDS, L	LONG D1241, LEFT INTO P29 NTABAMHLOPHE ROAD LOADING AND OFFLOADING. PASS OCHSLOY, WEMBEZI INTO MARTIN ROAD, HELLET T INTO ALEXANDRA STREET INTO THE TAXI RANK AND RETURN ALONG THE FORWARD ROUTE
	ALTRERANTIVE	ROUTE	
	FROM P29 INTO RETURN.	HARRY MILLER ROAD, SUBWAY ROAD	, ALBERT STREET, PHILLIP STREET ALONG ALEXANDRA STREET INTO THE TAXI RANK AND
	SETTING DOWN	AND PICKING UP PASSENGERS:	
	STREET INTO 2.NARROWTEX	INTO LOSKOP ROAD. TO BROOMCLIFFE ROAD. TO BANK ROAD.	ÎNTO ALEXANDRA
12.18	FROM APPROVE WAY. UP TO WE		N AND TURN LEFT INTO P29 NTABAMHLOPHE ROAD LOADING AND OFFLOADING ALONG THE ARTIN ROAD, HELLET ROAD, RICHMOND ROAD, CONNOR STREET ,TURN INTO ALEXANDRA RWARD ROUTE IN REVERSE.
12.19	FROM APPROVE STREET, LEFT II ROAD, PROCEE REVERSE ROUT ALTERNATIVE B FROM KHWEZI I STRAIGHT TILL	NTO ALBERT STREET DROP/PICK ALON D STRAIGHT THEN RIGHT UNNAMED R TES TO ESTCOURT TAXI RANK. ACKWARD ROUTE: JNNMAED ROADS WITH PASSENGERS	SENGERS TURN RIGHT INTO ALEXANDRA STREET CROSSING ROBOTS TURN RIGHT PATERSON IG LEFT LORNE STREET CROSSING THE BRIDGE DROP/PICK PROCEED, TURN LEFT KEMPS DAD TO KHWEZI DROPPING OFF PASSENGERS AND PICKING UP PASSENGERS ALONG ROAD IN INTO LEFT KEMPS ROAD, TURN RIGHT R103 CROSSING THE BRIDGE BECOMES LORNE STREET ET RIGHT PHILIP STREET THEN RIGHT INTO APPROVED TAXI RANK IN ESTCOURT

	transport Department: Transport Province of KwaZulu-Natal		GAZETTE LGKZNG20-2024-AUG REGION: ALL
1)	Application Number: APP0181194	2)	Gazette Number: LGKZNG20-2024-AUG
3)	Applicant: MN BUTHELEZI ID NO. 5304090337081 Association: HLAHLINDLELA TAXI ASSOCIATION	4)	Applicant Address: P.O BOX 63 EMONDLO 3105
5)	Existing Licence Holder: BP SITHOLE ID NO. 8712260946084	6)	Existing Licence Holder Address: P.O BOX 63 EMONDLO 3105
7)	Type of application: NORMAL TRANSFER	8)	Operating Licence Number: LGKZN0803001680
9)	Vehicle Type: MINIBUS	10)	1 X 15 (SEATED) + 0 (STANDING)
11)	Region: ZULULAND		
12.1		BINSIMBI ROAD, T	ET P258 WHICH IS MONDLO, NQUTU ROAD, TURN RIGHT UNTIL YOU URN LEFT R14 TO VRYHEID INTO VRYHEID ROAD, INTO R34, TURN (UP AND RETURN,
12.2		PASS MELMOTH I	NTO R32 AND PASS ESHOWE INTO R20, PASS GINGINDLOVU INTO INTO UMGENI ROAD, PASS DURBAN STATION INTO SOLDIERS WAY,
12.3	2207XJ2207BP10054641 - MVUNYANE TO DUNDEE FROM MVUNYANE TAXI RANK, JOIN P199 AT THE INTERSECTION 1 PASS GRACE INTO P54, TURN RIGHT TO BLOODRIVER, INTO R33, AND PICK UP AND RETURN ALONG THE SAME ROUTE		258, TURN RIGHT MONDLO, AND PROCEED AND PASS NKANDE DEE TAXI RANK AND PROCEED TO, TURN TO THE RANK, OFF LOAD

		transport Department: Transport Province of KwaZulu-Natal		GAZETTE LGKZNG20-2024-AUG REGION: ALL
1)	Application Nur	nber: APP0181198	2)	Gazette Number: LGKZNG20-2024-AUG
3)		536080 AHLINDLELA TAXI ASSOCIATION	4)	Applicant Address: P.O BOX 1666 EMONDLO 3105
5)	Existing Licence ID NO. NOT APP	e Holder: NOT APPLICABLE ² LICABLE	6)	Existing Licence Holder Address: NOT APPLICABLE
7)	Type of applicat	tion: NEW OPERATING LICENCE	8)	Operating Licence Number: NOTAVAILABLE
9)	Vehicle Type: M	IINIBUS	10)	1 X 15 (SEATED) + 0 (STANDING)
11)	Region: ZULUL/	AND		
12.1	FROM MVUNYA TAKE R34, PASS STANDERTON, N3 AND PROCE	S UTRECHT, UNTIL YOU REACH N11, TURN RIGHT TO TURN RIGHT USING P4/4 TO N3 TO HEIDELBERG, TU ED TO JOHANNESBURG TAXI RANK, OFF LOAD AND	VOLKSRUST, U RN TO VOSLOO	NQUTU, BLOODRIVER ROAD, TURN RIGHT AND PASS BLOODRIVER SING R23, CONTINUE ON P4/6, THAT BECOMES P4/5, CONTINUE RUS TAXI RANK, OFF LOAD PASSENGERS AND PROCEED ALONG ETURN ALONG THE SAME ROUTE.
12.2	FROM MVUNYA R34, AND PASS		DAD, TURN LEFT	HE INTERSECTION OF NOUTU TO BLOOD RIVER, PROCEED ALONG INTO N11 TURN LEFT SHORTLY AND TURN RIGHT INTO R84 INTO AME ROUTE.
12.3	FROM MNUVYAI VRYHEID INTO F R23 INTO STAN	R34 AND PASS MELMOTH, TURN RIGHT INTO R34, PA	ASS MELMOTH II RAMP BALLITO, I	258 AND PASS MONDLO, TURN RIGHT INTO R14 AND PASS NTO R32 AND PASS ESHOWE INTO R20, PASS GINGINDLOVU INTO NTO UMGENI ROAD, PASS DURBAN STATION INTO SOLDIERS WAY, N ALONG THE SAME ROUTE.
12.4	2207XJ2207BP10	0054641 - MVUNYANE TO DUNDEE		
	PASS GRACE IN			258, TURN RIGHT MONDLO, AND PROCEED AND PASS NKANDE EE TAXI RANK AND PROCEED TO, TURN TO THE RANK, OFF LOAD
12.5	FROM MVUNYA			P258 INTO R9, TURN LEFT AND PROCEED TO NQUTU TAXI RANK,
12.6		PICK UP PASSENGERS AND RETURN ALONG THE S. 1054638 - MVUNYANE TO VRYHEID	AME KOUTE.	
	REACH EMOND		NSIMBI ROAD, T	ET P258 WHICH IS MONDLO, NQUTU ROAD, TURN RIGHT UNTIL YOU JRN LEFT R14 TO VRYHEID INTO VRYHEID ROAD, INTO R34, TURN UP AND RETURN,
12.7		0054646 - CHARTER SERVICE.		
			OF KZN ONLY.	NO PICKING UP OR SETTING DOWN OF PASSENGERS ON ROUTE.
12.8	FROM MNVUNY, UTRECHT, TURI HEIDELBERG PI	N RIGHT TO N11 PROCEED PASS VOLKSRUST USING ROCEED ON N3 PASS VOSLOORUS PROCEED AND T	G R23 CONTINUE	GHT TO JOIN BLOODRIVER ROAD, CROSS R33 AND JOIN R34 PASS PASS STANDERTON PASS BALFOUR TURN RIGHT TO JOIN R3 IN ROAD OFFRAMP JOIN ALBANY ROAD ,TURN LEFT TO JOIN JACK < PASSENGERS AND RETURN TO MVUNYANE TAXI RANK.

2		transport Department:		GAZETTE LGKZNG20-2024-AUG
4	ALL	Transport Province of KwaZulu-Natal		REGION: ALL
1)	Application Nur	nber: APP0181213	2)	Gazette Number: LGKZNG20-2024-AUG
3)	Applicant: KL N ID NO. 7007140 Association: M/		4)	Applicant Address: 2017 SECTION7 MADADENI KWAZULU-NATAL 2957
5)	Existing Licenc ID NO. NOT APP	e Holder: NOT APPLICABLE PLICABLE	6)	Existing Licence Holder Address: NOT APPLICABLE
7) 9)	Type of applica Vehicle Type: M	tion: NEW OPERATING LICENCE	8) 10)	Operating Licence Number: NOTAVAILABLE 1 X 15 (SEATED) + 0 (STANDING)
11)	Region: AMAJU	ВА		
12.1	FROM NEWCAS			EFT KIRKLAND STRET INTO ALLEN STREET LEFT INTO R34 TURN) & GOLD STREET TO BETHLEHEM PROCEED TO WELKOM AND
12.2	NEWCASTLE TO FROM NEWCAS TURN LEFT TO JOHANNESBUR STREET, TURN STREET TURN	ALLEN STREET, TURN LEFT TO MEMEL ROAD FROI G. PROCEED WITH N3 LEFT INTO M2 WEST AND TH RIGHT INTO END STREET INTO JEPPE STREET RIG	M MEMEL ROAD J HEN OFF-RAMP LE GHT INTO VONVEII RERS STREET LEF	INTO VOORTREKKER STREET, TURN LEFT TO KIRKLAND STREET, OIN R34 AND THEN PROCEED UP TO N3 AND THEN RIGHT TO FT INTO HARROW ROAD AND THEN LEFT INTO MOSELEY ROAD, LEGH THEN LEFT INTO PLEIN STREET AND THEN TURN RISSIK T INTO PARK CITY TAXI RANK. FROM N3 TURN LEFT INTO N12 NK.
12.3	2202BQ1205GJ1	0055707 - NEWCASTLE TO JOHANNESBURG		
	NEWCASTLE T	O JOHANNESBURG / BARAGWANATH.		
	TURN LEFT TO JOHANNESBUR STREET, TURN STREET TURN	ALLEN STREET, TURN LEFT TO MEMEL ROAD FROI G. PROCEED WITH N3 LEFT INTO M2 WEST AND TH RIGHT INTO END STREET INTO JEPPE STREET RIG	M MEMEL ROAD J HEN OFF-RAMP LE AHT INTO VONVEII RERS STREET LEF	INTO VOORTREKKER STREET, TURN LEFT TO KIRKLAND STREET, OIN R34 AND THEN PROCEED UP TO N3 AND THEN RIGHT TO FT INTO HARROW ROAD AND THEN LEFT INTO MOSELEY ROAD, LEGH THEN LEFT INTO PLEIN STREET AND THEN TURN RISSIK T INTO PARK CITY TAXI RANK. FROM N3 TURN LEFT INTO N12 .NK.
12.4	FROM NEWCAS			TURN LEFT KIRKLAND STREET INTO ALLEN STREET LEFT INTO G ROAD LEFT INTO UNION LEFT TO VEREENING TAXI RANK AN
12.5	2202BQ2100H31	0189189 - NEWCASTLE TO PIETERMARITZBURG		
	STREET, TURN INDUSTRIAL, TU	RIGHT ENTER ALLEN STREET, TURN LEFT TO N11,	TURN LEFT TO H ENSO ROAD, ROA	ENTER VOORTREKKER STREET, TURN LEFT TO KIRKLAND ELPMEKKAR ROAD, TURN RIGHT TO PETERS ROAD THROUGH DA TURN RIGHT TO N3, TURN LEFT TO EAST STREET ENTER NEWCASTLE.
12.6	FROM NEWCAS AT ALLEN STRE BLAAUBOSCH (BLOODRIVER E BEFORE ENTER	ET PROCEED STRAIGHT VIA ARBOR PARK SURBU DSIZWENI TO UTRECHT, TURN RIGHT AT UTRECHT NTER R33 ROAD AND CROSS ROADS STRAIGHT VI	RB, TURN LEFT N ROAD INTERSEC A STILWATER BP ID. PROCEED STR	TREKKER STREET, TURN LEFT AT KIRKLAND STREET, TURN RIGHT 11 ROAD PROCEED STRAIGHT TURN RIGHT TO P483 ROAD, VIA TION ENTER R34 ROAD PROCEED STRAIGHT, TURN LEFT AT GARAGE ON ROAD TO VRYHEID, TURN RIGHT ACROSS ROADS 3AIGHT VIA ULUNDI, VIA MELMOTH, TURN LEFT AT ENKWALINI TURN SAME ROUTE TO NEWCASTLE.
12.7	FROM MDAKAN NTENDEKA, HA	ALBOOM, JOIN P296 NINE MILES JOIN P283, CAVAN	FARM, KWAMATH	SHARPSTONE LAKE, KALVLAKTE, MBABANE, EMOYENI, HUKUZA JOIN N11 VIA EMMASOTSHENI ENTER ALLEN ST, TURN T ENTER APPROVED NEWCASTLE TAXI RANK AND RETURN.
12.8	FROM MDAKAN FARM, KWARAN JOIN P483, CAV ALBERT STREE	ILAN, MAFAHLAWANE, UBUHLEBOMZINYATHI, TOP AN FARM PICK AND DROP PROCEED TO KWAMATH T, TURN LEFT KIRKLAND STREET, TURN RIGHT VO	RANK P296, 42 C IUKUZA TURN RIC ORTREKKER ST,	WFUNDWENI, FAIBREEZE JOIN P296 JOKIS, SPRINGBOK, NAAS OMPLEX OFFLOADING AND LOADING AT ALL POINTS, NINE MILES 3HT ASIPHEPHE DRIVE. ENTER INDUSTRIAL AREA PASS N11 JOIN TURN LEFT TERMINUS ST ENTER TAXI RANK AND RETURN TO TREET. RESCTRICTIONS ? NO RESTRICTION TO AND FROM.
12.9		10055702 - NEWCASTLE TO LADYSMITH.		
	STREET, TURN	TLE APPROVED TAXI RANK PROCEED ACROSS TE RIGHT ENTER ALLEN STREET TURN RIGHT TO N11 THE SAME ROUTE TO NEWCASTLE.	RMINUS STREET JOIN CRAWCHAN	ENTER VOORTREKKER STREET, TURN LEFT AT KIRKLAND V STREET, TURN LEFT ENTERLADYSMITH APPROVED TAXI RANK
12.10	2202BQ2202DH	10189188 - NEWCASTLE TO LADYSMITH.		
	STREET, TURN RETURN WITH	RIGHT ENTER ALLEN STREET TURN RIGHT TO N11 THE SAME ROUTE TO NEWCASTLE.		ENTER VOORTREKKER STREET, TURN LEFT AT KIRKLAND V STREET, TURN LEFT ENTER LADYSMITH APPROVED TAXI RANK
12.11	FROM NEWCAS STREET, TURN INDUSTRIAL, TU	RIGHT ENTER ALLEN STREET, TURN LEFT TO N11,	TURN LEFT TO H	ENTER VOORTREKKER STREET, TURN LEFT TO KIRKLAND ELPMEKKAR ROAD, TURN RIGHT TO PETERS ROAD THROUGH AD TURN RIGHT TO N3, TURN LEFT TO EAST STREET ENTER VEWCASTLE.

1			
	transport		GAZETTE
Q.	Department:		LGKZNG20-2024-AUG
	Transport		REGION: ALL
	Province of KwaZ	Zulu-Natal	ALGION. ALL
12.12			
	STREET, TURN RIGHT ENTER ALLEN STR ROAD, TURN RIGHT COLENSO ROAD, TUR	REET PROCEED STRAIGHT, TURN RIGHT T RN LEFT TO R103. TURN LEFT TO N3. PRO	RN RIGHT AT VOORTREKKER STREET, TURN LEFT TO KIRKLAND O N11, TURN LEFT TO HELPMEKKAR, TURN RIGHT TO PETERS DCEED TO MOOIRIVER TOLLGATE, MARIANHILL TOLLGATE, VIA II ROAD AND OSBORN ROAD. RETURN WITH THE SAME ROUTE TO
12.13	2202BQ2207WL10055701 - NEWCSATLE TO	O PONGOLA.	
	TURN RIGHT AT ALLEN STREET (MAIN ST TURN RIGHT INTO R483 VIA OSIZWENI TC AT BLOODRIVER ROAD INTERSECTION EI BEFORE REACHING VRYHEID PROCEED 0	REET) PROCEED STRAIGHT VIA ARBOR F) UTRECH, TURN RIGHT UTRECHT ROAD NTER R33 AND R34 PROCEED STRAIGHT ON R34 VIA BHEKUZULU TOWNSHIP ENTE	INTO VOORTREKKER STREET, TURN LEFT AT KIRKLAND STREET YARK SUNBURB, TURN LEFT ENTER N11 ROAD, PROCEED STRAIGHT INTERSECTION ENTER B34 ROAD PROCEED STRAIGHT, TURN LEFT VIA STILWATER BP GARAGE, TURN RIGHT AT CROSS-ROAD ER R69 ROAD, LOUWSBURG, TURN LEFT AT ROAD INTERSECTION ENTER PONGOLA TAXI RANK, RETURN SAME ROUTE TO
12.14	2202BQ2207WL10055708 - NEWCASTLE T/	AXI RANK TO PIET RETIEF.	
	STREET, TURN LEFT INTO ALLEN STREET DE KOCK STREET INTO R543, PROCEED S	T PROCEED STRAIGHT, TURN LEFT NEAR STRAIGHT VIA VUKUZAKHE TOWNSHIP PI) STRAIGHT VIA ZUIDEND STREET PROCE	TREKKER STREET, PROCEED STRAIGHT TURN LEFT AT KIRKLAND R T L OFFICE INTO N11 ROAD PROCEED STRAIGHT, TURN RIGHT AT ROCEED ALONG R543 ENTER VAN REBEEK STREET AT EED STRAIGHT TURN LEFT INTO WESTEND STREET ENTER
12.15	2202BQ7201BZ10055713 - NEWCASTLE TC FROM NEWCASTLE TAXI RANK IN TERMIN LEFT INTO R103 TURN RIGHT INTO R714 ⁻ TURN TO BLOEMFONTEIN TAXI RANK ANI	NUS STREET LEFT VOORTREKKER TURN TURN LEFT INTO R26 CORNER OF OXFOR	LEFT KIRKLAND STRET INTO ALLEN STREET LEFT INTO R34 TURN ID & GOLD STREET TO BETHLEHEM PROCEED TO WELKOM AND
12.16	2202BQ81005G10055709 - NEWCASTLE TC	D ERMELO.	
	FROM NEWCASTLE TAXI RANK LEFT KIRK UNTIL ERMELO TAXI TANK AND RETURN.		XI RANK AND RETURN. NO LOADING AND OFFLOADING ALONG N11
12.17	2202BQ8203DN10055710 - NEWCASTLE T0	O STANDERTON.	
	FROM NEWCASTLE TAXI RANK LEFT VOC STANDERTON TAXI RANK AND RETURN.	ORTREKKER STREET TURN LEFT KIRKLAN	ID STREET INTO ALLEN STREET LEFT N11 INTO R23 LEFT TO
12.18	2202BS2202BQ00055826 - OSIZWENI TO K	WA-MDAKANE.	
	FROM OSIZWENI (TOP - RANK) P296 ROAI FAIRBREEZE,MFUNDWENI,KILKEEL TO AF	D PASS UBUHLEBOMZINYATHI,MAFAHLAV PPROVED MDAKANE TAXI RANK.DIRECT A	NANE,KWARMLAN,NAAS FARM,SPRINGBOK,JKIS JOIN P38 ROAD
12.19	2207B52202BQ00189217 - KWAMDAKANE	TO NEWCASTLE.	
	FARM, KWARAMLAN, MAFAHLAWANE, UB JOIN P483, CAVAN FARM PICK AND DROP	SUHLEBOMZINYATHI, TOP RANK P296, 42 (PROCEED TO KWAMATHUKUZA TURN RI STREET, TURN RIGHT VOORTREKKER ST, R HOSPITAL ST AND TURN RIGHT ALLEN	MFUNDWENI, FAIBREEZE JOIN P296 JOKIS, SPRINGBOK, NAAS COMPLEX OFFLOADING AND LOADING AT ALL POINTS, NINE MILES GHT ASIPHEPHE DRIVE. ENTER INDUSTRIAL AREA PASS N11 JOIN TURN LEFT TERMINUS ST ENTER TAXI RANK AND RETURN TO STREET.
12.20	2207B52202BQ00189222 - MDAKANE TO N	IEWCASTLE.	
	FARM, KWARAMLAN, MAFAHLAWANE, UB JOIN P483, CAVAN FARM PICK AND DROP ALBERT STREET, TURN LEFT KIRKLAND S	SUHLEBOMZINYATHI, TOP RANK P296, 42 (P PROCEED TO KWA MATHUKUZA TURN R STREET, TURN RIGHT VOORTREKKER ST,	MFUNDWENI, FAIBREEZE JOIN P296 JOKIS,SPRINGBOK, NAAS COMPLEX OFFLOADING AND LOADING AT ALL POINTS, NINE MILES IGHT ASIPHEPHE DRIVE. ENTER INDUSTRIAL AREA PASS N11 JOIN TURN LEFT TERMINUS ST ENTER TAXI RANK AND RETURN TO STREET. RESCTRICTIONS ? NO RESTRICTION TO AND FROM.
12.21	220BG82202BQ10192394 - MDAKANE TO N	NEWCASTLE.	
	NTENDEKA, HAALBOOM, JOIN P296 NINE LEFT KIRKLAND STREET, TURN RIGHT VC RESTRICTION NO RESTRICTION TO AND	MILES JOIN P283, CAVAN FARM, KWAMAT DORTREKKER ST, TURN LEFT TERMINUS FROM. OFFLOADING AND LOADING AT AL	I, SHARPSTONE LAKE, KALVLAKTE, MBABANE, EMOYENI, HUKUZA JOIN N11 VIA EMMASOTSHENI ENTER ALLEN ST, TURN ST ENTER APPROVED NEWCASTLE TAXI RANK AND RETURN. L POINTS.
12.22	K2NPR3200082OL98673 - KWAMDAKANE 1	TO NEWCASTLE MALL.	
	PASSENGERS, TO KWA NTSHANGASE ON	N P272 PICK UP PASSENGERS, LEFT TO JO 1 AND RIGHT TO ALLEN STREET, PASS BI	IE ON P272 PICK UP PASSENGERS, TO NTENDEKA ON P272 PICK UP DIN P296 PICK UP PASSENGERS PROCEED TO 9 MILES, LEFT TO LACK ROCK CASINO, LEFT TO OAK STREET INTO NEWCASTLE MALL

		transport Department: Transport Province of KwaZulu-Natal		GAZETTE LGKZNG20-2024-AUG REGION: ALL
1)	Application Nur	nber: APP0181231	2)	Gazette Number: LGKZNG20-2024-AUG
3)	Applicant: SR N ID NO. 71042055 Association: KF		4)	Applicant Address: 436 FRERE ROAD UMBILO 4000
5)	Existing Licence ID NO. 71031953	e Holder: CM NZAMA 316083	6)	Existing Licence Holder Address: 436 FRERE ROAD UMBILO 4000
7)	Type of applicat	tion: NORMAL TRANSFER	8)	Operating Licence Number: LGKZN0403003368
9)	Vehicle Type: M	IINIBUS	10)	1 X 15 (SEATED) + 0 (STANDING)
11)	Region: UMGUN	NGUNDLOVU		
12.1	2207KA22027Q1	0054167 - KRANSKOP TO STANGER AND RETURN.		
	STANGER AT ST			MAIN ROAD TURN LEFT R74 PASS MAPHUMALO STRAIGHT TO ROM LINK ROAD TURN RIGHT TO BALCOMB STREET AND RIGHT
12.2	2207KA2207KA0	0054169 - KRANSKOP TO MAPHUMALO AND RETURN.		
		DP TAXI RANK JOIN ALWYN STREET AND RIGHT MAIN I) KWAMAPHUMALO. FROM R74 TURN RIGHT D893 TO N		MAIN ROAD TURN LEFT R74 PASS KWAMXHOSA RANK PICK AND AXI RANK AND RETURN.
12.3	2207KA2207XJ10	0054164 - KRANSKOP TO EMPANGENI AND RETURN		
	P110, TURN LEF RAIL TAXI RANK	T TO R102, FROM P110 STRAIGHT TO GINGINDLOVU A	ND LEFT R66 K, FROM EMPA	THEN TURN LEFT TO P74, FROM P74 TURN LEFT AT KWAJIM TO TO RIGHT R102 AGAIN STRAIGHT TO EMPANGENI, AT EMPANGENI IMGENI RAIL TAXI RANK TURN RIGHT TO TANNER ROAD TO MAIN RIGHT TO EMPANGENI TOP RANK AND RETURN.
12.4	MAIN ROAD AND			TURN RIGHT ALWYN STREET, FROM ALWYN STREET TURN RIGHT ET TURN LEFT MAIKLAND STREET AND TURN RIGHT SARGEANT
12.5	ROAD, FROM M			TAXI RANK TURN RIGHT ALWYN STREET AND LEFT TO MAIN NE AND NSUZE AREA TO NKANDLA TURN RIGHT HADEBE STREET
12.6	2207KA2207KA0	0054178 - KRANSKOP TO NTUNJAMBALI AND RETURN.		
	FROM KRANSKO AND DROP AND		ROAD, TURN L	EFT TO MAIN ROAD STRAIGHT TO D1338 NTUNJAMBILI RANK PICK
12.7	2207KA2207KA0	0054180 - KRANSKOP TO NDONDONDWANE AND RETU	JRN	
		DP TAXI RANK TURN RIGHT ALWYN STREET AND THEN E TAXI RANK USING D881 AND RETURN - PICK AND DF		AD , TAKE LEFT FROM ALWYN AND PASS NTUNJAMBILI TO

		transport Department: Transport Province of KwaZulu-Natal		GAZETTE LGKZNG20-2024-AUG REGION: ALL
1) 3)	Applicant: S HA		2) 4)	Gazette Number: LGKZNG20-2024-AUG Applicant Address: 44 DAN PIENAAIRE ROAD CLARENDON PITERMARITZBURG 3201
5)	Existing Licenc ID NO. 57021200	e Holder: FM ZUMA 540087	6)	Existing Licence Holder Address: P O BOX 874 PIETERMARITZBURG 3201
7)	Type of applicat	tion: RENEWAL AND NORMAL TRANSFER	8)	Operating Licence Number: LGKZN0403000390
9) 11)	Vehicle Type: M Region: UMGUN		10)	1 X 15 (SEATED) + 0 (STANDING)
12.1	-	00051170 - ZWARTKOP TAXI ASSOCIATION.		
	1.1 FROM GUBE	SHE TO RETIEF STREET TERMINAL.		
		/I GUBESHE TERMINUS INTO AND ALONG P399 INTO 2 (M80), INTO AND ALONG BERG STREET TO THE RAN		R139, INTO SWEETWATERS ROAD, INTO SWARTKOP ROAD, INTO NER OF RETIEF AND BERG STREET.
	1.2 FROM RETIE	F STREET TERMINAL TO GUBESHE		
	LEFT INTO VICT		RIGHT INTO MA	T STREET, LEFT INTO BOOM STREET, RIGHT INTO RETIEF STREET, YORS WALK WHICH BECOMES SWARTKOP ROAD AND INTO O GUBESHE TERMINUS.
12.2	22068T22068T00	051191 - HILTON COLLEGE TO PIETERMARITZBURG		
	FROM HILTON C MCKENZIE, AND RANK).	COLLEGE INTO MR139, INTO HILTON (QUARRY SHOPF INTO HYSLOP ROAD, INTO COMMERCIAL ROAD AND	ING CENTRE), LEFT INTO LO	RETURN TO N3 INTERSECTION AND RIGHT INTO N3, INTO DUNCAN NGMARKET STREET AND LEFT INTO FREEDOM SQUARE(NEW TAXI
	FROM CITY TEP INTO HILTON (G	MINAL (FREEDOM SQUARE), RIGHT INTO CHURCH S UARRY SHOPPING CENTRE), RETURN TO HILTON AN	TREET, LEFT IN D PROCEED TO	NTO BOSHOFF STREET, INTO CHATTERTON ROAD, INTO THE N3, O HILTON COLLEGE; AS PER THE FORWARD ROUTE IN REVERSE;
		MINAL (FREEDOM SQUARE), RIGHT INTO CHURCH S TON AND PROCEED TO HILTON COLLEGE AS PER TH		EFT INTO N3, INTO HILTON (QUARRY SHOPPING CENTRE),
12.3		051192 - ZAYEKA TO PIETERMARITZBURG		
		BHEKIZIZWE SCHOOL (D1132), INTO AND ALONG P399 VALK (M80), INTO AND ALONG BERG STREET TO THE		NTO MR139, INTO SWEETWATERS ROAD, INTO SWARTKOP ROAD, CORNER OF RETIEF AND BERG STREET
	VICTORIA ROAD		MAYORS WAL	EFT INTO BOOM STREET, RIGHT INTO RETIEF STREET, LEFT INTO K WHICH BECOMES SWARTKOP ROAD AND INTO SWEETWATERS ZIZWE SCHOOL (D1132).
12.4	22068T22068T00	0051193 - 4.1 FROM BHOBHONOMA (D1130) TO PIETER	RMARITZBURGI	H, RETIEF STREET TERMINAL.
		/I BHOBHONOMA, INTO AND ALONG P399 INTO ZM109 (M80), INTO AND ALONG BERG STREET TO THE RAN		INTO SWEETWATERS ROAD, INTO SWARTKOP ROAD, INTO NER OF RETIEF AND BERG STREET.
	4.2 FROM RETIE	F STREET TERMINAL TO BHOBHONOMA (D1130).		
	LEFT INTO VICT		RIGHT INTO MA	T STREET, LEFT INTO BOOM STREET, RIGHT INTO RETIEF STREET, YORS WALK WHICH BECOMES SWARTKOP ROAD AND INTO D BHOBHONOMA.
12.5	22068T238N1W0	0051194 - 5.1 FROM EZIBONIVINI TO RETIEF STREET	TERMINAL.	
	INBOUND: FROM WALK (M80), IN	/ EZIBONIVINI, INTO AND ALONG P399 INTO ZM109, IN TO AND ALONG BERG STREET TO THE RANK AT THE	ITO MR139, INT CORNER OF R	O SWEETWATERS ROAD, INTO SWARTKOP ROAD, INTO MAYORS ETIEF AND BERG STREET.
	5.2 FROM RETIE	F STREET TERMINAL TO EZIBONIVINI (P142).		
	LEFT INTO VICT		RIGHT INTO MA	T STREET, LEFT INTO BOOM STREET, RIGHT INTO RETIEF STREET, YORS WALK WHICH BECOMES SWARTKOP ROAD AND INTO DEZIBONIVINI.
12.6	22068T22068T00	051197 - 6.1. FROM MBUTSHANA (A3683) TO HILTON I	HOTEL.	
	INBOUND: FROM	/ MBUTSHANA, INTO P139 AND PROCED TO HILTON H	IOTEL DIRECT.	
	6.2. FROM HILTO	DN HOTEL TO MBUTSHANA (A3683).		
		OM HILTON HOTEL, INTO P 139 AND PROCEED TO ME		
12.7	INBOUND: FROM	10051200 - 7.1. FROM GUBESHE TERMINUS TO SOMME I GUBESHE TERMINUS, INTO MR139, INTO HILTON, IN EDERBURGH ROAD WHICH BECOMES MAIN ROAD, IN	ITO N3, INTO C	AREL ORHTMANN ROAD, INTO DISTRICT ROAD, INTO WILSON
	,	ME STREET RANK TO GUBESHE.		
		OM SOMME STREET RANK, INTO MAIN ROAD WHICH AD, INTO P367 INTO M139 AND PROCEED TO GUBESH		DERBURGH, INTO WILSON ROAD, DISTRICT ROAD, INTO CAREL



transport Department: Transport Province of KwaZulu-Natal GAZETTE

LGKZNG20-2024-AUG

REGION: ALL

12.8 22068T238N1W00051202 - MBUTSHANA TO RETIEF STREET (PIETERMARITZBURG)

FROM MBUTSHANA, INTO AND ALONG P399 INTO ZM109, INTO MR139, INTO SWEETWATERS ROAD, INTO SWARTKOP ROAD, INTO MAYORS WALK (M80), INTO AND ALONG BERG STREET TO THE RANK AT THE CORNER OF RETIEF AND BERG STREET.

OUTBOUND FROM RETIEF STREET TERMINAL INTO BERG STREET, LEFT INTO EAST STREET, LEFT INTO BOOM STREET, RIGHT INTO RETIEF STREET, LEFT INTO VICTORIA ROAD WHICH BECOMES WINSTON ROAD AND RIGHT INTO MAYORS WALK WHICH BECOMES SWARTKOP ROAD AND INTO SWEETWATERS ROAD (M80), INTO M139, INTO ZM109, INTO P399 AND PROCEED TO MBUTSHANA.

		transport Department:		GAZETTE		
2		Transport		LGKZNG20-2024-AUG		
	Allowing State	Province of KwaZulu-Natal		REGION: ALL		
1)	Application Nun	nber: APP0181245	2)	Gazette Number: LGKZNG20-2024-AUG		
3)	Applicant: LE ZO ID NO. 97102155 Association: EA		4)	Applicant Address: 208 ADELAARR ROAD EASTWOOD PMB 3200		
5)	Existing Licence ID NO. 62121003	e Holder: AT ZONDI 360085	6)	Existing Licence Holder Address: 208 ADELAARR ROAD EASTWOOD PIETERMARITZBURG KWA-ZULU NATAL 3201		
7)	Type of applicat	tion: DECEASED TRANSFER AND NEW OPERATING	8)	Operating Licence Number: LGKZN0403001575		
9) 11)	Vehicle Type: M Region: UMGUN		10)	1 X 9-16 (SEATED) + 0 (STANDING)		
12.1	2202KL2202KL00	0053256 - EASTWOOD (VIA MANNING AVENUE) TO FREEDOM	1 SQUAF	RE TERMINAL		
	INBOUND:FROM	EASTWOOD STARLING ROAD TERMINUS (KPR0182) TO FRE	EDOM			
		OUTBOUND FROM: FREEDOM SQUARE TERMINAL NO.2 OFF CHURCH (KPC001) TO EASTWOOD STARLING ROAD TERMINUS (KPR0182) ROUTE: OLD MARKET, LANGALIBALELE (LONGMARKET), MURPHY, CHURCH, MASUKWANA (EAST), MANNING, CHIEF MHLABUNZIMA (BAYNES DRIFT), KINGFISHER, STARLING.				
	ALTERNATE ROUTINGS INBOUND: A1. STARLING, G111-53, G111 74, RETURN G111-74, G111 53, STARLING, KINGFISHER, CHIEF MHLABUNZIMA (BAYNES DRIFT), SHEFFIELD, BIRMINGHAM, CHIEF MHLABUNZIMA (BAYNES DRIFT), MANNING, JABU NDLOVU (LOOP), RETIEF, CHURCH.A2. STARLING, G111-53, G111 74, RETURN G111-74, G111 53, STARLING, KINGFISHER, CHIEF MHLABUNZIMA (BAYNES DRIFT), SHEFFIELD, BIRMINGHAM, CHIEF MHLABUNZIMA (BAYNES DRIFT), MANNING, JABU NDLOVU (LOOP), BOSHOFF, CHURCH.B1. STARLING, G111-53, G111 74, RETURN G111-74, G11 53, STARLING, KINGFISHER, CHIEF MHLABUNZIMA (BAYNES DRIFT), MANNING, CHESTERFIELD, RETURN CHESTERFIELD, MANNING, JABU NDLOVU (LOOP), RETIEF, CHURCH. B2. STARLING, G111-53, G111 74, RETURN G111-74, G11 53, STARLING, KINGFISHER, CHIEF MHLABUNZIMA (BAYNES DRIFT), MANNING, CHESTERFIELD.					
	RETURN CHESTERFIELD, MANNING, JABU NDLOVU (LOOP), BOSHOFF, CHURCH. OUTBOUND:"A. OLD MARKET, LANGALIBALELE (LONGMARKET), MURPHY, CHURCH, RETIEF, LANGALIBALELE (LONGMARKET), MASUKWANA (EAST), MANNING, CHIEF MHLABUNZIMA (BAYNES DRIFT), KINGFISHER, STARLING. B.OLD MARKET, LANGALBALELE (LONGMARKET), MURPHY, CHURCH, RETIEF, LANGALIBELELE (LONGMARKET), MASUKWANA (EAST), MANNING, CHESTERFIELD.					
	RETURN CHESTERFIELD, MANNING, CHIEF MHLABUNZIMA (BAYNES DRIFT), KINGFISHER, STARLING. C. OLD MARKET, LANGALIBALELE (LONGMARKET), MASUKWANA (EAST), MANNING, CHIEF MHLABUNZIMA (BAYNES DRIFT, BIRMINGHAM, SHEFFIELD, CHIEF MHLABUNZIMA (BAYNES DRIFT), KINGFISHER, STARLING.					
12.2	2202KL2202KL00	0053257 - EASTWOOD (VIA OHRTMANN ROAD) TO FREEDOM	SQUAF	E TERMINAL		
	INBOUND: FROM STARLING, G111	/ EASTWOOD STARLING ROAD TERMINUS (KPR0182) TO FF 1 53, G111 74.	REEDOM	SQUARE TERMINAL NO.2 OFF CHURCH (KPC0001)ROUTE:		
	CHURCH.OUTBO (KPC0182)ROUT	DUND: FROM (ORIGIN): FREEDOM SQUARE TERMINAL NO.2	OFF CH	S DRIFT), MANNING, ORTHMANN, ECHO, MASUKWANA (EAST), URCH (KPC0001)TO EASTWOOD STARLING ROAD TERMINUS CH, MASUKWANA (EAST), ECHO, OHRTMANN, MANNING, CHIEF		
	DRIFT), MANNIN G111 74, G111 (LOOP), BOSHOI SHEFFIELD, BIR CHURCHB2. ST, BIRMINGHAM, C CHURCHC1. ST CHESTERFIELD,	G, OHRTMANN, ECHO, MASUKWANA (EAST), JABU NDLOVU 53, STARLING KINGFISHER, CHIEF MHLABUNZIMA (BAYNES FF.B1. STARLING, GI11 53, GI11 74, RETURN GI11 74, GI MINGHAM, CHIEF MHLABUNZIMA (BAYNES DRIFT), MANNING ARLING, GI11 53, GI11 74, RETURN GI11 74, GI11 53, ST HIEF MHLABUNZIMA (BAYNES DRIFT), MANNING, OHRTMAN ARLING, GI11 53, GI11 74, RETURN GI11 74, GI11 53, ST RETURN CHESTERFILED, MANNING, OHRTMANN, ECHO, M	(LOOP), DRIFT), 11 53, S 3, OHRT ARLING N, ECHC ARLING ASUKW	KINGFISHER, CHIEF MHLABUNZIMA (BAYNES DRIFT), MANNING,		
	MARKET, LANGA MANNING, CHES LANGALIBALELE	ALIBALELE (LONGMARKET), MURPHY, CHURCH, RETIEF, LAN	IGALIBA ABUNZI ELE OHF	J NDLOVU (LOOP), BOSHOFF, CHURCH.OUTBOUND:A1. OLD LELE (LONGMARKET), MASUKWANA (EAST), ECHO, OHRTMANN, MA (BAYNES DRIFT), KINGFISHER, STARLING.A2. OLD MARKET, TIMANN, MANNING, CHIEF MHLABUNZIMA (BAYNES DRIFT), ARLING.		



transport Department: Transport

GAZETTE LGKZNG20-2024-AUG

REGION: ALL

12.3 2202KL2202KL00053258 - PANORAMA TO FREEDOM SQUARE TERMINAL

PANORAMA GARDENS

PANORAMA GARDENS INBOUND: FROM ESSENWOOD/NAVAN BOULEVARD TERMINUS (KPR0171) TO FREEDOM SQUARE TERMINAL NO.2 OFF CHURCH ROUTE: ESSENWOOD, RETURN ESSENWOOD, NAVAN BOULEVARD (UP TO CHIEF MHLABUNZIMA BAYNES DRIFT. OUTBOUND: FROM FREEDOM SQUARE TERMINAL NO.2 OFF CHURCH (KPC0001) TO ESSENWOOD/ NAVAN BOULEVARD TERMINUS (KPR0171)ROUTE: OLD MARKET, LANGALIBALELE (LONGMARKET), MURPHY, CHURCH, BHAMBATHA (GREYTOWN), BIRMINGHAM, NAVAN BOULEVARD. ALTERNATING ROUTES: INBOUND: A.ESSENWOOD, RETURN ESSENWOOD, NAVAN BOULEVARD (UP TO CHIEF MHLABUNZIMA BAYNES DRIFT), RETURN NAVAN BOULEVARD BIRMINGHAM CHIEF MHLABUNZIMA (BAYNES DRIFT), RESSENWOOD, NAVAN BOULEVARD (UP TO CHIEF MHLABUNZIMA GAYNES DRIFT), RETURN NAVAN BOULEVARD BIRMINGHAM CHIEF MHLABUNZIMA (BAYNES DRIFT), RETURN NAVAN BOULEVARD BIRMINGHAM CHIEF MHLABUNZIMA (BAYNES DRIFT), RETURN NAVAN BOULEVARD BIRMINGHAM CHIEF MHLABUNZIMA (BAYNES DRIFT), CHURCH.C.ESSENWOOD. CHURCH.C.ESSENWOOD, RETURN ESSENWOOD, NAVAN BOULEVARD (UP TO CHIEF MHLABUNZIMA BAYNES DRIFT), RETURN NAVAN BOULEVARD BIRMINGHAM CHIEF MHLABUNZIMA (BAYNES DRIFT) MANNING, JABU NDLOVU (LOOP), BOSHOFF, CHURCH.OUTBOUND:A1. OLD MARKET, LANGALIBALELE (LONGMARKET), MASUKWANA (EAST), MANNING, CHIEF MHLABUNZIMA (BAYNES DRIFT), BIRMINGHAM, NAVAN BOULEVARD.A2. OLD MARKET, OLD MARKET, LANGALIBALELE (LONGMARKET), MASUKWANA (EAST), MANNING, CHESTERFIELD, RETURN CHESTERFIELD, MANNING, CHIEF MHLABUNZIMA (BAYNES DRIFT), BIRMINGHAM, NAVAN BOULEVARD.B1. OLD MARKET, LANGALIBALELE (LONGMARKET), MURPHY, CHURCH, MASUKWANA (EAST), MANNING, CHIEF MHLABUNZIMA (BAYNES DRIFT), BIRMINGHAM, NAVAN BOULEVARD.B2. OLD MARKET, LANGALIBALELE (LONGMARKET), MURPHY, CHURCH, MASUKWANA (EAST), MANNING, CHIEF MHLABUNZIMA (BAYNES DRIFT), BIRMINGHAM, NAVAN BOULEVARD.B2. OLD MARKET, LANGALIBALELE (LONGMARKET), MURPHY, CHURCH, MASUKWANA (EAST), MANNING, CHESTERFIELD, RETURN CHESTERFIELD, MANNING, CHIEF MHLABUNZIMA (BAYNES DRIFT), BIRMINGHAM, NAVAN BOULEVARD B1. OLD MARKET, LANGALIBALELE (LONGMARKET), MURPHY, CHURCH, MASUKWANA (EAST), MANNING, CHIEF MHLABUNZIMA (BAYNES DRIFT), BIRMINGHAM, NAVAN BOULEVARD.B2. OLD MARKET, LANGALIBALELE (LONGMARKET), MURPHY, CHURCH, MASUKWANA (EAST), MANNING, CHESTERFIELD, RETURN CHESTERFIELD, MANNING, CHIEF MHLABUNZIMA (BAYNES DRIFT), BIRMINGHAM, NAVAN BOULEVARD.

		transport Department: Transport Province of KwaZulu-Natal		GAZETTE LGKZNG20-2024-AUG REGION: ALL
1)	Application Num	iber: APP0181291	2)	Gazette Number: LGKZNG20-2024-AUG
3)	Applicant: RM N ID NO. 68080863 Association: JO		4)	Applicant Address: P O BOX 508 UMZINTO 4200
5)	Existing Licence ID NO. NOT APP	• Holder: NOT APPLICABLE LICABLE	6)	Existing Licence Holder Address: NOT APPLICABLE
7)	Type of applicat	ion: NEW OPERATING LICENCE	8)	Operating Licence Number: NOTAVAILABLE
9)	Vehicle Type: M	INIBUS	10)	1 X 15 (SEATED) + 0 (STANDING)
11)	Region: HARRY	GWALA		
12.1	IMPUNGA TO HIG WITH OWN PASS			TO AND ALONG R612 TO HIGHFLATS TAXI RANK AND RETURN STUARTVILLE, HLUTANKUNGU, GOXE NKAWINI, JOLIVET, NJANE
12.2	22067A21004R10	049320 - JOLIVET TO DURBAN		
	TURN LEFT TO J TO RANK 292C C JOIN WEST STR	OIN N2 FREEWAY AND PROCEED INTO M4 / ALBERT ON WARWICK AVENUE, DURBAN AND RETURN WITH I	LUTHULI HIGHV PASSENGERS F TO JOIN (M4) / A	NG R612 TO UMZINTO DROP IN UMZINTO, BACK TO R612 AND VAY, LEFT INTO SMITH STREET, RIGHT INTO WARWICK AVENUE ROM RANK 292C, WARWICK AVENUE DURBAN. TURN LEFT TO LBERT LUTHULI HIGHWAY INTO N2 FREEWAY, TURN LEFT AND
12.3	FROM APPROVE MA SHANELA, JA TURN RIGHT INT M4/ALBERT LUTH INTO WEST STR	ABULANE, UMHLOKLANEB, ALONG DIST ROAD D20 TC O UMZINTO (DROP ONLY) AND BACK INTO R612. TUF HULI HIGHWAY, LEFT INTO SMITH STREET, RIGHT IN	D TURN LEFT IN RN LEFT AT PAF TO WARWICK A	, MNGOMENI, ARD STORE, BHEKIZIZWE SGHAKAZILE, OGODWENI, JOLIVET AND TAKE R612. DROP ONLY AND PROCEED STRAIGHT RK RYNIE INTO N2 FREEWAY, AND PROCEED DIRECT INTO VENUE TO RANK 292 C ON WARWICK AVENUE AND RETURN. LEFT SHWAY, INTO THE SOUTH COAST FREEWAY (N2) AND PROCEED
12.4	FROM APPROVE	ITH PASSENGERS. START DROPPING IN KENTERTON		OP ONLY) STRAIGHT INTO UMZINTO AND RETURN ALONG THE HILE, NJANE R, JOLIVET, NKAWINI, GOXE HLUTHANKUNGU, NGU,

		transport Department: Transport Province of KwaZulu-Natal		GAZETTE LGKZNG20-2024-AUG REGION: ALL
1)	Application Num	nber: APP0181296	2)	Gazette Number: LGKZNG20-2024-AUG
3)	Applicant: RM N ID NO. 68080863 Association: JO		4)	Applicant Address: P O BOX 508 UMZINTO 4200
5)	Existing Licence ID NO. NOT APP	• Holder: NOT APPLICABLE ·LICABLE	6)	Existing Licence Holder Address: NOT APPLICABLE
7)	Type of applicat	ion: NEW OPERATING LICENCE	8)	Operating Licence Number: NOTAVAILABLE
9)	Vehicle Type: M	INIBUS	10)	1 X 15 (SEATED) + 0 (STANDING)
11)	Region: HARRY	GWALA		
12.1	IMPUNGA TO HIG WITH OWN PASS			TO AND ALONG R612 TO HIGHFLATS TAXI RANK AND RETURN STUARTVILLE, HLUTANKUNGU, GOXE NKAWINI, JOLIVET, NJANE
12.2	22067A21004R10	0049320 - JOLIVET TO DURBAN		
	TURN LEFT TO J TO RANK 292C C JOIN WEST STR	IOIN N2 FREEWAY AND PROCEED INTO M4 / ALBER ON WARWICK AVENUE, DURBAN AND RETURN WITH	T LUTHULI HIGHV I PASSENGERS F T TO JOIN (M4) / A	NG R612 TO UMZINTO DROP IN UMZINTO, BACK TO R612 AND WAY, LEFT INTO SMITH STREET, RIGHT INTO WARWICK AVENUE FROM RANK 292C, WARWICK AVENUE DURBAN. TURN LEFT TO LIBERT LUTHULI HIGHWAY INTO N2 FREEWAY, TURN LEFT AND
12.3	FROM APPROVE MA SHANELA, JA TURN RIGHT INT M4/ALBERT LUTI INTO WEST STR	ABULANE, UMHLOKLANEB, ALONG DIST ROAD D20 TO UMZINTO (DROP ONLY) AND BACK INTO R612. TU HULI HIGHWAY, LEFT INTO SMITH STREET, RIGHT II	TO TURN LEFT IN JRN LEFT AT PAF NTO WARWICK A	, MNGOMENI, ARD STORE, BHEKIZIZWE SGHAKAZILE, OGODWENI, JOLIVET AND TAKE R612. DROP ONLY AND PROCEED STRAIGHT 3K RYNIE INTO N2 FREEWAY, AND PROCEED DIRECT INTO VENUE TO RANK 292 C ON WARWICK AVENUE AND RETURN. LEFT 3HWAY, INTO THE SOUTH COAST FREEWAY (N2) AND PROCEED
12.4	FROM APPROVE	ITH PASSENGERS. START DROPPING IN KENTERTO		OP ONLY) STRAIGHT INTO UMZINTO AND RETURN ALONG THE AHILE, NJANE R, JOLIVET, NKAWINI, GOXE HLUTHANKUNGU, NGU,

ð		transport Department:		GAZETTE LGKZNG20-2024-AUG
4	Statistics Statist	Transport Province of KwaZulu-Natal		REGION: ALL
1)	Application Nun	nber: APP0181350	2)	Gazette Number: LGKZNG20-2024-AUG
3)	Applicant: SD M ID NO. 90010655 Association: TH		4)	Applicant Address: P.O BOX 323 HARDING 4680
5)	Existing Licence ID NO. 66091255	e Holder: BW SHEBI 502080	6)	Existing Licence Holder Address: P.O BOX 708 HARDING
				4680
7)			8)	Operating Licence Number: LGKZN1003000580
9) 11)	Vehicle Type: M Region: UGU-O0		10)	1 X 15 (SEATED) + 0 (STANDING)
12.1	22026D22026D00	0052013 - HARDING TAXI RANK TO WEZA SAWMILL.		
	STREET UNTIL Y	(OU APPROACH THE LIVINGSTONE / HAWKINS STREET II IG N2 AND TURN LEFT (WEZA ROAD) INTO APPROVED TA	NTERSECT	ACHING THE INTERSECTION, TURN LEFT INTO LIVINGSTONE ION; TURN RIGHT INTO HAWKINS STREET LEADING TO N2. N SAWMILL. OFFLOAD, LOAD AND RETURN ALONG THE FORWARD
12.2	22026D21004R10	0052004 - HARDING TAXI RANK TO DURBAN.		
	APPROVED TAXI RANK IN HARDING, TURN LEFT TO FIELD STREET UPON REACHING THE INTERSECTION, TURN LEFT INTO LIVINGSTONE STREET UNTIL APPROACHING LIVINGSTONE / HAWKINS STREET INTERSECTION, TURN RIGHT INTO HAWKINS STREET LEADING TO N2. PROCEED ALONG N2 AND TURN TO THE RIGHT (EAST) PROCEED AND TURN LEFT INTO JOYNER ROAD, TURN LEFT INTO PROSPECTON ROAD, TURN RIGHT TO WILCOX ROAD, TURN RIGHT TO OLD MAIN ROAD (TE HUIS), TURN RIGHT TO MOBENI ROAD JOIN HIMALAYAS ROAD (PENDLEBURY ROAD), TO RANK 59A (OFFLOAD & LOAD), (SWINTON ROAD), PROCEED TO N2 UNTIL YOU JOIN SMITH STREET, WARWICK AVENUE, OLD DUTCH ROAD, CENTENARY UNTIL YOU JOIN SMITH STREET, WARWICK AVENUE, OLD DUTCH ROAD, CENTENARY UNTIL YOU REACH RANK B. OFFLOAD, LOAD AND RETURN ALONG THE FORWARD ROUTE IN REVERSE.			
12.3	22026D22026D00	0052007 - HARDING TAXI RANK TO IZINGOLWENI.		
	FROM APPROVED TAXI RANK IN HARDING, TURN LEFT INTO FIELD STREET UPON REACHING THE INTERSECTION YOU TURN LEFT INTO LIVINGSTONE STREET UNTIL YOU APPROACH THE LIVINGSTONE / HAWKINS STREET INTERSECTION; TURN RIGHT INTO HAWKINS STREET LEADING TO N2. PROCEED ALONG NZAND TURN TO THE RIGHT (LAST) PROCEED UNTIL YOU TURN TO THE RIGHT INTO APPROVED TAXI RANK IN IZINGOLWENI. OFFLOAD, LOAD AND RETURN ALONG THE FORWARD ROUTE IN REVERSE.			
12.4	22026D22068T10	0052008 - HARDING TAXI RANK TO PIETERMARITZBURG.		
	APPROACHING LEFT (WEST) PR PIETERMARITZE	THE LIVINGSTONE / HAWKINS STREET INTERSECTION A ROCEED UNTIL TURNING RIGHT TO R56. PROCEED ALON	ND TURN F G R56 AND N LEFT INT	O COMMERCIAL ROAD UNTIL JOINING LONGMARKET STREET INTO
	ONLY DROP OFF	F AT MZIMKHULU, IXOPO AND RICHMOND.		
12.5	22026D22024E10	0052009 - HARDING TAXI RANK TO KOKSTAD.		
	STREET UNTIL Y PROCEED ALON	OU APPROACH THE LIVINGSTONE / HAWKINS STREET II	NTERSECT	EACHING THE INTERSECTION, TURN LEFT INTO LIVINGSTONE ION TURN RIGHT INTO HAWKINS STREET LEADING TO N2. OVED TAXI RANK IN KOKSTAD TAXI RANK OFFLOAD, LOAD AND
12.6	22026D22026D00	0052010 - HARDING TAXI RANK TO EGUGWINI.		
	STREET UNTIL A PROCEED ALON	APPROACHING THE LIVINGSTONE / HAWKINS STREET IN	TERSECTION	ACHING THE INTERSECTION, TURN LEFT INTO LIVINGSTONE DN; TURN RIGHT INTO HAWKINS STREET LEADING TO N2. IE LEFT TO UMZIMKULU ROAD AND PROCEED INTO APPROVED JTE IN REVERSE.
12.7		0052014 - HARDING TAXI RANK TO KWA MBOTHO.		
	STREET UNTIL A ALONG N2 AND	FROM APPROVED TAXI RANK IN HARDING TURN LEFT TO FIELD STREET UPON REACHING THE INTERSECTION TURN LEFT INTO LIVINGSTONE STREET UNTIL APPROACHING THE LIVINGSTONE / HAWKINS STREET INTERSECTION, TURN RIGHT INTO HAWKINS STREET LEADING TO N2. PROCEED ALONG N2 AND TURN RIGHT (EAST), PROCEED INTO APPROVED TAXI RANK IN KWAMBOTHO. OFFLOAD, LOAD AND RETURN ALONG THE FORWARD ROUTE IN REVERSE.		
12.8	22026D22026D00	0052016 - HARDING TAXI RANK TO NYUSWA.		
	STREET UNTIL Y PROCEED ALON	FROM APPROVED TAXI RANK IN HARDING TURN LEFT TO FIELD STREET UPON REACHING THE INTERSECTION, YOU TURN LEFT INTO LIVINGSTONE STREET UNTIL YOU APPROACH THE LIVINGSTONE / HAWKINS STREET INTERSECTION; TURN RIGHT INTO HAWKINS STREET LEADING TO N2. PROCEED ALONG N2 AND TURN RIGHT (EAST), PROCEED INTO APPROVED TAXI RANK IN NYUSWA. OFFLOAD, LOAD AND RETURN ALONG THE FORWARD ROUTE IN REVERSE.		
12.9	22026D22026D00	0052021 - HARDING TO UMZIMKHULU.		
		ED TAXI RANK IN HARDING PROCEED ALONG HAWKINS S AND RETURN ALONG THE FORWARD ROUTE IN REVER		O N2, JOIN R56 TO APPROVED TAXI RANK UMZIMKHULU.
12.10	22026D22026D00	0052022 - HARDING TO BIZANA.		
		PROVED TAXI RANK IN BIZANA IN THE EASTERN CAPE. (N2, PROCEED UNTIL YOU JOIN GUNDRIFT/BIZANA, AND TURN LEFT .OAD AND RETURN ALONG THE FORWARD ROUTE FORWARD

-

		transport	GAZETTE		
Q		Department:	LGKZNG20-2024-AUG		
		Transport			
	ALL SAUL	Province of KwaZulu-Natal	REGION: ALL		
12.11	AND TURN LEF FLAGSTAFF (DF	T TOWARDS UMTATA AND TURN LEFT INTO R61 (ROP OFF), PROCEED ALONG R61 TO LUSIKISIKI T	NG PROCEED ALONG HAWKINS STREET INTO N2, PROCEED AND PASS KOKSTAD PHAKADE) PROCEDD AND TURN RIGHT AT MAGUSHENI AND PROCEED TO AXI RANK. OFFLOAD, LOAD AND RETURN ALONG THE FORWARD ROUTE IN REVERSE. TURN LEFT AND JOIN HARDING ROAD AT THE NOMLACU TURN OFF AND PROCEED		
12.12	22026D22067A1	0052006 - HARDING TO PORT SHEPSTONE			
	UNTIL APPROA ALONG N2, TUF	CHING THE LIVINGSTONE / HAWKINS STREET INT	EET UPON REACHING THE INTERSECTION, TURN LEFT INTO LIVINGSTONE STREET ERSECTION, AND TURN RIGHT INTO HAWKINS STREET LEADING TO N2. PROCEED ROVED TAXI RANK IN PORT SHEPSTONE. OFFLOAD, LOAD AND RETURN ALONG THE		
12.13	FROM APPROV STREET UNTIL ALONG N2 AND	APPROACHING THE LIVINGSTONE / HAWKINS ST	STREET UPON REACHING THE INTERSECTION, YOU TURN LEFT INTO LIVINGSTONE REET INTERSECTION; TURN RIGHT INTO HAWKINS STREET LEADING TO N2. PROCEED D TAXI RANK IN IKHWEZI (WEZA ROAD). OFFLOAD, LOAD AND RETURN ALONG THE		
12.14	22026D22026D0	0052015 - HARDING TO SANTOMBE			
	STREET UNTIL	APPROACHING LIVINGSTONE / HAWKINS STREET TURN RIGHT (EAST), PROCEED INTO APPROVED	STREET UPON REACHING THE INTERSECTION, TURN LEFT INTO LIVINGSTONE INTERSECTION, TURN RIGHT INTO HAWKINS STREET LEADING TO N2. PROCEED TAXI RANK IN SANTOMBE. OFFLOAD, LOAD AND RETURN ALONG THE FORWARD		
12.15	22026D22026D0	0052017 - HARDING TO RIETVLEI			
	STREET UNTIL ALONG N2 AND	APPROACHING THE LIVINGSTONE/HAWKINS STR	STREET UPON REACHING THE INTERSECTION, TURN LEFT INTO LIVINGSTONE EET INTERSECTION; TURN RIGHT INTO HAWKINS STREET LEADING TO N2. PROCEED I56 (MANUBER) AND TURN RIGHT AND PROCEED INTO APPROVED TAXI RANK IN ROUTE IN REVERSE.		
12.16	22026D22026D0	0052018 - HARDING TO NGUNJINI			
	STREET UNTIL PROCEED ALO	YOU APPROACH THE LIVINGSTONE / HAWKINS S	STREET UPON REACHING THE INTERSECTION, YOU TURN LEFT INTO LIVINGSTONE TREET INTERSECTION; TURN RIGHT INTO HAWKINS STREET LEADING TO N2. J TURN TO THE RIGHT AT SINGISI ROAD AND PROCEED INTO APPROVED TAXI RANK ARD ROUTE IN REVERSE.		
12.17	22026D22026D0	0052019 - HARDING TO KWA-GQIGQA			
	UNTIL APPROA STREET TURN	FROM APPROVED TAXI RANK IN HARDING TURN LEFT TO FIELD STREET UPON REACHING THE INTERSECTION, LEFT INTO LIVINGSTONE STREET UNTIL APPROACHING THE LIVINGSTONE / HAWKINS STREET INTERSECTION, TURN RIGHT INTO HAWKINS STREET LEADING TO N2. AT HAWKINS STREET TURN LEFT AND PROCEED ALONG BIZANA ROAD UNTIL YOU TURN TO THE LEFT TO KWA-GQIGQA ROAD P327 AND PROCEED INTO APPROVED TAXI RANK. OFFLOAD, LOAD AND RETURN ALONG THE FORWARD ROUTE IN REVERSE.			
12.18	22026D22026D0	0052020 - HARDING TO KWAMACHI			
	FROM APPROVED TAXI RANK IN HARDING TURN TO FIELD STREET UPON REACHING THE LIVINGSTONE / FIELD STREET INTERSECTION, YOU TURN LEFT INTO LIVINGSTONE STREET UNTIL YOU APPROACH THE LIVINGSTONE / HAWKINS STREET YOU TURN TO THE LEFT AND PROCEED WITH BIZANA ROAD UNTIL YOU TURN TO THE LEFT TO KWAMACHI ROAD P58 AND PROCEED INTO APPROVED TAXI RANK. OFFLOAD, LOAD AND RETURN ALONG THE FORWARD ROUTE IN REVERSE.				
12.19	THEN TURN LE	0052024 - FROM APPROVED TAXI RANK IN HARDI FT INTO N2 TOWARDS UMTATA, TURN LEFT INTO D AND RETURN ALONG THE FORWARD ROUTE IN	NG PROCEED ALONG HAWKINS STREET INTO N2, PROCEED TOWARDS KOKSTAD R61 (PHAKADE) PROCEED INTO APPROVED TAXI RANK IN FLAGSTAFF. REVERSE.		
	ALTERNATIVEL HARDING.	Y: TURN AT MAGUSHENI (R61) TOWARDS BIZANA	, TURN LEFT AND JOIN HARDING ROAD AT THE NOMLACU TURN OFF PROCEED TO		
12.20	-	0052026 - HARDING TO JOHANNESBURG			
	21. FROM APPROVED TAXI RANK HARDING PROCEED ALONG HAWKINS STREET INTO N2, JOIN R56, PASS UMZIMKHULU, RICHMOND, THORNVILLE, AND JOIN ALEXANDRA ROAD INTO COMMERCIAL STREET IN PIETERMARITZBURG, JOIN N3 AND PASS HOWICK, MOOI RIVER, HARRISMITH, WARDEN, VILLIERS, HEIDELBERG, BOKSBURG, SPRUIT, ALBERTON AND JOINING M2 TO RISSIK STREET AND TURN RIGHT INTO DE VILLIERS IN JOHANNESBURG PARK CITY TAXI RANK AND PROCEED INTO APPROVED TAXI RANK IN JOHANNESBURG. OFFLOAD, LOAD AND RETURN ALONG THE FORWARD ROUTE IN REVERSE.				
12.21	22026D22026D0	0052011 - HARDING TO KWA-JALI			
	STREET UNTIL PROCEED ALO	APPROACHING THE LIVINGSTONE / HAWKINS ST	STREET UPON REACHING THE INTERSECTION, TURN LEFT INTO LIVINGSTONE REET INTERSECTION; AND TURN RIGHT INTO HAWKINS STREET LEADING TO N2. TURNING TO THE LEFT (WEZA ROAD), PROCEED AGAIN INTO APPROVED TAXI RANK 'ORWARD ROUTE IN REVERSE.		
12.22	22026D7204W6	10052027 - HARDING TO WELKOM			
	AND JOIN ALEX	ANDRA ROAD INTO COMMERCIAL STREET IN PIE HLEHEM, SENEKAL, WINBURG, JOIN R73 TO VIRG	WKINS STREET INTO N2, JOIN R56, PASS UMZIMKHULU, RICHMOND, THORNVILLE, TERMARITZBURG, JOIN N3 AND PASS HOWICK, MOOI RIVER, HARRISMITH, JOIN N5 INIA INTO WELKOM TAXI RANK. OFFLOAD, LOAD AND RETURN ALONG THE FORWARD		

	Departr Transpo			GAZETTE LGKZNG20-2024-AUG REGION: ALL
1) 3)	Application Number: APP0181356 Applicant: NE MLAMBO ID NO. 9006055448086 Association: VRYHEID TAXI ASSOCIATION		2) 4)	Gazette Number: LGKZNG20-2024-AUG Applicant Address: P.O BOX 1086 VRYHEID 3100
5)	Existing Licence Holder: Z ID NO. 6506100869080	W MLAMBO	6)	Existing Licence Holder Address: P.O. BOX 1086 VRYHEID
7)	Type of application: RENE	WAL AND DECEASED TRANSFER	8)	3100 Operating Licence Number: LGKZN0803000012
7) 9)	Vehicle Type: MINIBUS		8) 10)	1 X 15 (SEATED) + 0 (STANDING)
11)	Region: ZULULAND			
12.1	FROM VRYHEID PLAZA TAX		VRYHEID PLAZ	A TAXI RANK IN VRYHEID INTO STRETCH CRESCENT ROAD, TURN (ATHI POST OFFICE AND CONTINUE TO MSAHWENI STORE TAXI
12.2	2100M12100M100047987 - VI	RYHEID PLAZA TO SKOLBERG		
	FROM VRYHEID PLAZA TAX LEFT INTO SKOLBERG TAXI		GHT INTO EMME	T STREET, JOIN R33, CONTINUE WITH THE SAME ROAD AND TURN
12.3	2207J52209R300047990 - VR	YHEID PLAZA TO ZUNGWINI		
	FROM VRYHEID PLAZA TAXI RANK, INTO UTRECHT STREET, CONTINUE WITH THE SAME ROAD AND JOIN P34/4 CONTINUE WITH THE SAME ROAD AND TURN LEFT INTO D349 TO ZUNGWINI TAXI RANK AND RETURN. CONDITION: PICKING UP OR SETTING DOWN OF PASSENGERS ONLY PERMITTED AT RANKS AND AUTHORISED TAXI STOPS.			
12.4	2100M12207J500047986 - VF	YHEID PLAZA TO DANNY DALTON		
	FROM VRYHEID PLAZA TAX DALTON AND RETURN ALO		JE WITH THE SA	ME ROAD, JOIN R34, CONTINUE WITH THE SAME ROAD, TO DANNY
12.5	2207J52207J500047993 - VR	(HEID TO SKHWEBEZI		
		RANK INTO CRESCENT ROAD TURN LE HWEBEZI TAXI RANK DIRECT AND RETU		NTINUE WITH THE SAME ROAD THEN TURN RIGHT INTO R618
12.6	2207J62207J500192577 - BH	EKUZULU TAXI RANK TO VRYHEID.		
	AND TURN RIGHT INTO VRY TURN LEFT INTO WEST STF	HEID PLAZA TAXI RANK DIRECT AND RE	TURN, TURN RIG AND TURN LEFT	NT CONTINUE WITH THE SAME ROAD AND JOIN CHURCH STREET, GHT INTO CHURCH STREET, CONTINUE WITH THE SAME ROAD I INTO SOUTH STREET, CONTINUE WITH THE SAME ROAD AND IRECT AND RETURN.
12.7	2100M11000FT10047692 - VF	YHEID TO WANDERERS & WOLMARANS	(WANDERERS a	& WOLMARANS)
	STREET, LEFT INTO JOUBEI PASSING GREYLINGSTAD T	RT STREET, THEN RIGHT AGAIN INTO PI HEN RIGHT TO R51 PASSING BALFOUR	ENAAR STREET, TO JOIN N3 PAS	REET, INTO R34 AND TURN RIGHT INTO N11 INTO LAINGSNEK IN VOLKRUST, THEN CONTINUE WITH R23 PAST STANDERTON, SING HEIDELBERG TURN LEFT TO M2 WEST, TURN INTO RISSIK JRG, AND RETURN USING THE SAME ROUTE
12.8	2207J52202DH10121011 - VF	YHEID TO LADYSMITH		
	FROM VRYHEID PLAZA TAX PASS GLENCOE, CONTINUE AND RETURN USING THE SA	WITH THE SAME ROAD AND JOIN N11 A	I R34 WITH BECO ND CONTINUE V	DME R33 CONTINUE WITH SAME ROAD PASS DUNDEE JOIN R602 VITH THE SAME ROAD UNTIL REACHING LADYSMITH TAXI RANK,
12.9		YHEID PLAZA TAXI RANK TO NONGOMA		
				TO R66, CONTINUE WITH THE SAME ROAD, TURN RIGHT INTO IG R66 INTO NONGOMA TAXI RANK AND RETURN USING THE SAME
12.10	2100M12206YW10047695 - V	RYHEID PLAZA TAXI RANK TO MAHLABA	THINI	
		TO CHURCH STREET, INTO R34 CONTINU ATHINI THEN PROCEED TO MASHONA TA		ME ROAD TURN LEFT INTO R66 AND CONTINUE WITH R66, THEN ETURN USING THE SAME ROUTE
12.11	2100M121005B10047696 - VF	YHEID PLAZA TAXI RANK TO EMPANGE	NI	
		IN LEFT TO NKWALINI, CONTINUE THE S		EFT INTO EAST STREET INTO R34 AND CONTINUE WITH THE SAME TURN RIGHT INTO EMPANGENI TAXI RANK AND RETURN.
12.12	2100M12206LS10047697 - VF	RYHEID PLAZA TAXI RANK TO DURBAN		
	PASS GINGINDLOVU TILL JO AND TURN RIGHT INTO LEO	DIN N2 PROCEED ALONG N2, PASS BALL PARD STREET THEN JOIN BEREA ROAD INTO NEW DURBAN STATION TAXI RANK	ITO THEN CONT	UE ALONG R34, PASS MELMOTH JOINING R66, PASS ESHOWE, INUE ALONG THE COAST THEN TURN LEFT INTO UMGENI ROAD O NEW MARKET TURN INTO OLD FORT ROAD THEN TURN LEFT

		transport	GAZETTE			
		Department:	LGKZNG20-2024-AUG			
		Transport				
	AUTORIAN SALAR	Province of KwaZulu-Natal	REGION: ALL			
12.13	2100M12100HB1	0047698 - VRYHEID PLAZA TO PONGOLA				
		PLAZA TAXI RANK INTO STRETCH CRESCEN LEFT INTO N2 AND PROCEED UNTIL REACH	IT, TURN LEFT INTO R69, CONTINUE ALONG R69, PASS LOUWSBURG, CONTINUE ALONG ING PONGOLA TAXI RANK, AND RETURN.			
	RETURN JOURN	EY: SAME AS FORWARD.				
12.14	2100M12207J810	047699 - VRYHEID PLAZA TO PAULPIETTERS	BURG.			
		PLAZA TAXI RANK INTO STRETCH CRESCEN T INTO PAULPIETTERSBURG TAXI RANK.	T ROAD, TURN LEFT INTO R69, TURN LEFT INTO P34/4, CONTINUE WITH THE SAME ROAD			
	RETURN.					
	TURN RIGHT INT	PLAZA TAXI RANK, INTO CHURCH STREET, 1 O PAULPIETTERSBURG TAXI RANK AND RE EY: SAME AS FORWARD JOURNEY.	URN RIGHT INTO EMMET STREET, JOIN R33, CONTINUE WITH THE SAME ROAD AND TURN.			
12.15	2100M121004P1	0047700 - VRYHEID PLAZA TAXI RANK TO DU	NDEE.			
		PLAZA TAXI RANK, TURN RIGHT INTO CHUR RN RIGHT INTO DUNDEE TAXI RANK AND RE	CH STREET, CONTINUE ALONG CHURCH STREET, JOIN R34 BECOMING R33, INTO AND FURN.			
	RETURN JOURNEY: SAME AS FORWARD JOURNEY.					
12.16	2207J52100M100047988 - VRYHEID PLAZA TO HLOBANE.					
	FROM VRYHEID TAXI RANK.	PLAZA TAXI RANK INTO STRETCH CRESCEN	T ROAD, TURN LEFT INTO R69 AND TURN RIGHT INTO P49 AND PROCEED TO HLOBANE			
12.17	2207J52207GY10	2207J52207GY10121010 - VRYHEID TO NQUTHU.				
		FROM VRYHEID TAXI RANK INTO CHURCH STREET AND JOIN R34,CONTINUE WITH THE SAME ROAD AND TURN LEFT AT BLOOD RIVER INTO P54,CONTINUE WITH THE SAME ROAD AND TURN LEFT INTO NQUTHU TAXI RANK.				
	RETURN JOURN	EY: SAME AS FORWARD JOURNEY.				
	TURN RIGHT INT		HEN TURN LEFT INTO EAST STREET AND JOIN R34 CONTINUE WITH THE SAME ROAD AND ITO EMONDLO AND CONTINUE PASS MONDLO AND TURN LEFT INTO P54 CONTINUE WITH			
	RETURN JOURN	EY SAME AS FORWARD JOURNEY.				
12.18	2207J52207EP10	121012 - VRYHEID TO NKANDLA.				
	BLOODRIVER,CO		ND JOIN R34,CONTINUE WITH THE SAME ROAD AND TURN LEFT INTO P54 AT HU CONTINUE WITH THE SAME ROAD AND TURN RIGHT INTO FORT LUWIS,CONTINUE			
	RETURN JOURN	EY: SAME AS FORWARD JOURNEY.				
12.19	2100M12100F51	0047694 - VRYHEID PLAZA TAXI RANK TO NE	NCASTLE.			
		TAXI RANK INTO CHURCH STREET, INTO R33 IING ALLEN STREET, PROCEED INTO NEWCA	TURN RIGHT AT BLOOD RIVER, PASS UTRCHT, THEN TURN LEFT INTO R23 THEN TURN ISTLE TAXI RANK AND RETURN.			
	RETURN JOURN	EY: SAME AS FORWARD JOURNEY.				
12.20	KZN601NS10160	- VRYHEID TO ERMELO				
	PROCEED WITH TURN LEFT TO E	R33 AND TURN LEFT INTO N2, CONTINUE WI	TURN LEFT INTO R69, TURN LEFT INTO P34/4 CONTINUE WITH PAULPIETERSBURGH TH N2 INTO PIET RETIEF, CONTINUE WITH N2 INTO ERMELO, VOORTREKKER (N2) AND D OF THAT STREET AND TURN RIGHT, THEN TURN LEFT WITH SLUITER STREET, THEN			

		transport Department: Transport Province of KwaZulu-Natal		GAZETTE LGKZNG20-2024-AUG REGION: ALL
1)	Application Nur	nber: APP0181367	2)	Gazette Number: LGKZNG20-2024-AUG
3)	Applicant: NE M ID NO. 90060554 Association: VF		4)	Applicant Address: P.O BOX 1086 VRYHEID 3100
5)	Existing Licence ID NO. 65061008	e Holder: ZW MLAMBO 369080	6)	Existing Licence Holder Address: P.O. BOX 1086 VRYHEID
				3100
7)	Type of applicat	tion: RENEWAL AND DECEASED TRANSFER	8)	Operating Licence Number: LGKZN0803001409
9)	Vehicle Type: M	INIBUS	10)	1 X 14 (SEATED) + 0 (STANDING)
11)	Region: ZULUL/	AND		
12.2	TURN LEFT INTO CONDITION: PICKING UP OR 2209R32209R30	PLAZA TAXI RANK, INTO UTRECHT STREET, CONTINUE D 0349 TO ZUNGWINI TAXI RANK AND RETURN. SETTING DOWN OF PASSENGERS ONLY PERMITTED AT 0047992 - CHARTER SERVICE TAXI RANK TO POINTS WITHIN THE PROVINCE OF KWAZ	RANKS AN	
12.3	2100M12207J810 FROM VRYHEID	0047699 - VRYHEID PLAZA TO PAULPIETTERSBURG.		ITO R69, TURN LEFT INTO P34/4, CONTINUE WITH THE SAME ROAD
	TURN RIGHT IN	PLAZA TAXI RANK, INTO CHURCH STREET, TURN RIGHT TO PAULPIETTERSBURG TAXI RANK AND RETURN. IEY: SAME AS FORWARD JOURNEY.	INTO EMM	ET STREET, JOIN R33, CONTINUE WITH THE SAME ROAD AND
12.4		0047988 - VRYHEID PLAZA TO HLOBANE.		
	FROM VRYHEID TAXI RANK.	PLAZA I AXI HANK INTO STRETCH CRESCENT ROAD, TU	JRN LEFT IN	ITO R69 AND TURN RIGHT INTO P49 AND PROCEED TO HLOBANE
12.5	1. PASSENGERS 2.ON THE IN BO STATION TAXI F 3.ON THE RETU 4.ENTRY OR RA SUPPLIED TO TI 5.WITHOUT HAV ACT 22 OF 2000 BE SUPPLIED TI 6. RANK PERMIT 7.PICKING UP O	UND TRIP DURBAN, NO PASSENGERS MAY BE PICKED U IANK. RN TRIP TO VRYHEID, NO PASSENGERS MAY BE SET DC NKING ON PRIVATE PROPERTY IS NOT PERMITTED WITH HE BOARD. ING ENTERED INTO AN AGREEMENT WITH OTHER OPEF THE PICKING UP OR SETTING DOWN OF PASSENGERS D THE BOARD.	IP EN ROUT OWN UNTIL HOUT WRIT RATOR ON / ON SUCH F R: DURBAN, AT RANKS A	TEN PERMISSION OF THE LANDLORD, A COPY OF WHICH MUST BE A COMMON ROUTE, AS CONTEMPLATED BY SECTION 88 (2)(B) OF ROUTE IS NOT PERMITTED. A COPY OF SUCH AGREEMENT MUST JOHANNESBURG, EMPANGENI, NEWCASTLE AND PONGOLA. IND AUTHORISED TAXI STOPS.

	transport Department: Transport Province of KwaZulu-Natal		GAZETTE LGKZNG20-2024-AUG REGION: ALL
1)	Application Number: APP0181375	2)	Gazette Number: LGKZNG20-2024-AUG
3)	Applicant: NE MLAMBO ID NO. 9006055448086 Association: VRYHEID TAXI ASSOCIATION	4)	Applicant Address: P.O.BOX 1086 VRYHEID 3100
5)	Existing Licence Holder: ZW MLAMBO ID NO. 6506100869080	6)	Existing Licence Holder Address: P.O. BOX 1086 VRYHEID
7)	Type of application: DECEASED TRANSFER	8)	3100 Operating Licence Number: LGKZN0803000539
7) 9)	Vehicle Type: MINIBUS	0) 10)	1 X 15 (SEATED) + 0 (STANDING)
9) 11)	Region: ZULULAND	10)	
12.1	2209R32209R300047992 - CHARTER SERVICE		
12.1	FROM VRYHEID TAXI RANK TO POINTS WITHIN THE PROVINCE OF KW	/A7I _NATAI	
12.2	2100M11000FT10047692 - VRYHEID TO WANDERERS & WOLMARANS (
	FROM RAILWAY STATION, TURN RIGHT INTO STRETCH CRESCENT, T STREET, LEFT INTO JOUBERT STREET, THEN RIGHT AGAIN INTO PIEN PASSING GREYLINGSTAD THEN RIGHT TO R51 PASSING BALFOUR TO STREET, INTO DE VILLIERS, INTO WANDERERS STREET,TAXI RANK IN	O CHURCH ST NAAR STREET, D JOIN N3 PAS	REET, INTO AAND TURN RIGHT INTO N11 INTO LAINGSNEK IN VOLKRUST, THEN CONTINUE WITH R23 PAST STANDERTON, SING HEIDELBERG TURN LEFT TO M2 WEST,TURN INTO RISSIK
12.3	2207J52202DH10121011 - VRYHEID TO LADYSMITH FROM VRYHEID PLAZA TAXI RANK INTO CHURCH STREET AND JOIN F PASS GLENCOE, CONTINUE WITH THE SAME ROAD AND JOIN N11 AN	R34 WITH BECO D CONTINUE V	DME R33 CONTINUE WITH SAME ROAD PASS DUNDEE JOIN R602 VITH THE SAME ROAD UNTIL REACHING LADYSMITH TAXI RANK,
10.4	AND RETURN USING THE SAME ROUTE		
12.4	2207J52100FK10047693 - VRYHEID PLAZA TAXI RANK TO NONGOMA FROM VRYHEID PLAZA TAXI RANK INTO STRETCH CRESCENT ROAD, TURN LEFT INTO R66, CONTINUE WITH THE SAME ROAD, TURN RIGHT INTO R618, PASS NGOME POLICE STATION THEN TURN RIGHT INTO R66, PROCEED ALONG R66 INTO NONGOMA TAXI RANK AND RETURN USING THE SAME ROUTE		
12.5	2100M12206YW10047695 - VRYHEID PLAZA TAXI RANK TO MAHLABATI	HINI	
	FROM PLAZA TAXI RANK INTO CHURCH STREET, INTO R34 CONTINUE TURN RIGHT INTO MAHLABATHINI THEN PROCEED TO MASHONA TAX		
12.6	2100M121005B10047696 - VRYHEID PLAZA TAXI RANK TO EMPANGENI		
	FROM VRYHEID PLAZA TAXI RANK IN VRYHEID INTO STRETCH CRESC ROAD, PASS MELMOTH TURN LEFT TO NKWALINI, CONTINUE THE SAI RETURN JOURNEY: SAME AS FORWARD JOURNEY.		
12.7	2100M12206LS10047697 - VRYHEID PLAZA TAXI RANK TO DURBAN		
	FROM VRYHEID PLAZA TAXI RANK LEFT INTO EAST STREET INTO R34 AND CONTINUE ALONG R34, PASS MELMOTH JOINING R66, PASS ESHOWE, PASS GINGINDLOVU TILL JOIN N2 PROCEED ALONG N2, PASS BALLITO THEN CONTINUE ALONG THE COAST THEN TURN LEFT INTO UMGENI ROAD AND TURN RIGHT INTO LEOPARD STREET THEN JOIN BEREA ROAD, CONTINUE INTO NEW MARKET TURN INTO OLD FORT ROAD THEN TURN LEFT INTO UMGENI ROAD AGAIN INTO NEW DURBAN STATION TAXI RANK AND RETURN. RETURN JOURNEY: SAME AS FORWARD JOURNEY		
12.8	2100M12100HB10047698 - VRYHEID PLAZA TO PONGOLA		
	FROM VRYHEID PLAZA TAXI RANK INTO STRETCH CRESCENT, TURN R69 THEN TURN LEFT INTO N2 AND PROCEED UNTIL REACHING PON		
	RETURN JOURNEY: SAME AS FORWARD.		
12.9	2100M12207J810047699 - VRYHEID PLAZA TO PAULPIETTERSBURG. FROM VRYHEID PLAZA TAXI RANK INTO STRETCH CRESCENT ROAD, AND TURN RIGHT INTO PAULPIETTERSBURG TAXI RANK.	TURN LEFT IN	TO R69, TURN LEFT INTO P34/4, CONTINUE WITH THE SAME ROAD
	RETURN.		
	FROM VRYHEID PLAZA TAXI RANK, INTO CHURCH STREET, TURN RIG TURN RIGHT INTO PAULPIETTERSBURG TAXI RANK AND RETURN. RETURN JOURNEY: SAME AS FORWARD JOURNEY.	HT INTO EMMI	ET STREET, JOIN R33, CONTINUE WITH THE SAME ROAD AND
12.10	2100M121004P10047700 - VRYHEID PLAZA TAXI RANK TO DUNDEE.		
	FROM VRYHEID PLAZA TAXI RANK, TURN RIGHT INTO CHURCH STREI ALONG R33, TURN RIGHT INTO DUNDEE TAXI RANK AND RETURN.	ET, CONTINUE	ALONG CHURCH STREET, JOIN R34 BECOMING R33, INTO AND
	RETURN JOURNEY: SAME AS FORWARD JOURNEY.		
12.11	2207J52100M100047988 - VRYHEID PLAZA TO HLOBANE. FROM VRYHEID PLAZA TAXI RANK INTO STRETCH CRESCENT ROAD,		
	TAXI RANK.		

		transport Department: Transport Province of KwaZulu-Nata	GAZETTE LGKZNG20-2024-AUG REGION: ALL
12.12	2207J52207GY10	121010 - VRYHEID TO NQUTHU.	
		TAXI RANK INTO CHURCH STREET AN WITH THE SAME ROAD AND TURN LEF	ID JOIN R34,CONTINUE WITH THE SAME ROAD AND TURN LEFT AT BLOOD RIVER INTO T INTO NQUTHU TAXI RANK.
RETURN JOURNEY: SAME AS FORWARD JOURNEY.			
FROM VRYHEID PLAZA TAXI RANK INTO CHURCH STREET THEN TURN LEFT INTO EAST STREET AND JOIN R34 CO TURN RIGHT INTO P463 CONTINUE WITH THE SAME ROAD INTO EMONDLO AND CONTINUE PASS MONDLO AND T THE SAME ROAD AND TURN LEFT INTO NQUTHU TAXI RANK.		OAD INTO EMONDLO AND CONTINUE PASS MONDLO AND TURN LEFT INTO P54 CONTINUE WITH	
	RETURN JOURN	EY SAME AS FORWARD JOURNEY.	
12.13 2207J52207EP10121012 - VRYHEID TO NKANDLA.			
	FROM VRYHEID PLAZA TAXI RANK INTO CHURCH STREET, AND JOIN R34, CONTINUE WITH THE SAME ROAD AND TURN LEFT INTO P54 AT BLOODRIVER, CONTINUE WITH THE SAME ROAD AND TURN RIGHT INTO FORT LUWIS, CONTINUE WITH THE SAME ROAD UNTIL NKANDLA TAXI RANK.		
	RETURN JOURN	EY: SAME AS FORWARD JOURNEY.	
12.14	2100M12100F510	0047694 - VRYHEID PLAZA TAXI RANK	TO NEWCASTLE.
			TO R33 TURN RIGHT AT BLOOD RIVER, PASS UTRCHT, THEN TURN LEFT INTO R23 THEN TURN NEWCASTLE TAXI RANK AND RETURN.
	RETURN JOURN	EY: SAME AS FORWARD JOURNEY.	

	transport Department: Transport Province of KwaZulu-Natal		GAZETTE LGKZNG20-2024-AUG REGION: ALL		
1)	Application Number: APP0181388	2)	Gazette Number: LGKZNG20-2024-AUG		
3)	Applicant: NE MLAMBO ID NO. 9006055448086 Association: VRYHEID TAXI ASSOCIATION	4)	Applicant Address: P.O BOX 1086 VRYHEID 3100		
5)	Existing Licence Holder: ZW MLAMBO ID NO. 6506100869080	6)	Existing Licence Holder Address: P.O. BOX 1086 VRYHEID		
			3100		
7)	Type of application: DECEASED TRANSFER	8)	Operating Licence Number: LGKZN0803000526		
9) 11)	Vehicle Type: MINIBUS Region: ZULULAND	10)	1 X 15 (SEATED) + 0 (STANDING)		
11)	2209R32209R300047992 - CHARTER SERVICE				
	FROM VRYHEID TAXI RANK TO POINTS WITHIN THE PROVINCE OF KW				
12.2					
	FROM RAILWAY STATION, TURN RIGHT INTO STRETCH CRESCENT, TO CHURCH STREET, INTO R34 AND TURN RIGHT INTO N11 INTO LAINGSNEK STREET, LEFT INTO JOUBERT STREET, THEN RIGHT AGAIN INTO PIENAAR STREET, IN VOLKRUST, THEN CONTINUE WITH R23 PAST STANDERTON, PASSING GREVLINGSTAD THEN RIGHT TO R51 PASSING BALFOUR TO JOIN N3 PASSING HEIDELBERG TURN LEFT TO M2 WEST, TURN INTO RISSIK STREET, INTO DE VILLIERS, INTO WANDERERS STREET, TAXI RANK IN JOHANNESBURG, AND RETURN USING THE SAME ROUTE				
12.3	2207J52202DH10121011 - VRYHEID TO LADYSMITH				
	FROM VRYHEID PLAZA TAXI RANK INTO CHURCH STREET AND JOIN R PASS GLENCOE, CONTINUE WITH THE SAME ROAD AND JOIN N11 AND AND RETURN USING THE SAME ROUTE	34 WITH BEC D CONTINUE V	OME R33 CONTINUE WITH SAME ROAD PASS DUNDEE JOIN R602 WITH THE SAME ROAD UNTIL REACHING LADYSMITH TAXI RANK,		
12.4	2207J52100FK10047693 - VRYHEID PLAZA TAXI RANK TO NONGOMA				
	FROM VRYHEID PLAZA TAXI RANK INTO STRETCH CRESCENT ROAD, TURN LEFT INTO R66, CONTINUE WITH THE SAME ROAD, TURN RIGHT INTO R618, PASS NGOME POLICE STATION THEN TURN RIGHT INTO R66, PROCEED ALONG R66 INTO NONGOMA TAXI RANK AND RETURN USING THE ROUTE				
12.5	2100M12206YW10047695 - VRYHEID PLAZA TAXI RANK TO MAHLABATH	IINI			
	FROM PLAZA TAXI RANK INTO CHURCH STREET, INTO R34 CONTINUE TURN RIGHT INTO MAHLABATHINI THEN PROCEED TO MASHONA TAX				
12.6	2100M121005B10047696 - VRYHEID PLAZA TAXI RANK TO EMPANGENI				
	FROM VRYHEID PLAZA TAXI RANK IN VRYHEID INTO STRETCH CRESC ROAD, PASS MELMOTH TURN LEFT TO NKWALINI, CONTINUE THE SAM RETURN JOURNEY: SAME AS FORWARD JOURNEY.				
12.7	2100M12206LS10047697 - VRYHEID PLAZA TAXI RANK TO DURBAN				
	FROM VRYHEID PLAZA TAXI RANK LEFT INTO EAST STREET INTO R34 PASS GINGINDLOVU TILL JOIN N2 PROCEED ALONG N2, PASS BALLITO AND TURN RIGHT INTO LEOPARD STREET THEN JOIN BEREA ROAD, C INTO UMGENI ROAD AGAIN INTO NEW DURBAN STATION TAXI RANK A RETURN JOURNEY: SAME AS FORWARD JOURNEY	O THEN CONT	INUE ALONG THE COAST THEN TURN LEFT INTO UMGENI ROAD		
12.8	2100M12100HB10047698 - VRYHEID PLAZA TO PONGOLA				
	FROM VRYHEID PLAZA TAXI RANK INTO STRETCH CRESCENT, TURN I R69 THEN TURN LEFT INTO N2 AND PROCEED UNTIL REACHING POND				
	RETURN JOURNEY: SAME AS FORWARD.				
12.9	2100M12207J810047699 - VRYHEID PLAZA TO PAULPIETTERSBURG.				
	FROM VRYHEID PLAZA TAXI RANK INTO STRETCH CRESCENT ROAD, AND TURN RIGHT INTO PAULPIETTERSBURG TAXI RANK.	TURN LEFT IN	TO R69, TURN LEFT INTO P34/4, CONTINUE WITH THE SAME ROAD		
	RETURN.				
	FROM VRYHEID PLAZA TAXI RANK, INTO CHURCH STREET, TURN RIGI TURN RIGHT INTO PAULPIETTERSBURG TAXI RANK AND RETURN. RETURN JOURNEY: SAME AS FORWARD JOURNEY.	HT INTO EMM	ET STREET, JOIN R33, CONTINUE WITH THE SAME ROAD AND		
12.10	2100M121004P10047700 - VRYHEID PLAZA TAXI RANK TO DUNDEE.				
	FROM VRYHEID PLAZA TAXI RANK, TURN RIGHT INTO CHURCH STREE ALONG R33, TURN RIGHT INTO DUNDEE TAXI RANK AND RETURN.	ET, CONTINUE	ALONG CHURCH STREET, JOIN R34 BECOMING R33, INTO AND		
	RETURN JOURNEY: SAME AS FORWARD JOURNEY.				

		transport Department: Transport Province of KwaZulu-Natal	GAZETTE LGKZNG20-2024-AUG REGION: ALL	
12.11	2207J52207GY10	0121010 - VRYHEID TO NQUTHU.		
		TAXI RANK INTO CHURCH STREET AND JOIN WITH THE SAME ROAD AND TURN LEFT INTO I	R34,CONTINUE WITH THE SAME ROAD AND TURN LEFT AT BLOOD RIVER INTO NQUTHU TAXI RANK.	
	RETURN JOURN	IEY: SAME AS FORWARD JOURNEY.		
	FROM VRYHEID PLAZA TAXI RANK INTO CHURCH STREET THEN TURN LEFT INTO EAST STREET AND JOIN R34 CONTINUE WITH THE SAME ROAD ANI TURN RIGHT INTO P463 CONTINUE WITH THE SAME ROAD INTO EMONDLO AND CONTINUE PASS MONDLO AND TURN LEFT INTO P54 CONTINUE WITH THE SAME ROAD AND TURN LEFT INTO NQUTHU TAXI RANK.			
	RETURN JOURN	EY SAME AS FORWARD JOURNEY.		
12.12	2207J52207EP10	0121012 - VRYHEID TO NKANDLA.		
	BLOODRIVER,C		D JOIN R34,CONTINUE WITH THE SAME ROAD AND TURN LEFT INTO P54 AT IU CONTINUE WITH THE SAME ROAD AND TURN RIGHT INTO FORT LUWIS,CONTINUE	
	RETURN JOURN	EY: SAME AS FORWARD JOURNEY.		
12.13	2100M12100F51	0047694 - VRYHEID PLAZA TAXI RANK TO NEW	CASTLE.	
		TAXI RANK INTO CHURCH STREET, INTO R33 NING ALLEN STREET, PROCEED INTO NEWCAS	FURN RIGHT AT BLOOD RIVER, PASS UTRCHT, THEN TURN LEFT INTO R23 THEN TURN STLE TAXI RANK AND RETURN.	
	RETURN JOURN	IEY: SAME AS FORWARD JOURNEY.		

-

Department: Transport LGKZNG20-2024-AUG Province of KwaZulu-Natal LGKZNG20-2024-AUG 1 Application Number: APP0181395 2) Gazette Number: LGKZNG20-2024-AUG 3) Applicant: NE MLAMBO ID NO. 9006055448086 4) Applicant Address: P.O. BOX 1086 Association: VRYHEID TAXI ASSOCIATION 4) Applicant Address: P.O. BOX 1086 VRYHEID 3100 5) Existing Licence Holder: ZW MLAMBO ID NO. 6506100869080 6) Existing Licence Holder Address: P.O. BOX 1086 9) 7) Type of application: DECEASED TRANSFER 8) Operating Licence Number: LGKZN0803000531 9) Vehicle Type: MINIBUS 10) 1 X 15 (SEATED) + 0 (STANDING) 11) Region: ZULULAND 10) 1 X 15 (SEATED) + 0 (STANDING) 12.1 2207J52100FK10047693 - VRYHEID PLAZA TAXI RANK TO NONGOMA FROM RPLAZA TAXI RANK INTO STRETCH CRESCENT ROAD, TURN LEFT INTO R66, CONTINUE WITH THE SAME ROAD, TURN RIGHT INTO R618, PASS NGOME POLICE STATION THEN TURN RIGHT INTO R66, PROCEED ALONG R66 INTO NONGOMA TAXI RANK AND RETURN USING THE S/ ROUTE 2100M12200FW10047695 - VRYHEID PLAZA TAXI RANK TO MAHLABATHINI FEGN PLAZA TAXI RANK INTO CHURCH STREET, INTO R94 CONTINUE WITH THE SAME ROAD TURN LEFT INTO R66 AND CONTINUE WITH R66, THE TURN RIGHT INTO MAHLABATHINI THEN PROCEED TO MASHONA TAXI RANK AND RETURN USING THE SAME ROUTE 12.2	1		transport		GAZETTE
Control of Contro	2				
Intervention Province of Nazzuranization 1) Application Number: APP0181395 2) Gazette Number: LGKZNG20-2024-AUG 3) Application: KM EMBO B NO: 500005544006 4) Application Address: P.O. BOX 1066 5) Existing Licence Holder: ZW MLAMBO D NO: 500010589090 6) Existing Licence Holder Address: P.O. BOX 1066 5) Existing Licence Holder: ZW MLAMBO D NO: 5000100589000 6) Existing Licence Holder Address: P.O. BOX 1067 7) Type of application: DECEASED TRANSFER 8) Operating Licence Holder Address: P.O. BOX 1067 9) Vehicle Type: MINIBUS 10) 1 X 15 (SEATED) + 0 (STANDING) 111 Region: ZU,ULAND 3100 121 2207/52100FK10047680 - VIPHEID PLAZA TAXI RAW TO NONGOMA FROM WYHEID PLAZA TAXI RAW KINO STRETCH CRESCENT ROAD, TURN LEFT INTO Res, CONTINUE WITH THE SAME ROAD TURN LEFT INTO Res AND CONTINUE WITH RES AND ROUTE 122 2100M12200YW10047665 - VIPHEID PLAZA TAXI RAW TO MAHLABATHINI FROM WYHEID PLAZA TAXI RAW KINO CHURCH STREET, INTO RES ADD TURN LEFT INTO RES AND CONTINUE WITH RES AND ROUTE 123 2100M12200W10047665 - VIPHEID PLAZA TAXI RAW TO MAHLABATHINI FROM WYHEID PLAZA TAXI RAW KINO CHURCH STREET TWO TO MAHLABATHINI THEN RROCCED TO MASIANA TAXI RAW KINO RETURN USING THE SAME ROAD TURN LEFT INTO RES ADDOCE <th>2</th> <th></th> <th></th> <th></th> <th></th>	2				
37 Applicant: He MLANBO Association: VRYHEID TAXI ASSOCIATION 4 Applicant Address: P O BOX 1086 VRYHEID TAXI ASSOCIATION 50 Existing Leence Holder: ZW MLAMBO ID NO. 6506100869080 6) Existing Leence Holder Address: P O. BoX 1086 VRYHEID 51 Existing Leence Holder: ZW MLAMBO ID NO. 6506100869080 6) Existing Leence Holder Address: P O. BoX 1086 VRYHEID 51 Existing Leence Holder: ZW MLAMBO ID NO. 6506100869080 6) Existing Leence Holder Address: P O. BoX 1086 VRYHEID 51 Type of application: DECEASED TRANSFER 9) Operating Licence Number: LGKZN0803000531 51 Region: ZULULAND 10 1 X 15 (SEATED) + 0 (STANDING) 111 Region: ZULULAND 10 1 X 15 (SEATED) + 0 (STANDING) 122 2000M/2009Wold7865 - VRYHEID PLAZA TAXI RANK NTO NAHLABATHNI FROM PLAZA TAXI RANK NTO CHURCH STREET, INTO R84 CONTUNE WITH THE SAME ROAD TURN LEFT INTO R84 AND CONTINUE WITH R86, THE TURN RIGHT INTO MALABATHNI THEM PROCEED TO MASHON TAXI RANK AND RETURN LEFT INTO R84 AND CONTINUE WITH R86, THE TURN RIGHT INTO MALABATHNI THEM PROCEED TO MASHON TAXI RANK AND RETURN LEFT INTO R84 AND CONTINUE WITH R86, THE TURN RIGHT INTO MALABATHNI THEM PROCEED TO MASHON TAXI RANK AND RETURN LEFT INTO R84 AND CONTINUE WITH R86, THE TURN RIGHT INTO MALABATHNI THEM PROCEED TO MASHON TAXI RANK AND RETURN LEFT INTO R84 AND CONTINUE WITH R86, THE TURN RIGHT INTO LEAST RANK IN THE THE DIVES THE TO NEW AMAD RETURN LEFT INTO R84 AND CONTINUE WITH R86, THE TURN RIGHT INTO MALET RANK		AND	Province of KwaZulu-Natal		REGION: ALL
10 ID No. 600605548066 Y PC 6 DX 1086 Association: YRMEID TAXI ASSOCIATION YRMEID 3100 3100 5) Existing Licence Holder: XV MLAMBO 6) Existing Licence Holder Address: P.O. BOX 1086 7) Type of application: DECEASED TRANSFER 6) Operating Licence Number: LGKZN0803000531 9) Vehicle Type: MINBUS 10) 1 X 15 (SEATED) + 0 (STANDING) 121 2207JS2100FK10047693 - VRYHEID PLAZA TAXI RANK TO NONGOMA TAXI RANK AND RETURN USING THE SAME ROAD, TURN RIGHT INTO Rest, PASS NOAVE POLICE STATION THEN TURN RIGHT INTO Res, PROCEED LINDG Res, CONTINUE WITH THE SAME ROAD, TURN RIGHT INTO Rest, PASS NOAVE POLICE STATION THEN TURN RIGHT INTO Res, PROCEED LINDG Res, CONTINUE WITH THE SAME ROAD TURN RIGHT INTO Rest, PASS NOAVE POLICE STATION THEN TURN RIGHT RIGHT AND RES POLICE DIA MS ROAD TURN LEFT INTO Res AND CONTINUE WITH RES. THE TURN RIGHT INTO MALABATININ THEN RESCENT TO RAY ONTITUE THE SAME ROAD TURN LEFT INTO RES AND CONTINUE WITH RES. THE TURN RIGHT INTO MALABATININ THEN RIGHT DUTG STEETCH CRESCENT TURN LEFT INTO EAST STREET INTO RES AND CONTINUE WITH RES. THE TURN RIGHT RIGHT RIGHT RIGHT RIGHT RIGHT INTO EMPANCEN 12.3 2100M12200FYHOD TAZA TAXI RANK NO DURINE THE SAME ROAD AND TURN RIGHT INTO EMPANCENT TAXI RANK AND RETURN. 12.4 2100M1220ES10047697 - VRYHEID PLAZA TAXI RANK TO DURDAN 12.4 2100M1220ES10047697 - VRYHEID PLAZA TAXI RANK NO DURINE HE SAME ROAD AND TURN RIGHT INTO	1)	Application Nur	nber: APP0181395	2)	Gazette Number: LGKZNG20-2024-AUG
Association: VRYHEID TAXI ASSOCIATION VRYHEID 3100 5) Existing Licence Holder: 2W MLAMBO 6) Existing Licence Holder Address: P.O. BOX 1066 7) Type of application: DECEASED TRANSFER 6) Operating Licence Number: LGKZN0803000531 9) Vehicle Type: MINIBUS 10) 1 X 15 (SEATED) + 0 (STANDING) 11 Region: ZULULAND 10) 1 X 15 (SEATED) + 0 (STANDING) 121 2207/52/00FK10047683 - VRYHEID PLAZA TAXI RANK NTO NONGOMA Region: ZULULAND 121 2207/52/00FK10047683 - VRYHEID PLAZA TAXI RANK NTO NONGOMA Region: ZULULAND 121 2207/52/00FK10047683 - VRYHEID PLAZA TAXI RANK NTO STRETCH CRESCENT ROAD, TURN LEFT INTO R66, CONTINUE WITH THE SAME ROAD TURN RIGHT INTO R618, PASS NGOME POLICE STATION THEN TURN RIGHT INTO R68, PROCEED ALONG R66 INTO NONGOMA TAXI RANK AND RETURN USING THE SAME ROAD TURN LEFT INTO R64 AND CONTINUE WITH R66, THE TURN VIEWED PLAZA TAXI RANK NOT OLINCENT ENTER: INTO R64 AODTURN LEFT INTO R64 AND CONTINUE WITH R66, THE TURN VIEWED PLAZA TAXI RANK NOT OLINCENT CRESCENT. TURN LEFT INTO R64 AND CONTINUE WITH R66, THE TURN VIEWED PLAZA TAXI RANK RANG REPORCEED TO MASHONA TAXI RANK AND RETURN. 123 21000M12000801007667 - VRYHEID PLAZA TAXI RANK KTO CHEROSCENT. TURN LEFT INTO R64 AND CONTINUE WITH THE SAME ROAD AND TURN RIGHT INTO R64, RANK AND RETURN. 124 21000M120060107667 - VRYHEID PLAZA TAXI RANK KO DERANCEN 1250 21000M120076007667 - VRYHEID PLAZA T	3)			4)	
5) Existing Licence Holder 2W MLAMBO 6) Existing Licence Holder Address: P.O. 8508 1086 VRYHEID 7) Type of application: DECEASED TRANSFER 8) Operating Licence Number: LGKZN0803000531 9) Vehicle Type: MINIBUS 10) 1 X 15 (SEATED) + 0 (STANDING) 112 2207.052100FK10047893 - VRYHEID PLAZA TAXI RANK TO NONGOMA FROM NYHEID PLAZA TAXI RANK INTO STRETCH ORESCENT ROAD, TURN LEFT INTO Ref, CONTINUE WITH THE SAME ROAD, TURN NIGHT INTO Refs, PASS NGOME POLICE STATION THEN TURN RIGHT INTO Refs, FOCED2 ALONG Refs INTO NONGOMA TAXI RANK AND RETURN USING THE SAME ROAD, TURN NIGHT INTO Refs, PASS NGOME POLICE STATION THEN TURN RIGHT INTO Refs, FOCED2 ALONG Refs INTO NONGOMA TAXI RANK AND RETURN USING THE SAME ROAD TURN LEFT INTO RAG AND CONTINUE WITH REFS, THE ROUTE 122 2100M122059W10047895 - VRYHEID PLAZA TAXI RANK TO CANTANE WITH THE SAME ROAD TURN LEFT INTO RAG AND CONTINUE WITH REFS, THE ROUTE INTO SMALADATINIT CHE MPOCEDED TO MASHONA TAXI RANK AND RETURN USING THE SAME ROAD CONTINUE WITH REFS, THE ROUTE SAME MICHT TURN LEFT INTO RAG CONTINUE THE SAME ROAD AND TURN LEFT INTO RAG AND CONTINUE WITH REFS, TAXI RANK AND RETURN JOURNEY: SAME AS FORWARD JOURNEY. 124 2100M12205001047896 - VRYHEID PLAZA TAXI RANK TO DURBAN 124 2100M1220501047896 - VRYHEID PLAZA TAXI RANK AND DURBAN 124 2100M1220120010010011001000000000000000					
ID NO. 6506100869080 P.O. BÖX 1086 VRYHEID 3100 3100 7) Type of application: DECEASED TRANSFER 8) Operating Licence Number: LGK2N080300531 9) Vehicle Type: MINBUS 10) 1 X 15 (SEATED) + 0 (STANDING) 11) Region: ZULULAND 10) 1 X 15 (SEATED) + 0 (STANDING) 12.1 2207.6200F(1007893 - VRYHEID PLAZA TAXI RANK TO NONGOMA FIGM NYNHEID PLAZA TAXI RANK INTO STRETCH ORESCENT ROAD. TURN LEFT INTO R66, CONTINUE WITH THE SAME ROAD RETURN USING THE SAME ROAD ONGOMA TAXI RANK AND RETURN USING THE SAME ROAD TURN LEFT INTO ABS MONGOMA TAXI RANK AND RETURN USING THE SAME ROAD TURN LEFT INTO ABALABATHINI FROM FLAZA TAXI RANK INTO CHURCH STRETT. INTO R64 CONTINUE WITH THE SAME ROAD TURN LEFT INTO B66 AND CONTINUE WITH R66, THE TURN MIGHT INTO MARLABATHINI THEN PROCEED TO MASHONA TAXI RANK AND RETURN USING THE SAME ROAD 12.2 2100M12200FW10047695 - VRYHEID PLAZA TAXI RANK TO MAHLABATHINI FROM PLAZA TAXI RANK INTO CHURCH STRETT. INTO R54 CONTINUE WITH THE SAME ROAD TURN LEFT INTO B66 AND CONTINUE WITH THE SAME ROAD TURN NORTH E SAME ROAD TURN LEFT INTO ABALABATHINI THEN PROCEED TO MASHONA TAXI RANK AND RETURN USING THE SAME ROAD AND TURN RIGHT INTO CHURCH WITH THE SAME ROAD CONTINUE WITH THE SAME ROAD AND TURN LEFT INTO CARA AND CONTINUE WITH THE SAME ROAD AND TURN RIGHT INTO CHURCH WITH THE SAME ROAD AND TURN RIGHT INTO BERMINGENI TAXI RANK AND RETURN. 12.4 2100M12200310047697 - VRYHEID PLAZA TAXI RANK NO DURINEY. 12.4 2100M12200410047097 - VRYHEID PLAZA TAXI RANK NO DURDEY					
7) Type of application: DECEASED TRANSFER 8) Operating Licence Number: LGKZN0803000531 9) Vehicle Type: MINIBUS 10) 1 X 15 (SEATED) + 0 (STANDING) 11 Region: ZULULAND 10) 1 X 15 (SEATED) + 0 (STANDING) 12.1 2207J52100FK10047893 - VRYHEID PLAZA TAXI RANK TO NONGOMA FROM VRYHEID PLAZA TAXI RANK INTO STRETCH CRESCENT ROAD, TURN LEFT INTO R86, CONTINUE WITH THE SAME ROAD, TURN USING THE 37, ROUTE 12.2 2100M122080FW10047895 - VRYHEID PLAZA TAXI RANK TO MAHLABATHINI FROM PLAZA TAXI RANK INTO CHURCH STREET, INTO R84 CONTINUE WITH THE SAME ROAD TURN LEFT INTO R86 AND CONTINUE WITH R86, THE TURN RIGHT INTO CHARLABATHINI THEN PROCEED TO MASHOMA TAXI RANK ADD RETURN USING THE 36 AND CONTINUE WITH R86, THE ROAD, PASS MELMOTH TURN LEFT TO NEWALINI, CONTINUE THE SAME ROAD AND TURN LEFT INTO R34 AND CONTINUE WITH THE SAME ROAD AND TURN RIGHT INTO CR45 AND CONTINUE WITH R86, THE ROAD, PASS MELMOTH TURN LEFT INTO RAST STREET INTO R34 AND CONTINUE WITH R86, THE SAME ROAD AND TURN RIGHT INTO CHAR STREET INTO R34 AND RETURN. 12.4 2100M12200510047897 - VRYHEID PLAZA TAXI RANK TO BURBAN FROM VRYHEID PLAZA TAXI RANK MURY STREET INTO R34 AND CONTINUE ALONG R94, PASS MELMOTH JOINING R88, PASS ESHOWE, PASS GINGINDLOVU TULL JOIN N2 PROCEED JOUNG N2, PASS BALITO THE CONTINUE ALONG R94, PASS MELMOTH JOINING R98, PASS ESHOWE, PASS GINGINDLOVU TULL JOIN N2 PROCEED JULY AN RANK AND RETURN. FROM VRYHEID PLAZA TAXI RANK INTO STRETCH CRESCENT, TURN LEFT INTO R89, CONTINUE ALONG R96, PASS LOUWSBURG, CONTINUE RINGH INTO OLD F	5)			6)	P.O. BOX 1086
 9) Vehicle Type: MINIBUS 10) 1 X 15 (SEATED) + 0 (STANDING) 111 Region: ZULULAND 121 2207J52100FK10047683 - VRYHEID PLAZA TAXI RANK TO NONGOMA 121 2207J52100FK10047683 - VRYHEID PLAZA TAXI RANK TO STRETCH CRESCENT ROAD, TURN LEFT INTO R66, CONTINUE WITH THE SAME ROAD, TURN RIGHT INTO R66, PROCEED ALONG R66 INTO NONGOMA TAXI RANK AND RETURN USING THE SAR ROUTE 122 2100M122067W10047683 - VRYHEID PLAZA TAXI RANK TO MAHLABATHINI FROM PLAZA TAXI RANK INTO CHURCH STREET, INTO R34 CONTINUE WITH THE SAME ROAD TURN LEFT INTO R66 AND CONTINUE WITH R66, THE TURN INGTI TINTO ANALABATHINI THEN ROPCEED TO MASHOAN TAXI RANK AND RETURN USING THE SAME ROAD TURN LEFT INTO R66 AND CONTINUE WITH R66, THE TURN INGTI TINTO ANALABATHINI THEN ROPCEED TO MASHOAN TAXI RANK AND RETURN USING THE SAME ROAD TURN LEFT INTO R66 AND CONTINUE WITH R66, THE TURN INGTI TINTO ATAXI RANK INTO VIFIHE PROCEED TO MASHOAN TAXI RANK AND RETURN USING THE SAME ROUTE 123 2100M121005B10047698 - VRYHEID PLAZA TAXI RANK TO EMPANGENI FROM VRYHEID PLAZA TAXI RANK IN VRYHEID INTO STRETCH CRESCENT, TURN LEFT INTO EAST STREET INTO R34 AND CONTINUE WITH R54 RANG ADD TURN RIGHT INTO R34 AND CONTINUE WITH THE SAME ROUTE JOINING R66, PASS ESHOWE, PASS MELINGT TURN LEFT INTO R44 AND CONTINUE ALONG R94, PASS MELINGTH JOINING R66, PASS ESHOWE, PASS MENDINGT TURN LEFT INTO R44 AND CONTINUE ALONG R94, PASS MELINGTH JOINING R66, PASS ESHOWE, PASS MENDINGT TURN LEFT INTO R45 AND CONTINUE ALONG R94, PASS MELINGTH JOINING R66, PASS ESHOWE, PASS GAININTO NEW DURBAN STATICTER FARSES BALITO CHIENCENTINUE ALONG R69, PASS LOUWSBURG, CONTINUE ALONG R69 THEN TURN LEFT INTO R40 AND RETURN. RETURN AND RETURN. RETURN JOURNEY: SAME AS FORWARD JOURNEY 125 2100M12100H210047803 VRYHEID PLAZA TO PAULPIETTERSBURG. 126	_	Town of our lines			
 11) Region: ZÜLÜLAND 12.1 207J52100FK10047683 - VRYHEID PLAZA TAXI RANK TO NONGOMA FROM VRYHEID PLAZA TAXI RANK INTO STRETCH CRESCENT ROAD, TURN LEFT INTO R66, CONTINUE WITH THE SAME ROAD, TURN RIGHT INTO R618, PLASS NOOME POLICE STATION THEN TURN RIGHT INTO R69, FROCEED ALONG R66 INTO NONGOMA TAXI RANK AND RETURN USING THE SA ROUTE 2 2100M122067W10047685 - VRYHEID PLAZA TAXI RANK TO MAHLABATHINI FROM PLAZA TAXI RANK INTO CHURCH STREET, INTO R34 CONTINUE WITH THE SAME ROAD TURN LEFT INTO R66 AND CONTINUE WITH R66, THE TURN RIGHT INTO MAHLABATHINI THEN PROCEED TO MASHOMA TAXI RANK AND RETURN USING THE SAME ROUTE 12.3 2100M1220691W10047685 - VRYHEID PLAZA TAXI RANK TO BMANGAM TAXI RANK AND RETURN USING THE SAME ROUTE 12.4 2100M1220691W10047695 - VRYHEID PLAZA TAXI RANK TO COMPANIA TAXI RANK AND RETURN USING THE SAME ROUTE 12.3 2100M1220691W10047695 - VRYHEID PLAZA TAXI RANK TO DURBAN FROM VRYHEID PLAZA TAXI RANK IN VRYHEID INTO STRETCH CRESCENT, TURN LEFT INTO EAST STREET INTO R34 AND CONTINUE WITH THE SAME ROAD, PASS MELMOTH TURN LEFT ID NEWALINI, CONTINUE THE SAME ROAD AND TURN RIGHT INTO EMPANGEMI TAXI RANK AND RETURN. 12.4 2100M12206910047697 - VRYHEID PLAZA TAXI RANK TO DURBAN FROM VRYHEID PLAZA TAXI RANK LEFT INTO RS5 STREET INTO R34 AND CONTINUE ALONG R34, PASS MELMOTH JOINING R66, PASS ESHOWE, PASS GINGINDLOVI TLL JOIN NE PROCEED ALONG NE, PASS BALITO THEN CONTINUE ALONG R59, PASS LOUWSBURG, CONTINUE AND RETURN LEFT INTO UMAGEN ROAD. 12.5 2100M12200H10047689 - VRYHEID PLAZA TAXI RANK AND RETURN AND RETURN. 12.5 2100M12100H10047689 - VRYHEID PLAZA TO PONGOLA 12.6 2100M122073810047689 - VRYHEID PLAZA TAXI RANK AND RETURN. 12.6 2100M122073810047689 - VRYHEID PLAZA TAXI RANK AND RETURN AND RETURN. 12.6 2100M122073810047689 - VRYHEID PLAZA TAXI RANK ND CHETCH CRESCENT ROAD, TURN LEFT INTO R89, TURN LEFT IN				,	
 12.1 2207JS2100FK10047693 - VRYHEID PLAZA TAXI RANK TO NONGOMA 12.1 2207JS2100FK10047693 - VRYHEID PLAZA TAXI RANK INTO STRETCH CRESCENT ROAD. TURN LEFT INTO R86, CONTINUE WITH THE SAME ROAD, TURN RIGHT INTO R80, PROCEED ALONG R66 INTO NONGOMA TAXI RANK AND RETURN USING THE S/ ROUTE 12.2 2100H1205YW10047865 - VRYHEID PLAZA TAXI RANK TO MAHLABATHINI 12.0 PLAZA TAXI RANK INTO CHURCH STREET, INTO R84 CONTINUE WITH THE SAME ROAD TURN LEFT INTO R66 AND CONTINUE WITH R66, THE TURN RIGHT INTO MAHLABATHINI THEN PROCEED TO MASHONA TAXI RANK AND RETURN USING THE SAME ROAD TURN LEFT INTO R66 AND CONTINUE WITH R66, THE TURN RIGHT INTO MAHLABATHINI THEN PROCEED TO MASHONA TAXI RANK AND RETURN USING THE SAME ROAD TURN LEFT INTO R66 AND CONTINUE WITH R66, THE TURN RIGHT INTO MAHLABATHINI THEN PROCEED TO MASHONA TAXI RANK AND RETURN USING THE SAME ROAD TURN LEFT INTO R66 AND CONTINUE WITH THE SAME ROAD AND TURN RIGHT INTO MAHLABATHINI THEN PROCEED TO MASHONA TAXI RANK AND RETURN USING THE SAME ROAD AND TURN RIGHT INTO R64 AND CONTINUE WITH THE SAME ROAD AND TURN RIGHT INTO MAHLABATHINI THEN PROCEED TO NOWALINI. CONTINUE THE SAME ROAD AND TURN RIGHT INTO EMPANGENI TAXI RANK AND RETURN. RETURN JUDINING RME AS FORWARD JOURNEY. 12.4 2100M12208LS10047897 - VRYHEID PLAZA TAXI RANK TO DURBAN 12.4 2100M12208LS10047897 - VRYHEID PLAZA TAXI RANK ND DRETT INTO R44 AND CONTINUE ALONG R34, PASS MELMOTH JOINING R66, PASS ESHOWE, PASS GININID(JUTI ILL JOIN N2 PROCEED ALONG R. PASS BALLING THE CONTINUE ALONG R44, PASS MELMOTH JOINING R66, PASS ESHOWE, PASS GININID(JUTI ILL JOIN N2 PROCEED ALONG R. PASS AS LOU WIDH RET INTO LEOPARD STREET THEY JOIN BEREA ROAD, CONTINUE ALONG R469, PASS LOUWSBURG, CONTINUE AND TURN RIGHT INTO LEOPARD STREET THEY JOIN BEREA ROAD, CONTINUE ALONG R469, PASS LOUWSBURG, CONTINUE AND TURN LEFT INTO LEOPARD STREET THEY JOIN BEREA ROAD, CONTINUE ALONG R469, PASS LOUWSBURG, CONTINUE AND TURN NIGHT INN LEFT INTO LEOPARD STREET THEY JOIN BEREA ROAD, AND TURN NIGHT INN		••		10)	1×10 (SEATED) + 0 (STAINDING)
 FROM VPYHEID PLZZ TAXI RANK INTO STRETCH CRESCENT ROAD, TURN LEFT INTO R66, CONTINUE WITH THE SAME ROAD, TURN RIGHT INTO R618, PASS NGOME POLICE STATION THEN TURN RIGHT INTO R66, PROCEED ALONG R66 INTO NONGOMA TAXI RANK AND RETURN USING THE SAR OUTE 210001122097W10047696 - VRYHEID PLAZA TAXI RANK TO MAHLABATHINI FROM PLZZA TAXI RANK INTO CHURCH STREET, INTO R34 CONTINUE WITH THE SAME ROAD TURN LEFT INTO R66 AND CONTINUE WITH R66, THE TURN RIGHT INTO MAHLABATHINI THEN PROCEED TO MASHOAN TAXI RANK AND RETURN USING THE SAME ROAD TURN LEFT INTO R64 AND CONTINUE WITH R66, THE TURN RIGHT INTO MAHLABATHINI THEN PROCEED TO MASHOAN TAXI RANK AND RETURN USING THE SAME ROAD TURN LEFT INTO R64 AND CONTINUE WITH THE SA ROAD, PASS MELMOTH TURN LEAT TURN CAN AND CONTINUE WITH THE SAME ROAD AND TURN RIGHT INTO MAHLABATHINI THEN PROCEED TO MASHOAN TAXI RANK AND RETURN USING THE SAME ROAD AND TURN RIGHT INTO RANK AND RETURN. RETURN JOURNEY. SAME AS FORWARD JOURNEY. 21000112200LS10047697 - VRYHEID PLAZA TAXI RANK TO DURBAN FROM VRYHEID PLAZA TAXI RANK LEFT INTO EAST STREET INTO R64 AND CONTINUE ALONG R34, PASS MELMOTH JOINING R66, PASS ESHOWE, PASS GINGINDLOW TILL JOIN N2 PROCEED ALONG N2. PASS BALLITO THEN CONTINUE ALONG R34, PASS MELMOTH JOINING R66, PASS ESHOWE, PASS GINGINDLOW TILL JOIN N2 PROCEED ALONG N2. PASS BALLITO THEN CONTINUE ALONG R44, PASS MELMOTH JOINING R66, PASS ESHOWE, PASS GINGINDLOW TILL JOIN N2 PROCEED ALONG N2. PASS BALLITO THEN CONTINUE ALONG R49, PASS LOUWSBURG, CONTINUE RET INTO UMAGEN ROAD AGAIN INTO VED UPARAMA JOURNEY. 2100M12200H310047699 - VRYHEID PLAZA TO PONGOLA FROM VRYHEID PLAZA TAXI RANK MAD DITTLE RACHING PONGOLA TAXI RANK, AND RETURN. RETURN JOURNEY: SAME AS FORWARD. 2100M12100H310047699 - VRYHEID PLAZA TO PAULPIETTERSBURG. FROM VRYHEID PLAZA TAXI RANK INTO STRETCH CRESCENT, TURN LEFT INTO R69, TURN LEFT INTO P34/4, CONTINUE WITH THE SAME ROAD AND RETURN. RETURN JOURNEY.	,			1A	
Reits, PASS MSGME POLICE STATION THEN TURN RIGHT INTO R66, PROCEED ALONG R66 INTO NONGOMA TAXI RANK AND RETURN USING THE SA ROUTE 122 2100M12206YW10047695 · VRYHEID PLAZA TAXI RANK TO MAHLABATHINI FROM PLAZA TAXI RANK INTO CHURCH STREET, INTO R34 CONTINUE WITH THE SAME ROAD TURN LEFT INTO R66 AND CONTINUE WITH R66, THE TURN RIGHT INTO MAHLABATHINI THEN PROCEED TO MASHOMA TAXI RANK AND RETURN USING THE SAME ROUTE 12.3 2100M121005B10047696 · VRYHEID PLAZA TAXI RANK NO EMPANGENI TROM VRYHEID PLAZA TAXI RANK IN VRYHEID INTO STRETCH CRESCENT, TURN LEFT INTO EAST STREET INTO R34 AND CONTINUE WITH THE SA ROAD, PASS MELMOTH TURN LEFT TO NKWALINI, CONTINUE THE SAME ROAD AND TURN RIGHT INTO EMPANGENI TAXI RANK AND RETURN. RETURN JOURNEY: SAME AS FORWARD JOURNEY. 12.4 2100M12200LS10047697 · VRYHEID PLAZA TAXI RANK TO DURBAN FROM VRYHEID PLAZA TAXI RANK LEFT INTO SATE TINTO R34 AND CONTINUE ALONG R34, PASS MELMOTH JOINING R66, PASS ESHOWE, PASS GINGINDLOVU TLL JOIN N2 PROCEED ALONG N2, PASS BALLITO THEN CONTINUE ALONG R34, PASS MELMOTH JOINING R66, PASS ESHOWE, NET UMN RIGHT INTO LEOPARD STREET THEN JOIN BEREFA ROAD, CONTINUE INTO NEW MARKET TURN INTO OLD FORT ROAD THEN TURN LEFT INTO UMGEN ROAD AGAIN INTO NEW DURBAN STATION TAXI RANK AND RETURN. RETURN JOURNEY: SAME AS FORWARD JOURNEY 12.5 2100M12100H10047698 · VRYHEID PLAZA TO PONGOLA FROM VRYHEID PLAZA TAXI RANK INTO STRETCH CRESCENT, TURN LEFT INTO R69, CONTINUE ALONG R69, PASS LOUWSBURG, CONTINUE ALONG R69 THEN TURN LEFT INTO N2 AND PROCEED UNTIL REACHING PONGOLA TAXI RANK, AND RETURN. RETURN JOURNEY: SAME AS FORWARD. 12.6 2100M12100H1047698 · VRYHEID PLAZA TO PONGOLA FROM VRYHEID PLAZA TAXI RANK INTO STRETCH CRESC					TO B66, CONTINUE WITH THE SAME BOAD, TUBN BIGHT INTO
 FROM PLAZA TAXI RANK INTO CHURCH STREET, INTO R34 CONTINUE WITH THE SAME ROAD TURN LEFT INTO R66 AND CONTINUE WITH R66, THE TURN RIGHT INTO MAHLABATHINI THEN PROCEED TO MASHONA TAXI RANK AND RETURN USING THE SAME ROUTE 12.3 2100M121005B10047696 - VRYHEID PLAZA TAXI RANK TO EMPANGENI TURN LEFT INTO EAST STREET INTO R34 AND CONTINUE WITH THE SAM ROAD, PASS MELMOTH TURN LEFT TO NKWALINI, CONTINUE THE SAME ROAD AND TURN RIGHT INTO EMPANGENI TAXI RANK AND RETURN. NOTIVELY TAXI RANK IN VRYHEID PLAZA TAXI RANK IN VRYHEID INTO STRETCH CRESCENT, TURN LEFT INTO EAST STREET INTO R34 AND CONTINUE WITH THE SAM ROAD, PASS MELMOTH TURN LEFT TO NKWALINI, CONTINUE THE SAME ROAD AND TURN RIGHT INTO EMPANGENI TAXI RANK AND RETURN. RETURN JOURNEY: SAME AS FORWARD JOURNEY. 12.4 2100M1220GLS10047696 - VRYHEID PLAZA TAXI RANK TO DURBAN FROM VRYHEID PLAZA TAXI RANK LEFT INTO EAST STREET INTO R34 AND CONTINUE ALONG R34, PASS MELMOTH JOINING R66, PASS ESHOWE, PASS GINGINDLOVU TILL JOIN N2 PROCEED ALONG N2, PASS BALLITO THEN CONTINUE ALONG R44, PASS MELMOTH JOINING R66, PASS ESHOWE, NTO NUR RIGHT INTO LEOPARD BTREET THEN. JOIN BEREF THEN JURIN ENTO CONTINUE ALONG R54, PASS MELMOTH JOINING R66, PASS ESHOWE, NTO NUR RIGHT INTO LEOPARD BTREET THEN JOIN PLAZA TAXI RANK AND RETURN. RETURN JOURNEY: SAME AS FORWARD JOURNEY 12.5 2100M12100HB10047698 - VRYHEID PLAZA TAXI RANK NTO STRETCH CRESCENT, TURN LEFT INTO R69, CONTINUE ALONG R69, PASS LOUWSBURG, CONTINUE ALON R69 THEN TURN LEFT INTO N2 AND PROCEED UNTIL REACHING PONGOLA TAXI RANK, AND RETURN. RETURN JOURNEY: SAME AS FORWARD. 12.6 2100M12100HB10047699 - VRYHEID PLAZA TAXI RANK ND RETCHNOR CHURG ATAXI RANK, AND RETURN. RETURN JOURNEY: SAME AS FORWARD. 12.6 2100M12207J810047699 - VRYHEID PLAZA TAXI RANK ND RETCHNOR CHURG ATAXI RANK, AND RETURN. RETURN JOURNEY: SAME AS FORWARD. 12.7 2100M12100HB1047699 - VRYHEID PLAZA TAXI RANK ND RETCHNOR. RETURN JOURNEY: SAME AS FORWARD JOURNE		R618, PASS NG	OME POLICE STATION THEN TURN RIGHT INTO R6	6, PROCEED ALON	IG R66 INTO NONGOMA TAXI RANK AND RETURN USING THE SAME
TURN RIGHT INTO MAHLABATHINI THEN PROCEED TO MASHONA TAXI RANK AND RETURN USING THE SAME ROUTE 12.3 2100M121005B10047696 - VRYHEID PLAZA TAXI RANK TO EMPANGENI FROM, VRYHEID PLAZA TAXI RANK IN VRYHEID INTO STRETCH CRESCENT, TURN LEFT INTO EAST STREET INTO R34 AND CONTINUE WITH THE SAME ROAD, PASS MELMOTH TURN LEFT TO NKWALINI, CONTINUE THE SAME ROAD AND TURN RIGHT INTO EMPANGENI TAXI RANK AND RETURN. 12.4 2100M12206L510047697 - VRYHEID PLAZA TAXI RANK TO DURBAN FROM VRYHEID PLAZA TAXI RANK LEFT INTO EAST STREET INTO R34 AND CONTINUE ALONG R34, PASS MELMOTH JOINING R66, PASS ESHOWE, PASS GINGINDLOVU TILL JOIN NZ PROCEED ALONG NZ, PASS BALLITO THEN CONTINUE ALONG R34, PASS MELMOTH JOINING R66, PASS ESHOWE, NAN DYNR PICHT INTO LEOPARD STREET THEN JOIN BERE ROAD, CONTINUE ALONG R34, PASS MELMOTH JOINING R66, PASS ESHOWE, PASS GINGINDLOVU TILL JOIN NZ PROCEED ALONG NZ, PASS BALLITO THEN CONTINUE ALONG THE COAST THEN TURN LEFT INTO UMGENI ROAD AND TIRN RIGHT INTO LEOPARD STREET INTO AND INTO READ DO ROAD ROAD. 12.5 2100M12100HB10047698 - VRYHEID PLAZA TAXI RANK AND RETURN. RETURN JOURNEY: SAME AS FORWARD JOURNEY 12.5 2100M12100HB10047698 - VRYHEID PLAZA TO PONGOLA REGURN VRYHEID PLAZA TAXI RANK INTO STRETCH CRESCENT, TURN LEFT INTO R69, CONTINUE ALONG R69, PASS LOUWSBURG, CONTINUE ALONG R69 THEN TURN LEFT INTO R2 AND PROCEED UNTIL REACHING PONGOLA TAXI RANK, AND RETURN. RETURN JOURNEY: SAME AS FORWARD. 2100M12207J810047699 - VRYHEID PLAZA TAXI RANK NO RETURN. RETURN JOURNEY: SAME AS FORWARD. 100 REE RO	12.2	2100M12206YW	10047695 - VRYHEID PLAZA TAXI RANK TO MAHLAB	BATHINI	
 FROM VRYHEID PLAZA TAXI RANK IN VRYHEID INTO STRETCH CRESCENT, TURN LEFT INTO EAST STREET INTO R34 AND CONTINUE WITH THE SAM ROAD, PASS MELMOTH TURN LEFT TO NKWALINI, CONTINUE THE SAME ROAD AND TURN RIGHT INTO EMPANGENI TAXI RANK AND RETURN. RETURN JOURNEY: SAME AS FORWARD JOURNEY. 12.4 2100M12206LS10047697 - VRYHEID PLAZA TAXI RANK TO DURBAN FROM VRYHEID PLAZA TAXI RANK LEFT INTO EAST STREET INTO R34 AND CONTINUE ALONG R34, PASS MELMOTH JOINING R66, PASS ESHOWE, PASS GINGINDLOVU TILL JOIN X2 PROCEED ALONG N2, PASS BALLITO THEN CONTINUE ALONG R34, PASS MELMOTH JOINING R66, PASS ESHOWE, PASS GINGINDLOVU TILL JOIN X2 PROCEED ALONG N2, PASS BALLITO THEN CONTINUE ALONG R34, PASS MELMOTH JOINING R66, PASS ESHOWE, PASS GINGINDLOVU TILL JOIN X2 PROCEED ALONG N2, PASS BALLITO THEN CONTINUE ALONG R34, PASS MELMOTH JOINING R66, PASS ESHOWE, PASS GINGINDLOVU TILL JOIN X2 PROCEED ALONG N2, PASS BALLITO THEN CONTINUE ALONG R54, PASS MELMOTH JOINING R66, PASS ESHOWE, PASS GINGINDLOVU TILL JOIN X2 PROCEED ALONG N2, PASS BALLITO THEN CONTINUE ALONG R54, PASS MELMOTH JOINING R66, PASS ESHOWE, AND TURN NEET INTO N2 LEFT INTO X34 RANK AND RETURN. JOURNEY: SAME AS FORWARD. 12.5 2100M12100HB10047698 - VRYHEID PLAZA TO PONGOLA FROM VRYHEID PLAZA TAXI RANK INTO STRETCH CRESCENT, TURN LEFT INTO R69, CONTINUE ALONG R69, PASS LOUWSBURG, CONTINUE ALON R69 THEN TURN LEFT INTO STRETCH CRESCENT ROAD, TURN LEFT INTO R69, TURN LEFT INTO P34/4, CONTINUE WITH THE SAME R0 AND TURN RIGHT INTO PAULPIETTERSBURG TAXI RANK. ND RETURN. RETURN. JOURNEY: SAME AS FORWARD. 12.6 2100M12207J610047699 - VRYHEID PLAZA TAXI RANK. ND RETURN. RETURN. HEAN TING LEVENTON ZA TAXI RANK. ND CHURCH STREET, TURN RIGHT INTO R69, TURN LEFT INTO P34/4, CONTINUE WITH THE SAME R0A AND TURN RIGHT INTO PAULPIETTERSBURG TAXI RANK AND RETURN. RETURN. RETURN. RETURN. RETURN. RETURN. RETURN. RETURN. RETURN. RETURN. RETUR					
 ROAD, PASS MELMOTH TURN LEFT TO NKWALINI, CONTINUE THE SAME ROAD AND TURN RIGHT INTO EMPANGENI TAXI RANK AND RETURN. RETURN JOURNEY: SAME AS FORWARD JOURNEY. 2100M12206LS10047697 - VRYHEID PLAZA TAXI RANK TO DURBAN FROM VRYHEID PLAZA TAXI RANK LEFT INTO EAST STREET INTO R34 AND CONTINUE ALONG R34, PASS MELMOTH JOINING R66, PASS ESHOWE, PASS GINIDLOVU TILL JOIN N2 PROCEED ALONG N2, PASS BALITO THEN CONTINUE ALONG THE COAST THEN TURN LEFT INTO UMGENI ROAD AND TURN RIGHT INTO LEPROS STREET THEN JOIN BERGE ROAD, CONTINUE INTO NEW MARKET TURN INTO OLD FORT ROAD THEN TURN LEFT INTO MUSEN STATION TAXI RANK AND RETURN. RETURN JOURNEY: SAME AS FORWARD JOURNEY 2100M12100HB10047698 - VRYHEID PLAZA TO PONGOLA FROM VRYHEID PLAZA TAXI RANK INTO STRETCH CRESCENT, TURN LEFT INTO R69, CONTINUE ALONG R69, PASS LOUWSBURG, CONTINUE ALON R69 THEN TURN LEFT INTO N2 AND PROCEED UNTIL REACHING PONGOLA TAXI RANK, AND RETURN. RETURN JOURNEY: SAME AS FORWARD. 12.6 2100M12207J810047699 - VRYHEID PLAZA TO PAULPIETTERSBURG. FROM VRYHEID PLAZA TAXI RANK INTO STRETCH CRESCENT ROAD, TURN LEFT INTO R69, TURN LEFT INTO P34/4, CONTINUE WITH THE SAME ROA AND TURN RIGHT INTO PAULPIETTERSBURG TAXI RANK. RETURN JOURNEY: SAME AS FORWARD. 12.6 2100M12207J810047699 - VRYHEID PLAZA TO PAULPIETTERSBURG. FROM VRYHEID PLAZA TAXI RANK INTO STRETCH CRESCENT ROAD, TURN LEFT INTO R69, TURN LEFT INTO P34/4, CONTINUE WITH THE SAME ROA AND TURN RIGHT INTO PAULPIETTERSBURG TAXI RANK. RETURN. FROM VRYHEID PLAZA TAXI RANK, AND RETURN. RETURN. FROM VRYHEID PLAZA TAXI RANK, AND RETURN. RETURN. FROM VRYHEID PLAZA TAXI RANK, AND RETURN. RETURN JOURNEY: SAME AS FORWARD JOURNEY. 12.7 2100M121004710047700 - VRYHEID PLAZA TAXI RANK AND RETURN. RETURN JOURNEY: SAME AS FORWARD JOURNEY. <	12.3	2100M121005B10047696 - VRYHEID PLAZA TAXI RANK TO EMPANGENI			
 FROM VRYHEID PLAZA TAXI RANK LEFT INTO EAST STREET INTO R34 AND CONTINUE ALONG R34. PASS MELMOTH JOINING R66, PASS ESHOWE, PASS GINGINOLOVU TILL JOIN N2 PROCEED ALONG N2, PASS BALLITO THEN CONTINUE ALONG R4. PASS MELMOTH JOINING R66, PASS ESHOWE, PASS GINGINOLOVU TILL JOIN N2 PROCEED ALONG N2, PASS BALLITO THEN CONTINUE ALONG R4. PASS MELMOTH JOINING LEFT INTO UMGENI ROAD AGAIN INTO NEW DUBBAN STATION TAXI RANK AND RETURN. RETURN JOURNEY: SAME AS FORWARD JOURNEY 12.5 2100M12100HB10047698 - VRYHEID PLAZA TO PONGOLA FROM VRYHEID PLAZA TAXI RANK INTO STRETCH CRESCENT, TURN LEFT INTO R69, CONTINUE ALONG R69, PASS LOUWSBURG, CONTINUE ALON R69 THEN TURN LEFT INTO N2 AND PROCEED UNTIL REACHING PONGOLA TAXI RANK, AND RETURN. RETURN JOURNEY: SAME AS FORWARD. 12.6 2100M12207J810047699 - VRYHEID PLAZA TO PAULPIETTERSBURG. FROM VRYHEID PLAZA TAXI RANK INTO STRETCH CRESCENT ROAD, TURN LEFT INTO R69, TURN LEFT INTO P34/4, CONTINUE WITH THE SAME RO AND TURN RIGHT INTO PAULPIETTERSBURG TAXI RANK. RETURN. FROM VRYHEID PLAZA TAXI RANK, INTO CHURCH STREET, TURN RIGHT INTO EMMET STREET, JOIN R33, CONTINUE WITH THE SAME ROA AND TURN RIGHT INTO PAULPIETTERSBURG TAXI RANK. RETURN. FROM VRYHEID PLAZA TAXI RANK, INTO CHURCH STREET, TURN RIGHT INTO EMMET STREET, JOIN R33, CONTINUE WITH THE SAME ROAD AND TURN RIGHT INTO PAULPIETTERSBURG TAXI RANK AND RETURN. RETURN. FROM VRYHEID PLAZA TAXI RANK, INTO CHURCH STREET, TURN RIGHT INTO EMMET STREET, JOIN R33, CONTINUE WITH THE SAME ROAD AND TURN RIGHT INTO PAULPIETTERSBURG TAXI RANK AND RETURN. RETURN JOURNEY: SAME AS FORWARD JOURNEY. 12.7 2100M121004P10047700 - VRYHEID PLAZA TAXI RANK AND RETURN. RETURN JOURNEY: SAME AS FORWARD JOURNEY. 12.8 2100M12100F510047694 - VRYHEID PLAZA TAXI RANK AND RETURN. RETURN JOURNEY: SAME AS FORWARD JOURNEY. 12.8 2100M12100F510047694 - VRYHEID PLAZA TAXI RANK AND RETURN. RETURN JOURN					
 PASS GINGINDLOVU TILL JOIN N2 PROCEED ALONG N2, PASS BALLITO THEN CONTINUE ALONG THE COAST THEN TURN LEFT INTO UMGENI ROAD ADD TURN RIGHT INTO LEOPARD STREET THEN JOIN BEREA ROAD, CONTINUE INTO NEW MARKET TURN INTO OLD FORT ROAD THEN TURN LEFT INTO UMGENI ROAD AGAIN INTO NEW DURBAN STATION TAXI RANK AND RETURN. RETURN JOURNEY: SAME AS FORWARD JOURNEY 12.5 2100M12100HB10047698 - VRYHEID PLAZA TO PONGOLA FROM VRYHEID PLAZA TAXI RANK INTO STRETCH CRESCENT, TURN LEFT INTO R69, CONTINUE ALONG R69, PASS LOUWSBURG, CONTINUE ALON R69 THEN TURN LEFT INTO N2 AND PROCEED UNTIL REACHING PONGOLA TAXI RANK, AND RETURN. RETURN JOURNEY: SAME AS FORWARD. 12.6 2100M12207J810047699 - VRYHEID PLAZA TO PAULPIETTERSBURG. FROM VRYHEID PLAZA TAXI RANK INTO STRETCH CRESCENT ROAD, TURN LEFT INTO R69, TURN LEFT INTO P34/4, CONTINUE WITH THE SAME RO AND TURN RIGHT INTO PAULPIETTERSBURG TAXI RANK. RETURN. FROM VRYHEID PLAZA TAXI RANK, INTO CHURCH STREET, TURN RIGHT INTO EMMET STREET, JOIN R33, CONTINUE WITH THE SAME ROAD AND TURN RIGHT INTO PAULPIETTERSBURG TAXI RANK. AND RETURN. RETURN. FROM VRYHEID PLAZA TAXI RANK, INTO CHURCH STREET, TURN RIGHT INTO EMMET STREET, JOIN R33, CONTINUE WITH THE SAME ROAD AND TURN RIGHT INTO PAULPIETTERSBURG TAXI RANK AND RETURN. RETURN JOURNEY: SAME AS FORWARD JOURNEY. 12.7 2100M121004P10047700 - VRYHEID PLAZA TAXI RANK AND RETURN. RETURN JOURNEY: SAME AS FORWARD JOURNEY. 12.8 2100M121004P10047700 - VRYHEID PLAZA TAXI RANK AND RETURN. RETURN JOURNEY: SAME AS FORWARD JOURNEY. 12.8 2100M121004F10047694 - VRYHEID PLAZA TAXI RANK AND RETURN. RETURN JOURNEY: SAME AS FORWARD JOURNEY. 12.8 2100M12100F510047694 - VRYHEID PLAZA TAXI RANK AND RETURN. RETURN JOURNEY: SAME AS FORWARD JOURNEY. 12.8 2100M12100F510047694 - VRYHEID PLAZA TAXI RANK AND RETURN. RETURN JOURNEY: SAME AS FORWARD JOURNEY. 12.8 2100M12100F510047694 - V	12.4	2100M12206LS1	0047697 - VRYHEID PLAZA TAXI RANK TO DURBAN	I	
 FROM VRYHEID PLAZA TAXI RANK INTO STRETCH CRESCENT, TURN LEFT INTO R69, CONTINUE ALONG R69, PASS LOUWSBURG, CONTINUE ALONG R69 THEN TURN LEFT INTO N2 AND PROCEED UNTIL REACHING PONGOLA TAXI RANK, AND RETURN. RETURN JOURNEY: SAME AS FORWARD. 12.6 2100M12207J810047699 - VRYHEID PLAZA TO PAULPIETTERSBURG. FROM VRYHEID PLAZA TAXI RANK INTO STRETCH CRESCENT ROAD, TURN LEFT INTO R69, TURN LEFT INTO P34/4, CONTINUE WITH THE SAME RO AND TURN RIGHT INTO PAULPIETTERSBURG TAXI RANK. RETURN. FROM VRYHEID PLAZA TAXI RANK, INTO CHURCH STREET, TURN RIGHT INTO EMMET STREET, JOIN R33, CONTINUE WITH THE SAME ROAD AND TURN RIGHT INTO PAULPIETTERSBURG TAXI RANK AND RETURN. RETURN JOURNEY: SAME AS FORWARD JOURNEY. 12.7 2100M121004710047700 - VRYHEID PLAZA TAXI RANK TO DUNDEE. FROM VRYHEID PLAZA TAXI RANK, TURN RIGHT INTO CHURCH STREET, CONTINUE ALONG CHURCH STREET, JOIN R34 BECOMING R33, INTO AND ALONG R33, TURN RIGHT INTO DUNDEE TAXI RANK AND RETURN. RETURN JOURNEY: SAME AS FORWARD JOURNEY. 12.8 2100M12100F510047694 - VRYHEID PLAZA TAXI RANK TO NEWCASTLE. FROM VRYHEID TAXI RANK INTO CHURCH STREET, INTO R33 TURN RIGHT AT BLOOD RIVER, PASS UTRCHT, THEN TURN LEFT INTO R23 THEN TUR RIGHT AND JOINING ALLEN STREET, PROCEED INTO NEWCASTLE TAXI RANK AND RETURN. 		PASS GINGINDL AND TURN RIGH INTO UMGENI R	OVU TILL JOIN N2 PROCEED ALONG N2, PASS BAI IT INTO LEOPARD STREET THEN JOIN BEREA ROA OAD AGAIN INTO NEW DURBAN STATION TAXI RAI	LLITO THEN CONT AD, CONTINUE INT	INUE ALONG THE COAST THEN TURN LEFT INTO UMGENI ROAD
R69 THEN TURN LEFT INTO N2 AND PROCEED UNTIL REACHING PONGOLA TAXI RANK, AND RETURN. RETURN JOURNEY: SAME AS FORWARD. 12.6 2100M12207J810047699 - VRYHEID PLAZA TO PAULPIETTERSBURG. FROM VRYHEID PLAZA TAXI RANK INTO STRETCH CRESCENT ROAD, TURN LEFT INTO R69, TURN LEFT INTO P34/4, CONTINUE WITH THE SAME RO AND TURN RIGHT INTO PAULPIETTERSBURG TAXI RANK. RETURN. FROM VRYHEID PLAZA TAXI RANK, INTO CHURCH STREET, TURN RIGHT INTO EMMET STREET, JOIN R33, CONTINUE WITH THE SAME ROAD AND TURN RIGHT INTO PAULPIETTERSBURG TAXI RANK AND RETURN. RETURN. FROM VRYHEID PLAZA TAXI RANK, INTO CHURCH STREET, TURN RIGHT INTO EMMET STREET, JOIN R33, CONTINUE WITH THE SAME ROAD AND TURN RIGHT INTO PAULPIETTERSBURG TAXI RANK AND RETURN. RETURN JOURNEY: SAME AS FORWARD JOURNEY. 12.7 2100M121004710047700 - VRYHEID PLAZA TAXI RANK TO DUNDEE. FROM VRYHEID PLAZA TAXI RANK, TURN RIGHT INTO CHURCH STREET, CONTINUE ALONG CHURCH STREET, JOIN R34 BECOMING R33, INTO AND ALONG R33, TURN RIGHT INTO DUNDEE TAXI RANK AND RETURN. RETURN JOURNEY: SAME AS FORWARD JOURNEY. 12.8 2100M12100F510047694 - VRYHEID PLAZA TAXI RANK TO NEWCASTLE. FROM VRYHEID TAXI RANK INTO CHURCH STREET, INTO R33 TURN RIGHT AT BLOOD RIVER, PASS UTRCHT, THEN TURN LEFT INTO R23 THEN TUR RIGHT AND JOINING ALLEN STREET, PROCEED INTO NEWCASTLE TAXI RANK AND RETURN.	12.5	2100M12100HB1	0047698 - VRYHEID PLAZA TO PONGOLA		
 12.6 2100M12207J810047699 - VRYHEID PLAZA TO PAULPIETTERSBURG. FROM VRYHEID PLAZA TAXI RANK INTO STRETCH CRESCENT ROAD, TURN LEFT INTO R69, TURN LEFT INTO P34/4, CONTINUE WITH THE SAME RO AND TURN RIGHT INTO PAULPIETTERSBURG TAXI RANK. RETURN. FROM VRYHEID PLAZA TAXI RANK, INTO CHURCH STREET, TURN RIGHT INTO EMMET STREET, JOIN R33, CONTINUE WITH THE SAME ROAD AND TURN RIGHT INTO PAULPIETTERSBURG TAXI RANK AND RETURN. RETURN JOURNEY: SAME AS FORWARD JOURNEY. 12.7 2100M121004P10047700 - VRYHEID PLAZA TAXI RANK TO DUNDEE. FROM VRYHEID PLAZA TAXI RANK, TURN RIGHT INTO CHURCH STREET, CONTINUE ALONG CHURCH STREET, JOIN R34 BECOMING R33, INTO AND ALONG R33, TURN RIGHT INTO DUNDEE TAXI RANK AND RETURN. RETURN JOURNEY: SAME AS FORWARD JOURNEY. 12.8 2100M12100F510047694 - VRYHEID PLAZA TAXI RANK TO NEWCASTLE. FROM VRYHEID TAXI RANK INTO CHURCH STREET,INTO R33 TURN RIGHT AT BLOOD RIVER, PASS UTRCHT, THEN TURN LEFT INTO R23 THEN TUR RIGHT AND JOINING ALLEN STREET, PROCEED INTO NEWCASTLE TAXI RANK AND RETURN. 		FROM VRYHEID R69 THEN TURN	PLAZA TAXI RANK INTO STRETCH CRESCENT, TU N LEFT INTO N2 AND PROCEED UNTIL REACHING F	RN LEFT INTO R69 PONGOLA TAXI RA	9, CONTINUE ALONG R69, PASS LOUWSBURG, CONTINUE ALONG NK, AND RETURN.
 FROM VRYHEID PLAZA TAXI RANK INTO STRETCH CRESCENT ROAD, TURN LEFT INTO R69, TURN LEFT INTO P34/4, CONTINUE WITH THE SAME RO AND TURN RIGHT INTO PAULPIETTERSBURG TAXI RANK. RETURN. FROM VRYHEID PLAZA TAXI RANK, INTO CHURCH STREET, TURN RIGHT INTO EMMET STREET, JOIN R33, CONTINUE WITH THE SAME ROAD AND TURN RIGHT INTO PAULPIETTERSBURG TAXI RANK AND RETURN. RETURN JOURNEY: SAME AS FORWARD JOURNEY. 12.7 2100M121004P10047700 - VRYHEID PLAZA TAXI RANK TO DUNDEE. FROM VRYHEID PLAZA TAXI RANK, TURN RIGHT INTO CHURCH STREET, CONTINUE ALONG CHURCH STREET, JOIN R34 BECOMING R33, INTO AND ALONG R33, TURN RIGHT INTO DUNDEE TAXI RANK AND RETURN. RETURN JOURNEY: SAME AS FORWARD JOURNEY. 12.8 2100M12100F510047694 - VRYHEID PLAZA TAXI RANK TO NEWCASTLE. FROM VRYHEID TAXI RANK INTO CHURCH STREET,INTO R33 TURN RIGHT AT BLOOD RIVER, PASS UTRCHT, THEN TURN LEFT INTO R23 THEN TUR RIGHT AND JOINING ALLEN STREET, PROCEED INTO NEWCASTLE TAXI RANK AND RETURN. 		RETURN JOURN	NEY: SAME AS FORWARD.		
AND TURN RIGHT INTO PAULPIETTERSBURG TAXI RANK. RETURN. FROM VRYHEID PLAZA TAXI RANK, INTO CHURCH STREET, TURN RIGHT INTO EMMET STREET, JOIN R33, CONTINUE WITH THE SAME ROAD AND TURN RIGHT INTO PAULPIETTERSBURG TAXI RANK AND RETURN. RETURN JOURNEY: SAME AS FORWARD JOURNEY. 12.7 2100M121004P10047700 - VRYHEID PLAZA TAXI RANK TO DUNDEE. FROM VRYHEID PLAZA TAXI RANK, TURN RIGHT INTO CHURCH STREET, CONTINUE ALONG CHURCH STREET, JOIN R34 BECOMING R33, INTO AND ALONG R33, TURN RIGHT INTO DUNDEE TAXI RANK AND RETURN. RETURN JOURNEY: SAME AS FORWARD JOURNEY. 12.8 2100M12100F510047694 - VRYHEID PLAZA TAXI RANK TO NEWCASTLE. FROM VRYHEID TAXI RANK INTO CHURCH STREET, INTO R33 TURN RIGHT AT BLOOD RIVER, PASS UTRCHT, THEN TURN LEFT INTO R23 THEN TUR RIGHT AND JOINING ALLEN STREET, PROCEED INTO NEWCASTLE TAXI RANK AND RETURN.	12.6	2100M12207J81	0047699 - VRYHEID PLAZA TO PAULPIETTERSBUR	G.	
 FROM VRYHEID PLAZA TAXI RANK, INTO CHURCH STREET, TURN RIGHT INTO EMMET STREET, JOIN R33, CONTINUE WITH THE SAME ROAD AND TURN RIGHT INTO PAULPIETTERSBURG TAXI RANK AND RETURN. RETURN JOURNEY: SAME AS FORWARD JOURNEY. 12.7 2100M121004P10047700 - VRYHEID PLAZA TAXI RANK TO DUNDEE. FROM VRYHEID PLAZA TAXI RANK, TURN RIGHT INTO CHURCH STREET, CONTINUE ALONG CHURCH STREET, JOIN R34 BECOMING R33, INTO AND ALONG R33, TURN RIGHT INTO DUNDEE TAXI RANK AND RETURN. RETURN JOURNEY: SAME AS FORWARD JOURNEY. 12.8 2100M12100F510047694 - VRYHEID PLAZA TAXI RANK TO NEWCASTLE. FROM VRYHEID TAXI RANK INTO CHURCH STREET,INTO R33 TURN RIGHT AT BLOOD RIVER, PASS UTRCHT, THEN TURN LEFT INTO R23 THEN TUR RIGHT AND JOINING ALLEN STREET, PROCEED INTO NEWCASTLE TAXI RANK AND RETURN. 				AD, TURN LEFT IN	TO R69, TURN LEFT INTO P34/4, CONTINUE WITH THE SAME ROAD
TURN RIGHT INTO PAULPIETTERSBURG TAXI RANK AND RETURN. RETURN JOURNEY: SAME AS FORWARD JOURNEY. 12.7 2100M121004P10047700 - VRYHEID PLAZA TAXI RANK TO DUNDEE. FROM VRYHEID PLAZA TAXI RANK, TURN RIGHT INTO CHURCH STREET, CONTINUE ALONG CHURCH STREET, JOIN R34 BECOMING R33, INTO AND ALONG R33, TURN RIGHT INTO DUNDEE TAXI RANK AND RETURN. RETURN JOURNEY: SAME AS FORWARD JOURNEY. 12.8 2100M12100F510047694 - VRYHEID PLAZA TAXI RANK TO NEWCASTLE. FROM VRYHEID TAXI RANK INTO CHURCH STREET,INTO R33 TURN RIGHT AT BLOOD RIVER, PASS UTRCHT, THEN TURN LEFT INTO R23 THEN TUR RIGHT AND JOINING ALLEN STREET, PROCEED INTO NEWCASTLE TAXI RANK AND RETURN.		RETURN.			
FROM VRYHEID PLAZA TAXI RANK, TURN RIGHT INTO CHURCH STREET, CONTINUE ALONG CHURCH STREET, JOIN R34 BECOMING R33, INTO AND ALONG R33, TURN RIGHT INTO DUNDEE TAXI RANK AND RETURN. RETURN JOURNEY: SAME AS FORWARD JOURNEY. 12.8 2100M12100F510047694 - VRYHEID PLAZA TAXI RANK TO NEWCASTLE. FROM VRYHEID TAXI RANK INTO CHURCH STREET,INTO R33 TURN RIGHT AT BLOOD RIVER, PASS UTRCHT, THEN TURN LEFT INTO R23 THEN TUR RIGHT AND JOINING ALLEN STREET, PROCEED INTO NEWCASTLE TAXI RANK AND RETURN.		TURN RIGHT IN	TO PAULPIETTERSBURG TAXI RANK AND RETURN	RIGHT INTO EMMI I.	ET STREET, JOIN R33, CONTINUE WITH THE SAME ROAD AND
ALONG R33, TURN RIGHT INTO DUNDEE TAXI RANK AND RETURN. RETURN JOURNEY: SAME AS FORWARD JOURNEY. 12.8 2100M12100F510047694 - VRYHEID PLAZA TAXI RANK TO NEWCASTLE. FROM VRYHEID TAXI RANK INTO CHURCH STREET,INTO R33 TURN RIGHT AT BLOOD RIVER, PASS UTRCHT, THEN TURN LEFT INTO R23 THEN TUR RIGHT AND JOINING ALLEN STREET, PROCEED INTO NEWCASTLE TAXI RANK AND RETURN.	12.7	2100M121004P1	0047700 - VRYHEID PLAZA TAXI RANK TO DUNDER		
12.8 2100M12100F510047694 - VRYHEID PLAZA TAXI RANK TO NEWCASTLE. FROM VRYHEID TAXI RANK INTO CHURCH STREET,INTO R33 TURN RIGHT AT BLOOD RIVER, PASS UTRCHT, THEN TURN LEFT INTO R23 THEN TUR RIGHT AND JOINING ALLEN STREET, PROCEED INTO NEWCASTLE TAXI RANK AND RETURN.					ALONG CHURCH STREET, JOIN R34 BECOMING R33, INTO AND
FROM VRYHEID TAXI RANK INTO CHURCH STREET, INTO R33 TURN RIGHT AT BLOOD RIVER, PASS UTRCHT, THEN TURN LEFT INTO R23 THEN TUR RIGHT AND JOINING ALLEN STREET, PROCEED INTO NEWCASTLE TAXI RANK AND RETURN.		RETURN JOURN	NEY: SAME AS FORWARD JOURNEY.		
RIGHT AND JOINING ALLEN STREET, PROCEED INTO NEWCASTLE TAXI RANK AND RETURN.	12.8	2100M12100F51	0047694 - VRYHEID PLAZA TAXI RANK TO NEWCAS	STLE.	
RETURN JOURNEY: SAME AS FORWARD JOURNEY.					
	L	RETURN JOURN	NEY: SAME AS FORWARD JOURNEY.		

Ŷ		transport Department: Transport Province of KwaZulu-Natal		GAZETTE LGKZNG20-2024-AUG REGION: ALL	
1)	Application Num	ber: APP0181397	2)	Gazette Number: LGKZNG20-2024-AUG	
3)	Applicant: A MKHIZE ID NO. 0301135444083 Association: KWAMNYANDU TAXI OWNERS ASSOCIATION		4)	Applicant Address: K 495 MABELE ROAD UMLAZI 4066	
5)	Existing Licence ID NO. 68020603	Holder: GM SHOZI 25084	6)	Existing Licence Holder Address: 1658 NEWLANDS WEST RIDGE KINGDOM AVENUE DURBAN 4037	
7)	Type of applicati	on: NORMAL TRANSFER	8)	Operating Licence Number: LGKZN1203001863	
9)	Vehicle Type: MI	NIBUS	10)	1 X 15 (SEATED) + 0 (STANDING)	
11)	Region: NINGIZM	1U 2			
12.1	2206QB21004R00049767 - UMLAZI SECTION Z TO DURBAN METRO FROM Z RANK JOIN ROAD 2403 TO PHASE 4.5.6.7.8, LEFT INTO ROAD 2456 INTO ROAD 2474 AND RETURN ALONG ROAD 2456, RIGHT INTO ROAD 2403, RIGHT INTO 107159. RIGHT INTO SOUTH SPINAL ROAD, TURN INTO (MR60), UMBUMBULU ROAD TO Y SECTION PHILANI AREA AND RETURN. TURN				
	LEFT INTO MR60, RIGHT INTO ROAD 2103 U SECTION, TURN LEFT INTO ROAD 2108, RIGHT INTO MAYIBUYE DRIVE, TURN LEFT INTO GUM TREE CRESCENT, JOIN MAYIBUYE DRIVE AND PROCEED AS PER ROUTE 5.				
2.2		049768 - UMLAZI SECTION Z TO DURBAN METRO			
	FROM Z RANK JOIN MKHIWANE STREET, LEFT INTO MAYIBUYE DRIVE, TURN RIGHT INTO ROAD 1603, TURN RIGHT INTO UMDLEBE ROAD, RIGHT INTO BANANA ROAD, LEFT JOIN UMDLEBE ROAD, RIGHT INTO ROAD 1603 INTO ROAD 1703, 1702, UNIT 17, TURN RIGHT, JOIN MANGOSUTHU HIGHWAY AND PROCEED AS PER ROUTE 5.				
12.3	2206QB21004R00049765 - UMLAZI SECTION Z TO DURBAN METRO FROM Z RANK, JOIN SPINAL ROAD, TURN RIGHT INTO SIMELNANE ROAD, TURN RIGHT INTO DINIZULU GROVE, TURN RIGHT INTO BHUBESI PLACE AA, TURN RIGHT INTO NGWENYA GROVE, TURN RIGHT INTO BOYI SIMELANE AVENUE, LEFT INTO MUGABE ROAD, LEFT INTO SOUTH SPINAL ROAD AND PROCEED AS PER ROUTE 5.				
12.4	2206QB21004R00	049766 - UMLAZI SECTION Z TO DURBAN METRO			
	SECTION, SOUTH	I SPINAL ROAD, TURN INTO BHAMBATHA STREET, TUR LN, TURN RIGHT INTO MAFUKUZELA STREET, TURN LI	RN INTO SHA	AA AND RETURN RIGHT INTO SOUTH SPINAL ROAD TO CC KA CIRCLE (BB). TURN RIGHT INTO BHAMBATHA STREET, TURN QHOBOZA CRESCENT, TURN LEFT INTO MNYANDU ROAD, TURN LEFT INTO SOUTH SPINAL ROAD AND PROCEED AND PROCEED AS	
12.5	2206QB21004R00	049769 - UMLAZI SECTION Z TO DURBAN METRO			
	ROAD, TURN RIG TURN LEFT INTO JOIN M4 FREEW/	HT INTO ROAD 2403, INTO MAYIBUYE STREET, TURN L ROAD 421 AND JOIN MANGOSUTHU HIGHWAY. V ROB	EFT INTO PH OT, PASS EZ TURN LEFT I	NZANGAKHONA CLOSE AND RETURN RIGHT INTO SOUTH SPINAL HAMBILI ROAD, P SECTION, TURN RIGHT INTO MAYIBUYE DRIVE, IMBUZINI, PASS MSHIYENI HOSPITAL, PASS REUNION, JOIN M30, NTO FIELD STREET, TURN LEFT INTO PINE STREET, ALONG N REVERSE.	
	ROAD, RIGHT IN INTO SARNIA RO	FOMANGOSUTHU HIGHWAY TO SOUTH COAST ROAD F	ASS WEMA,	GHT INTO ROAD 1603, INTOEPHRAIM MDALA INTO MAPHUMULO MOBENI, CLAIRWOOD, LEFT INTO EDWIN SWALES VCDRIVE RIGHT WICK AVENUE, RIGHT INTO ALICE STREET, RIGHT INTO MARKET	
				IING LEFT INTO EZIMBUZINI TAXI RANK OR PROCEED JOINING OLD OSI ALBERTLUTHULI FREEWAY AND PROCEED TO RANK 101/50.	
	HIGHWAY INTO S	OSUTHU HIGHWAY TURN LEFT INTO OFF RAMP "TO M SOUTH COAST ROAD AND PROCEED TO THE M4 (INKO JE, RIGHT INTO ALICE STREET, RIGHT INTO MARKET F	SI ALBERT LI	SPITAL AND TURNING LEFT INTO AN ONRAMP TO MANGOSUTHU JTHULI FREEWAY). LEFT INTO MOORE ROAD OFF RAMP INTO ROCEED TO RANK 101/50 ON MARKET ROAD.	
	ALTERNATIVE				
	BOAD, INTO LEO		ALICE STREE	RACE, RIGHT INTO STANGER STREET, LEFT INTO ORDNANCE T, RIGHT INTO MARKET ROAD AND PROCEED TO RANK 101/50 ON SE.	
	5.6. FROM M4 LE QUEEN STREET IN REVERSE.	FT INTO MOORE ROAD OFF RAMP INTO WARWICK "AV AND PROCEED TO RANK ON QUEEN OUTSIDE THE CA	ENUE, RIGH ⁻ THEDRAL, R/	I INTO ALICE STREET, RIGHT INTO GREYSTREET, RIGHT INTO ANK 101 AND RETURN SUBSTANTIALLY ALONG THE SAME ROUTE	

2	Image: style="text-align: center;">transport Department: Transport Province of KwaZulu-Natal		GAZETTE LGKZNG20-2024-AUG REGION: ALL
1)	Application Number: APP0181410	2)	Gazette Number: LGKZNG20-2024-AUG
3)	Applicant: N NGCOBO ID NO. 8501156339086 Association: VULAMEHLO TAXI OWNERS ASSOCIATION	4)	Applicant Address: WARD 14 AMANDAWE MISSION MAGCINO SCOTTBURGH
5)	Existing Licence Holder: TN MGOBHOZI ID NO. 6802145586080	6)	4180 Existing Licence Holder Address: P.O.BOX 30142 UMKOMAAS
7)	Type of application: NORMAL TRANSFER	8)	4170 Operating Licence Number: LGKZN1003001171
7) ~	Vehicle Type: MINIBUS	8) 10)	1 X 15 (SEATED) + 0 (STANDING)
9) 11)	Region: UGU-OGWINI	10)	TX 13 (SEATED) + 0 (STAINDING)
2.1	22067422066V10055288 - TSHEKOMBE TO UMZINTO		
	PF P197/3 AND P188 THEN SET DOWN PASSENGERS OF DERPAR TURN RIGHT INTO ROAD NUMBER R16 AND DRIVE BACK USING N	ED ALONG ROAD N NUMBER P197/3 V TING TO UMZINTO	UMBER P77 AND PICK-UP PASSENGERS AT EMSAHWENI TAXI VHICH LEADS TO AMANDAWE JUCTION TAXI RANK AT THE CORNEF DRIVE ALONG P197/3 BECOMING MAIN ROAD IN UMZINTO AND
		MING ROAD NUMB	ER P197 /3 THEN DRIVE BACKWARDS USING THE SAME FORWARD
2.2	ROUTE. 2206SL2206SH00055297 - AMANDAWE TO SCOTTBURGH		
	STREET TRAFFIC CIRCLE THEN DRIVE BACK INTO AIRTH STREET FORWARS ROUTE IN REVERSE, AS STATED ABOVE IN 12. THE DI PARK RYNE, PROCEED LEFT ALONG R102 AND DRIVE STRAIGHT PASSENGERS USING THE ROAD R102 TO THE STARTING POINT.	NATION POINTS IS T AND DRIVE STRA IRECTION WILL LE/	PARK RYNE, PROCEED ALONG AIRTH STREET TOWARDS SCOTT IGHT THEN TURN LEFT INTO R102 AND FOLLOW THE SAME AD BACK TO THE STARTING POINT IN AMANDAWE JUNCTION. TO
2.3	2206SP2206SH10055299 - AMAHLONGWA TO SCOTTBURGH		
	FORM PICK-UP POINTS IN AMAHLONGWA RURAL AREA ALONG A LEFT INTO ROAD NUMBER P188 BECOMING R102 SCOTTBURGH DESTINATION POINTS REVERSE ROUTE: SAME AS THE REVERSE ROUTE IN 12 ABOVE, THEN ALONG ROA ROUTES WHICJ WERE USE IN 12 ABOVE.	DIRECTION THEN I	
12.4	22067422066O00055312 - MKHUNYA TO UMZINTO		
	FROM ALL PICK-UP POINTS ALONG ALL MARKED AND UNMARKE OF P197/ 3 AND P188 THEN PROCEED ALONG P197/ 3 UNTIL ARR		ED ALONG P197/ 3 TURN BACK AT AMANDAWE JUCTION CORNER ATION POINT.
	REVERSE ROUTE: FROM THE TAXI RANK IN UMZINTO DRIVE BACKWARDS THEN PR	ROCEED ALONG TO	ALL THE PICK-UP POINTS.
12.5	22067422066000055313 - JONNY TO UMZINTO FROM ALL PICK-UP POINTS ALONG ALL MARKED AND UNMARKE POINTS.	D ROADS PROCEE	D ALONG P197/ 3 THEN FOLLOW THE ROUTE TO THE DESTINATION
	REVERSE ROUTE USE THE SAME REVERSE ROUTE THEN PROCEED ALONG TO AL	L THE PICK-UP PO	NTS.
2.6	2206602206SW10055314 - UMZINTO TO UMKOMAAS		-
	TRAVELLING ALONG THE SAME ROAD, TURN RIGHT INTO ROAD	NUMBER P78. CON T INTO ROBINSON	DAWE JUNCTION AND PROCEED ONTO AMAHLONGWA AREA STILL TINUE ALONG AND PASS CRAIGIEBURN AND ON ARRIVAL AT STREET AND THEN LEFT INTO BISSET STREET AND PARK IN THE
	REVERSE ROUTE: FROM THE RANK IN UMKOMAAS PROCEED ALONG PATTERSON : BACKWARDS TO THE STARTING POINT USING THE SAME FORW/		G MACLEAN STREET THEN JOIN ROAD NUMBER P78 AND DRIVE
2.7	2206SW2206LS00055277 - DUDUDU TO DURBAN		
	FROM DUDUDU TAXI RANK PICK-UP PASSENGERS FROM ALL MA NUMBER P77 BECOMING P77/ 0 WHICH BECOMES P197/3 TURN F DRIVE ALONG AS STATED IN ROUTE1 ABOVE.	NIN SUCH AS D1112 RIGHT INTO ROAD I	AND OTHER UNMARKED ROADS, THEN DRIVE ALONG ROAD NUMBER P78 THEN LEFT INTO N2 FREEWAY TOWARDS NORTH AND
	ALTERNATIVELY: ALONG P197/3 TURN RIGHT INTO P188 THEN LEFT INTO N2 FREE	EWAY NORTH AND	PROCEED AS STATED IN ROUTE 1 ABOUVE.
	REVERSE ROUTE: FROM NUMBER 68A IN DURBAN DRIVE BACKWARDS AS STATED	ABOVE ROUTE 1 T	HEN ALONG N2 EREEWAY FITHER TURN RIGHT INTO BOAD

		transport	GAZETTE
24		Transport	LGKZNG20-2024-AUG
- 4		Province of KwaZulu-Natal	REGION: ALL
	and Pro-		
12.8	2206742206SW1	0055290 - VULINDLELA RURAL AREA TO UMKON	IAAS
	D736, ETC THEN EMSAHWENI TA /3 THEN LEFT IN	N PROCEED ALONG CROWDER MAIN ROAD AND XI RANK THEN DRIVE BACKWARDS ALONG THE	REA AND TRAVEL ALONG MARKED AND UNMARKED ROADS SUCH AS D963, D152, / OR D1112 TOWARDS DUDUDU PICK-UP PASSENGERS AT TSHENKOMBE AREA AND SAME ROADS. FROM CROWDER MAIN ROAD TURN RIGHT INTO ROAD NUMBER P197 HT THEN RIGHT INTO ROBINSON STREET AND LEFT INTO BISSET STREET THEN PARK N UMKOAAS TAXI RANK.
	EITHER TURN R	AS TAXI RANK JOIN PATTERSON STREET BECC	MING MACLEAN STREET AND THEN PROCEED ALONG JOINING ROAD NUMBER P78 ID ALONG ROAD NUMBER P78 AND TURN RIGHT INTO P197/3 THEN JOIN CROWDER
12.9	2206SL2206LS10	0055295 - AMANDAWE TO DURBAN	
	FROM AMANDA STATED ABOVE		P188 TURN LEFT INTO N2 FREEWAY TOWARDS NORTH AND DRIVE ALONG AS
	FREEWAY NOR ALTERNATIVEL	WE JUNCTION TAXI RANK PROCEED ALONG RO TH AND THEN PROCEED AS STATED IN ROUTE Y:	AD NUMBER P197 / 3 TURN RIGHT INTO ROAD NUMBER P78 THEN LEFT INTO N2 I. AD NUMBER P197/ 3 DRIVE STRAIGHT AND AFTER PASSING SAPPI THEN MAGABHENI
12.10	2206SL2206LS10	0055308 - AMANDAWE TO DURBAN	
			BECOMING R102 SCOTTSBURGH DIRECTION TURN LEFT INTO R102 UMKOMAAS THE DESTINATION POINTS USING THE SAME FORWARD ROUTE IN 1 ABOVE.
	ALTERNATIVEL	Υ.	
	STATED ABOVE STREET, TURN ALONG AND FO REVERSE ROUT TAKE AN OFF R	IN ROUTE 1 CARRY ON WITH P78 BECOMING N LEFT INTO MOODIE STREET THE RIGHT INTO R LLOW THE SAME FORWARD ROUTE IN 1 ABOVE TE FROM RANK NUMBER 68A IN DURBAN FOLLC AMP AT UMKOMAAS AND JOIN P78 THEN DRIVE	/ 3 TURN RIGHT INTO P78 THEN LEFT INTO N2 FREEWAY NORTH AND DRIVE ALONG AS ACLEAN STREET THEN TURN RIGHT INTO PATTERSON STREET BECOMING HARVEY OF FROM SCOTTBURGH. AFTER PASSING IIFRACOMBE THEN UMGABABA CONTINUED WITHE REVERSE ROUTE AS STATED IN 1 ABOVE THEN ALONG N2 FREEWAY EITHER BACKWARDS USING THE SAME FORWARD ROUTE IN REVERSE TO THE STARTING TO P188 AND DRIVE BACK TO THE STARTING POINT.
12.11	2206SH2209WC	10055319 - SCOTTBURGH TO ISIPINGO	
	UMKOMAAS THI RYNE TURN LEF AMAHLONGWA DIRECTION AS I INTO PROSPEC	EN IIFRACOMBE AND CONTINUED ALONG R102 TINTO R102 SCOTTBURGH BECOMING P188 D AREA THEN TURN RIGHT INTO P78 AND LEFT IN N ROUTE 1 ABOVE. ALONG N2 FREEWAY TURN	ET THEN TURN RIGHT INTO R102 FROM PARK RYNE CONTINUE ALONG PASSING USING THE SAME FORWARD ROUTE IN 1 OR ALTERNATIVELY, ALONG ON R102 PARK RIVE STRAIGHT AND TURN RIGHT INTO ROAD NUMBER P197/3 PASSING TO N2 FREEWAY NORTH TOWARDS AMANZIMTOTI THEN FOLLOW THE SAME LEFT INTO JOYNER ROAD (PROSPECTON WEST) RIGHT INTO WILCOX ROAD M35 LEFT AD THEN RIGHT INTO ALEXANDER ROAD THEN PROCEED STRAIGHT TO THE TAXI
	REVERSE ROUT	ſE.	
			UE AND LEFT INTO THOMAS AVENUE THEN RIGHT INTO INWABI ROAD AND TURN LEFT DAD AND DRIVE BACK TO THE STARTING POINT USING THE SAME FORWARD ROUTE IN

		transport		GAZETTE
- Ch		Department:		LGKZNG20-2024-AUG
		Transport		REGION: ALL
	Addition State	Province of KwaZulu-Natal		
12.12	2206SW21004R0	0055270 - UMKOMAAS TO DURBAN		
	CONTINUE AND	RANK IN UMKOMAAS DRIVE ALONG PA TURN RIGHT INTO R102 FROM SCOTTB) P491 WHICH LEADS TO N2 FREEWAY	ITERSON STREET BECOMING HARVEY ROAD TUI URGH, AND PROCEED STRAIGHT ALONG R102 NO 'OWARDS NORTH.	RN LEFT INTO MOODIE STREET THEN ORTH PASSING IIFRACOMBE, AND EITHER
	ALTERNATIVEL	Υ.		
	RIGHT INTO N2 (PASSENGERS A	ON RAMP PROCEED ALONG N2 FREEW/ T A DESIGNATED AREA DRIVE BACK TO FT AGAIN INTO ADAMS ROAD IN AMANZ	EN ROUTE CONTINUE ALONG R102. TURN LEFT IY THEN LEFT INTO SEADOONE ROAD DOONSIDE N2 FREEWAY NORTHWADS. TURN LEFT INTO AD MTOTI. TURN RIGHT INTO KINGSWAY R102 AND L	OFF RAMP AFTER SETTING DOWN
	ALTERNATIVELY	3		
	HEATHER ROAD FREEWAY. ON A	AND LEFT AGAIN INTO DICKENS ROAD RRIVAL AT PROSPECTON TURN LEFT II 135 AND THEN TURN RIGHT INTO PROS	2 KINGSWAY AND THEN PROCEED ALONG R102 F THEN RIGHT INTO N2 FREEWAY NORTHWARDS / ITO JOYNER ROAD BECOMING JEFFELS ROAD AI PECTON ROAD THEN LEFT INTO N2 FREEWAY NO	AND CONTINUED DRIVING ALONG THE ND PROCEED ALONG THEN TURN RIGHT INTO
	ALTERNATIVEL	Υ.		
	TURN LEFT INTO JOIN R102 SOUT	PROSPECTON ROAD AND RIGHT INTO H COAST ROAD TOWARDS MEREBANK	OLD MAIN ROAD AND RIGHT INTO PRINCE MCWA THEN DURBAN.	AYIZENI DRIVE. TURN RIGHT INTO M30 THEN
	ALTERNATEVEL	Υ,		
	JOIN M4 INKOSI	ALBERT LUTHULI AND CONTINUE DRIVI	INTO RANA ROAD THEN THEN LEFT INTO R102 T NG ALONG M4, OR TURN LEFT INTO AN OFF RAM NGHT INTO R102 SOUTH COAST ROAD THEN CAF	P NEAR CLAIRWOOD HORSE RACE COURSE
	ALTERNATIVELY	, ,		
	INTO BALFOR R R102 EITHER. (A) TURN LEFT II AND FINALLY TU (B) PROCEED A	DAD BECOMING JACOBS ROAD THEN R NTO M7 / EDWIN SWALES DRIVE THEN F IRN RIGHT INTO BEREA AND JOIN WES' ND JOIN WISLEY ROAD TOWARDS MAY! 7 RIGHT ON M5 TOWARDS UMBILO DIRE	TURN LEFT INTO M4 INKOSI ALBERT OR PRECED IGHT INTO M4 ON RAMP AND DRIVE ALONG TOWA RIGHT INTO R102 UMBILO DIRECTION AND PROCE "STREET DON WARF THEN JOIN MYDON ROAD AND TURN I CTION AGAIN INTO UMBILO ROAD BECOMING TH	ARDS DURBAN. ALONG SOUTH COAST ROAD EED ALONG R102N BECOMING UMBILO ROAD LEFT INTO M11 / MOORE ROAD.
12.13	2206SW2209WC	00055311 - UMKOMAAS TO UMGABABA.		
			TTERSON STREET BECOMING HARVEY STREET T ONG PASSING IIFRACOMBE THEN ARRIVE AT UM	
	REVERSE ROUT		VE ALONG BACK TO THE STARTING POINT.	
12.14	2206742206LS10	055286 - JONNY RURAL TO DURBAN		
		POINTS IN MARKED AND UNMARKED RO ALONG AS STATED IN ROUTE 2 ABOVE	ADS SUCH AS D971, D972, TWO STICKS ROAD, E TO THE DESTINATION POINTS.	TC. AND PROCEED ALONG ROAD NUMBER
	IN ROUTE 4 BAC	NUMBER 68A IN DURBAN DRIVE BACKW K TO ALL THE PICK-UP POINTS.	ARDS AS STATED IN THE REVERSE ROUTE 2 ABC	IVE THEN FOLLOW THE DIRECTION AS GIVEN
12.15	22067421004R10	055280 - MKHUNYA TO DURBAN		
	FROM PICK-UP F SUCH AS D965, I POINT.	POINTS IN SETTLEMENTS SUCH AS VISI D970, D1101, ETC PROCEED ALONG INT	HAVISHA, MOSHANA, CHIBINI TAXI RANK ETC., DR O RAD NUMBER P77 THEN DRIVE ALONG AS STA`	IVE ALONG MARKED AND UNMARKED ROADS TED IN ROUTE 2 ABOVE TO THE DESTINATION
	REVERSE ROUT FROM RANK NUI PICK-UP POINTS		DS AS STATED IN THE REVERSE ROUTE2 ABOVE INTS.	THEN PROCEED BACK TO THE DIFFERENT

2		transport Department: Transport Province of KwaZulu-Natal		GAZETTE LGKZNG20-2024-AUG REGION: ALL	
1)	Application Nun	nber: APP0181419	2)	Gazette Number: LGKZNG20-2024-AUG	
3)	ID NO. 2020/901	TUNYA INVESTMENTS 443/07 RBAN LINER TAXI ASSOCIATION	4)	Applicant Address: 112 FLAMBOYANT DRIVE ISIPINGO 4133	
5)	Existing Licence ID NO. 73110155	e Holder: KL SETHUNYA 337081	6)	Existing Licence Holder Address: 112 FLAMBOYANT DRIVE ISIPINGO HILLS 4001	
7)	Type of applicat	ion: NORMAL TRANSFER	8)	Operating Licence Number: LGKZN1303001583	
9)	Vehicle Type: M	INIBUS	10)	1 X 15 (SEATED) + 0 (STANDING)	
11)	Region: DURBA	N CENTRAL			
12.1	DURBAN TO REI	0047273 - DURBAN METRO TO REDHILL POST OFFIC DHILL VIA ALICE STREET, RUSSEL STREET, UMGEI	NI ROAD		
12.2		0047274 - DURBAN METRO TO REDHILL POST OFFIC DHILL VIA ALICE STREET, RUSSEL STREET, UMGEI			
12.3	21004R21004R00047999 - FROM THEATRE LANE, RANK NO.82 WEST STREET LEFT INTO RUSSELL STREET RIGHT INTO ALICE STREET, LEFT INTO ALBERT STREET INTO UMGENI ROAD, INTO NORTH COAST ROAD RIGHT INTO OLD NORTH COAST ROAD TO RED HILL POST OFFICE PICK UP AND DROP OFF AND RETURN ALONG NORTH COAST ROAD, UMNGENI ROAD, SOLDIERS WAY RIGHT INTO QUEEN STREET RIGHT INTO RUSSELL STREET, LEFT INTO LEOPOLD STREET, RIGHT TO WARWICK AVENUE, RIGHT INTO ALICE STREET, RIGHT INTO MUSEN STREET RIGHT INTO RUSSELL STREET, INTO BROOK STREET, RIGHT TO WARWICK AVENUE, RIGHT INTO ALICE STREET, RIGHT INTO MARKET ROAD, LEFT INTO WEST STREET, LEFT INTO BROOK STREET, RIGHT INTO THEATRE LANE AND PROCEED TO THE RANK 82.CONDITONS: 1. PASSENGERS MAY BE PICKED UP AND/OR SET DOWN ONLY AT DESIGNATED TAXI RANKS OR TAXI STOPS, WHICH SHALL EXCLUDE BUS STOPS.2. ENTRY OR RANKING ON PRIVATE PROPERTY IS NOT PERMITTED WITHOUT THE WRITTEN PERMISSION OF THE LANDLORD, COPY OF WHICH MUST BE SUPPLIED TO THE BOARD.3. WITHOUT HAVINC ENTERED INTO AN AGREEMENT WITH OTHER OPERATORS ON A COMMON ROUTE, AS CONTEMPLATED BY SECTION 88 (2) (B) OF ACT 22 OF 2000, THE PICKING UP OR SETTING OF PASSENGERS ON SUCH ROUTE IS NOT PERMITTED. A COPY OF SUCH AGREEMENT MUST BE SUPPLIED TO THE BOARD. 4. AT RANKS, WHETHER ON - STREET, ONLY THE TAXIS THAT CAN BE ACCOMDATED IN THE DEMARCATED AREA MAY OCCUPY THE RANK. EXCESS VEHICLES MUST HOLD ELSEWHERE AT DESIGNATED HOLDING AREAS.				
12.4	2206LS2206LS200147581 - DURBAN LINER FROM THEATRE LANE, RANK NO. 82 WEST STREET, LEFT INTO RUSSELL STREET, RIGHT INTO ALICE STREET, LEFT INTO ALBERT STREET INTO UMGENI ROAD, NO PICKING UP OF PASSENGERS, INTO NORTH COAST ROAD, RIGHT INTO OLD NORTH COAST ROAD TO RED HILL POST OFFICE, NO PICKING UP OF PASSENGERS AND RETURN ALONG NORTH COAST ROAD, UMGENI ROAD, SOLDIERS WAY, RIGHT INTO QUEEN STREET, RIGHT INTO RUSSELL STREET, LEFT INTO EDOOLD STREET, RIGHT INTO WARWICK AVENUE, RIGHT INTO ALICE STREET, RIGHT INTO MARKET ROAD, LEFT INTO WEST STREET, LEFT INTO BENOK STREET, RIGHT INTO THEATRE LANE AND PROCEED TO RANK 82.				
12.5	A. FROM THEAT (RUSSELSTREE' RIGHT INTO KHU TURN LEFT INTO SHEZI ROAD INT HILLIER ROAD. WHICH TURNS II ROAD TURN LEF MAPHALALA STT PROCEED ALON STREET.PROCE INTO QUEEN ST JULIUS NYERER	JZIMPI SHEZI ROAD(WILLIAMS ROAD). TURN INTO T D OR PIXLEY KA SEME STREET. AT THE FIRST SET O SYDENY ROAD . PROCEED ALONG THIS ROAD A IT THE STOP STREET TURN LEFT INTO BARTLE RC VTO HUTCHINSON ROAD INTO SETGTLER'S NURSS T AT THE ROBOTS INTO UMBILO ROAD. PROCEED REET, (GALE STREET NOUTE AND PROCEED ALON G JULIUS NYERERE AVE AND AT THE SET OF ROB ED ALONG JOHANNES NKOSI STREET AND TURN REET. PROCEED ALONG QUEEN STREET AND TURN	ET WEST STREE LEFT INTO JULIU OMATO HALL TO OF ROBOTS, TUR ND TURN INTO F JAD. THEN TURN I S HOME. AT THIS ALONG UMBILO IG MAGWAZA MA OT UNDER THE F RIGHT INTO SOLD N RIGHT INTO JOC F ROAD.AT THE S		
12.6		0198923 - FROM THEATRE LANE TO S.J SMITH HOS			
	STREET).PROCE	ALNE (RANK 28) INTO DR PIXLEY KA SEME STREE ED ALONG JOSEPH NDULI STREET THEN LEFT INT SHEZI ROAD (WARWICK ROAD) TURN INTO TOMAT	O JULIUS NYERE	RE AVE (WARWICK AVE). THEN LEFT INTO MARKET ROAD. RIGHT	
	ROAD.PROCEEL MAHLANGU DRI' COAST ROAD IN) ALONG THIS ROAD INTO SYDNEY ROAD. TURN LE VE(EDWIN SWALES DRIVE M7E).AT THE FIRST SET	FT INTO SARNIA OF ROBOTS TUP	D.AT THE ROBOTS TURN RIGHT INTO KHUZIMPI SHEZI ROAD.PROCEED ALONG THIS ROUTE TO JOIN SOLOMON IN RIGHT INTO SOUTH COAST ROAD.PROCEED ALONG SOUTH DU'LL COME TO AN ENGEN JABULA SERVICE STATION ON THE	
12.7	220BHH220BHL0	0198924 - THEATRE LANE TO UMHLATHUZANA.			
	PROCEED ALON	LANE (RANK 82)INTO DR PIXLEY KA SEME STREE G JOSEPH NDULI STREET THEN LEFT INTO JULIUS ROAD (WILLIAMS ROAD) TURN INTO TOMATO HAL	NYERERE AVE (THEN LEFT INTO JOSEPH NDULI STREET (RUSSEL STREET) WARWICK AVE). THEN LEFT INTO MARKET ROAD RIGHT INTO SSENGERS.	
	STREET. PROCE ROAD AND TAKE SET OF ROBOTS TURN AT THE IN INTO SEAWARD UMHLATHUZAN/ BACK INTO UMH	ED ALONG PARK STREET AND TURN RIGT INTO TH THE SOLOMON MAHLANGU DRIVE OFF RAMP. PR TURN LEFT INTO SOUTH COAST ROAD. PROCEED TERSECTION OF SOUTH COAST ROAD AND BLAME ROAD. PICK UP PASSENGERS AND PROCEED ALD ADOAD AND TURN LEFT INTO HARDEN ROAD. PRO	HE CHIEF ALBERT OCEED ALONG T O ALONG SOUTH EY ROAD AND TU DNG THIS ROAD V ICEED ALONG TH SENGERS AT CO,	D. PROCEED ALONG THIS ROAD AND TURN RIGHT INTO PARK LUTHULI SOUTHERN FREEWAY (M4) PROCEED ALONG THIS HIS ROUTE TO JOIN SOLOMON MAHLANGU DRIVE (M7W). AT THE COAST ROAD INTO CLAIRWOOD. WHEN IN CLAIRWOOD MAKE A U RN BACK. PROCEED ALONG SOUTH COAST ROAD AND TURN LEFT WHICH TURNS INTO UMHLATUZANA ROAD. PROCEED ALONG IS ROAD INTO THE SEAVIEW INDUSTRIAL AREA. THE ROAD WINDS POUND ROAD AND RETURN TO CONTINUE ALONG THIS ROUTE ACK.	



GAZETTE

LGKZNG20-2024-AUG

REGION: ALL

 12.8
 220BHH2206LP00198925 - THEATRE LANE TO MAYDON WHARF

 FROM THEATRE LANE (RANK 82)INTO DR PIXLEY KA SEME STREET(WEST STREET) THEN LEFT INTO JOSEPH NDULI STREET(RUSSEL STREET).

 PROCEED ALONG JOSEPH NDULI STREET THEN LEFT INTO JULIUS NYERERE AVE (WARWICK AVE)THEN LEFT INTO MARKET ROAD. RIGHT INTO

 KHUZIMPI SHEZI ROAD (WILLIAMS ROAD). TURN INTO TOMATO HALL TO PICK UP PASSENGERS.

 FROM TOMATO HALL IN MARKET ROAD TURN LEFT INTO DR PIXLEY KA SEME ROAD. TURN RIGHT INTO KHUZIMPI SHEZI ROAD. AT THE SECOND SET

 OF ROBOTS TURN RIGHT AND PROCEED TOWARDS MARGARET MNCADI AVENUE. AT THE ROBOTS UNDER THE M4 SOUTHERN FREEWAY TURN


 RIGHT INTO MAYDON ROAD. PROCEED ALONG THIS ROAD AND AT THE SPLIT JUNCTION PROCEED ALONG JOHNSTONE ROAD AND TURN RIGHT INTO

 CRABTREE ROAD. PROCEED ALONG THIS ROAD AND AT THE INTERSECTION OF SOUTH COAST ROAD A ND SOLOMON MAHLANGU DRIVE TURN

 RIGHT AND RETURN.

This gazette is also available free online at www.gpwonline.co.za

yplicant: BO M D NO. 69050456 Issociation: PA Existing Licence D NO. NOT APP Type of application	89084 FA TAXI ASSOCIATION Holder: NOT APPLICABLE	2) 4) 6)	GAZETTE LGKZNG20-2024-AUG REGION: ALL Gazette Number: LGKZNG20-2024-AUG Applicant Address: 2263 PATA UNIT 5 PIETERMARTIZBURG 3201 Existing Licence Holder Address: NOT APPLICABLE
yplicant: BO M D NO. 69050456 Issociation: PA Existing Licence D NO. NOT APP Type of application	Transport Province of KwaZulu-Natal ber: APP0181429 BHELE 89084 IA TAXI ASSOCIATION Holder: NOT APPLICABLE LICABLE	4)	REGION: ALL Gazette Number: LGKZNG20-2024-AUG Applicant Address: 2263 PATA UNIT 5 PIETERMARTIZBURG 3201 Existing Licence Holder Address:
yplicant: BO M D NO. 69050456 Issociation: PA Existing Licence D NO. NOT APP Type of application	Province of KwaZulu-Natal ber: APP0181429 BHELE 89084 IA TAXI ASSOCIATION Holder: NOT APPLICABLE LICABLE	4)	Gazette Number: LGKZNG20-2024-AUG Applicant Address: 2263 PATA UNIT 5 PIETERMARTIZBURG 3201 Existing Licence Holder Address:
yplicant: BO M D NO. 69050456 Issociation: PA Existing Licence D NO. NOT APP Type of application	BHELE 89084 IA TAXI ASSOCIATION Holder: NOT APPLICABLE LICABLE	4)	Applicant Address: 2263 PATA UNIT 5 PIETERMARTIZBURG 3201 Existing Licence Holder Address:
D NO. 69050456 Issociation: PA Existing Licence D NO. NOT APP Type of application (ehicle Type: Milionation)	89084 TA TAXI ASSOCIATION Holder: NOT APPLICABLE LICABLE	,	2263 PATA UNIT 5 PIETERMARTIZBURG 3201 Existing Licence Holder Address:
D NO. NOT APP Type of applicati Vehicle Type: MI	LICABLE	6)	Existing Licence Holder Address:
ehicle Type: MI	on: NEW OPERATING LICENCE		
		8)	Operating Licence Number: LGKZN0402000053
	NIBUS TAXI	10)	1 X 9-16 (SEATED) + 0 (STANDING)
legion: UMGUN	GUNDLOVU		
INBOUND: FROM ROUTE: POLITIQ 13, MR7,MOSES OUTBOUND: FRC ROUTE: PIETERM RETURN V686, V ALTERNATIVE RC OUTBOUND A.PIETERMARITZ V680 (TO BRIDGE)RET B.PIETERMARITZ PARTRIDGE,POL RESTRICTIONS: ALONG ROUTE SPECIAL CONDIT NOT PERMITTED SPECIAL CONDIT NONE DISPUTES AGAIN	PATA TAXI TERMINAL/S1 (KPE0153) TO PIETERMARITZ UE, V680, V686, RETURN V686, V680 (TO BRIDGE), RETI WABHIDA (EDENDALE), LANGALIBALELE (LONGMARKET, DM PIETERMARITZ:BOURKE-SLATTER(KPC0018) TO PAT ARITZ, PINE, MOSES MABHIDA (EDENDALE), MR7, ROUTE 380, POLITIQUE, H1, POLITIQUE. DUTINGS WEST STREET BUS/TAXI STATION, WEST, LOOP, MOSE URN V680, V686, RETURN V686, V680, POLITIQUE, H1, 1 WEST STREET BUS/TAXI STATION, WEST, BURGER, MC DITINGS WEST STREET BUS/TAXI STATION, WEST, BURGER, MC DITIQUE, V680, (TO BRIDGE), RETURN V680, V686, RETURI VEST STREET TAXISTATION, WEST, PRINCE ALFRED, ITIQUE, V680 (TO BRIDGE), RETURNV680, V686, RETURI 3, ONLY OFF-LOADING OF PASSENGERS IS PERMITTEI TONS: IST PATA TAXI ASSOCIATION	URN V680, P.),RETIEF,PIE TATAXITERM E13, MOUNT SS MABHIDA(I RETURN H1,)SES MABHID SES MABHID (CAMPSDRIF N V686, V680	OLITIQUË, H1, RETURN H1, POLITIQUE, MOUNTPATRIDGE, ROUTE TERMARITZ,SLATTER STREET. IINAL/S1 (KPE0153) PATRIDGE, POLITIQUE, V680 (TO BRIDGE)RETURN V680, V686, EDENDALE), MR7, ROUTE 13, MOUNT PATRIDGE, POLITIQUE, V680 POLITIQUE DA(EDENDALE), MR7, ROUTE 13, MOUNT PATRIDGE, POLITIQUE, V680 N H1, POLITIQUE N, MOSES MABHIDA(EDENDALE), MR7, ROUTE 13, MOUNT D, POLITIQUE, H1 RETURN H1, POLITIQUE.
INBOUND: FROM PATA TAXI TERMINAL/S1 (KPE0153) TO PIETERMARTZ: BOURKE-SLATTER (KPC0018) ROUTE: POLITIQUE, S1, S18, S108, RETURN S18, S1, POLITIQUE, MOUNT PATRIDGE, ROUTE 13, MR7, MOSES MABHIDA (EDENDALE), LANGALIBALELE (LONGMARKET), RETIEF, PIETERMARITZ, SOURKE-SLATTER (KPC0018) TO PATA TAXI TERMINAL/S (KPE0153) ROUTE: PIETERMARITZ, PINE, MOSES MABHIDA (EDENDALE) MR7, ROUTE 13, MOUNT PARTRIDGE, POLITIQUE. ALTERNATIVE ROUTING OUTBOUND A: PIETERMARITZ, WEST STREET BUS/TAXISTATION, WEST, LOOP.MOSES MABHIDA (EDENDALE), MR7, ROUTE 13, MOUNT PARTRIDGE, POLITIQUE B:PIETERMARITZ, WEST STREET BUS/TAXISTATION, WEST, LOOP.MOSES MABHIDA (EDENDALE), MR7, ROUTE 13, MOUNT PARTRIDGE, POLITIQUE B:PIETERMARITZ, WEST STREET BUS/TAXISTATION, WEST, BURGER, MOSES MABHIDA (EDENDALE), MR7, ROUTE 13, MOUNT PARTRIDGE, POLITIQUE C:PIETERMARITZ, WEST STREET BUS/TAXISTATION, WEST, PRINCE ALFRED, CAMPSDRIFT, MOSES MABHIDA (EDENDALE), MR7, ROUTE 13, MOUNT PARTRIDGE, POLITIQUE C:PIETERMARITZ, WEST STREET BUS/TAXISTATION, WEST, PRINCE ALFRED, CAMPSDRIFT, MOSES MABHIDA (EDENDALE), MR7, ROUTE 13, MOUNT PARTRIDGE, POLITIQUE C:PIETERMARITZ, WEST STREET BUS/TAXISTATION, WEST, PRINCE ALFRED, CAMPSDRIFT, MOSES MABHIDA (EDENDALE), MR7, ROUTE 13, MOUNT PARTRIDGE, POLITIQUE C:PIETERMARITZ, WEST STREET BUS/TAXISTATION, WEST, PRINCE ALFRED, CAMPSDRIFT, MOSES MABHIDA (EDENDALE), MR7, ROUTE 13, MOUNT PARTRIDGE, POLITIQUE C:PIETERMARITZ, WEST STREET BUS/TAXISTATION, WEST, PRINCE ALFRED, CAMPSDRIFT, MOSES MABHIDA (EDENDALE), MR7, ROUTE 13, MOUNT PARTRIDGE, POLITIQUE. RESTRICTION: ALONG ROUTE 13, ONLY OFF-LOADING OF PASSENGERS IS PERMITTED. THE LOADING OF PASSENGERS ALONG THIS SECTION OF THE ROUTE IS NOT PERMITTED. SPECIAL CONDITIONS NONE			
	egion: UMGUN 220687220687000 INBOUND: FROM ROUTE: POLITIQ 13, MR7,MOSES I OUTBOUND: FROM RETURN V686, Vi ALTERNATIVE RC OUTBOUND: FROC ROUTE: PIETERNARITZ (TO BRIDGE)RET B.PIETERMARITZ PARTRIDGE,POL PARTRIDGE,POL BSPUTES AGAIN DSPECIAL CONDIT NONE DISPUTES AGAIN CUTE PIETERMARITZ CIDIETERMA	ROUTE: POLITIQUE, V680, V686, RETURN V686, V680 (TO BRIDGE), RET 13, MR7,MOSES MABHIDA (EDENDALE),LANGALIBALELE(LONGMARKET DUTBOUND: FROM PIETERMARITZ:BOURKE-SLATTER(KPC0018) TO PA ROUTE: PIETERMARITZ,PINE,MOSES MABHIDA(EDENDALE),MR7,ROUT RETURN V686, V680, POLITIQUE, H1,POLITIQUE. ALTERNATIVE ROUTINGS OUTBOUND A.PIETERMARITZ,WEST STREET BUS/TAXI STATION,WEST,LOOP,MOSE (TO BRIDGE)RETURN V680, V686, RETURN V686, V680, POLITIQUE, H1, B.PIETERMARITZ,WEST STREET BUS/TAXI STATION,WEST,LOOP,MOSE (TO BRIDGE)RETURN V680, V686, RETURN V686, V680, POLITIQUE, H1, B.PIETERMARITZ,WEST STREET BUS/TAXI STATION,WEST,PURGER,MC V680 (TO BRIDGE)RETURN V680, V686, RETURN V686, V680, POLITIQUE C.PIETERMARITZ, WEST STREET SUS/TAXI STATION,WEST,PRINCE ALFRED PARTRIDGE,POLITIQUE,V680 (TO BRIDGE), RETURN V680, V686, RETUR RESTRICTIONS: ALONG ROUTE 13, ONLY OFF-LOADING OF PASSENGERS IS PERMITTE NOT PERMITTED. SPECIAL CONDITIONS: NONE DISPUTES AGAINST PATA TAXI ASSOCIATION BY DAMBUZA TAXI ASSOCIATION. 22068T22068T00052496 - FLATS . INBOUND: FROM PATA TAXI STAN S18, S1, POLITIQUE, MOU (LONGMARKET), RETIEF, PIETERMARITZ, SLATTER STREET. OUTBOUND: FROM PIETERMARITZ, BOURKE-SLATTER (KPC0018) TO P. ROUTE: PIETERMARITZ, PINE, MOSES MABHIDA (EDENDALE) MR7, ROU ALTERNATIVE ROUTING OUTBOUND A: PIETERMARITZ, WEST STREET BUS/TAXISTATION, WEST, LOOP.MOS B:PIETERMARITZ, WEST STREET BUS/TAXISTATION, WEST, BURGER,MC C:PIETERMARITZ, WEST STREET BUS/TAXISTATION, WEST, BURGER,MC C:	egion: UMGUNGUNDLOVU 22068T22068T00052500 - MALUKAZI. INBOUND: FROM PATA TAXI TERMINAL/S1 (KPE0153) TO PIETERMARITZ:BOURKE-SI ROUTE: POLITIQUE, V680, V686, RETURN V686, V680 (TO BRIDGE), RETURN V680, P 13, MR7,MOSES MABHIDA (EDENDALE),LANGALIBALELE(LONGMARKET),RETIEF,PIE OUTBOUND: FROM PIETERMARITZ:BOURKE-SLATTER(KPC0018) TO PATATAXITERN ROUTE: PIETERMARITZ,PINE,MOSES MABHIDA(EDENDALE),MR7,ROUTE13, MOUNT RETURN V686, V680, POLITIQUE, H1,POLITIQUE. ALTERNATIVE ROUTINGS OUTBOUND A.PIETERMARITZ,WEST STREET BUS/TAXI STATION,WEST,LOOP,MOSES MABHIDA(TO BRIDGE)RETURN V680, V686, RETURN V686, V680, POLITIQUE, H1, RETURN H1, B.PIETERMARITZ,WEST STREET BUS/TAXI STATION,WEST,BURGER,MOSES MABHIDA(TO BRIDGE)RETURN V680, V686, RETURN V686, V680, POLITIQUE, H1, RETURN H1, B.PIETERMARITZ,WEST STREET BUS/TAXI STATION,WEST,BURGER,MOSES MABHIDA(TO BRIDGE)RETURN V680, V686, RETURN V686, V680, POLITIQUE, H1, RETURN H1, B.PIETERMARITZ,WEST STREET JUS/TAXI STATION,WEST,BURGER,MOSES MABHIDA(C.PIETERMARITZ,WEST STREET/TAXISTATION, WEST,PRINCE ALFRED,CAMPSDRIF PARTRIDGE,POLITIQUE,V680 (TO BRIDGE), RETURNV680, V686, RETURN V686, V680 RESTRICTIONS: ALONG ROUTE 13, ONLY OFF-LOADING OF PASSENGERS IS PERMITTED. THE LOAD NOT PERMITTED. SPECIAL CONDITIONS: NONE DISPUTES AGAINST PATA TAXI ASSOCIATION BY DAMBUZA TAXI ASSOCIATION. 22068T20068T00052496 - FLATS . INBOUND: FROM PIAT ATAXI STREMINAL/S1 (KPE0153) TO PIETERMARTZ: BOURKE-SI ROUTE: POLITIQUE, S1, S18, S108, RETURN S18, S1, POLITIQUE, MOUNT PATRIDG (LONGMARKET), RETIEF, PIETERMARITZ, SLATTER STREET. OUTBOUND: FROM PIETERMARITZ, BOURKE-SLATTER (KPC0018) TO PATA TAXI TER ROUTE: PIETERMARITZ, WEST STREET BUS/TAXISTATION, WEST, LOOP.MOSES MABHID. 3.PIETERMARITZ, WEST STREET BUS/TAXISTATION, WEST, LOOP.MOSES MABHID. 3.PIETERMARITZ, WEST STREET BUS/TAXISTATION, WEST, LOOP.MOSES MABHID. 3.PIETERMARITZ, WEST STREET BUS/TAXISTATION, WEST, PRINCE ALFRED,CAMP PARTRIDGE,POLITIQUE. RESTRICTION: ALONG ROUTE 13, ONLY OFF-LOADING OF PASSENGERS IS PERMIT THE ROUTE



		transport Department: Transport Province of KwaZulu-Natal		GAZETTE LGKZNG20-2024-AUG REGION: ALL	
1)	Application Nur	nber: APP0181434	2)	Gazette Number: LGKZNG20-2024-AUG	
3)	Applicant: NV M ID NO. 67061202	IADONDA	4)	Applicant Address: P O BOX 836 IXOPO	
5)	Existing Licenc ID NO. NOT APP	e Holder: NOT APPLICABLE PLICABLE	6)	3276 Existing Licence Holder Address: NOT APPLICABLE	
7)	Type of applicat	tion: NEW OPERATING LICENCE	8)	Operating Licence Number: LGKZN0503000838	
9)	Vehicle Type: M		0) 10)	1 X 9-16 (SEATED) + 0 (STANDING)	
11)	Region: HARRY	GWALA			
12.1	22069U22069U0	0051098 - IXOPO TO MAHEHLE			
	ROAD AFTER A		3KM TURN RIGHT I	O P23?1 ROADAMD AFTER ABOUT 30KM TURN LEFT INTO P122 NTO D724 ROAD TO MAHEHLE. PICKING ND DROPPING OF	
12.2	22069U22069U0	0051099 - IXOPO TO EMAZABEKWENI			
	ROAD ABOUT 8			RIGHT INTO P222 ROAD ABOUT 20KM TURN RIGHT INTO P112 IG AND DROPPING PASSENGERS ALONG THE ROUTE. RETUN TO	
12.3	22069U22069U0	0051100 - IXOPO TO NOKWEJA			
	FROM IXOPO TAXI RANK TURN LEFT INTO P312 ROAD TURN INTO P408 ROAD ABOUT 3KM TO THE P5 ROAD TURN RIGHT AND PROCEED ABOUT 10KM AND TURN LEFT INTO P112 ROAD, PROCEED ABOUT 10KM AND TURN LEFT INTO D310 AND D309 ROAD TO NOKWEJA. PICKING AND DROPPI PASSENGERS ALONG THE ROUTE. RETURN TO IXOPO USING THE SAME ROUTE.				
12.4	22069U2206A010051101 - IXOPO TO RICHMOND FROM IXOPO TAXI RANK TURN RIGHT INTO P312 AFTER 1KM TURN LEFT INTO R56 CROSSING UMKOMAAS RIVER BRIDGE INTO RICHMOND AND PROCEED TO SHEPTONE STREET AND NELSON STREET TAXI RANKS. NO PICKING AND DROPPING PASSENGERS ALONG THE ROUTE. RETURN TO IXOPO USING THE SAME ROUTE.				
12.5	22069U22069U00051102 - IXOPO TO SANDANEZWE FARM				
	FROM IXOPO TAXI RANK, TURN RIGHT INTO P312 ROAD AND TURN LEFT INTO P23-1 ROAD ABOUT 40KM TURN RIGHT INTO D308 AND 5KM TURN LEFT				
12.6		ANDANEZWE FARM. NO PICKING AND DROPPIN 0051097 - IXOPO TO MADZIKANE	IG PASSENGERS ALC	DNG THE ROUTE. RETURN TO IXOPO USING THE SAME ROUTE.	
12.0	FROM IXOPO TA P122 ROAD AND PASSENGERS),	XI RANK TURN RIGHT INTO P312 ROAD AFTER 9 6KM INTO P46 ROAD TO P8-3 ROAD TURN LEF	T FROM P89 ROAD IN	D P231 ROAD ABOUT 30KM ON THE P231 ROAD TURN LEFT INTO TO CREIGHTON VILLAGE (PICKING AND DROPPING OF AND DROPPING PASSNGERS ALONG THE ROUTE. RETURN TO	
12.7		0051091 - IXOPO TO BLAZIUS STORE			
				ONNYBROOK VILLAGE TO BLAZIUS STORE, WITH PICKING &	
12.8		PASSENGERS AND RETURN TO IXOPO TAXI RAN 2051090 - IXOPO TO PIETERMARITZBURG	IK USING THE SAME	ROUTE.	
	FROM IXOPO RA RICHMOND, THO TURN RIGHT IN	ANK, TURN RIGHT INTO P312 ROAD, TURN TO LE DRNVILLE INTO ALEXANDER ROAD, PIETERMAR	RITZBURG TURN LEFT) CROSSING UMKOMAAS RIVER BRIDGE; PASS OUTSIDE I DURBAN ROAD - CHIEF ALBERT LUTHULI (COMMERCIAL) STREET, IOFF STREET, INTO PROFESSOR NYEMBEZI (SYMMONDS) CENTER	
12.9	22069U22069U0	0051096 - IXOPO TO LUFAFA			
				NTO D64 ROAD AND ALTERNATIVE ROAD INTO LUFAFA A3394, E ROUTE. RETURN TO IXOPO IS THE SAME ROUTE.	
12.10		0051092 - IXOPO TO HIGHFLATS			
	TURN LEFT INTO	XI RANK TURN RIGHT INTO P312 ROAD, AFTER D THE HIGHFLATS TAXI RANK. PICKING-UP AND S THE FORWARD ROUTE.	2KM TURN RIGHT IN DROPPING OFF OF I	TO P 22-2 ROAD TO HIGHFLATS AND ABOUT 25KM FROM IXOPO PASSENGERS ALONG THE ROUTE. RETURN TO IXOPO USING THE	
12.11		0051093 - IXOPO TO UMZIMKULU			
				2408 ROAD AND TURN RIGHT INTO P5–1 ROAD AND PROCEED AND ALONG THE ROUTE. RETURN ROUTE TO IXOPO USING THE SAME	
12.12	22069U22069U0	0051094 - IXOPO TO EMASAMINI			
	ROAD P507 INTO		OR D232 GOYINTABA	ABOUT 25KM TURN RIGHT INTO P114 ROAD OR ALTERNATIVE KRALL EMASAMINI. PICKING AND DROPPING PASSENGERS	
12.13		0051095 - IXOPO TO HLANGANANI			
	HLANGANANI,P	, ,		O P23-1 ROAD AND ALTERNATIVE ROAD TO HE ROUTE. RETURN ROUTE TO IXOPO USING THE SAME ROUTE.	
12.14	22069U2206LS1	0051133 - IXOPO TAXI RANK TO DURBAN.			
	THORNVILLE IN	TO DURBAN ROAD, INTO N3, PASS TOLLGATE, I	NTO OLD DUTCH RO) CROSSING UMKOMAAS RIVER BRIDGE; PASS RICHMOND, AD, LEFT INTO MARKET STREET, PASS BEREA RAILWAY STATION, ND RETURN ALONG FORWARD ROUTE IN REVERSE.	

		transport Department: Transport		GAZETTE LGKZNG20-2024-AUG	
	STATE STATE	Province of KwaZulu-Natal		REGION: ALL	
1)	Application Nu	mber: APP0180819	2)	Gazette Number: LGKZNG20-2024-AUG	
3)	Applicant: DN 2 ID NO. 8004225 Association: DI		4)	Applicant Address: P.O. BOX 1264 GLENCOE 3000	
5)	Existing Licence ID NO. NOT API	e Holder: NOT APPLICABLE PLICABLE	6)	Existing Licence Holder Address: NOT APPLICABLE	
7)	Type of applica	tion: NEW OPERATING LICENCE	8)	Operating Licence Number: NOTAVAILABLE	
9)	Vehicle Type: N	IINIBUS	10)	1 X 15 (SEATED) + 0 (STANDING)	
11)	Region: UMZIN	YATHI			
12.1	21004P21003Q1	0047348 - DUNDEE TO POMEROY (VIA HELPMEKAA	R)		
	PROCEED ALO R33 TO POMER	NG VICTORIA STREET, LEFT INTO WILSON STREET	(R33), PROCEED	ITH STREET, TURN RIGHT INTO VICTORIA STREET (R68), ALONG WILSON STREET, FOLLOW R33 TO HELPMEKAAR, FOLLOW E STREET, TURN LEFT INTO POMEROY TAXI RANK AND RETURN	
12.2	2 21004P21004R10047609 - DUNDEE TO PIETERMARITZBURG FROM DUNDEE TAXI RANK TURN RIGHT INTO SMITH STREET, PROCEED ALONG SMITH STREET, TURN RIGHT INTO VICTORIA STREET (R68), PROCEED ALONG VICTORIA STREET (R68), TURN RIGHT INTO KARL LANDMAN STREET, PROCEED ALONG KARL LANDMAN, TURN LEFT INTO R614, PROCEED ALONG R614, TURN LEFT INTO R602, FOLLOW R602 TO WASBANK, FOLLOW R602 TO WESSESNEK, FOLLOW R602 TO ELANDSLAAGTE, PROCEED ALONG R614, TURN LEFT INTO R602, FOLLOW R602 TO WASBANK, FOLLOW R602 TO WESSESNEK, FOLLOW R602 TO ELANDSLAAGTE, PROCEED ALONG R614, TURN LEFT INTO R602, TOUN N11, FOLLOW N11 TO LADYSMITH, TURN LEFT INTO P32, TURN RIGHT INTO P325, PROCEED TO F544, PROCEED ALONG R602, TURN LEFT INTO N11, FOLLOW N11 TO LADYSMITH, TURN LEFT INTO P32, TURN RIGHT INTO P325, PROCEED TO F544, PROCEED ALONG R602, TURN RIGHT AT BHAMBATHA (GREYTOWN R0AD) INTO CHURCH STREET, TURN LEFT INTO N3, PROCEED WITH N3 TO PIETERMARITZBURG, TURN RIGHT AT BHAMBATHA (GREYTOWN R0AD) INTO CHURCH STREET, TURN LEFT INTO MASUKWANA (EAST STREET), TURN RIGHT INTO JABU NDLOVU (LOOP STREET), TURN RIGHT INTO BOSHOFF STREET, TURN LEFT INTO PIET-MARITZ STREET, TURN LEFT INTO PIEN STREET TO CHURCH STREET TERMINAL NO1 (CHURCH/ PINE) (KPC0031). ALTERNATIVE: NEW GREYTOWN ROAD LEFT INTO BHAMBATHA (GREYTOWN ROAD) INTO CHURCH STREET, LEFT INTO MASUKWANA (EAST STREET), RIGHT INTO JABU NDLOVU (LOOP) STREET, RIGHT INTO BOSHOFF STREET, LEFT INTO PIET-MARITZ STREET, TO CHURCH STREET, RIGHT INTO BERG STREET, NEGHT INTO JABU NDLOVU (LOOP) STREET, RIGHT INTO BOSHOFF STREET, LEFT INTO PIET- MARITZ STREET, LEFT INTO PINE STREET, TO CHURCH STREET TERMINAL NO1 (CHURCH / PINE) (KPC0031), AND RETURN INTO CHURCH STREET, LEFT INTO WEST STREET, RIGHT INTO BERG STREET, TO CHURCH STREET, TO CHU				
12.3	REVERSE.	0047596 - DUNDEE TO NKANDLA			
12.3	FROM DUNDEE PROCEED ALO	TAXI RANK TURN RIGHT INTO SMITH STREET, PRO NG VICTORIA STREET (R68), FOLLOW R68/R33, TUR	IN RIGHT INTO R6	ITH STREET, TURN RIGHT INTO VICTORIA STREET (R68), 8 FOLLOW R68 TO NQUTHU, TURN RIGHT AT NQUTHU (R68), RIGHT 1 RETURN ALONG THE FORWARD ROUTE IN REVERSE.	
12.4	21004P2100BF1	0047597 - DUNDEE TO NQUTU			
	PROCEED ALO	NG VICTORIA STREET (R68), FOLLOW R68/R33, TUR	N RIGHT INTO R6	ITH STREET, TURN RIGHT INTO VICTORIA STREET (R68), 8 FOLLOW R68 TO NQUTHU, TURN RIGHT AT NQUTHU (R68/P54), NK, OFFLOAD, LOAD AND ALONG THE FORWARD ROUTE IN	
	BETWEEN DUN	P AND SETTING DOWN OF PASSENGERS ON THIS I DEE TAXI ASSOCIATION AND NQUTHU TAXI ASSOC Y ONLY BE ALLOCATED TO THOSE MEMBERS AND	IATION DATED 20	CONDUCTED STRICTLY AND IN ACCORDANCE WITH AGREEMENT 06. 01. 03. IICH SPECIFICALLY APPLICATION HAVE BEEN MADE AND	
12.5	21004P2100F51	0047349 - DUNDEE TO DANNHAUSER			
	PROCEED ALO R621, PROCEE	NG VICTORIA STREET (R68), TURN INTO KARL LAND	DMAN, PROCEED / TO DANNHAUSER	ITH STREET, TURN RIGHT INTO VICTORIA STREET (R68), ALONG KARL LANDMAN STREET, FOLLOW R68 TURN RIGHT INTO , ACROSS THE BRIDGE INTO DANNHAUSER, TURN LEFT INTO MAIN RN ALONG THE FORWARD ROUTE IN REVERSE.	
12.6	21004P2100F61	0047346 - DUNDEE TO NEWCASTLE			
	PROCEED ALO INTO R621 PRO TO NEWCASTLI	NG VICTORIA STREET (R68), TURN RIGHT INTO KAF CEED ALONG R621 TO HATTINGSPRUIT, FOLLOW F E OFF RAMP, LEFT TO NEWCASTLE (ALLEN STREE	RL LANDMAN STRE R621 TO DANNHAU T), PROCEED ALC	ITH STREET, TURN RIGHT INTO VICTORIA STREET (R68), EET, PROCEED ALONG KARL LANDMAN, FOLLOW R68 TURN RIGHT JSER, FOLLOW R621 TO N11, TURN RIGHT INTO N11, FOLLOW N11 ING ALLEN STREET TURN LEFT INTO TERMINUS STREET, OFFLOAD, LOAD AND RETURN ALONG THE FORWARD ROUTE IN	
12.7	21004P2100FF1	0047595 - DUNDEE TO SITHEMBILE TOWNSHIP, GL	ENCOE		
	PROCEED ALO R614, PROCEE	NG VICTORIA STREET (R68), TURN RIGHT INTO KAF	RL LANDMAN STRE GGAR STREET OF	ITH STREET, TURN RIGHT INTO VICTORIA STREET (R68), EET, PROCEED ALONG KARL LANDMAN STREET, TURN LEFT INTO 8 UITHOEK STREET, ACROSS MAIN STREET TO SITHEMBILE,	

		transport	GAZETTE
		Department:	LGKZNG20-2024-AUG
Ę		Transport Province of KwaZulu-Natal	REGION: ALL
12.8	21004P2207CF0	0047599 - DUNDEE TO ANNIEVILLE	
	PROCEED ALO TURN RIGHT IN	TAXI RANK TURN RIGHT INTO SMITH STREET, PF NG VICTORIA STREET (R68), TURN RIGHT INTO KA TO R621 PROCEED ALONG R621 TO HATTINGSPR	COCEED ALONG SMITH STREET, TURN RIGHT INTO VICTORIA STREET (R68), NRL LANDMAN STREET, PROCEED ALONG KARL LANDMAN STREET, FOLLOW R68 UIT, FOLLOW R621 TO DANNHAUSER, FOLLOW R621, TURN RIGHT INTO P38, K, OFFLOAD, LOAD AND RETURN ALONG THE FORWARD ROUTE IN REVERSE.
	CONDITIONS: N	O PICK UP ALLOWED AT ANNIVILLE AS PER THE I	NSTRUCTION OF DUNDEE TAXI ASSOCIATION.
	PROCEED ALO STREET, PROC	TAXI RANK TURN RIGHT INTO SMITH STREET, PF NG VICTORIA STREET (R68), TURN LEFT INTO BRO	OCCEED ALONG SMITH STREET, TURN RIGHT INTO VICTORIA STREET (R68), DWNING STREET, PROCEED ALONG BROWNING STREET, TURN RIGHT INTO UNION GYLL STREET, PROCEED ALONG ARGYLL STREET TO P272 FOLLOW P272 TO STURN ALONG FORWARD ROUTE IN REVERSE.
12.9	2202DH21004R1	0050923 - DUNDEE TO DURBAN ALTERNATIVE RC	DUTE
	MAIN ROAD (M3 MAIN ROAD M3 INTO J. S. MARI DUTCH ROAD (I (M4) TURN LEF LOAD AND RET ALTERNATIVE FROM DUNDEE	11), TURN RIGHT INTO MOODLE STREET PINETOW I, PROCEED WITH OLD MAIN ROAD, TURN RIGHT WICK HIGHWAY (M13), PROCEED WITH J. S. MARW M13), PROCEED WITH OLD DUTCH ROAD STRAIGH INTO ALBERT STREET, THEN UNGENI ROAD, TU URN AS PER RETURN ROUTE BELOW AND THE RI ROUTE TAXI RANK FOLLOW THE SAME ROUTE UP TO PC	CEED WITH N3 TO CATO RIDGE, ALONG N3 OFF RAMP INTO M13, PROCEED WITH OLD N, AND OFFLOAD ONLY. PROCEED WITH MOODLE STREET, TURN RIGHT INTO OLD INTO STAPPLETON ROAD (M5) PROCEED WITH STAPPLETON ROAD (M5), TURN LEFT //CK HIGHWAY (M13) ONRAMP, INTO N3, PROCEED WITH N3 OFFRAMP INTO OLD TI NTO ALICE STREET, OFFLOAD ONLY AT YMCA. PROCEED WITH ALICE STREET RN LEFT INTO CRABBLE STREET, TURN LEFT INTO OSBORNE STREET, OFFLOAD AND EMAINDER OF THE FORWARD ROUTE IN REVERSE.
	GREYTOWN RC ROAD (M31), PF STREET, TURN STAPPLETON R N3 OFFRAMP IN WITH ALICE STI OSBORNE STRI ROUTE IN REVE CONDITIONS/RI PERMITTED ON	AD TO ONRAMP TO N3, PROCEED WITH N3, BYPA DOCEED WITH OLD MAIN ROAD (M31), TURN RIGH RIGHT INTO OLD MAID ROAD (M31), PROCEED WI IOAD (M5), TURN LEFT INTO J. S. MARWICK HIGHU TIO OLD DUTCH ROAD (M13), PROCEED WITH OLL REET (M4) TURN LEFT INTO ALBERT STREET, THE EET TO OSBORNE TAXI RANK, OFFLOAD AND LOA ERSE. ESTRICTIONS NO PICKING UP OF PASSENGERS IS THE RETURN JOURNEY BETWEEN DUNDEE AND	
		ET, CANONGATE ROAD, INTO THE WESTERN FRE	STREET TAXI RANK INTO FIRST AVENUE JOIN EPSON ROAD, UMGENI ROAD INTO EEWAY (N3) AND PROCEED ALONG N3 AND THE REMAINDER OF THE FORWARD
12.10	2207BP2207BP0	00050946 - DUNDEE TO SIBONGILE TOWNSHIP	
	VICTORIA STRE		OCEED ALONG SMITH STREET, PROCEED ALONG SMITH STREET, TURN RIGHT INTO ND PROCEED ALONG CORNHILL STREET STRAIGHT INTO SIBONGILE. OFFLOAD, LOAD
12.11	2207BP2207BP0	00050948 - DUNDEE TO WASBANK	
	ALONG VICTOR		D ALONG SMITH STREET, TURN RIGHT INTO VICTORIA STREET (R68), PROCEED IG P33-2 TO WASBANK, PROCEED ALONG P33-2, TURN LEFT INTO STATION STREET, RWARD ROUTE IN REVERSE.
12.12	2207BP2207BP0	00050950 - DUNDEE TO VRYHEID	
	WITH R68/33 BE RANK, OFFLOAI CRESCENT, TU CRESCENT, PR	COMING R33, PROCEED WITH R33(P34-3) TO VRY D ONLY. FROM VRYHEID TAXI RANK TURN LEFT IN RN LEFT INTO RAILWAY STATION TAXI RANK, AND	OCEED ALONG SMITH STREET, TURN LEFT INTO VICTORIA STREET (R68), PROCEED 'HEID TOWN STRAIGHT INTO CHURCH STREET, TURN RIGHT INTO VRYHEID TAXI ITO CHURCH STREET, PROCEED ALONG CHURCH STREET STRAIGHT INTO STRETCH O OFFLOAD ONLY. FROM RAILWAY STATION TAXI RANK TURN RIGHT INTO STRECH O VRYHEID TAXI RANK, LOAD ONLY AND RETURN ALONG CHURCH STREET, INTO R33 TE IN REVERSE
12.13	2207BP2207BP0	00050958 - DUNDEE TO DUNDEE HOSPITAL	
	VICTORIA STRE		OCEED ALONG SMITH STREET, PROCEED ALONG SMITH STREET, TURN RIGHT INTO ET, PROCEED STRAIGHT INTO DUNDEE HOSPITAL, OFFLOAD, LOAD AND RETURN
12.14	2207BP2207BP0	0050960 - DUNDEE TO STRATHMORE PARK	
		TAXI RANK TURN RIGHT INTO SMITH STREET, PF TO STRATHMORE, OFFLOAD, LOAD AND RETURN	OCEED ALONG SMITH STREET, TURN RIGHT INTO VICTORIA STREET (R68), AND ALONG FORWARD ROUTE IN REVERSE.
12.15	2207BP2207BP0	00050962 - DUNDEE TO PEACEVALE/FORESTDALE	
	RIGHT INTO HA WITH HAJEE JA COMMERCIAL S	JEE JAMAL STREET, PROCEED ALONG HAJEE JAI MAL STREET INTO FORESTDALE, OFFLOAD, LOAI	OCEED ALONG SMITH STREET, TURN RIGHT INTO VICTORIA STREET (R68), TURN WAL STREET, AND TURN RIGHT INTO PEACEVALE, OFFLOAD AND LOAD. PROCEED). FROM FORESTDALE TURN RIGHT INTO COMMERCIAL STREET, PROCEED ALONG ED ALONG WILSON STREET, TURN RIGHT INTO VICTORIA STREET (R68), PROCEED K.

		transport Department: Transport Province of KwaZulu-Natal	GAZETTE LGKZNG20-2024-AUG REGION: ALL
12.16	FROM DUNDEE PROCEED ALON BABANANGO, FO EMPANGENI (R3 OFFLOAD, LOAD	IG VICTORIA STREET (R68), FOLLOW R68/R3 OLLOW R68 UP TO R34, TURN RIGHT INTO R3	, PROCEED ALONG SMITH STREET, TURN RIGHT INTO VICTORIA STREET (R68), , TURN RIGHT INTO R68, FOLLOW R68 TO NQUTHU, PROCEED ALONG R68 TO 4, FOLLOW R34 TO MELMOTH, FOLLOW R34 TO NKWALENI, TURN LEFT TOWARDS (RAIGHT INTO MAIN ROAD, TURN RIGHT INTO WEIGHTMAN STREET TAXI RANK, E IN REVERSE.
	ALONG VICTOR (R34), INTO R66 FOLLOW R34 TO	IA STREET (R68), FOLLOW R68/R33 TO VRYHI , AND PROCEED TO ULUNDI TAXI RANK, OFF) NKWALENI, TURN LEFT TOWARDS EMPANG	, PROCEED ALONG SMITH STREET, TURN LEFT INTO VICTORIA STREET (R68), PROCEED ID, TURN RIGHT INTO VRYHEID BYPASS (R34) PROCEED ALONG R34 TOWARDS ULUNDI LOAD ONLY. FROM ULUNDI TAXI RANK RETURN TO R34, FOLLOW R34 TO MELMOTH, ENI (R34), PROCEED ALONG R34 TO EMPANGENI STRAIGHT INTO MAIN ROAD, TURN ID AND RETURN ALONG THE FORWARD ROUTE IN REVERSE.
12.17	FROM DUNDEE VICTORIA STRE	ET, LEFT INTO WILSON STREET (R33), PROC	ED ALONG SMITH STREET, TURN RIGHT INTO VICTORIA STREET (R68), PROCEED ALONG ED ALONG WILSON STREET, FOLLOW R33 TO HELPMEKAAR, FOLLOW R33 TO POMEROY FERRY TAXI RANK AND RETURN ALONG ROUTE IN REVERSE.
12.18	FROM DUNDEE	33 - DUNDEE TO STRATHFORD FARM TAXI RANK TURN RIGHT INTO SMITH STREE' ARM AND RETURN WITH PASSENGERS USIN	, FROM SMITH STREET TURN LEFT INTO COMMERCIAL STREET FOLLOW R33 TO 3 THE SAME ROUTE.
12.19	ALTERNATIVE 1 FROM DUNDEE WITH VICTORIA FOLLOW R621 T TO R34 TO MEM ONTO N3, FOLL ONTO SIEMERT STREET, PROCC (R24), PROCEEL PROCEED DE V (JOHANNESBUF ALTERNATIVE 2	TAXI RANK TURN RIGHT INTO SMITH STREET STREET (R68), TURN INTO KARL LANDMAN S O DANHAUSER, FOLLOW R621 TO N11, TURN IEL, FOLLOW R34 TO VREDE, FOLLOW R34 TO JOW N3 TO HEIDELBERG, FOLLOW N3 TO JOH ROAD (M31), PROCEED SIEMERT ROAD, FOL ZED ANDERSON STREET, TURN RIGHT INTO 0 COMMISSIONER STREET, TURN RIGHT INTO ILLIERS STREET, TURN LEFT INTO WANDERE IG RAILWAY STATION TAXI RANK) OFF-LOAD	
	WITH VICTORIA FOLLOW R621 T BYPASS, FOLLC DAN PIENAAR S STREET LEFT IN ON R23, FOLLO TOWARDS JOH/ (M31), PROCEEL STREET, TURN COMMISSIONEF VILLIERS STREE	STREET (R68), TURN INTO KARL LANDMAN S O DANHAUSER, FOLLOW R621 TO N11, TURN W N11 TO VOLKRUST (LAINGSNEK STREET), TREET (R543), PROCEED DAN PIENAAR STRI ITO LOMBARD STREET, PROCEED LOMBARD W R23 PAST GREYLINGSTAD, FOLLOW R23 P ANNESBURG, FOLLOW N3 TO JOHANNESBUR D SIEMERT ROAD, FOLLOW INTO END STREE RIGHT INTO NUGGET STREET, PROCEED NU 3 STREET, TURN RIGHT INTO RISSIK STREET	, PROCEED WITH SMITH STREET, TURN RIGHT INTO VICTORIA STREET (R68), PROCEED TREET (R68), FOLLOW (R68), TURN RIGHT INTO R621, FOLLOW R621 TO HATTING SPRUIT, RIGHT ONTO N11, FOLLOW N11 TO NEWCASTLE BYPASS, PROCEED NEWCASTLE PROCEED LAINGSNEK STREET TURN LEFT INTO JOUBERT STREET TURN RIGHT INTO ET TURN RIGHT ONTO R23 TO STANDERTON (BOTHA STREET), PROCEED BOTHA STREET, TURN LEFT INTO KROG STREET, PROCEED KROG STREET, EXIT STANDERTON SST BALFOUR, FOLLOW R23 TO HEIDELBERG, AT HIELDELBERG TURN RIGHT ONTO N3 G, PROCEED N3 TURN RIGHT ONTO M2, PROCEED M2 OFFRAMP ONTO SIEMERT ROAD T, PROCEED END STREET OFFRAMP ONTO ANDERSON STREET, PROCEED ANDERSON GGET STREET, TURN LEFT INTO COMMISSIONER STREET (R24), PROCEED M00,PROCEED RISSIK STREET, TURN RIGHT INTO DE VILLERS STREET, PROCEED DE ROCEED WANDERERS STREET, TURN LETF INTO NOORD STREET (JOHANNESBURG N THE SAME ROUTE.

	Dej Tra	partment: nsport wince of KwaZulu-Natal		GAZETTE LGKZNG20-2024-AUG REGION: ALL
1) 3)	Application Number: Applicant: TW ZWAN ID NO. 631020557008 Association: DUNDE	E	2) 4)	Gazette Number: LGKZNG20-2024-AUG Applicant Address: PO BOX 1264 DUNDEE 3000
5)	Existing Licence Hole ID NO. NOT APPLICA	der: NOT APPLICABLE BLE	6)	Existing Licence Holder Address: NOT APPLICABLE
7) 9)	Type of application: N Vehicle Type: MINIBU	NEW OPERATING LICENCE	8) 10)	Operating Licence Number: NOTAVAILABLE 1 X 15 (SEATED) + 0 (STANDING)
11)	Region: UMZINYATH			
12.1	FROM DUNDEE TAXI F PROCEED ALONG VIC R33 TO POMEROY, TU	TORIA STREET, LEFT INTO WILSON STREET (I	CEED ALONG SM R33), PROCEED J	ITH STREET, TURN RIGHT INTO VICTORIA STREET (R68), ALONG WILSON STREET, FOLLOW R33 TO HELPMEKAAR, FOLLOW E STREET, TURN LEFT INTO POMEROY TAXI RANK AND RETURN
12.2	ALTERNATIVE ROUTE JOHANNESBURG, TUF STREET, PROCEED W STREET, TURN LEFT I INTO WANDERERS ST FORWARD ROUTE IN ALTERNATIVE ROUTE N3 TOWARDS JOHAMI PROCEED WITH SIEM COMMISSIONER STRE	IN RIGHT INTO M2, PROCEED WITH M2 OFFR, ITH END STREET OFFRAMP INTO ANDERSON NTO COMMISSIONER STREET (R24), TURN NIG IREET, TURN LEFT INTO NOORD STREET (JOH REVERSE. 2: FROM DUNDEE TAXI RANK PROCEED AS P VESBURG, FOLLOW N3 TO JOHANNESBURG, T ERT ROAD, INTO END STREET, INTO ANDERS(EET (R24), TURN RIGHT INTO RISSIK STREET (ETC (R24), TURN RIGHT INTO RISSIK STREET (AMP INTO SIEME STREET, PROCE GHT INTO RISSIK ANNESBURG RA ER ROUTE ABOV TURN RIGHT INTO DN STREET, TUP M9), TURN RIGH	ABOVE UP TO N3 AT HEIDELBERG, FOLLOW N3 TO RT ROAD (M31), PROCEED WITH SIEMERT ROAD, INTO END ED WITH ANDERSON STREET, TURN RIGHT INTO NUGGET STREET (M9), TURN RIGHT INTO DE VILLIERS STREET, TURN LEFT ILWAY TAXI RANK), OFFLOAD, LOAD AND RETURN ALONG THE YE UP TO N3 AT HEIDELBERG. AT HEIDELBERG TURN RIGHT INTO D M2, PROCEED WITH M2 OFFRAMP INTO SIEMERT ROAD (M31), IN RIGHT INTO NUGGET STREET, TURN RIGHT INTO I NITO D VILLIERS STREET, TURN LEFT WANDERERS STREET, OFFLOAD, LOAD AND RETURN ALONG FORWARD ROUTE
12.3	FROM DUNDEE TAXI F PROCEED ALONG VIC PROCEED ALONG R60 PROCEED ALONG R60 PROCEED TO COLENS PIETERMARITZBURG, RIGHT INTO JABU NDI	TORIA STREET (R68), TURN RIGHT INTO KARL (4, TURN LEFT INTO R602, FOLLOW R602 TO W)2, TURN LEFT INTO N11, FOLLOW N11 TO LAD SO, BYPASSING COLENSO, TURN LEFT INTO F TURN RIGHT AT BHAMBATHA (GREYTOWN RC	LANDMAN STRE /ASBANK, FOLLO /YSMITH, TURN L 103, PROCEED T DAD) INTO CHUR HOFF STREET, T	ITH STREET, TURN RIGHT INTO VICTORIA STREET (R68), ET, PROCEED ALONG KARL LANDMAN, TURN LEFT INTO R614, W R602 TO WESSESNEK, FOLLOW R602 TO ELANDSLAAGTE, EFT INTO P32, TURN RIGHT INTO P325, PROCEED TO P544, TO FRERE, TURN LEFT INTO N3, PROCEED WITH N3 TO CH STREET, TURN LEFT INTO MASUKWANA (EAST STREET), TURN URN LEFT INTO PIET-MARITZ STREET, TURN LEFT INTO PINE
	JABU NDLOVU (LOOP) TERMINAL NO1 (CHUF	I STREET, RIGHT INTO BOSHOFF STREET, LEF RCH / PINE) (KPC0031), AND RETURN INTO CHU	T INTO PIET- MA JRCH STREET, L	STREET, LEFT INTO MASUKWANA (EAST STREET), RIGHT INTO RIIZ STREET, LEFT INTO PINE STREET, TO CHURCH STREET EFT INTO WEST STREET, RIGHT INTO BERG STREET, RIGHT INTO PROCEED ALONG THE REMAINDER OF THE FORWARD ROUTE IN
12.4	21004P2100BF1004759	96 - DUNDEE TO NKANDLA		
	PROCEED ALONG VIC	TORIA STREET (R68), FOLLOW R68/R33, TURN	RIGHT INTO R6	ITH STREET, TURN RIGHT INTO VICTORIA STREET (R68), 8 FOLLOW R68 TO NQUTHU, TURN RIGHT AT NQUTHU (R68), RIGHT 1 RETURN ALONG THE FORWARD ROUTE IN REVERSE.
12.5	21004P2100BF1004759	97 - DUNDEE TO NQUTU		
	PROCEED ALONG VIC	TORIA STREET (R68), FOLLOW R68/R33, TURN	I RIGHT INTO R6	ITH STREET, TURN RIGHT INTO VICTORIA STREET (R68), 8 FOLLOW R68 TO NQUTHU, TURN RIGHT AT NQUTHU (R68/P54), IK, OFFLOAD, LOAD AND ALONG THE FORWARD ROUTE IN
	BETWEEN DUNDEE T/	SETTING DOWN OF PASSENGERS ON THIS R AXI ASSOCIATION AND NQUTHU TAXI ASSOCI Y BE ALLOCATED TO THOSE MEMBERS AND \	ATION DATED 20	CONDUCTED STRICTLY AND IN ACCORDANCE WITH AGREEMENT 06. 01. 03. IICH SPECIFICALLY APPLICATION HAVE BEEN MADE AND
12.6	21004P2100F51004734	9 - DUNDEE TO DANNHAUSER		
	PROCEED ALONG VIC R621, PROCEED ALON	TORIA STREET (R68), TURN INTO KARL LANDI NG R621 TO HATTINGSPRUIT, FOLLOW R621 TO	MAN, PROCEED A	ITH STREET, TURN RIGHT INTO VICTORIA STREET (R68), ALONG KARL LANDMAN STREET, FOLLOW R68 TURN RIGHT INTO , ACROSS THE BRIDGE INTO DANNHAUSER, TURN LEFT INTO MAIN IN ALONG THE FORWARD ROUTE IN REVERSE.
12.7	21004P2100F61004734	6 - DUNDEE TO NEWCASTLE		
	PROCEED ALONG VIC INTO R621 PROCEED TO NEWCASTLE OFF	TORIA STREET (R68), TURN RIGHT INTO KARL ALONG R621 TO HATTINGSPRUIT, FOLLOW R6 RAMP, LEFT TO NEWCASTLE (ALLEN STREET	LANDMAN STRE 21 TO DANNHAU), PROCEED ALC	ITH STREET, TURN RIGHT INTO VICTORIA STREET (R68), EET, PROCEED ALONG KARL LANDMAN, FOLLOW R68 TURN RIGHT ISER, FOLLOW R621 TO N11, TURN RIGHT INTO N11, FOLLOW N11 NG ALLEN STREET TURN LEFT INTO TERMINUS STREET, OFFLOAD, LOAD AND RETURN ALONG THE FORWARD ROUTE IN

		transport		AZETTE
25		transport Department:		GAZETTE
1		Transport		LGKZNG20-2024-AUG
A.	Annual State	Province of KwaZulu-N	latal	REGION: ALL
12.8	21004P2100FF10	0047595 - DUNDEE TO SITHEMBIL	E TOWNSHIP, GLENCOE	
	PROCEED ALON R614, PROCEED	IG VICTORIA STREET (R68), TURN	JRN LEFT INTO BIGGAR STREET OR UITHOEK S	T, TURN RIGHT INTO VICTORIA STREET (R68), ED ALONG KARL LANDMAN STREET, TURN LEFT INTO STREET, ACROSS MAIN STREET TO SITHEMBILE,
12.9	21004P2207CF0	0047599 - DUNDEE TO ANNIEVILLI	E	
	PROCEED ALON TURN RIGHT IN	TAXI RANK TURN RIGHT INTO SM NG VICTORIA STREET (R68), TURN TO R621 PROCEED ALONG R621 1	NTH STREET, PROCEED ALONG SMITH STREET N RIGHT INTO KARL LANDMAN STREET, PROCE TO HATTINGSPRUIT, FOLLOW R621 TO DANNHA KANE TAXI RANK, OFFLOAD, LOAD AND RETUR	ED ALONG KARL LANDMAN STREET, FOLLOW R68 AUSER, FOLLOW R621, TURN RIGHT INTO P38,
	CONDITIONS: N	O PICK UP ALLOWED AT ANNIVILI	LE AS PER THE INSTRUCTION OF DUNDEE TAX	ASSOCIATION.
	PROCEED ALON STREET, PROCE ANNIEVILLE, KW	TAXI RANK TURN RIGHT INTO SM IG VICTORIA STREET (R68), TURN EED ALONG UNION STREET, TURI IAMDAKANE TAXI RANK, OFFLOA	N LEFT INTO ARGYLL STREET, PROCEED ALON D, LOAD AND RETURN ALONG FORWARD ROUT	ONG BROWNING STREET, TURN RIGHT INTO UNION IG ARGYLL STREET TO P272 FOLLOW P272 TO
12.10	2202DH21004R1	0050923 - DUNDEE TO DURBAN A	LTERNATIVE ROUTE	
	MAIN ROAD (M3 MAIN ROAD M31 INTO J. S. MARV DUTCH ROAD (M (M4) TURN LEFT	1), TURN RIGHT INTO MOODLE ST I, PROCEED WITH OLD MAIN ROA VICK HIGHWAY (M13), PROCEED V M13), PROCEED WITH OLD DUTCH INTO ALBERT STREET, THEN UM JRN AS PER RETURN ROUTE BEL	TREET PINETOWN, AND OFFLOAD ONLY. PROC D, TURN RIGHT INTO STAPPLETON ROAD (M5) WITH J. S. MARWICK HIGHWAY (M13) ONRAMP, I ROAD STRAIGHT INTO ALICE STREET, OFFLO.	, ALONG N3 OFF RAMP INTO M13, PROCEED WITH OLD EED WITH MOODLE STREET, TURN RIGHT INTO OLD PROCEED WITH STAPPLETON ROAD (M5), TURN LEFT INTO N3, PROCEED WITH N3 OFFRAMP INTO OLD AD ONLY AT YMCA. PROCEED WITH ALICE STREET ET, TURN LEFT INTO OSBORNE STREET, OFFLOAD AND ROUTE IN REVERSE.
	FROM DUNDEE GREYTOWN, PF GREYTOWN, PG GREYTOWN RO ROAD (M31), PR STREET, TURN I STAPPLETON R N3 OFFRAMP IN WITH ALICE STF OSBORNE STRE ROUTE IN REVE	TAXI RANK FOLLOW THE SAME R KOCEED TO NEW HANOVER, AND AD TO ONRAMP TO N3, PROCEEL OCEED WITH OLD MAIN ROAD (M3 OAD (M5), TURN LEFT INTO J. S. M TO OLD DUTCH ROAD (M13), PRO REET (M4) TURN LEFT INTO ALBER EET TO OSBORNE TAXI RANK, OFI RSE.	PROCEED TO PIETERMÁRITZBURG, ENTERING D WITH N3, BYPASS CATO RIDGE, PROCEED AL I31), TURN RIGHT INTO MODDLE STREET PINET 1), PROCEED WITH OLD MAIN ROAD M31, TURN WARWICK HIGHWAY (M13), PROCEED WITH J. S OCEED WITH OLD DUTCH ROAD STRAIGHT INTC RT STREET, THEN INTO UMGENI ROAD, TURN L FLOAD AND LOAD AND RETURN AS PER RETUF	RN ROUTE AND THE REMAINDER OF THE FORWARD
	PERMITTED ON RETURN ROUTE	THE RETURN JOURNEY BETWEE FROM DURBAN TO DUNDEE FRO ET, CANONGATE ROAD, INTO THE	IN DUNDEE AND DURBAN. OM OSBOURNE STREET TAXI RANK INTO FIRST	JOURNEY, NO SETTING DOWN OF PASSENGERS IS AVENUE JOIN EPSON ROAD, UMGENI ROAD INTO NG N3 AND THE REMAINDER OF THE FORWARD
12.11		0050946 - DUNDEE TO SIBONGILE		
	VICTORIA STRE AND RETURN A	et (R68), turn left into conri Long the forward route in F	HILL STREET, AND PROCEED ALONG CORNHILI REVERSE.	, PROCEED ALONG SMITH STREET, TURN RIGHT INTO L STREET STRAIGHT INTO SIBONGILE. OFFLOAD, LOAD
12.12		0050947 - DUNDEE TO RORKE'S D		
	PROCEED ALON	IG VICTORIA STREET (R68), TURN	ITH STREET, PROCEED ALONG SMITH STREET N LEFT INTO WILSON STREET (R33), PROCEED A D TO RORKE DRIFT, SHIYANE MISSION, OFF LOA D TO RORKE DRIFT, SHIYANE MISSION, OFF LOA	, TURN RIGHT INTO VICTORIA STREET (1668), ALONG WILSON STREET, FOLLOW R33, TURN LEFT AD, LOAD AND RETURN ALONG THE FORWARD ROUTE
12.13	2207BP2207BP0	0050948 - DUNDEE TO WASBANK		
	ALONG VICTOR	IA STREET (R68), FOLLOW P33-2,	IREET, PROCEED ALONG SMITH STREET, TURN PROCEED ALONG P33-2 TO WASBANK, PROCE I ALONG THE FORWARD ROUTE IN REVERSE.	N RIGHT INTO VICTORIA STREET (R68), PROCEED ED ALONG P33-2, TURN LEFT INTO STATION STREET,
12.14		0050950 - DUNDEE TO VRYHEID		
	WITH R68/33 BE RANK, OFFLOAD CRESCENT, TUP CRESCENT, PRO	COMING R33, PROCEED WITH R3 O ONLY. FROM VRYHEID TAXI RAN RN LEFT INTO RAILWAY STATION	I3(P34-3) TO VRYHEID TOWN STRAIGHT INTO CE VK TURN LEFT INTO CHURCH STREET, PROCEE TAXI RANK, AND OFFLOAD ONLY. FROM RAILW URN RIGHT INTO VRYHEID TAXI RANK, LOAD O	, TURN LEFT INTO VICTORIA STREET (R68), PROCEED HURCH STREET, TURN RIGHT INTO VRYHEID TAXI ED ALONG CHURCH STREET STRAIGHT INTO STRETCH /AY STATION TAXI RANK TURN RIGHT INTO STRECH NLY AND RETURN ALONG CHURCH STREET, INTO R33
12.15		0050958 - DUNDEE TO DUNDEE H		
	VICTORIA STRE			, PROCEED ALONG SMITH STREET, TURN RIGHT INTO DUNDEE HOSPITAL, OFFLOAD, LOAD AND RETURN
12.16		0050960 - DUNDEE TO STRATHMO		, TURN RIGHT INTO VICTORIA STREET (R68), AND
10.17	TURN RIGHT IN	TO STRATHMORE, OFFLOAD, LOA	AD AND RETURN ALONG FORWARD ROUTE IN F	
12.17	FROM DUNDEE RIGHT INTO HA WITH HAJEE JAI COMMERCIAL S	JEE JAMAL STREET, PROCEED AL MAL STREET INTO FORESTDALE,	IITH STREET, PROCEED ALONG SMITH STREET LONG HAJEE JAMAL STREET, AND TURN RIGHT OFFLOAD, LOAD. FROM FORESTDALE TURN RI STREET, PROCEED ALONG WILSON STREET, TU	, TURN RIGHT INTO VICTORIA STREET (R68), TURN INTO PEACEVALE, OFFLOAD AND LOAD. PROCEED IGHT INTO COMMERCIAL STREET, PROCEED ALONG URN RIGHT INTO VICTORIA STREET (R68), PROCEED

		transport Department: Transport Province of KwaZulu-Natal	GAZETTE LGKZNG20-2024-AUG REGION: ALL
12.18	2207BP2207XJ10	0050582 - DUNDEE TO EMPANGENI	
	PROCEED ALON BABANANGO, FO EMPANGENI (R3	IG VICTORIA STREET (R68), FOLLOW R68/R33 DLLOW R68 UP TO R34, TURN RIGHT INTO R3	PROCEED ALONG SMITH STREET, TURN RIGHT INTO VICTORIA STREET (R68), TURN RIGHT INTO R68, FOLLOW R68 TO NQUTHU, PROCEED ALONG R68 TO I, FOLLOW R34 TO MELMOTH, FOLLOW R34 TO NKWALENI, TURN LEFT TOWARDS RAIGHT INTO MAIN ROAD, TURN RIGHT INTO WEIGHTMAN STREET TAXI RANK, IN REVERSE.
	ALONG VICTORI (R34), INTO R66 FOLLOW R34 TC	A STREET (R68), FOLLOW R68/R33 TO VRYHE , AND PROCEED TO ULUNDI TAXI RANK, OFFI) NKWALENI, TURN LEFT TOWARDS EMPANG	PROCEED ALONG SMITH STREET, TURN LEFT INTO VICTORIA STREET (R68), PROCEED ID, TURN RIGHT INTO VRYHEID BYPASS (R34) PROCEED ALONG R34 TOWARDS ULUNDI OAD ONLY, FROM ULUNDI TAXI RANK RETURN TO R34, FOLLOW R34 TO MELMOTH, ENI (R34), PROCEED ALONG R34 TO EMPANGENI STRAIGHT INTO MAIN ROAD, TURN D AND RETURN ALONG THE FORWARD ROUTE IN REVERSE.
12.19	(R68), PROCEED	ALONG VICTORIA STREET, LEFT INTO WILSO	NTO SMITH, PROCEED ALONG SMITH STREET, TURN RIGHT INTO VICTORIA STREET IN STREET (R33), PROCEED ALONG WILSON STREET, FOLLOW R33 TO HELPMEKAAR, Y FOLLOW R33 TO TUGELA FERRY TAXI RANK AND RETURN ALONG ROUTE IN
12.20	FROM DUNDEE VICTORIA STRE	ET, LEFT INTO WILSON STREET (R33), PROCE	ED ALONG SMITH STREET, TURN RIGHT INTO VICTORIA STREET (R68), PROCEED ALONG ED ALONG WILSON STREET, FOLLOW R33 TO HELPMEKAAR, FOLLOW R33 TO POMEROY FERRY TAXI RANK AND RETURN ALONG ROUTE IN REVERSE.
12.21	FROM DUNDEE	33 - DUNDEE TO STRATHFORD FARM TAXI RANK TURN RIGHT INTO SMITH STREET ARM AND RETURN WITH PASSENGERS USING	FROM SMITH STREET TURN LEFT INTO COMMERCIAL STREET FOLLOW R33 TO B THE SAME ROUTE.

	transport Department: Transport Province of KwaZulu-Natal		GAZETTE LGKZNG20-2024-AUG REGION: ALL Gazette Number: LGKZNG20-2024-AUG		
1)		2)			
3)	Applicant: JP MOLOI ID NO. 6209085737089 Association: DUNDEE TRANSPORT ASSOCIATION	4)	Applicant Address: P.O BOX 1264 DUNDEE 3000		
5)	Existing Licence Holder: G SINGH ID NO. 7110280028085	6)	Existing Licence Holder Address: P.O BOX 408 GLENCOE 2930		
7)	Type of application: NORMAL TRANSFER	8)	Operating Licence Number: LGKZN0203000163		
9)	Vehicle Type: MINIBUS	10)	1 X 15 (SEATED) + 0 (STANDING)		
11)	Region: UMZINYATHI	,			
12.1	21004P2100BF10047597 - DUNDEE TO NQUTU				
	FROM DUNDEE TAXI RANK TURN RIGHT INTO SMITH STREET, PROCEE PROCEED ALONG VICTORIA STREET (R68), FOLLOW R68/R33, TURN RI ACROSS P54 INTO P36/2, PROCEED ALONG P36/2 TURN LEFT INTO NQI REVERSE.	GHT INTO RE	8 FOLLOW R68 TO NQUTHU, TURN RIGHT AT NQUTHU (R68/P54),		
	CONDITIONS / RESTRICTIONS THE PICKING UP AND SETTING DOWN OF PASSENGERS ON THIS ROU' BETWEEN DUNDEE TAXI ASSOCIATION AND NQUTHU TAXI ASSOCIATION THE ROUTE MAY ONLY BE ALLOCATED TO THOSE MEMBERS AND VEH APPROVED BY THE BOARD.	ON DATED 20	06. 01. 03.		
12.2	21004P2207CF00047599 - DUNDEE TO ANNIEVILLE				
	ALTERANTIVE 1 FROM DUNDEE TAXI RANK TURN RIGHT INTO SMITH STREET, PROCEED ALONG SMITH STREET, TURN RIGHT INTO VICTORIA STREET (R68), PROCEED ALONG VICTORIA STREET (R68), TURN RIGHT INTO KARL LANDMAN STREET, PROCEED ALONG KARL LANDMAN STREET, FOLLOW R68 TURN RIGHT INTO R621 PROCEED ALONG R621 TO HATTINGSPRUIT, FOLLOW R621 TO DANNHAUSER, FOLLOW R621, TURN RIGHT INTO P38, PROCEED ALONG P38 TO ANNIEVILLE, KWAMDAKANE TAXI RANK, OFFLOAD, LOAD AND RETURN ALONG THE FORWARD ROUTE IN REVERSE. CONDITIONS: NO PICK UP ALLOWED AT ANNIVILLE AS PER THE INSTRUCTION OF DUNDEE TAXI ASSOCIATION. ALTERNATIVE 2 FROM DUNDEE TAXI RANK TURN RIGHT INTO SMITH STREET, PROCEED ALONG SMITH STREET, TURN RIGHT INTO VICTORIA STREET (R68), PROCEED ALONG VICTORIA STREET (R68), TURN LEFT INTO BROWNING STREET, PROCEED ALONG BROWNING STREET, TURN RIGHT INTO UNION				
	ANNIEVILLE, KWAMDAKANE TAXI RANK, OFFLOAD, LOAD AND RETURN	I ALONG FOF	WARD ROUTE IN REVERSE.		
12.3	21004P21003Q10047348 - DUNDEE TO POMEROY (VIA HELPMEKAAR) FROM DUNDEE TAXI RANK TURN RIGHT INTO SMITH STREET, PROCEE PROCEED ALONG VICTORIA STREET, LEFT INTO WILSON STREET (R33 R33 TO POMEROY, TURN INTO SHEPSTONE STREET, PROCEED ALONG ALONG THE FORWARD ROUTE IN REVERSE.), PROCEED	ALONG WILSON STREET, FOLLOW R33 TO HELPMEKAAR, FOLLOW		
12.4	21004P2100F510047349 - DUNDEE TO DANNHAUSER				
	FROM DUNDEE TAXI RANK TURN RIGHT INTO SMITH STREET, PROCEE PROCEED ALONG VICTORIA STREET (R68), TURN INTO KARL LANDMAN R621, PROCEED ALONG R621 TO HATTINGSPRUIT, FOLLOW R621 TO D STREET (R204) AND PROCEED TO DANNHAUSER TAXI RANK, OFF LOAI	N, PROCEED	ALONG KARL LANDMAN STREET, FOLLOW R68 TURN RIGHT INTO 8, ACROSS THE BRIDGE INTO DANNHAUSER, TURN LEFT INTO MAIN		
12.5	21004P2100FF10047594 - DUNDEE TO LADYSMITH				
	FROM DUNDEE TAXI RANK TURN RIGHT INTO SMITH STREET, PROCEE PROCEED ALONG VICTORIA STREET (R68), TURN RIGHT INTO KARL LA R614, PROCEED ALONG R614, TURN LEFT INTO R602, PROCEED ALON N11 STRAIGHT TO NEWCASTLE ROAD, PROCEED ALONG ROWCASTLE RIGHT INTO ILLING STREET TAXI RANK, OFFLOAD ONLY. PROCEED AL CROWSHAW ROAD, PROCEED ALONG CROWSHAW ROAD, STRAIGHT I LADYSMITH TAXI RANK, OFFLOAD, LOAD AND RETURN ALONG THE FO	NDMAN STR G R602, TURI ROAD, TURN ONG ILLING S NTO LYELL F	EET, PROCEED ALONG KARL LANDMAN STREET, TÜRN LEFT INTO N LEFT INTO N11, FOLLOW N11 TO LADYSMITH, PROCEED ALONG I LEFT INTO WILLIS STREET, PROCEED WILLIS STREET, TURN STREET, TURN RIGHT INTO ALFRED STREET, TURN LEFT INTO ROAD, PROCEED ALONG LYELL ROAD, AND TURN LEFT INTO		
12.6	21004P2100FF10047595 - DUNDEE TO SITHEMBILE TOWNSHIP, GLENCO	DE			
	FROM DUNDEE TAXI RANK TURN RIGHT INTO SMITH STREET, PROCEE PROCEED ALONG VICTORIA STREET (R68), TURN RIGHT INTO KARL LA R614, PROCEED ALONG R614 INTO GLENCOE, TURN LEFT INTO BIGGA OFFLOAD, LOAD AND RETURN ALONG THE FORWARD ROUTE IN REVE	NDMAN STR	EET, PROCEED ALONG KARL LANDMAN STREET, TURN LEFT INTO		
12.7	21004P2100BF10047596 - DUNDEE TO NKANDLA				
	FROM DUNDEE TAXI RANK TURN RIGHT INTO SMITH STREET, PROCEE PROCEED ALONG VICTORIA STREET (R68), FOLLOW R68/R33, TURN RI INTO P50/3, PROCEED ALONG P50/3 TO NKANDLA TAXI RANK, OFFLOA	GHT INTO RE	8 FOLLOW R68 TO NQUTHU, TURN RIGHT AT NQUTHU (R68), RIGHT		

CONTINUES ON PAGE 130 OF BOOK 2

Printed by and obtainable from the Government Printer, Bosman Street, Private Bag X85, Pretoria, 0001. Contact Centre Tel: 012-748 6200. eMail: info.egazette@gpw.gov.za Publications: Tel: (012) 748 6053, 748 6061, 748 6065

This gazette is also available free online at www.gpwonline.co.za



KwaZulu-Natal Province KwaZulu-Natal Provinsie

ISIFUNDAZWE SAKWAZULU-NATALI

Provincial Gazette • Provinsiale Koerant • Igazethi Yesifundazwe


(Registered at the post office as a newspaper) • (As 'n nuusblad by die poskantoor geregistreer) (Irejistiwee njengephephandaba eposihhovisi)

Vol: 18

PIETERMARITZBURG 12 SEPTEMBER 2024 12 SEPTEMBER 2024

No: 2733

PART 2 OF 2



a

J.		transport Department:		GAZETTE LGKZNG20-2024-AUG
4	Summer Summer	Transport Province of KwaZulu-Natal		REGION: ALL
12.8	FROM DUNDEE PROCEED ALOI PROCEED ALOI PROCEED ALOI PROCEED ALO PROCEED TO C PIETERMARITZI RIGHT INTO JAB	0047609 - DUNDEE TO PIETERMARITZBURG TAXI RANK TURN RIGHT INTO SMITH STREET, P NG VICTORIA STREET (R68), TURN RIGHT INTO M NG R614, TURN LEFT INTO R602, FOLLOW R602 T NG R602, TURN LEFT INTO N11, FOLLOW N11 TO SOLENSO, BYPASSING COLENSO, TURN LEFT IN BURG, TURN RIGHT AT BHAMBATHA (GREYTOW BU NDLOVU (LOOP STREET), TURN RIGHT INTO I URCH STREET TERMINAL NO1 (CHURCH/ PINE) ((ARL LANDMAN STREET, PROCED AL FO WASBANK, FOLLOW R602 TO WESS LADYSMITH, TURN LEFT INTO P32, TL TO R103, PROCEED TO FRERE, TURN N ROAD) INTO CHURCH STREET, TUR SOSHOFF STREET, TURN LEFT INTO F	LONG KARL LANDMAN, TURN LEFT INTO R614, SESNEK, FOLLOW R602 TO ELANDSLAAGTE, JRN RIGHT INTO P325, PROCEED TO P544, LEFT INTO N3, PROCEED WITH N3 TO N LEFT INTO MASUKWANA (EAST STREET), TURN
	JABU NDLOVU TERMINAL NO1		LEFT INTO PIET- MARITZ STREET, LE CHURCH STREET, LEFT INTO WEST S	ITO MASUKWANA (EAST STREET), RIGHT INTO FT INTO PINE STREET, TO CHURCH STREET STREET, RIGHT INTO BERG STREET, RIGHT INTO IG THE REMAINDER OF THE FORWARD ROUTE IN
12.9	FROM DUNDEE INTO BROWNIN RIGHT INTO UN	00050963 - DUNDEE TO PEACEVALE / FORESTDA TAXI RANK TURN RIGHT INTO SMITH STREET, P G STREET, AND PROCEED ALONG BROWNING S ION STREET, PROCEED ALONG UNION STREET, NG KARL LANDMAN STREET, TURN LEFT INTO B	ROCEED ALONG SMITH STREET, TUR STREET STRAIGHT INTO MPATI ROAD, TURN LEFT INTO KARL LANDMAN STF	REET TO PICK N PAY CENTRE, OFFLOAD, LOAD.
12.10		0050582 - DUNDEE TO EMPANGENI	· · · · · · · · · · · · · · · · · · ·	
	PROCEED ALOI BABANANGO, F EMPANGENI (R: OFFLOAD, LOAI	TAXI RANK TURN RIGHT INTO SMITH STREET, P NG VICTORIA STREET (R68), FOLLOW R68/R33, T OLLOW R68 UP TO R34, TURN RIGHT INTO R34, 34), PROCEED ALONG R34 TO EMPANGENI, STR. D AND RETURN ALONG THE FORWARD ROUTE II	URN RIGHT INTO R68, FOLLOW R68 TO FOLLOW R34 TO MELMOTH, FOLLOW AIGHT INTO MAIN ROAD, TURN RIGHT	O NQUTHU, PROCEED ALONG R68 TO R34 TO NKWALENI, TURN LEFT TOWARDS
	ALONG VICTOR (R34), INTO R66 FOLLOW R34 T0		, TURN RIGHT INTO VRYHEID BYPASS AD ONLY. FROM ULUNDI TAXI RANK R II (R34), PROCEED ALONG R34 TO EMP	PANGENI STRAIGHT INTO MAIN ROAD, TURN
12.11	2202DH21004R1	10050923 - DUNDEE TO DURBAN ALTERNATIVE F	OUTE	
	MAIN ROAD (M3 MAIN ROAD M3 INTO J. S. MARN DUTCH ROAD (I (M4) TURN LEF	31), TURN RIGHT INTO MOODLE STREET PINETO 1, PROCEED WITH OLD MAIN ROAD, TURN RIGH WICK HIGHWAY (M13), PROCEED WITH J. S. MAR M13), PROCEED WITH OLD DUTCH ROAD STRAIG T INTO ALBERT STREET, THEN UMGENI ROAD, T URN AS PER RETURN ROUTE BELOW AND THE I	WN, AND OFFLOAD ONLY. PROCEED \ I INTO STAPPLETON ROAD (M5) PROC WICK HIGHWAY (M13) ONRAMP, INTO SHT INTO ALICE STREET, OFFLOAD OI URN LEFT INTO CRABBLE STREET, TL	CEED WITH STAPPLETON ROAD (M5), TURN LEFT N3, PROCEED WITH N3 OFFRAMP INTO OLD NLY AT YMCA. PROCEED WITH ALICE STREET JRN LEFT INTO OSBORNE STREET, OFFLOAD AND
	GREYTOWN, PF GREYTOWN RC ROAD (M31), PF STREET, TURN STAPPLETON F N3 OFFRAMP IN WITH ALICE STI OSBORNE STRI	DAD TO ONRAMP TO N3, PROCEED WITH N3, BYP ROCEED WITH OLD MAIN ROAD (M31), TURN RIG RIGHT INTO OLD MAID ROAD (M31), PROCEED V ROAD (M5), TURN LEFT INTO J. S. MARWICK HIGH ITO OLD DUTCH ROAD (M13), PROCEED WITH O REET (M4) TURN LEFT INTO ALBERT STREET, TH EET TO OSBORNE TAXI RANK, OFFLOAD AND LC	PIETERMARITZBURG, ENTERING ALO PIETERMARITZBURG, PROCEED ALONG TH INTO MODLE STREET PINETOWN VITH OLD MAIN ROAD M31, TURN RIGH WAY (M13), PROCEED WITH J. S. MAR LD DUTCH ROAD STRAIGHT INTO ALIC LEN INTO UMGENI ROAD, TURN LEFT I	NG NEW GREYTOWN ROAD, PROCEED WITH NEW N3- OFF RAMP INTO M13, LEFT INTO OLD MAIN , OFFLOAD ONLY. PROCEED WITH MOODLE HT INTO STAPPLETON ROAD (M5) PROCEED WITH WICK HIGHWAY (M13), INTO N3, PROCEED WITH 25 STREET, OFFLOAD ONLY AT YMCA. PROCEED NTO CRABBLE STREET, TURN LEFT INTO
	PERMITTED ON RETURN ROUTI	ESTRICTIONS NO PICKING UP OF PASSENGERS I THE RETURN JOURNEY BETWEEN DUNDEE AN E FROM DURBAN TO DUNDEE FROM OSBOURNE EET, CANONGATE ROAD, INTO THE WESTERN FF	D DURBAN. STREET TAXI RANK INTO FIRST AVE	NUE JOIN EPSON ROAD, UMGENI ROAD INTO
12.12	FROM DUNDEE	00050946 - DUNDEE TO SIBONGILE TOWNSHIP		DEED ALONG SMITH STREET, TURN RIGHT INTO HEET STRAIGHT INTO SIBONGILE. OFFLOAD, LOAD
12.13	AND RETURN A	LONG THE FORWARD ROUTE IN REVERSE.		ILL'I GINAIGITI INTO SIDOINGILE. UFFLOAD, LUAD
12.10	FROM DUNDEE PROCEED ALO	TAXI RANK TURN RIGHT INTO SMITH STREET, P NG VICTORIA STREET (R68), TURN LEFT INTO WI	PROCEED ALONG SMITH STREET, TUR	
12.14		00050948 - DUNDEE TO WASBANK		
	ALONG VICTOR	TAXI RANK RIGHT INTO SMITH STREET, PROCE NA STREET (R68), FOLLOW P33-2, PROCEED ALC I RANK, OFFLOAD, LOAD, RETURN ALONG THE F	NG P33-2 TO WASBANK, PROCEED AL	HT INTO VICTORIA STREET (R68), PROCEED LONG P33-2, TURN LEFT INTO STATION STREET,
12.15	2207BP2207BP0	00050950 - DUNDEE TO VRYHEID		
	WITH R68/33 BE RANK, OFFLOAI CRESCENT, TU CRESCENT, PR	ECOMING R33, PROCEED WITH R33(P34-3) TO VF D ONLY. FROM VRYHEID TAXI RANK TURN LEFT RN LEFT INTO RAILWAY STATION TAXI RANK, AN	IYHEID TOWN STRAIGHT INTO CHURC INTO CHURCH STREET, PROCEED AL ID OFFLOAD ONLY, FROM RAILWAY S TO VRYHEID TAXI RANK, LOAD ONLY A	ONG CHURCH STREET STRAIGHT INTO STRETCH

-

		transport	GAZETTE
- Ch		Department:	LGKZNG20-2024-AUG
		Transport	REGION: ALL
	Southering State	Province of KwaZulu-N	atal REGION. ALL
12.16	2207BP2207BP00	0050958 - DUNDEE TO DUNDEE HO	DSPITAL
	VICTORIA STREE		TH STREET, PROCEED ALONG SMITH STREET, PROCEED ALONG SMITH STREET, TURN RIGHT INTO IRATION STREET, PROCEED STRAIGHT INTO DUNDEE HOSPITAL, OFFLOAD, LOAD AND RETURN
12.17	2207BP2207BP00	0050960 - DUNDEE TO STRATHMO	RE PARK
			TH STREET, PROCEED ALONG SMITH STREET, TURN RIGHT INTO VICTORIA STREET (R68), AND D AND RETURN ALONG FORWARD ROUTE IN REVERSE.
12.18	21004P2100F610	047346 - DUNDEE TO NEWCASTLE	
	PROCEED ALON INTO R621 PROC TO NEWCASTLE	G VICTORIA STREET (R68), TURN CEED ALONG R621 TO HATTINGSF OFF RAMP, LEFT TO NEWCASTL	TH STREET, PROCEED ALONG SMITH STREET, TURN RIGHT INTO VICTORIA STREET (R68), RIGHT INTO KARL LANDMAN STREET, PROCEED ALONG KARL LANDMAN, FOLLOW R68 TURN RIGHT 'RUIT, FOLLOW R621 TO DANNHAUSER, FOLLOW R621 TO N11, TURN RIGHT INTO N11, FOLLOW N11 E (ALLEN STREET), PROCEED ALONG ALLEN STREET TURN LEFT INTO TERMINUS STREET, IT INTO NEWCASTLE TAXI RANK, OFFLOAD, LOAD AND RETURN ALONG THE FORWARD ROUTE IN
12.19	FROM DUNDEE	ET, LEFT INTO WILSON STREET (F	TH, PROCEED ALONG SMITH STREET, TURN RIGHT INTO VICTORIA STREET (R68), PROCEED ALONG I33), PROCEED ALONG WILSON STREET, FOLLOW R33 TO HELPMEKAAR, FOLLOW R33 TO POMEROY FO TUGELA FERRY TAXI RANK AND RETURN ALONG ROUTE IN REVERSE.
12.20	KZPRERC272583	33 - DUNDEE TO STRATHFORD FA	RM
		TAXI RANK TURN RIGHT INTO SMI ARM AND RETURN WITH PASSEN	TH STREET, FROM SMITH STREET TURN LEFT INTO COMMERCIAL STREET FOLLOW R33 TO GERS USING THE SAME ROUTE.
12.21	ALTERNATIVE 1 FROM DUNDEE : WITH VICTORIA : FOLLOW R621 TI TO R34 TO MEMI ONTO N3, FOLLO ONTO SIEMERT STREET, PROCEE (R24), PROCEED PROCEED DE VII (JOHANNESBUR ALTERNATIVE 2 FROM DUNDEE : WITH VICTORIA FOLLOW R621 TI BVPASS, FOLLO DAN PIENAAR S' STREET LEFT IN ON R23, FOLLOV TOWARDS JOHO	STREET (R68), TURN INTO KARL L O DANHAUSER, FOLLOW R621 TO EL, FOLLOW R34 TO VREDE, FOLLOW R0AD (M31), PROCEED SIEMERT ED ANDERSON STREET, TURN RI COMMISSIONER STREET, TURN LIEFS NTO G RAILWAY STATION TAXI RANK) TAXI RANK TURN RIGHT INTO SMI STREET (R68), TURN INTO KARL L O DANHAUSER, FOLLOW R621 TO W N11 TO VOLKRUST (LAINGSNEI TREET (R543), PROCEED DAN PIE TO LOMBARD STREET, PROCEED V R23 PAST GREYLINGSTAD, FOL INNESBURG, FOLLOW INTO JOH, SIEMERT ROAD, FOLLOW INTO JOH.	TH STREET, PROCEED WITH SMITH STREET, TURN RIGHT INTO VICTORIA STREET (R68), PROCEED ANDMAN STREET (R68), FOLLOW R68, TURN RIGHT INTO R621, FOLLOW R621 TO HATTING SPRUIT, N11, TURN RIGHT TO N11, FOLLOW N11 TO NEWCASTLE, TURN LEFT ONTO R34 (MEMEL), PROCEED OW R34 TO CORNELIA (R103), FOLLOW N103 TO VILLIERS, PROCEED TO VILLIERS TURN RIGHT N3 TO JOHANNESBURG, PROCEED WITH N3 TURN RIGHT ONTO M2, PROCEED WITH M2, OFFRAMP ROAD, FOLLOW INTO END STREET, PROCEED WITH STORET, TURN LEFT INTO COMMISSIONER STREET RIGHT INTO NUGGET STREET, PROCEED NUGGET STREET, TURN LEFT INTO COMMISSIONER STREET RIGHT INTO RISSIK STREET (M9), PROCEED RISSIK STREET TURN RIGHT TO DE VILLIERS STREET OFF-LOAD AND RETURN THE SAME ROUTE. TH STREET, PROCEED WANDERERS STREET TURN LEFT INTO NOORD STREET OFF-LOAD AND RETURN THE SAME ROUTE. TH STREET, PROCEED WITH STITET, TURN RIGHT INTO VICTORIA STREET (R68), PROCEED ANDMAN STREET (R68), FOLLOW (R68), TURN RIGHT INTO R621, FOLLOW R621 TO HATTING SPRUIT, N11, TURN RIGHT ONTO N11, FOLLOW N11 TO NEWCASTLE BYPASS, PROCEED NEWCASTLE (STREET, PROCEED LAINGSNEK STREET TURN LEFT INTO JOUBERT STREET TURN RIGHT INTO NAAR STREET TURN RIGHT ONTO R23 TO STANDERTON (BOTHA STREET, STREET, STANDERTON LOW R23 PAST BALFOUR, FOLLOW R23 TO HEIDELBERG, AT HIELDELBERG TURN RIGHT ONTO N3 ANNESBURG, PROCEED LONS THRET ONTO M2, PROCEED DONTO SIEMERT ROAD ANDRESBURG, PROCEED NOT STRENT ONTO M2 OFFRAMP ONTO SIEMERT ROAD IND STREET, PROCEED DONS TREET FORMPOONTO M2 OFFRAMP ONTO SIEMERT ROAD IND REBURG, PROCEED DEND STREET FORM PONTO M2 OFFRAMP ONTO SIEMERT ROAD
	COMMISSIONER VILLIERS STREE	STREET, TURN RIGHT INTO RISS	OCEED NUGGET STREET, TURN LEFT INTO COMMISSIONER STREET (R24), PROCEED IK STREET (M9), PROCEED RISSIK STREET, TURN RIGHT INTO DE VILLIERS STREET, PROCEED DE STREET, PROCEED WANDERERS STREET, TURN LETF INTO NOORD STREET (JOHANNESBURG IND RETURN THE SAME ROUTE.

	transport Department:		GAZETTE LGKZNG20-2024-AUG
Ę	Transport Province of KwaZulu	-Natal	REGION: ALL
1)	Application Number: APP0180828	2)	Gazette Number: LGKZNG20-2024-AUG
3)	Applicant: JP MOLOI ID NO. 6209085737089 Association: DUNDEE TRANSPORT ASSOC	4)	Applicant Address: P.O BOX 1264 DENDEE 3000
5)	Existing Licence Holder: G SINGH ID NO. 7110280028085	6)	Existing Licence Holder Address: P.O BOX 408 GLENCOE 2930
7)	Type of application: NORMAL TRANSFER	8)	Operating Licence Number: LGKZN0203001052
9)	Vehicle Type: MINIBUS Region: UMZINYATHI	10)	1 X 15 (SEATED) + 0 (STANDING)
11) 12.1	21004P2100BF10047597 - DUNDEE TO NQUTU		
	PROCEED ALONG VICTORIA STREET (R68), FC ACROSS P54 INTO P36/2, PROCEED ALONG P3 REVERSE. CONDITIONS / RESTRICTIONS THE PICKING UP AND SETTING DOWN OF PAS BETWEEN DUNDEE TAXI ASSOCIATION AND N	ILLOW R68/R33, TURN RIGHT INTO R6 6/2 TURN LEFT INTO NQUTU TAXI RA SENGERS ON THIS ROUTE MUST BE QUTHU TAXI ASSOCIATION DATED 20	AITH STREET, TURN RIGHT INTO VICTORIA STREET (R68), 18 FOLLOW R68 TO NQUTHU, TURN RIGHT AT NQUTHU (R68/P54), NK, OFFLOAD, LOAD AND ALONG THE FORWARD ROUTE IN CONDUCTED STRICTLY AND IN ACCORDANCE WITH AGREEMENT 106. 01. 03. HICH SPECIFICALLY APPLICATION HAVE BEEN MADE AND
12.2	PROCEED ALONG VICTORIA STREET (R68), TU TURN RIGHT INTO R621 PROCEED ALONG R62	SMITH STREET, PROCEED ALONG SN RN RIGHT INTO KARL LANDMAN STR 11 TO HATTINGSPRUIT, FOLLOW R621	AITH STREET, TURN RIGHT INTO VICTORIA STREET (R68), EET, PROCEED ALONG KARL LANDMAN STREET, FOLLOW R68 TO DANNHAUSER, FOLLOW R621, TURN RIGHT INTO P38, AND RETURN ALONG THE FORWARD ROUTE IN REVERSE.
	PROCEED ALONG VICTORIA STREET (R68), TU	SMITH STREET, PROCEED ALONG SN RN LEFT INTO BROWNING STREET, F JRN LEFT INTO ARGYLL STREET, PRO	IITH STREET, TURN RIGHT INTO VICTORIA STREET (R68), 'ROCEED ALONG BROWNING STREET, TURN RIGHT INTO UNION DCEED ALONG ARGYLL STREET TO P272 FOLLOW P272 TO
12.3	(R68), PROCEED ALONG VICTORIA STREET (R FOLLOW R68, TURN RIGHT INTO R621, FOLLO INTO N11, FOLLOW N11 TO NEWCASTLE, PRO FOLLOW R34 TO VREDE, FOLLOW R34 TO CO INTO N3, FOLLOW N3 TO HEIDELBERG, PROC (R21/MET43), PROCEED TO BOKSBURG/VOSLO (R21/MET43), PROCED TO BOKSBURG/VOSLO (R1/MET43), PROCED TO BOKSBURG/VOSLO WITH N3, TO N17 OFF RAMP INTO OLIVIER RO. RETURN ALONG THE FORWARD ROUTE IN RE ALTERNATIVE FROM DUNDEE TAXI RANK PRO TO VOLKSRUS INTO LAINGSNEK STREET, PRI	RN RIGHT INTO SMITH STREET, PRO 58), TURN RIGHT INTO KARL LANDMA W TO N11 TO HATTINGSPRUIT, FOLLO EED THOUGH NEWCASTLE TURN LE RNELIA (R103), FOLLOW R103, FOLLO ED AND ALONG N3 TO VOSLOORUS, JORUS TAXI RANK PROCEED ALONG 4D (M53), PROCEED WITH M53 TO GE VERSE. CEED AS PER ROUTE 14.1 ABOVE UF OCEED ALONG LAINGSNEK STREET.	CEED ALONG SMITH STREET, TURN RIGHT INTO VICTORIA STREET N STREET, PROCEED ALONG KARL LANDMAN STREET (R68), JW R621 TO DANNHAUSER, FOLLOW R621 TO N11, TURN RIGHT FIT INTO R34 TOWARD (MEMEL), PROCEED ALONG R34 TO MEMEL, W R103 TO VILLIERS, PROCEED ALONG R103 AND TURN RIGHT PROCEED WITH N3 OFF RAMP INTO BARRY MARAIS ROAD BARRY MARAIS ROAD (R21/MET 43) ON RAMP, INTO N3, PROCEED RMISTON RAILWAY STATION TAXI RANK, OFFLOAD, LOAD AND P TO NEWCASTLE. BYPASS NEWCASTLE AND PROCEED ALONG N11 TURN LEFT INTO JOUBERT STREET, PROCEED ALONG JOUBERT PENARA STREET, TURN RIGHT INTO R23, FOLCIOW R23 TO
	STANDERTON (BOTHA STREET), PROCEED AL TURN LEFT INTO KROG STREET, PROCEED AL PAST BALFOUR, FOLLOW R23 TO HEIDELBERG PROCEED WITH N3 OFF RAMP INTO BARRY M. BARRY MARAIS ROAD (R21/MET 43), ONRAMP	ONG BOTHA STREET, TURN LEFT INT ONG KROG STREET, EXIT STANDER 5, AT HEIDEBERG TURN RIGHT INTC ARAIS ROAD (R21/MET43), PROCEED INTO N3, PROCEED WITH N3 TO N17 LIVIER ROAD (M53), PROCEED WITH	VENARA STREET, TURN RIGHT INTO H23, FOLLOW R23 TO TO LOMBAARD STREET, PROCEED ALONG LOMBAARD STREET, FON ON R23, FOLLOW R23 PAST GREYLINGSTAD, FOLLOW R23 N3 TOWARDS JOHANNESBURG, FOLLOW N3 TO VOSLOORUS, TO BOKSBURG/VOKSLOORUS TAXI RANK, PROCEED ALONG INTERCHANGE, PROCEED WITH N3 RIGHT TO GERMISTON (N17 M53 TO GERMISTON RAILWAY STATION TAXI RANK, OFFLOAD,
12.4	21004P21003Q10047348 - DUNDEE TO POMER	DY (VIA HELPMEKAAR)	
	PROCEED ALONG VICTORIA STREET, LEFT IN	O WILSON STREET (R33), PROCEED	NITH STREET, TURN RIGHT INTO VICTORIA STREET (R68), ALONG WILSON STREET, FOLLOW R33 TO HELPMEKAAR, FOLLOW IE STREET, TURN LEFT INTO POMEROY TAXI RANK AND RETURN
12.5	21004P2100F510047349 - DUNDEE TO DANNHA	USER	
	PROCEED ALONG VICTORIA STREET (R68), TU R621, PROCEED ALONG R621 TO HATTINGSPR	RN INTO KARL LANDMAN, PROCEED RUIT, FOLLOW R621 TO DANNHAUSER	AITH STREET, TURN RIGHT INTO VICTORIA STREET (R68), ALONG KARL LANDMAN STREET, FOLLOW R68 TURN RIGHT INTO 8, ACROSS THE BRIDGE INTO DANNHAUSER, TURN LEFT INTO MAIN RN ALONG THE FORWARD ROUTE IN REVERSE.
12.6	21004P2100FF10047594 - DUNDEE TO LADYSM	ITH	
	PROCEED ALONG VICTORIA STREET (R68), TU R614, PROCEED ALONG R614, TURN LEFT INT N11 STRAIGHT TO NEWCASTLE ROAD, PROCE RIGHT INTO ILLING STREET TAXI RANK, OFFLO	RN RIGHT INTO KARL LANDMAN STR D R602, PROCEED ALONG R602, TUR ED ALONG NEWCASTLE ROAD, TUR DAD ONLY. PROCEED ALONG ILLING J HAW ROAD, STRAIGHT INTO LYELL F	AITH STREET, TURN RIGHT INTO VICTORIA STREET (R68), EET, PROCEED ALONG KARL LANDMAN STREET, TURN LEFT INTO N LEFT INTO N11, FOLLOW N11 TO LADYSMITH, PROCEED ALONG I LEFT INTO WILLIS STREET, PROCEED WILLIS STREET, TURN STREET, TURN RIGHT INTO ALFRED STREET, TURN LEFT INTO ROAD, PROCEED ALONG LYELL ROAD, AND TURN LEFT INTO ITE IN REVERSE.

		transport Department: Transport	GAZETTE LGKZNG20-2024-AUG
1	Statisting SAME	Province of KwaZulu-Natal	REGION: ALL
12.7	21004P2100FF10	0047595 - DUNDEE TO SITHEMBILE TOWN	SHIP, GLENCOE
	PROCEED ALON R614, PROCEED	IG VICTORIA STREET (R68), TURN RIGHT	EET, PROCEED ALONG SMITH STREET, TURN RIGHT INTO VICTORIA STREET (R68), INTO KARL LANDMAN STREET, PROCEED ALONG KARL LANDMAN STREET, TURN LEFT INTO I INTO BIGGAR STREET OR UITHOEK STREET, ACROSS MAIN STREET TO SITHEMBILE, DUTE IN REVERSE.
12.8	21004P2100BF10	0047596 - DUNDEE TO NKANDLA	
	PROCEED ALON INTO P50/3, PRO	IG VICTORIA STREET (R68), FOLLOW R68 ICEED ALONG P50/3 TO NKANDLA TAXI R	EET, PROCEED ALONG SMITH STREET, TURN RIGHT INTO VICTORIA STREET (R68), R33, TURN RIGHT INTO R68 FOLLOW R68 TO NQUTHU, TURN RIGHT AT NQUTHU (R68), RIGHT ANK, OFFLOAD, LOAD, AND RETURN ALONG THE FORWARD ROUTE IN REVERSE.
12.9	21004P21004Q00	0047605 - DUNDEE TO JOHANNESBURG:	
	JOHANNESBUR: STREET, PROCE STREET, TURN I INTO WANDERE FORWARD ROU ALTERNATIVE R N3 TOWARDS JO PROCEED WITH COMMISSIONEF TURN LEFT INTO REVERSE.	3, TURN RIGHT INTO M2, PROCEED WITH EED WITH END STREET OFFRAMP INTO A LEFT INTO COMMISSIONER STREET (R24 RS STREET, TURN LEFT INTO NOORD ST IE IN REVERSE. OUTE 2: FROM DUNDEE TAXI RANK PRO DHANNESBURG, FOLLOW N3 TO JOHANN SIEMERT ROAD, INTO END STREET, INTO STREET (R24), TURN RIGHT INTO RISSIN D NOORD STREET (JOHANNESBURG RAIL	I PROCEED AS PER ROUTE ABOVE UP TO N3 AT HEIDELBERG, FOLLOW N3 TO IM2 OFFRAMP INTO SIEMERT ROAD (M31), PROCEED WITH SIEMERT ROAD, INTO END VDERSON STREET, PROCEED WITH ANDERSON STREET, TURN RIGHT INTO NUGGET , TURN RIGHT INTO RISSIK STREET (M9), TURN RIGHT INTO DE VILLIERS STREET, TURN LEFT REET (JOHANNESBURG RAILWAY TAXI RANK), OFFLOAD, LOAD AND RETURN ALONG THE SEED AS PER ROUTE ABOVE UP TO N3 AT HEIDELBERG. AT HEIDELBERG TURN RIGHT INTO SSBURG, TURN RIGHT INTO M2, PROCEED WITH M2 OFFRAMP INTO SIEMERT ROAD (M31), O ANDERSON STREET, TURN RIGHT INTO NUGGET STREET, TURN RIGHT INTO STREET (M9), TURN RIGHT INTO DE VILLIERS STREET, TURN LEFT WANDERERS STREET, WAY STATION TAXI RANK), OFFLOAD, LOAD AND RETURN ALONG FORWARD ROUTE
12.10		0047608 - CHARTER SERVICE FROM DUN OF PASSENGERS ON ROUTES.	DEE TAXI ASSOCIATION TO POINT WITHIN PROVINCE OF KZN ONLY. NO PICKING UP OR
12.11	FROM DUNDEE PROCEED ALON PROCEED ALON PROCEED ALON PROCEED TO CO PIETERMARITZE RIGHT INTO JAB	IG VICTORIA STREET (R68), TURN RIGHT IG R614, TURN LEFT INTO R602, FOLLOW IG R602, TURN LEFT INTO N11, FOLLOW DLENSO, BYPASSING COLENSO, TURN LI RURG, TURN RIGHT AT BHAMBATHA (GRE	EET, PROCEED ALONG SMITH STREET, TURN RIGHT INTO VICTORIA STREET (R68), INTO KARL LANDMAN STREET, PROCEED ALONG KARL LANDMAN, TURN LEFT INTO R614, R602 TO WASBANK, FOLLOW R602 TO WESSESNEK, FOLLOW R602 TO ELANDSLAAGTE, 111 TO LADYSMITH, TURN LEFT INTO P32, TURN RIGHT INTO P325, PROCEED TO P544, FT INTO R103, PROCEED TO FRERE, TURN LEFT INTO N3, PROCEED WITH N3 TO YTOWN ROAD) INTO CHURCH STREET, TURN LEFT INTO MASUKWANA (EAST STREET), TURN INTO BOSHOFF STREET, TURN LEFT INTO PIET-MARITZ STREET, TURN LEFT INTO PINE
	NEW GREYTOW JABU NDLOVU (I TERMINAL NO1	LOOP) STREET, RIGHT INTO BOSHOFF ST (CHURCH / PINE) (KPC0031), AND RETURI	DWN ROAD) INTO CHURCH STREET, LEFT INTO MASUKWANA (EAST STREET), RIGHT INTO REET, LEFT INTO PIET- MARITZ STREET, LEFT INTO PINE STREET, TO CHURCH STREET I INTO CHURCH STREET, LEFT INTO WEST STREET, RIGHT INTO BERG STREET, RIGHT INTO JLD GREYTOWN ROAD AND PROCEED ALONG THE REMAINDER OF THE FORWARD ROUTE IN
12.12	2207BP2207BP0	0050962 - DUNDEE TO PEACEVALE/FORE	STDALE
	RIGHT INTO HAL WITH HAJEE JAI COMMERCIAL S	IEE JAMAL STREET, PROCEED ALONG HA MAL STREET INTO FORESTDALE, OFFLOA	EET, PROCEED ALONG SMITH STREET, TURN RIGHT INTO VICTORIA STREET (R68), TURN JEE JAMAL STREET, AND TURN RIGHT INTO PEACEVALE, OFFLOAD AND LOAD. PROCEED D, LOAD. FROM FORESTDALE TURN RIGHT INTO COMMERCIAL STREET, PROCEED ALONG PROCEED ALONG WILSON STREET, TURN RIGHT INTO VICTORIA STREET (R68), PROCEED XXI RANK.
12.13	FROM DUNDEE INTO BROWNING RIGHT INTO UNI	G STREET, AND PROCEED ALONG BROW ON STREET, PROCEED ALONG UNION ST	ESTDALE EET, PROCEED ALONG SMITH STREET, TURN LEFT INTO VICTORIA STREET (R68), TURN LEFT NING STREET STRAIGHT INTO MPATI ROAD, OFFLOAD, LOAD. FROM MPATI ROAD TURN REET, TURN LEFT INTO KARL LANDMAN STREET TO PICK N PAY CENTRE, OFFLOAD, LOAD. NTO BEACONSFIELD STREET TO SPAR, OFFLOAD, LOAD.
12.14	2207BP2207XJ10	0050582 - DUNDEE TO EMPANGENI	
	PROCEED ALON BABANANGO, FO EMPANGENI (R3 OFFLOAD, LOAE	IG VICTORIA STREET (R68), FOLLOW R68 DLLOW R68 UP TO R34, TURN RIGHT INTO	EET, PROCEED ALONG SMITH STREET, TURN RIGHT INTO VICTORIA STREET (868), R33, TURN RIGHT INTO R68, FOLLOW R68 TO NQUTHU, PROCEED ALONG R68 TO R34, FOLLOW R34 TO MELMOTH, FOLLOW R34 TO NKWALENI, TURN LEFT TOWARDS I, STRAIGHT INTO MAIN ROAD, TURN RIGHT INTO WEIGHTMAN STREET TAXI RANK, UUTE IN REVERSE.
	ALONG VICTORI (R34), INTO R66 FOLLOW R34 TC	A STREET (R68), FOLLOW R68/R33 TO VF , AND PROCEED TO ULUNDI TAXI RANK, () NKWALENI, TURN LEFT TOWARDS EMP/	EET, PROCEED ALONG SMITH STREET, TURN LEFT INTO VICTORIA STREET (R68), PROCEED YHEID, TURN RIGHT INTO VRYHEID BYPASS (R34) PROCEED ALONG R34 TOWARDS ULUNDI JFELOAD ONLY. FROM ULUNDI TAXI RANK RETURN TO R34, FOLLOW R34 TO MELMOTH, INGENI (R34), PROCEED ALONG R34 TO EMPANGENI STRAIGHT INTO MAIN ROAD, TURN LOAD AND RETURN ALONG THE FORWARD ROUTE IN REVERSE.

		transport	GAZETTE
02		Department:	LGKZNG20-2024-AUG
		Transport	
	State State	Province of KwaZulu-Natal	REGION: ALL
12.15	2202DH21004R1	0050923 - DUNDEE TO DURBAN ALTERNATIVE ROUTE	
	MAIN ROAD (M3) MAIN ROAD M31 INTO J. S. MARW DUTCH ROAD (M (M4) TURN LEFT LOAD AND RETT ALTERNATIVE F FROM DUNDEE GREYTOWN RO. ROAD (M31), PR STREET, TURN I STAPPLETON R N3 OFFRAMP IN WITH ALICE STF OSBORNE STRE ROUTE IN REVE CONDITIONS/RE PERMITTED ON RETURN ROUTE	1), TURN RIGHT INTO MOODLE STREET PINETOWN, AND C , PROCEED WITH OLD MAIN ROAD, TURN RIGHT INTO STA /ICK HIGHWAY (M13), PROCEED WITH J. S. MARWICK HIGH (113), PROCEED WITH OLD DUTCH ROAD STRAIGHT INTO A INTO ALBERT STREET. THEN UMGENI ROAD, TURN LEFT /RN AS PER RETURN ROUTE BELOW AND THE REMAINDE /OUTE TAXI RANK FOLLOW THE SAME ROUTE UP TO POMEROY, OCEED TO NEW HANOVER, AND PROCEED TO PIETERMA AD TO ONRAMP TO N3, PROCEED WITH N3, BYPASS CATC OCEED WITH OLD MAIN ROAD (M31), TURN RIGHT INTO M RIGHT INTO OLD MAID ROAD (M31), TURN RIGHT INTO M RIGHT INTO OLD MAID ROAD (M31), PROCEED WITH OLD M DAD (M5), TURN LEFT INTO J. S. MARWICK HIGHWAY (M13 TO OLD DUTCH ROAD (M13), PROCEED WITH OLD DUTCH IEET (M4) TURN LEFT INTO ALBERT STREET, THEN INTO U RSE. STRICTIONS NO PICKING UP OF PASSENGERS IS ALLOWI THE RETURN JOURNEY BETWEEN DUNDEE AND DURBAN F, COMONGATE ROAD, INTO THE WESTERN FREEWAY (M 1000000000000000000000000000000000000	PROCEED TO TUGELA FERRY, PROCEED TO KEATS DRIFT, PROCEED TO RITZBURG, ENTERING ALONG NEW GREYTOWN ROAD, PROCEED WITH NEW DIDGE, PROCEED ALONG N3- OFF RAMP INTO MI3, LEFT INTO OLD MAIN ODDLE STREET PINETOWN, OFFLOAD ONLY. PROCEED WITH MOODLE AINI ROAD M31, TURN RIGHT INTO STAPPLETON ROAD (M5) PROCEED WITH), PROCEED WITH J. S. MARWICK HIGHWAY (M13), INTO N3, PROCEED WITH N, DROCEED WITH J. S. MARWICK HIGHWAY (M13), INTO N3, PROCEED WITH NGENI ROAD, TURN LEFT INTO CRABBLE STREET, TURN LEFT INTO ETURN AS PER RETURN ROUTE AND THE REMAINDER OF THE FORWARD ED ON THE FORWARD JOURNEY, NO SETTING DOWN OF PASSENGERS IS
12.16		NSE. 2050946 - DUNDEE TO SIBONGILE TOWNSHIP	
12.10	FROM DUNDEE	TAXI RANK TURN RIGHT INTO SMITH STREET. PROCEED A	ALONG SMITH STREET, PROCEED ALONG SMITH STREET, TURN RIGHT INTO EED ALONG CORNHILL STREET STRAIGHT INTO SIBONGILE. OFFLOAD, LOAD
12.17	2207BP2207BP0	0050947 - DUNDEE TO RORKE'S DRIFT (VIA BON DOU/DE V	VAAL).
	PROCEED ALON	IG VICTORIA STREET (R68), TURN LEFT INTO WILSON STR	LONG SMITH STREET, TURN RIGHT INTO VICTORIA STREET (R68), EET (R33), PROCEED ALONG WILSON STREET, FOLLOW R33, TURN LEFT ANE MISSION, OFF LOAD, LOAD AND RETURN ALONG THE FORWARD ROUTE
12.18	2207BP2207BP0	0050948 - DUNDEE TO WASBANK	
	ALONG VICTORI	TAXI RANK RIGHT INTO SMITH STREET, PROCEED ALONG A STREET (R68), FOLLOW P33-2, PROCEED ALONG P33-2 RANK, OFFLOAD, LOAD, RETURN ALONG THE FORWARD I	SMITH STREET, TURN RIGHT INTO VICTORIA STREET (R68), PROCEED TO WASBANK, PROCEED ALONG P33-2, TURN LEFT INTO STATION STREET, ROUTE IN REVERSE.
12.19	2207BP2207BP0	0050950 - DUNDEE TO VRYHEID	
	WITH R68/33 BE RANK, OFFLOAD CRESCENT, TUF CRESCENT, PRO	COMING R33, PROCEED WITH R33(P34-3) TO VRYHEID TO' O ONLY. FROM VRYHEID TAXI RANK TURN LEFT INTO CHUI RN LEFT INTO RAILWAY STATION TAXI RANK, AND OFFLOA	ALONG SMITH STREET, TURN LEFT INTO VICTORIA STREET (R68), PROCEED WN STRAIGHT INTO CHURCH STREET, TURN RIGHT INTO VRYHEID TAXI RCH STREET, PROCEED ALONG CHURCH STREET STRAIGHT INTO STRETCH DONLY. FROM RAILWAY STATION TAXI RANK TURN RIGHT INTO STRECH D TAXI RANK, LOAD ONLY AND RETURN ALONG CHURCH STREET, INTO R33 VERSE
12.20	2207BP2207BP0	0050958 - DUNDEE TO DUNDEE HOSPITAL	
	VICTORIA STRE	TAXI RANK TURN RIGHT INTO SMITH STREET, PROCEED A ET (R68), TURN LEFT INTO CORPORATION STREET, PROC RD ROUTE IN REVERSE.	ALONG SMITH STREET, PROCEED ALONG SMITH STREET, TURN RIGHT INTO EED STRAIGHT INTO DUNDEE HOSPITAL, OFFLOAD, LOAD AND RETURN
12.21	2207BP2207BP0	0050960 - DUNDEE TO STRATHMORE PARK	
		TAXI RANK TURN RIGHT INTO SMITH STREET, PROCEED A O STRATHMORE, OFFLOAD, LOAD AND RETURN ALONG F	ALONG SMITH STREET, TURN RIGHT INTO VICTORIA STREET (R68), AND
2.22		047346 - DUNDEE TO NEWCASTLE	
	FROM DUNDEE PROCEED ALON INTO R621 PROC TO NEWCASTLE	TAXI RANK TURN RIGHT INTO SMITH STREET, PROCEED A IG VICTORIA STREET (R68), TURN RIGHT INTO KARL LAND SEED ALONG R621 TO HATTINGSPRUIT, FOLLOW R621 TO OFF RAMP, LEFT TO NEWCASTLE (ALLEN STREET), PRO	ALONG SMITH STREET, TURN RIGHT INTO VICTORIA STREET (R68), MAN STREET, PROCEED ALONG KARL LANDMAN, FOLLOW R68 TURN RIGHT DANNHAUSER, FOLLOW R621 TO N11, TURN RIGHT INTO N11, FOLLOW N11 CEED ALONG ALLEN STREET TURN LEFT INTO TERMINUS STREET, XI RANK, OFFLOAD, LOAD AND RETURN ALONG THE FORWARD ROUTE IN



transport Department: Transport Province of KwaZulu-Natal GAZETTE LGKZNG20-2024-AUG

REGION: ALL

12.23 21004P21006800047601 - CONDITIONS/RESTRICTIONS

1. PASSENGERS MAY BE PICKED UP AND / OR SET DOWN ONLY DESIGNATED TAXI RANKS OR TAXI STOPS, WHICH SHALL EXCLUDE BUS STOPS.

2. ON THE INBOUND TRIP TO DURBAN, PIETERMARITZBURG, EMPANGENI, GERMISTON, VRYHEID, LADYSMITH, AND JOHANNESBURG NO PASSENGERS MAY BE PICKED UP ENROUTE FROM LEAVING THE MAGISTERIAL OF DUNDEE UNTIL REACHING THE DESTINATION RANK.

3. ON THE RETURN TRIP TO DUNDEE, NO PASSENGERS MAY BE SET DOWN UNTIL REACHING THE MAGISTERIAL DISTRICT OF DUNDEE.

4. ENTRY OR RANKING ON PRIVATE PROPERTY IS NOT PERMITTED WITHOUT THE WRITTEN PERMISSION OF THE LANDLORD, A COPY OF WHICH MUST BE SUPPLIED TO THE BOARD BEFORE UPLIFTING THE OPERATING LICENCE

5. WITHOUT HAVING ENTERED INTO AN AGREEMENT WITH THE OTHER OPERATORS ON A COMMON ROUTE, AS CONTEMPLATED BY SECTION 88 (2) (B) OF ACT 22 OF 2000, PICKING UP OR SETTING DOWN OF PASSENGERS ON SUCH ROUTE IS NOT PERMITTED. A COPY OF SUCH AGREEMENT MUST BE SUPPLIED TO THE BOARD.

6. AT RANKS, WHETHER ON-STREET OR OFF-STREET, ONLY THE TAXIS THAT CAN BE ACCOMMODATED IN THE DEMARCATED AREA MAY OCCUPY THE RANK, EXCESS VEHICLES MUST HOLD ELSEWHERE AT DESIGNATED HOLDING ARREARS.

7. RANK PERMITS OR LETTERS OF AUTHORITY MUST BE PRODUCED WHEN UPLIFTING, IN RESPECT OF ALL RANKS IN MUNICIPAL ARREARS, IN PARTICULAR MAJOR TOWNS AND CITIES AND IN PARTICULAR IN RESPECT OF INTER-PROVINCIAL DESTINATIONS.

8. THE VEHICLE MUST BE COVERED BY MOTOR VEHICLE INSURANCE AS WELL AS PERSONAL LIABILITY INSURANCE.

9. THE ALLOCATION OF ANY ROUTE OR PORTION OF HE ROUTE IS SUBJECT TO THE CONDITION THAT HAS BEEN APPROVED AND ALLOCATED IN GOOD FAITH AND SUCH ROUTE WILL BE INVALID SHOULD IT TRANSPIRE THAT THE ROUTE OR PORTION THEREOF WILL, OR HAS CAUSED CONFLICT DUE TO IT HAVING BEEN APPROVED BASED ON INCORRECT OR FALSE INFORMATION SUPPLIED TO THE BOARD, OR AS A RESULT OF AN ERROR. IN SUCH INSTANCE THE OPERATING LICENCE MUST BE RETURNED TO THE BOARD FOR CORRECTION.

		transport Department: Transport Province of KwaZulu-Natal		GAZETTE LGKZNG20-2024-AUG REGION: ALL
1)	Application Nun	nber: APP0180868	2)	Gazette Number: LGKZNG20-2024-AUG
3)	Applicant: MNP ID NO. 81052708 Association: ZA		4)	Applicant Address: PO BOX 11837 BRAEMAR 4202
5)	Existing Licence ID NO. 66110555	e Holder: BB NGCOBO 92081	6)	Existing Licence Holder Address: 34 SWANS MILE YELLOWOOD PARK MONTCLAIR DURBAN
				4004
7)	Type of applicat	ion: NORMAL TRANSFER	8)	Operating Licence Number: LGKZN1003001121
9)	Vehicle Type: M	INIBUS	10)	1 X 12 (SEATED) + 0 (STANDING)
11)	Region: UGU-O	GWINI		
12.1	22067A22067A00	0053166 - KENTERTON TO UMZINTO		
	FROM APPROVE R612 TO UMZINT		729, PASSING TH	ROUGH BHOBHOBAO, MPONDO AND SIJAHILI, INTO AND ALONG
	FROM UMZINTO REVERSE	TAXI RANK RETURN TO R612, RIGHT INTO R612, AN	ID RETURN TO K	ENTERTON TAXI RANK ALONG THE FORWARD ROUTE IN
	FROM APPROVE REVERSE	ED TAXI RANK IN KENTERTON D971, RIGHT INTO R61	2 TO UMZINTO	TAXI RANK AND RETURN ALONG THE FORWARD, ROUTE IN
	FROM APPROVE REVERSE	ED TAXI RANK AT KENTERTON ALONG D691, INTO R	612 TO UMZINTO) TAXI RANK AND RETURN ALONG THE, FORWARD ROUTE IN
	FROM APPROVE REVERSE	ED TAXI RANK AT KENTERTON ALONG D307, INTO R	612 TO UMZINTO) TAXI RANK AND RETURN ALONG THE, FORWARD ROUTE IN
12.2	20018A22067A00	053173 - KENTERTON TO IFAFA GATE		
	THROUGH ENDL	INI EBOVU AND ETIYENI (PICK	LONG D336, TU	NE, KWAMVUMBU AND KWA MHLONGO, TURN INTO D336, PASS RN LEFT INTO R612, PROCEED TO IFAFA GATEAPPROVED TAXI

		transport		CAZETTE
2		Department:		GAZETTE
1		Transport		LGKZNG20-2024-AUG
	ALL	Province of KwaZulu-Natal		REGION: ALL
1)	Application Nur	nber: APP0180903	2)	Gazette Number: LGKZNG20-2024-AUG
3)	Applicant: B SIE ID NO. 72062755 Association: MF		4)	Applicant Address: B1592 NTULI ROAD MPUMALANGA TOWNSHIP HAMMARSDALE 3699
5)	Existing Licence ID NO. NOT APP	e Holder: NOT APPLICABLE PLICABLE	6)	Existing Licence Holder Address: NOT APPLICABLE
7)	Type of applicat	tion: NEW OPERATING LICENCE	8)	Operating Licence Number: LGKZN1503001798
9)	Vehicle Type: M		10)	1 X 9-16 (SEATED) + 0 (STANDING)
11)	Region: DURBA			
12.1		0052034 - MPUMALANGA TAXI RANK TO CATO RIDGE AND A		
	FROM MPUMAL 3, TURN LEFT P	ANGA TAXI RANK – MEYIWA MAIN ROAD, TURN LEFT 2011 S 423 / EDDY HAGAN, DRIVE INTO CATO RIDGE ABBATTOIR T/	TREET, ' AXI RANI	FURN RIGHT 74095 STREET, TURN LEFT P385 BECOMING R103/P1- K AND RETURN BACK ON THE SAME ROUTE.
12.2		0052033 - MPUMALANGA – CAMPERDOWN.		
		/I MPUMALANGA. 3, P418, CHURCH STREET, VR PLANK SQUARE TO CAMPER	DOWN T	AXI RANK – ADJACENT TO CAMPERDOWN STATION (KPC 0021).
	OUTBOUND: FR ROUTE: VR PLA	OM CAMPERDOWN TAXI RANK – ADJACENT TO CAMPERDC NK SQUARE, SHEPSTONE, BISHOP, P418, N3, P385 TO MPUI	WN STA MALANG	TION (KPC0021) A.
12.3	22065P22065P00	0052035 - MPUMALANGA TAXI RANK TO UMLAAS ROAD.		
	P385, TURN LEF			IURN LEFT 2011 STREET, TURN RIGHT 74095 STREET, TURN LEFT
	MEYIWA MAIN F			DGE OFF-RAMP – JOIN R103, TURN RIGHT GEORGEDALE ROAD,
12.4		0052040 - MPUMALANGA TAXI RANK TO MATATIELE.	ALANGA	
		/I MPUMALANGA TAXI RANK, TURN RIGHT TO MEYIWA ROAI BURG, AND TURN OFF TO R56 UMLAAS ROAD.	D, TURN	LEFT TO GEORGEDALE ROAD, JOIN R103, N3 TO
	ROUTE: RICHMO	DND, IXOPO, UMZIMKHULU, KOSTAD TO OFFLOAD MATATIE	LE, MAR	KET STREET, STATION ROAD, INTO MATATIELE TAXI RANK.
	OUTBOUND: FR ROUTE: UMLAA	OM MATATIELE TAXI RANK, STATION ROAD, MARKET ROAD S ROAD, CAMPERDOWN, CATO RIDGE GEORGEDALE TO M), 56 to l Pumala	JMLAAS ROAD NGA TOWNSHIP AND EMALANGENI.
12.5	22065K2206R40	0052047 - MPUMALANGA TO WESTMEAD.		
	PASS MARIANH	ILL TOLL PLAZA, LEFT RICHMOND ROAD, LEFT WESTMEAD	ROAD, L	, TURN RIGHT 74095 STREET, TURN RIGHT P385, TURN RIGHT N3, EFT ALEXANDER ROAD, RIGHT TRAFFORD ROAD, LEFT RICHMOND AND RETURN BACK ON THE SAME ROUTE TO ALL UNITS WITHIN
12.6	22065K2206LS00	0052048 - MPUMALANGA TAXI RANK TO DURBAN.		
	PASS MARRIAN	HILL TOLL PLAZA, OR N3, LEFT M13, LEFT OLD MAIN ROAD I ORTH, RIGHT INTO BEREA ROAD, INTO WEST STREET, LEF	PINETOV	, TURN RIGHT 74095 STREET, TURN RIGHT P385, TURN RIGHT N3, /N, RIGHT STAPLETON ROAD, LEFT M13, LEFT N3, TURN LEFT INTO RUSSELL STREET AND RANK AT THE INTERSECTION OF RUSSELL
	ALTERNATIVE R	OUTE.		
	TURN SMITH ST		ANK AS	IGHT INTO GREY STREET, BECOMING BROAD STREET, RIGHT ABOVE, RETURN TRIP – FROM RANK AT THE INTERSECTION OF IE ROUTE AS THE FORWARD TRIP.
12.7	22065K22065K00	0052050 - CHARTER SERVICE.		
	FROM MPUMAL	ANGA TAXI RANK TO POINT WITHIN THE PROVINCE OF KZN	ONLY.N	O PICKING UP OR SETTING DOWN OF PASSENGERS EN ROUTE.

		transport Department: Transport Province of KwaZulu-Natal	GAZETTE LGKZNG20-2024-AUG REGION: ALL
12.8	22065P22068T10	0052032 - MPUMALANGA - PIETERMARITZBUF	G (VIA CHURCH STREET).
		M MPUMALANGA, P385, N3, N3/P338 (UMLAAS IKWANA (EAST), BOOM STREET TO BOOM / R	ROAD) INTERCHANGE, N3, MARKET ROAD INTERCHANGE, N3, BHAMBATHA (GREYTOWN), ETIEF TAXI TERMINAL (KPC0013).
		OM BOOM / TAXI TERMINAL (KPC0013), BOON HANGE, N3, P385.	I STREET, MASUKWANA STREET (EAST), ECHO ROAD, ORTHMANN, N3, N3/P338 (UMLAAS
	ALTERNATIVE -	INBOUND	
	P338 (UMLAAS F BOOM. (B) P385, N3, P4 P338 (UMLAAS F	ROAD) INTERCHANGÉ, N3, MARKET ROAD IN 18, CHURCH STREET, VR PLANK SQUARE (C/ ROAD), INTERCHANGE, N3, MARKET ROAD IN	MPERDOWN TAXI RANK KPX0021, VR PLANK SQUARE, SHEPSTONE, BISHOP, P418, N3 / ERCHANGE, N3, BHAMBATHA (GREYTOWN), CHURCH STREET, MASUKWANA (EAST), MPERDOWN TAXI RANK KPX 0021), VR PLANK SQUARE, SHEPSTONE, BISHOP, P418, N3 / TERCHANGE, N3, ARMITAGE, CHATTERTON, BOSHOFF, BOOM STREET, RETIEF STREET,
		STREET, PINE STREET, BOOM STREET.	
	ALTERNATIVE -	OUTBOUND,	
		ET, MASUKWANA (EAST), ECHO, ORTHMANN STONE, BISHOP, P418, N3, P385.	N3, N3 / P338 (UMLAAS ROAD) INTERCHANGE, P418, CHURCH STREET, VR PLANK
			AMP, ONLY OFFLOADING OF PASSENGERS IS PERMITTED. THE LOADING OF PERMITTED.
12.9	22065P22065P00	0052043 - MPUMALANGA TO HAMMERSDALE	
	TURN KELY ROA		ROAD, TURN LEFT 2011 STREET, TURN RIGHT 74095 STREET, TURN RIGHT P385, RIGHT INDUSTRIES AND RETURN BACK ON THE SAME ROUTE TO ALL UNITS WITHIN
12.10	22065P2206RK0	0052046 - MPUMALANGA TAXI RANK TO PINE	TOWN.
	N3, LEFT M13, P	ASS EVERTON, MAYTIME STORES, KLOOF, L	TURN LEFT 2011 STREET, TURN RIGHT 74095 STREET, TURN RIGHT P385, TURN RIGHT EFT TURN OLD MAIN ROAD, RIGHT ANDERSON ROAD, LEFT TURN STANFIELD LANE, THE SAME ROUTE TO ALL UNITS WITHIN MPUMALANGA.

	transport Department: Transport Province of KwaZulu-Natal		GAZETTE LGKZNG20-2024-AUG REGION: ALL		
1)	Application Number: APP0180906	2)	Gazette Number: LGKZNG20-2024-AUG		
8)	Applicant: MM MOSALA ID NO. 6109125893084 Association: MPUMALANGA AND DISTRICT TAXI ASSOCIATION	4)	Applicant Address: B1406 SISHI MAIN ROAD HAMMARSDALE 3699		
5)	Existing Licence Holder: NOT APPLICABLE ID NO. NOT APPLICABLE	6)	Existing Licence Holder Address: NOT APPLICABLE		
7)	Type of application: NEW OPERATING LICENCE	8)	Operating Licence Number: LGKZN1503002202		
)	Vehicle Type: MINIBUS TAXI	10)	1 X 9-16 (SEATED) + 0 (STANDING)		
	Region: DURBAN WEST				
<i>'</i>	22065P22065F10052033 - MPUMALANGA – CAMPERDOWN. INBOUND: FROM MPUMALANGA. ROUTE: P385, N3, P418, CHURCH STREET, VR PLANK SQUARE TO CAMF	ERDOWN 1	AXI RANK – ADJACENT TO CAMPERDOWN STATION (KPC 0021).		
11) 12.1	22065P22065F10052033 - MPUMALANGA – CAMPERDOWN. INBOUND: FROM MPUMALANGA. ROUTE: P385, N3, P418, CHURCH STREET, VR PLANK SQUARE TO CAMPE OUTBOUND: FROM CAMPERDOWN TAXI RANK – ADJACENT TO CAMPER	DOWN STA	TION (KPC0021)		
, 2.1	22065P22065F10052033 - MPUMALANGA – CAMPERDOWN. INBOUND: FROM MPUMALANGA. ROUTE: P385, N3, P418, CHURCH STREET, VR PLANK SQUARE TO CAMPE OUTBOUND: FROM CAMPERDOWN TAXI RANK – ADJACENT TO CAMPER ROUTE: VR PLANK SQUARE, SHEPSTONE, BISHOP, P418, N3, P385 TO M 22065P22068T10052032 - MPUMALANGA - PIETERMARITZBURG (VIA CHU INBOUND: FROM MPUMALANGA, P385, N3, N3/P338 (UMLAAS ROAD) INT	DOWN STA PUMALANG IRCH STRE ERCHANGE	NTON (KPC0021) AA. ET). , N3, MARKET ROAD INTERCHANGE, N3, BHAMBATHA (GREYTOWN		
, 12.1	22065P22065F10052033 - MPUMALANGA – CAMPERDOWN. INBOUND: FROM MPUMALANGA. ROUTE: P385, N3, P418, CHURCH STREET, VR PLANK SQUARE TO CAMF OUTBOUND: FROM CAMPERDOWN TAXI RANK – ADJACENT TO CAMPER ROUTE: VR PLANK SQUARE, SHEPSTONE, BISHOP, P418, N3, P385 TO M 22065P22068T10052032 - MPUMALANGA - PIETERMARITZBURG (VIA CHU	DOWN STA PUMALANG RCH STRE ERCHANGE TERMINAL	ITION (KPC0021) ia. ET). ; N3, MARKET ROAD INTERCHANGE, N3, BHAMBATHA (GREYTOWN (KPC0013).		
,	22065P22065F10052033 - MPUMALANGA – CAMPERDOWN. INBOUND: FROM MPUMALANGA. ROUTE: P385, N3, P418, CHURCH STREET, VR PLANK SQUARE TO CAMPE OUTBOUND: FROM CAMPERDOWN TAXI RANK – ADJACENT TO CAMPER ROUTE: VR PLANK SQUARE, SHEPSTONE, BISHOP, P418, N3, P385 TO M 22065P22068T10052032 - MPUMALANGA - PIETERMARITZBURG (VIA CHU INBOUND: FROM MPUMALANGA, P385, N3, N3/P338 (UMLAAS ROAD) INT CHURCH, MASUKWANA (EAST), BOOM STREET TO BOOM / RETIEF TAXI OUTBOUND: FROM BOOM / TAXI TERMINAL (KPC0013), BOOM STREET, 1	DOWN STA PUMALANG RCH STRE ERCHANGE TERMINAL	ITION (KPC0021) ia. ET). ; N3, MARKET ROAD INTERCHANGE, N3, BHAMBATHA (GREYTOWN (KPC0013).		
, 12.1	22065P22065F10052033 - MPUMALANGA – CAMPERDOWN. INBOUND: FROM MPUMALANGA. ROUTE: P385, N3, P418, CHURCH STREET, VR PLANK SQUARE TO CAMPE OUTBOUND: FROM CAMPERDOWN TAXI RANK – ADJACENT TO CAMPER ROUTE: VR PLANK SQUARE, SHEPSTONE, BISHOP, P418, N3, P385 TO M 22065P22068T10052032 - MPUMALANGA - PIETERMARITZBURG (VIA CHL INBOUND: FROM MPUMALANGA, P385, N3, N3/P338 (UMLAAS ROAD) INT CHURCH, MASUKWANA (EAST), BOOM STREET TO BOOM / RETIEF TAXI OUTBOUND: FROM BOOM / TAXI TERMINAL (KPC0013), BOOM STREET, M ROAD), INTERCHANGE, N3, P385.	RDOWN STA PUMALANG IRCH STRE ERCHANGE TERMINAL MASUKWAN	ITION (KPC0021) iA. ETJ. ; N3, MARKET ROAD INTERCHANGE, N3, BHAMBATHA (GREYTOWN (KPC0013). IA STREET (EAST), ECHO ROAD, ORTHMANN, N3, N3/P338 (UMLAAS NK KPX0021, VR PLANK SQUARE, SHEPSTONE, BISHOP, P418, N3 /		
2.1	22065P22065F10052033 - MPUMALANGA – CAMPERDOWN. INBOUND: FROM MPUMALANGA. ROUTE: P385, N3, P418, CHURCH STREET, VR PLANK SQUARE TO CAMPE OUTBOUND: FROM CAMPERDOWN TAXI RANK – ADJACENT TO CAMPEF ROUTE: VR PLANK SQUARE, SHEPSTONE, BISHOP, P418, N3, P385 TO M 22065P22068T10052032 - MPUMALANGA - PIETERMARITZBURG (VIA CHL INBOUND: FROM MPUMALANGA, P385, N3, N3/P338 (UMLAAS ROAD) INT CHURCH, MASUKWANA (EAST), BOOM STREET TO BOOM / RETIEF TAXI OUTBOUND: FROM BOOM / TAXI TERMINAL (KPC0013), BOOM STREET, P ROAD), INTERCHANGE, N3, P385. ALTERNATIVE – INBOUND (A) P385, N3, P418, CHURCH STREET, VR PLANK SQUARE (CAMPERDOW P338 (UMLAAS ROAD) INTERCHANGE, N3, MARKET ROAD INTERCHANGE	ADOWN STA PUMALANG IRCH STRE ERCHANGE TERMINAL MASUKWAN IN TAXI RAN IN TAXI RAN	ITION (KPC0021) iA. ETJ. I, N3, MARKET ROAD INTERCHANGE, N3, BHAMBATHA (GREYTOWN (KPC0013). IA STREET (EAST), ECHO ROAD, ORTHMANN, N3, N3/P338 (UMLAAS NK KPX0021, VR PLANK SQUARE, SHEPSTONE, BISHOP, P418, N3 / IBATHA (GREYTOWN), CHURCH STREET, MASUKWANA (EAST), NK KPX 0021), VR PLANK SQUARE, SHEPSTONE, BISHOP, P418, N3 /		
, 12.1	22065P22065F10052033 - MPUMALANGA – CAMPERDOWN. INBOUND: FROM MPUMALANGA. ROUTE: P385, N3, P418, CHURCH STREET, VR PLANK SQUARE TO CAMPER OUTBOUND: FROM CAMPERDOWN TAXI RANK – ADJACENT TO CAMPER ROUTE: VR PLANK SQUARE, SHEPSTONE, BISHOP, P418, N3, P385 TO M 22065P22068T10052032 - MPUMALANGA - PIETERMARITZBURG (VIA CHL INBOUND: FROM MPUMALANGA, P385, N3, N3/P338 (UMLAAS ROAD) INT CHURCH, MASUKWANA (EAST), BOOM STREET TO BOOM / RETIEF TAXI OUTBOUND: FROM BOOM / TAXI TERMINAL (KPC0013), BOOM STREET, M ROAD), INTERCHANGE, N3, P385. ALTERNATIVE – INBOUND (A) P385, N3, P418, CHURCH STREET, VR PLANK SQUARE (CAMPERDOW P338 (UMLAAS ROAD) INTERCHANGE, N3, MARKET ROAD INTERCHANGE BOOM. (B) P385, N3, P418, CHURCH STREET, VR PLANK SQUARE (CAMPERDOW P338 (UMLAAS ROAD), INTERCHANGE, N3, MARKET ROAD INTERCHANGE P338 (UMLAAS ROAD), INTERCHANGE, N3, MARKET ROAD INTERCHANGE P338 (UMLAAS ROAD), INTERCHANGE, N3, MARKET ROAD INTERCHANGE N3 MARKET ROAD NATERCHANGE, N3, MARKET ROAD NATERCHANGE N3 MARKET ROAD NATER	ADOWN STA PUMALANG IRCH STRE ERCHANGE TERMINAL MASUKWAN IN TAXI RAN IN TAXI RAN	ITION (KPC0021) iA. ETJ. I, N3, MARKET ROAD INTERCHANGE, N3, BHAMBATHA (GREYTOWN (KPC0013). IA STREET (EAST), ECHO ROAD, ORTHMANN, N3, N3/P338 (UMLAAS NK KPX0021, VR PLANK SQUARE, SHEPSTONE, BISHOP, P418, N3 / IBATHA (GREYTOWN), CHURCH STREET, MASUKWANA (EAST), NK KPX 0021), VR PLANK SQUARE, SHEPSTONE, BISHOP, P418, N3 /		
, 12.1	22065P22065F10052033 - MPUMALANGA – CAMPERDOWN. INBOUND: FROM MPUMALANGA. ROUTE: P385, N3, P418, CHURCH STREET, VR PLANK SQUARE TO CAMPE OUTBOUND: FROM CAMPERDOWN TAXI RANK – ADJACENT TO CAMPEF ROUTE: VR PLANK SQUARE, SHEPSTONE, BISHOP, P418, N3, P385 TO M 22065P22068T10052032 - MPUMALANGA - PIETERMARITZBURG (VIA CHL INBOUND: FROM MPUMALANGA, P385, N3, N3/P338 (UMLAAS ROAD) INT CHURCH, MASUKWANA (EAST), BOOM STREET TO BOOM / RETIEF TAXI OUTBOUND: FROM BOOM / TAXI TERMINAL (KPC0013), BOOM STREET, M ROAD), INTERCHANGE, N3, P385. ALTERNATIVE – INBOUND (A) P385, N3, P418, CHURCH STREET, VR PLANK SQUARE (CAMPERDOW P338 (UMLAAS ROAD) INTERCHANGE, N3, MARKET ROAD INTERCHANG BOOM. (B) P385, N3, P418, CHURCH STREET, VR PLANK SQUARE (CAMPERDOW P338 (UMLAAS ROAD), INTERCHANGE, N3, MARKET ROAD INTERCHANG BOOM.	DOWN STA PUMALANC RCH STRE ERCHANGE TERMINAL MASUKWAN MAS	ATION (KPC0021) AA. ETJ. KN3, MARKET ROAD INTERCHANGE, N3, BHAMBATHA (GREYTOWN (KPC0013). IA STREET (EAST), ECHO ROAD, ORTHMANN, N3, N3/P338 (UMLAAS NK KPX0021, VR PLANK SQUARE, SHEPSTONE, BISHOP, P418, N3 / IBATHA (GREYTOWN), CHURCH STREET, MASUKWANA (EAST), NK KPX 0021), VR PLANK SQUARE, SHEPSTONE, BISHOP, P418, N3 / ITAGE, CHATTERTON, BOSHOFF, BOOM STREET, RETIEF STREET,		

	Image: style="text-align: center;">transport Department: Transport Province of KwaZulu-Natal		GAZETTE LGKZNG20-2024-AUG REGION: ALL		
1)	Application Number: APP0180907	2)	Gazette Number: LGKZNG20-2024-AUG		
3)	Applicant: MM MOSALA ID NO. 6109125893084 Association: MPUMALANGA AND DISTRICT TAXI ASSOCIATION	4)	Applicant Address: P O BOX 1406 HAMMERSDALE MPUMALANGA TOWNSHIP 3699		
5)	Existing Licence Holder: NOT APPLICABLE ID NO. NOT APPLICABLE	6)	Existing Licence Holder Address: NOT APPLICABLE		
7)	Type of application: NEW OPERATING LICENCE	8)	Operating Licence Number: LGKZN1503002201		
))	Vehicle Type: MINIBUS TAXI	10)	1 X 9-16 (SEATED) + 0 (STANDING)		
11)	Region: DURBAN WEST	,			
12.1	22065P22065F10052033 - MPUMALANGA – CAMPERDOWN. INBOUND: FROM MPUMALANGA. ROUTE: P385, N3, P418, CHURCH STREET, VR PLANK SQUARE TO CAMP	PERDOWN 1	FAXI RANK – ADJACENT TO CAMPERDOWN STATION (KPC 0021).		
	INBOUND: FROM MPUMALANGA.	RDOWN STA	ATION (KPC0021)		
	INBOUND: FROM MPUMALANGA. ROUTE: P385, N3, P418, CHURCH STREET, VR PLANK SQUARE TO CAMP OUTBOUND: FROM CAMPERDOWN TAXI RANK – ADJACENT TO CAMPER ROUTE: VR PLANK SQUARE, SHEPSTONE, BISHOP, P418, N3, P385 TO M	RDOWN STA	ATION (KPC0021) SA.		
12.2	INBOUND: FROM MPUMALANGA. ROUTE: P385, N3, P418, CHURCH STREET, VR PLANK SQUARE TO CAMP OUTBOUND: FROM CAMPERDOWN TAXI RANK – ADJACENT TO CAMPER ROUTE: VR PLANK SQUARE, SHEPSTONE, BISHOP, P418, N3, P385 TO M 22065K22065K00052050 - CHARTER SERVICE.	RDOWN STA IPUMALANG KZN ONLY.N	ATION (KPC0021) SA. NO PICKING UP OR SETTING DOWN OF PASSENGERS EN ROUTE.		
12.2	INBOUND: FROM MPUMALANGA. ROUTE: P385, N3, P418, CHURCH STREET, VR PLANK SQUARE TO CAMPE OUTBOUND: FROM CAMPERDOWN TAXI RANK – ADJACENT TO CAMPER ROUTE: VR PLANK SQUARE, SHEPSTONE, BISHOP, P418, N3, P385 TO M 22065K22065K00052050 - CHARTER SERVICE. FROM MPUMALANGA TAXI RANK TO POINT WITHIN THE PROVINCE OF F	RDOWN STA IPUMALANG KZN ONLY.N JRCH STRE ERCHANGE	ATION (KPC0021) SA. IO PICKING UP OR SETTING DOWN OF PASSENGERS EN ROUTE. ET). ET, N3, MARKET ROAD INTERCHANGE, N3, BHAMBATHA (GREYTOWN		
12.2	INBOUND: FROM MPUMALANGA. ROUTE: P385, N3, P418, CHURCH STREET, VR PLANK SQUARE TO CAMPE OUTBOUND: FROM CAMPERDOWN TAXI RANK – ADJACENT TO CAMPER ROUTE: VR PLANK SQUARE, SHEPSTONE, BISHOP, P418, N3, P385 TO M 22065K22065K00052050 - CHARTER SERVICE. FROM MPUMALANGA TAXI RANK TO POINT WITHIN THE PROVINCE OF F 22065P22068T10052032 - MPUMALANGA - PIETERMARITZBURG (VIA CHU INBOUND: FROM MPUMALANGA, P385, N3, N3/P338 (UMLAAS ROAD) INT	RDOWN STA PUMALANG (ZN ONLY.N JRCH STRE ERCHANGE TERMINAL	ATION (KPC0021) 3A. IO PICKING UP OR SETTING DOWN OF PASSENGERS EN ROUTE. ET). E, N3, MARKET ROAD INTERCHANGE, N3, BHAMBATHA (GREYTOWN (KPC0013).		
12.2	INBOUND: FROM MPUMALANGA. ROUTE: P385, N3, P418, CHURCH STREET, VR PLANK SQUARE TO CAMPER OUTBOUND: FROM CAMPERDOWN TAXI RANK – ADJACENT TO CAMPER ROUTE: VR PLANK SQUARE, SHEPSTONE, BISHOP, P418, N3, P385 TO M 22065K22065K00052050 - CHARTER SERVICE. FROM MPUMALANGA TAXI RANK TO POINT WITHIN THE PROVINCE OF F 22065P22068T10052032 - MPUMALANGA - PIETERMARITZBURG (VIA CHU INBOUND: FROM MPUMALANGA, P385, N3, N3/P338 (UMLAAS ROAD) INT CHURCH, MASUKWANA (EAST), BOOM STREET TO BOOM / RETIEF TAXI OUTBOUND: FROM BOOM / TAXI TERMINAL (KPC0013), BOOM STREET, I	RDOWN STA PUMALANG (ZN ONLY.N JRCH STRE ERCHANGE TERMINAL	ATION (KPC0021) 3A. IO PICKING UP OR SETTING DOWN OF PASSENGERS EN ROUTE. ET). E, N3, MARKET ROAD INTERCHANGE, N3, BHAMBATHA (GREYTOWN (KPC0013).		
12.2	INBOUND: FROM MPUMALANGA. ROUTE: P385, N3, P418, CHURCH STREET, VR PLANK SQUARE TO CAMPER OUTBOUND: FROM CAMPERDOWN TAXI RANK – ADJACENT TO CAMPER ROUTE: VR PLANK SQUARE, SHEPSTONE, BISHOP, P418, N3, P385 TO M 22065K22065K00052050 - CHARTER SERVICE. FROM MPUMALANGA TAXI RANK TO POINT WITHIN THE PROVINCE OF F 22065P22068T10052032 - MPUMALANGA - PIETERMARITZBURG (VIA CHU INBOUND: FROM MPUMALANGA, P385, N3, N3/P338 (UMLAAS ROAD) INT CHURCH, MASUKWANA (EAST), BOOM STREET TO BOOM / RETIEF TAXI OUTBOUND: FROM BOOM / TAXI TERMINAL (KPC0013), BOOM STREET, I ROAD), INTERCHANGE, N3, P385.	RDOWN STA PPUMALANC XZN ONLY.N JRCH STRE ERCHANGE TERMINAL MASUKWAN MASUKWAN (N TAXI RAI R, N3, BHAN (N TAXI RAI	ATION (KPC0021) 3A. NO PICKING UP OR SETTING DOWN OF PASSENGERS EN ROUTE. ET). E, N3, MARKET ROAD INTERCHANGE, N3, BHAMBATHA (GREYTOWN (KPC0013). NA STREET (EAST), ECHO ROAD, ORTHMANN, N3, N3/P338 (UMLAAS NK KPX0021, VR PLANK SQUARE, SHEPSTONE, BISHOP, P418, N3 / MBATHA (GREYTOWN), CHURCH STREET, MASUKWANA (EAST), NK KPX 0021), VR PLANK SQUARE, SHEPSTONE, BISHOP, P418, N3 /		
12.2	 INBOUND: FROM MPUMALANGA. ROUTE: P385, N3, P418, CHURCH STREET, VR PLANK SQUARE TO CAMPER OUTBOUND: FROM CAMPERDOWN TAXI RANK – ADJACENT TO CAMPER ROUTE: VR PLANK SQUARE, SHEPSTONE, BISHOP, P418, N3, P385 TO M 22065K22065K00052050 - CHARTER SERVICE. FROM MPUMALANGA TAXI RANK TO POINT WITHIN THE PROVINCE OF H 22065P22068T10052032 - MPUMALANGA - PIETERMARITZBURG (VIA CHU INBOUND: FROM MPUMALANGA, P385, N3, N3/P338 (UMLAAS ROAD) INT CHURCH, MASUKWANA (EAST), BOOM STREET TO BOOM / RETIEF TAXI OUTBOUND: FROM BOOM / TAXI TERMINAL (KPC0013), BOOM STREET, IR ROAD), INTERCHANGE, N3, P385. ALTERNATIVE – INBOUND (A) P385, N3, P418, CHURCH STREET, VR PLANK SQUARE (CAMPERDOV P338 (UMLAAS ROAD), INTERCHANGE, N3, MARKET ROAD INTERCHANGE P388, N3, P418, CHURCH STREET, VR PLANK SQUARE (CAMPERDOV P388, N3, P418, CHURCH STREET, VR PLANK SQUARE (CAMPERDOV P388, N3, P418, CHURCH STREET, VR PLANK SQUARE (CAMPERDOV 	RDOWN STA PPUMALANC XZN ONLY.N JRCH STRE ERCHANGE TERMINAL MASUKWAN MASUKWAN (N TAXI RAI R, N3, BHAN (N TAXI RAI	ATION (KPC0021) 3A. NO PICKING UP OR SETTING DOWN OF PASSENGERS EN ROUTE. ET). E, N3, MARKET ROAD INTERCHANGE, N3, BHAMBATHA (GREYTOWN (KPC0013). NA STREET (EAST), ECHO ROAD, ORTHMANN, N3, N3/P338 (UMLAAS NK KPX0021, VR PLANK SQUARE, SHEPSTONE, BISHOP, P418, N3 / MBATHA (GREYTOWN), CHURCH STREET, MASUKWANA (EAST), NK KPX 0021), VR PLANK SQUARE, SHEPSTONE, BISHOP, P418, N3 /		
12.1	INBOUND: FROM MPUMALANGA. ROUTE: P385, N3, P418, CHURCH STREET, VR PLANK SQUARE TO CAMPER OUTBOUND: FROM CAMPERDOWN TAXI RANK – ADJACENT TO CAMPER ROUTE: VR PLANK SQUARE, SHEPSTONE, BISHOP, P418, N3, P385 TO M 22065K22065K00052050 - CHARTER SERVICE. FROM MPUMALANGA TAXI RANK TO POINT WITHIN THE PROVINCE OF F 22065P22068T10052032 - MPUMALANGA - PIETERMARITZBURG (VIA CHU INBOUND: FROM MPUMALANGA, P385, N3, N3/P338 (UMLAAS ROAD) INT CHURCH, MASUKWANA (EAST), BOOM STREET TO BOOM / RETIEF TAXI OUTBOUND: FROM BOOM / TAXI TERMINAL (KPC0013), BOOM STREET, I ROAD), INTERCHANGE, N3, P385. ALTERNATIVE – INBOUND (A) P385, N3, P418, CHURCH STREET, VR PLANK SQUARE (CAMPERDOV P338 (UMLAAS ROAD) INTERCHANGE, N3, MARKET ROAD INTERCHANG BOOM. (B) P385, N3, P418, CHURCH STREET, VR PLANK SQUARE (CAMPERDOV P338 (UMLAAS ROAD), INTERCHANGE, N3, MARKET ROAD INTERCHANG BOOM.	RDOWN STA PPUMALANC XZN ONLY.N JRCH STRE ERCHANGE TERMINAL MASUKWAN MASUKWAN MASUKWAN MASUKWAN MASUKWAN MASUKWAN MASUKWAN MASUKWAN MASUKWAN MASUKWAN MASUKWAN MASUKWAN	ATION (KPC0021) 3A. NO PICKING UP OR SETTING DOWN OF PASSENGERS EN ROUTE. ET). E, N3, MARKET ROAD INTERCHANGE, N3, BHAMBATHA (GREYTOWN (KPC0013). NA STREET (EAST), ECHO ROAD, ORTHMANN, N3, N3/P338 (UMLAAS NK KPX0021, VR PLANK SQUARE, SHEPSTONE, BISHOP, P418, N3 / MBATHA (GREYTOWN), CHURCH STREET, MASUKWANA (EAST), NK KPX 0021), VR PLANK SQUARE, SHEPSTONE, BISHOP, P418, N3 / NK KPX 0021), VR PLANK SQUARE, SHEPSTONE, BISHOP, P418, N3 /		

×		tuononout		0 A 7FTTF
Ż		transport Department:		GAZETTE LGKZNG20-2024-AUG
5	Annual Sur	Transport Province of KwaZulu-Natal		REGION: ALL
1)	Application Nur	nber: APP0180910	2)	Gazette Number: LGKZNG20-2024-AUG
3)	Applicant: T NX ID NO. 7102125 Association: KV		4)	Applicant Address: 83 CHURCH ROAD DURBAN NORTH 4051
5)	Existing Licenc ID NO. NOT APP	e Holder: NOT APPLICABLE PLICABLE	6)	Existing Licence Holder Address: NOT APPLICABLE
7)	Type of applica	tion: NEW OPERATING LICENCE	8)	Operating Licence Number: LGKZN1403001968
9)	Vehicle Type: M		10)	1 X 9-16 (SEATED) + 0 (STANDING)
11)	Region: GREAT			
12.1		0047573 - KWA-MASHU CAMP TO PINETOWN		
				M 19, LEFT INTO SHEPSTONE ROAD, INTO BEVISS ROAD, RIGHT EET AND PROCEED TO THE TAXI RANK IN HILL STREET.
12.2		0047480 - CHARTER SERVICE		
	FROM PINETOV	IN LONG DISTANCE TAXI RANK TO POINTS WITHIN T	HE PROVINCE C	DF KZN ONLY.
		OR SETTING DOWN OF PASSENGERS EN ROUTE.		
12.3)0048191 - CHARTER SERVICE HU TAXI RANK TO POINTS WITHIN THE PROVINCE O	F KWAZULU-NA	TAL ONLY. NO PICKING UP OR SETTING DOWN OF PASSENGERS
	EN ROUTE.			
12.4	2206UW2206RK	00048170 - KWA-MASHU TO PINETOWN		
	MALANDELA ROAD, INANDA ROAD, INANDA HIGHWAY, RIGHT INTO THE M19, ALONG M19,LEFT INTO SHEPSTONE ROAD, INTO BEVISS ROAD, RIGHT INTO OLD MAIN ROAD (M31),LEFT INTO CROMPTON STREET, RIGHT INTO HILL STREET AND PROCEED TO THE TAXI RANK IN HILL STREET.			
12.5	21004R2202IR00049310 - DURBAN TO UMLAZI (A,B,C & W) FROM THE TAXI RANK ON RUSSELL STREET, ALONG RUSSELL STREET, LEFT INTO LEOPOLD STREET, INTO MARKET ROAD, INTO CHIEF ALBERT LUTHULI FREEWAY (M4), INTO MANGOSUTHU HIGHWAY (M30) OFF RAMP, INTO MANGOSUTHU HIGHWAY, RIGHT INTO SOLOMON MAHLANGU ROAD, AND PROCEED ALONG ANY OF ROUTES (1) OR (2) IN REVERSE TO THE STARTING POINT. EZINMBUZINI TO UMLAZI (A, B, C & W) FROM EZIMBUZINI TAXI RANK, RIGHT INTO PRINCE MCWAYIZENI ROAD, INTO SIBUSISO MADAKANE ROAD, LEFT INTO MANGOSUTHU HIGHWAY, RIGHT INTO SOLOMON MAHLANGU ROAD, LEFT INTO VENIYENI ROAD AND PROCEED ALONG ROUTES (1) OR (2) TO THE STARTING POINT.			
12.6	2206G02209WC00050300 - KWAMAKHUTHA TO ISIPINGO FROM KWAMAKHUTHA TAXI RANK MTHAMBO ROAD PASSING KWAMAKHUTHA WASTE WATER TURN RIGHT TO SECTION 9,10,11 TURN LEFT TO KWAMAKHUTHA COMPREHENSIVE HIGH SCHOOL PASSING SIFISO SUPERMARKET TO KWAMAKHUTHA COMPREHENSIVE HIGH SCHOOL PASSINK KWAMAKHUTHA SPORTS GROUND PROCEED TO SECTION 19,20,21,22,23 PASSING GOSPEL CHURCH TURN RIGHT USING SOMPUKANE ROAD TO TIOXIDE, EZIMBOKODWENI PASSING KUSAKUSA PRIMARY SCHOOL, ZUZUMOHUELE HIGH SCHOOL, PASSING EKUHLENGI HOSPITAL, ORIENT PRIMARY SCHOOL LEFT INTO OLD MAIN ROAD, LEFT INTO PARDY ROAD AND PROCEED TO THE TAXI RANK IN PARDY ROAD, ISIPINGO, AND RETL ALONG THE SAME ROUTE IN REVERSE.			TO KWAMAKHUTHA COMPREHENSIVE HIGH SCHOOL PASSING GOSPEL CHURCH TURN RIGHT USING SOMPUKANE ROAD TO E HIGH SCHOOL, PASSING EKUHLENGI HOSPITAL, ORIENT
12.7	FROM KWAMAS	0053716 - KWAMASHU HOSTEL TO PINETOWN VIA N HU HOSTEL TAXI RANK TURN LEFT INTO MUSA ROA ITRAIGHT INTO THE RESIDENTIAL AREA AND RETUR	D THEN RIGHT I	NTO MALANDELA ROAD AND RIGHT INTO HAYFIELDS ROAD,
	BACKWARDS THEN TURN LEFT INTO MALANDELA ROAD, AND JOIN M25 AT N2 FREEWAY BRIDGE TURN RIGHT INTO N2 FREEWAY SOUTH BOUND. TURN LEFT AT INANDA ROAD OFF RAMP, PROCEED STRAIGHT INTO UMGENI ROAD AND TURN RIGHT TOWARDS M19 WESTVILLE NORTH DIRECTIO PROCEED STRAIGHT AND TURN LEFT INTO M32 THEN RIGHT INTO BLAIR ATHOLL ROAD. CONTINUE ALONG AND TURN LEFT INTO SHEPSTONE RO/ TURN RIGHT INTO M19 ST JOHNYS AVENUE AND TURN RIGHT INTO OLD MAIN ROAD, LEFT INTO MOODIE STREET AND THEN RIGHT INTO HILL STRE AND FINALLY LEFT INTO HILL STREET TAXI RANK RETURN ROUTE:FROM PINETOWN TAXI RANK TURN LEFT INTO ANDERSON STREET AND LEFT INTO M31 OLD MAIN ROAD THEN LEFT INTO M13.			
	CONTINUE ALO	NG AND TURN LEFT INTO M19 PASS ST JOHN?S AVE		I AND LEFT INTO M31 OLD MAIN ROAD THEN LEFT INTO M13. INUE ALONG BACK TO THE STARTING POINT USING THE SAME
12.8	FORWARD ROU	TE. 200148158 - FROM KWAMAKHUTHA TO ISIPINGO VIA A		
12.8				
	FROM AN APPROVED TAXI RANK IN KWAMAKHUTHA TURN RIGHT INTO M14N PASS COASTAL COLLEGE ON THE LEFT PASS KWAMAKHUTHA CLINIC ON THE RIGHT, PASS KWASHABALALA, TURN LEFT INTO SOMPUKANE ROAD, PASS KWAMAKHUTHA SERVICE STATION ON THE RIGHT, TURN RIGHT NEXT TO THE FULL GOSPEL CHURCH (KWAMAKHUTHA CEMETERY ON THE RIGHT), PROCEED STRAIGHT TILL PASSING ZUZUMCHELE HIGH SCHOOL ON THE LEFT JOIN M37, TURN RIGHT INTO PARKS BRIDGE INTO KYNOCHROAD, PASS SIYADUMA DEPOT ON THE RIGHT, TURN LEFT INTO DICKEN ROAD, TURN RIGHT INTO OPPENHEIMER, PASS EZIMBOKODWENI RAILWAY STATION, TURN RIGHT INTO ARBOUR ROAD, AND PROCEED TO TAXI RANK IN ARBOUR TOWN. FROM ARBOUR TOWN TAXI RANK CROSS ARBOUR ROAD TO JOIN OPPENHEIMER ROAD, PASS CHICKEN LICKEN ON THE RIGHT, PASS SHELL GARAGE (GRANTS), ON THE LEFT, CROSS OVER THE FREEWAY, TURN LEFT INTO KINGS WAY ROAD, PROCEED TO PROSPECTOON ROAD, PASS DEPT OF HOME AFFAIRS ON THE LEFT, PASS TRADE CENTRE ON THE LEFT, TURN INTO ISIPINGO OLD MAIN ROAD, TURN RIGHT TO PAPDY ROAD INTO KWAMAKHUTHA TAXI RANK NO:610. AND RETURN USING THE SAME ROUTE. NO PICKING UP OF PASSENGERS BETWEEN PROSPECTON ROAD AND PARDY ROAD ON THE ROUTE TO ISIPINGO.APPROVED.			
12.9	220B5P2206LS00168170 - FROM KWAMASHU HOSTEL TAXI RANK, TURN LEFT INTO MUSA ROAD AND THEN RIGHT INTO MALANDELA ROAD AND TH RIGHT AND PROCEED ALONG HAYFIELDS ROAD WHICH LEADS TO THE RESIDENTIAL AREA TO PICK UP POINTS IN MOUNT ROYAL AND AT MOUNT ROYAL SET DOWN AND PICK UP UP PASSENGERS AND DRIVE BACK ALONG HAYFIELDS ROAD AND TURN LEFT TO MALANDELA ROAD AND JOIN O RAMP ONWARDS M25 AND DRIVE ALONG SAME ROUTE AT N2 FREEWAY BRIDGE TAKE RIGHT TURN AND JOIN N2 SOUTH. AT EB CLOETE JUCTION, TURN LEFT AND JOIN N3 FREEWAY EASTWARDS,PASS TOLLGATE AND TURN LEFT INTO RANK NO 253 ALONG WARWICK AVENUE RESE ROUTE DRIVE ALONG THE SAME ROUTE AS MENTIONED IN ROUTE NO.1 ABOVE.NB: IN ROUTE NO.4 ABOVE THERE ARE PICK UP POINTS AND DRIV OFFS ALONG THE WAY EXCEPT ON N2 AND N3 FREEWAYS ONLY.			

		transport Department: Transport Province of KwaZulu-Natal		GAZETTE LGKZNG20-2024-AUG REGION: ALL
12.10	21004R21004R00	0047727 - CATO MANOR TO DURBAN		
	ROUTE 2			
	INWARD JOURN	FY		
		. 70 (DURBAR ROAD) CATO MANOR TO DUP	BAN (VICTORIA STREET TAXI STOP)	
	HIGHWAY, LEFT THE N3, LEFT IN ROAD, INTO WE	INTO BRICKFIELD ROAD, LEFT INTO RAND TO AN OFF-RAMP T BEREA ROAD NORTH,	RIGHT INTO BOTANIC GARDENS ROAD, LEFT	WESTERN FREEWAY (N3), EASTBOUND, ALONG
	BEREA ROAD IN LEFT INTO CANO	.70 ON DUNBAR ROAD ALONG DUNBAR RO TO WEST STREET OR INTO GALE STREET, DNGATE ROAD AND PROCEED TO CANONG	RIGHT INTO MOORE ROAD, LEFT INTO WAR	EST STREET}] - LEFT INTO FIELD STREET, LEFT
	RESTRICTED FF	OM PICKING UP ALONG BEREA ROAD SOU	TH AND WEST STREET	
12.11	2206UB21004R0	0048164 - FROM KWAMASHU SECTIONS C,E),& B,K & J AND L & M TO DURBAN	
	2.1 C, D & B:			
	ROAD, INTO INA	NDA HIGHWAY, RIGHT INTO N2, INTO WEST		D, LEFT INTO MALANDELA ROAD, INTO INANDA EWAY (N3), LEFT TO BEREA ROAD NORTH, OLD TO SOLDIER'S WAY TAXI RANK.
	ALTERNATIVELY	<i>.</i>		
	FROM COMMER	CIAL ROAD, RIGHT GARDNER STREET, RIG	HT INTO PINE STREET INTO WESTERN FREE	EWAY.
	ALTERNATIVELY	<i>′</i> .		
	MALANDELA RO	AD, M25, N2, INTO WESTERN FREEWAY (N3	3).	
	2.2 K & J			
	MKHIWANE ROA RIGHT INTO N2 I	D, RIGHT INTO NYALA ROAD, INTO UNDLO NTO WESTERN FREEWAY (N3) EAST BOUN	PHOTHWE ROAD, RIGHT INTO MPANGELE F NDLO ROAD, RIGHT INTO MALANDELA ROAD D, ALONG TO WESTERN FREEWAY (N3), LEF TO COMMERCIAL, LEFT INTO FIELD, TO SOLU	, INANDA ROAD, INTO INDANDA HIGHWAY, T TO BEREA ROAD NORTH,INTO OLD DUTCH
	ALTERNATIVELY	,		
	FROM COMMER	CIAL ROAD, RIGHT INTO GARDNER STREE	I, RIGHT INTO PINE STREET TO WESTERN FI	REEWAY.
	ALTERNATIVELY	<i>.</i>		
	MALANDELA BO	AD, M25, N2, INTO WESTERN FREEWAY (N3	3).	
	2.3. L & M:		,	
	BHEJANE ROAD MALANDELA RO FREEWAY (N3),	AD, INTO INANDA ROAD, INTO INANDA HIGI	UTHULI ROAD, RIGHT INTO ZULU ROAD, LEF HWAY, RIGHT INTO N2 WESTERN FREEWAY OAD, ALICE STREET, RIGHT INTO GREY STR	(N3) EAST BOUND, ALONG TO WESTERN
	ALTERNATIVELY	<i>.</i>		
	FROM COMMER	CIAL ROAD, RIGHT INTO GARDNER STREE	I, RIGHT INTO PINE STREET TO WESTERN FI	REEWAY.
	ALTERNATIVELY	<i>′</i> .		
	MALANDELA RO	AD, M25, N2, INTO WESTERN FREEWAY (N3	3).	
	ALTERNATIVELY	<i>י</i> .		
	MAKHATHINI RO WESTERN FREE	AD, LEFT INTO MLANGENI ROAD, LEFT INT WAY (N3) EAST BOUND, ALONG TO WESTE	O NTOMBELA ROAD INTO INANDA ROAD, INT	ORTH, INTO OLD DUTCH ROAD, ALICE STREET,
	ALTERNATIVELY	<i>.</i>		
	FROM COMMER	CIAL ROAD, RIGHT INTO GARDNER STREE	F, RIGHT INTO PINE STREET TO WESTERN FI	REEWAY.
	ALTERNATIVELY	<i>′</i> .		
	MALANDELA RO	AD, M25, N2 INTO WESTERN FREEWAY (N3).	
12.12	1	0048158 - KWA-MASHU TOWNSHIP TO DUR		
	ALONG THE WE		OAD NORTH, INTO OLD DUTCH ROAD, ALICE	RIGHT INTO N2, INTO WESTERN FREEWAY (N3) E STREET, RIGHT INTO GREY STREET, LEFT
	FROM COMMER	CIAL ROAD, TURN RIGHT INTO GARDNER S	TREET, RIGHT INTO PINE STREET TO WEST	ERN FREEWAY.
		S WAY TAXI RANK, TO FIELD STREET, LEF ND OFF-RAMP, INANDA HIGHWAY, MALANDI		ROAD, INTO WESTERN FREEWAY (N3), INTO

		transport Department: Transport Province of KwaZu l	u-Natal	GAZE LGKZNG20- REGION: AL	2024-AUG	
12.13	2206UW2206UW	00048169 - KWA-MASHU TO \$	STANGER			
	FROM APPROVE ALONG MALAND	ED TAXI RANK IN KWA-MASH DELA ROAD, RIGHT INTO M25	U TO APPROVED TAXI RANK IN ST 5, LEFT INTO THE N2, ALONG THE I	ANGER TO VERULAM 12 LEFT INTO M41, ALONG THE M41 RIGHT II 2D ALONG R102, PROCEED ALONG R102 TO		
12.14	2206UW2206M10	00048173 - KWA-MASHU TO F	POINT			
			TO MALANDELA ROAD, INTO M25 POINT ROAD, DIRECT AND RETUR	NTO NORTH COAST ROAD, INTO UMGENI R I.	OAD, LEFT INTO ARGYLE	
		OM POINT ROAD, RIGHT INT MALANDELA ROAD, INTO KV		O STANGER STREET, INTO ARGYLE ROAD,	INTO UMGENI ROAD, INTO	
12.15	2206UW2206UD0	00048176 - KWA-MASHU TOW	/NSHIP TO KWA-MASHU L & M			
	FROM KWA-MAS	HU TO CROSSROADS.				
				HEJANE ROAD, RIGHT INTO HLOBANE ROAI ELA ROAD INTO MALANDELA ROAD (CROSS		
	10.2 FROM KWA	-MASHU TO M SECTION (NHL	LUNGWANE).			
	FROM KWA-MAS NYALA ROAD, LE SAME ROUTE.	GHU TAXI RANK VIA MALANDI EFT INTO BUNGEZI ROAD, RI	ELA ROAD LEFT INTO BHEJANE R GHT INTO NTUZUMA ACCESS RO	AD, LEFT INTO NYALA ROAD LEFT INTO MP .D, RIGHT INTO M25, INTO BESTER TAXI RAI	PUKANE ROAD, RIGHT INTO NK AND RETURN ALONG THE	
	10.3 FROM KWA	-MASHU TO BESTER				
				ANE ROAD, LEFT INTO SIBISI ROAD, RIGHT AND RETURN ALONG THE SAME ROUTE.	INTO NYALA ROAD, RIGHT	
	10.4 FROM KWA	-MASHU TO L SECTION				
			ROAD, INTO BHEJANE ROAD, LEFT NTO PHITHI ROAD,DIRECT AND RE	INTO NYALA ROAD, INTO MBONDWE ROAD, TURN.	RIGHT INTO INGCEBO	
	10.5 FROM KWA	-MASHU TAXI RANK TO N SE	CTION.			
				, LEFT INTO NYALA ROAD, INTO UNDIYAZAN E, LEFT INTO IBOHLOLOLO DRIVE, AND RET		
	10.6 KWA-MASHU TAXI RANK TO K & J.					
		ROAD, LEFT INTO QOPHAM		NE ROAD, LEFT INTO MCAKA ROAD, RIGHT I ROAD, RIGHT INTO NKONJANE ROAD LEFT		
12.16	2206UW2206RK0	00048168 - KWA-MASHU TO F	PINETOWN			
	MALANDELA RO	AD, LEFT INTO BHEJANE RO		N PINETOWN VIA BESTER, CROSSROADS DI INTO SIBISI ROAD, RIGHT INTO NYALA ROA EED TO BESTER'S TAXI RANK.		
	ALONG MALAND PROCEED TO CR	DELA ROAD, LEFT INTO BHEJ ROSSROADS TAXI RANK.	ANE ROAD, RIGHT INTO ZULU RO	ND, LEFT INTO NTOMBELA ROAD, LEFT INTO	MALANDELA ROAD AND	
	INTO THE N2, RI		M19, INTO ST.JOHN AVENUE, RIGH	/E INTO AND ALONG MALANDELA ROAD, IN T INTO OLD MAIN ROAD (M31), LEFT INTO C		
12.17		00048172 - KWA-MASHU TO V				
	R102, ALONG R1 R102, ALONG R1	02, RIGHT INTO WICKS STRI 02, RIGHT INTO NORTHERN O BHUNGEZI ROAD, LEFT IN	EET, LEFT INTO IRELAND STREET DRIVE, RIGHT INTO PHOENIX HIG	INTO ABERDARE DRIVE, LEFT INTO PHOEN RIGHT INTO MOSS STREET RIGHT INTO WIG HWAY, RIGHT INTO INDUSTRIAL PARK ROAD ROAD AND PROCEED TO THE RANK ON MAL	CKS STREET, LEFT INTO D, INTO NTUZUMA ACCESS	
12.18	2206UW2206UJ00048174 - KWA-MASHU TO KWA-MASHU B D					
	ROAD, LEFT INT PHEPHELO ROA	O SIKHINDI ROAD, LEFT INTO .D, RIGHT INTO MQHINO ROA D, INTO SIGWEGWE ROAD, II	O GIYA ROAD, RIGHT INTO AD, RIGHT INTO THABATHA ROAD,	NTO AMANZIMTOTI ROAD, UBUBANE ROAD, RIGHT INTO SIKHINDI ROAD AND BACK TO I ASHU TAXI RANK (UMSUNDUZI RANK) AND I	ISIHLABELELO ROAD, VIA	
12.19	2206UW2206UW	00048175 - CROSSROADS TO	D KWA-MASHU			
			IA MALANDELA ROAD, INTO UBUB O ISIPINGO ROAD AND RETURN E	ANE ROAD, RIGHT INTO SIGWEGWE ROAD, ACK ALONG THE SAME ROUTE.	LEFT INTO INGOME ROAD,	
	LUTHULI ROAD,		AD, RIGHT INTO HLOBANI ROAD, L	DAD, RIGHT INTO NTOMBELA ROAD, RIGHT EFT INTO BHEJANE ROAD INTO KWA-MASHU		

1		4				
		transport	GAZETTE			
Sh		Department:	LGKZNG20-2024-AUG			
4	Statistics Statis	Transport Province of KwaZulu-Natal	REGION: ALL			
12.20	2206LN21004S0	0047566 - KWA-MASHU TO DURBAN				
	ALONG THE WE		D INANDA ROAD, INTO INANDA HIGHWAY, RIGHT INTO N2, INTO WESTERN FREEWAY (N3) AD NORTH, INTO OLD DUTCH ROAD, ALICE STREET, RIGHT INTO GREY STREET, LEFT WAY TAXI RANK.			
	FROM COMMER	CIAL ROAD RIGHT INTO GARDNER STREET,	RIGHT INTO PINE STREET, TO WESTERN FREEWAY.			
			TAXI RANK, TO FIELD STREET, LEFT INTO LEOPOLD STREET, TO CANNONGATE ROAD, RAMP, INANDA HIGHWAY, MALANDELA ROAD.			
12.21	2206LN2206RK0	0047567 - KWA-MASHU CAMP TO PINETOWN				
	BHUNGEZI ROA	D, RIGHT INTO NTUZUMA ACCESS, RIGHT IN), ALONG BHEJANE ROAD, LEFT INTO SIBISI ROAD, RIGHT INTO NYALA ROAD, RIGHT INTO O M25 ON-RAMP AND PROCEED TO BESTER'S TAXI RANK. * ALONG MALANDELA ROAD, ITO NTOMBELA ROAD, LEFT INTO MALANDELA ROAD AND PROCEED TO CROSSROADS			
	INTO N2, RIGHT		HE ROUTES ABOVE INTO AND ALONG MALANDELA ROAD, INTO INANDA ROAD, RIGHT VENUE, RIGHT INTO OLD MAIN ROAD (M31), LEFT INTO CROMPTON ROAD, RIGHT INTO			
12.22	2206LN22027Q1	0047570 - KWA-MASHU CAMP TO STANGER				
	ALONG MALANE	ED TAXI RANK IN KWAMASHU TO APPROVED IELA ROAD, RIGHT INTO M25 LEFT INTO THE ITREET, RIGHT INTO WICK STREET, RIGHT IN	TAXI RANK IN STANGER VIA VERULAM N2, ALONG THE N2, LEFT INTO M41, ALONG THE M41, RIGHT INTO WICK STREET, LEFT TO R102, PROCEED ALONG R102, PROCEED ALONG R102 TO STANGER DIRECT AND			
12.23	2206LN2206U20	0047576 - KWA-MASHU CAMP TO VERULAM				
	INTO R102, ALO INTO R102, ALO	NG R102, RIGHT INTO WICKS STREET, LEFT I NG R102, RIGHT INTO NORTHERN DRIVE, RIG LEFT INTO BHUNGEZI ROAD, LEFT INTO NYA	HUNSLET ROAD, RIGTHT INTO ABERDARE DRIVE, LEFT INTO PHOENIX HIGHWAY, LEFT NTO IRELAND STREET, RIGHT INTO MOSS STREET, RIGHT INTO WICKS STREET, LEFT HT INTO PHOENIX HIGHWAY, RIGHT INTO INDUSTRIAL PARK ROAD, INTO NTUZUMA LA, RIGHT INTO BHEJANE ROAD AND PROCEED OT THE RANK ON MALANDELA ROAD AT			
12.24	2206LN2206M10	0047580 - KWA-MASHU CAMP TO POINT				
		HU TAXI RANK INTO MALANDELA ROAD, INTO ROAD, INTO POINT ROAD, DIRECT AND RET	M25 INTO NORTH COAST ROAD, INTO UMGENI ROAD, LEFT INTO ARGYLE ROAD, RIGHT JRN.			
		DAD, RIGHT INTO BAYTERRACE ROAD, RIGHT AMASHU TAXI RANK.	INTO STANGER STREET, INTO ARGYLE ROAD, INTO UMGENI ROAD, INTO MALANDELA			
12.25	2206LN2206LN0	0047583 - KWA-MASHU CAMP TO C,B & D ROU	ITES			
	ROAD, LEFT INT RIGHT INTO SIK	O SIKHINDI ROAD, LEFT INTO GIYA ROAD, RI	JNDUZI ROAD) INTO AMANZIMTOTI ROAD, UBUBANE ROAD, LEFT INTO ISIHLABELELO GHT INTO PHEPHELO ROAD, RIGHT INTO MOHINO ROAD, RIGHT INTO THABATHA ROAD, I, VIA UMBANDO ROAD, INTO SIGWEGWE ROAD, INTO UMSUNDUZI ROAD TO KWAMASHU ROUTE TO C, B & D.			
12.26	2206LN2206LN0	0047585 - CROSSROADS TAXI RANK TO KWAI	ASHU STATION VIA C & D.			
			NOAD, INTO UBUBANE ROAD, RIGHT INTO SIGWEGWE ROAD, LEFT INTO INGOME ROAD, D AND RETURN BACK ALONG THE SAME ROUTE.			
	INTO LUTHULI F		VIA MALANDELA ROAD, RIGHT INTO NTOMBELA ROAD, RIGHT INTO ZULU ROAD, LEFT NTO HLOBANI ROAD, LEFT INTO BHEJANE ROAD INTO KWAMASHU TAXI RANK BACK.			
12.27	2206LN2206LN0	0047586 - KWA-MASHU TO KWA-MASHU L AN	D M SECTION			
	FROM KWAMAS INTO NYALA RO ROUTE BACK.	HU TAXI RANK VAIA MALANDELA ROAD, LEF AD, INTO BUNGEZI RIGHT INTO NTUZUMA AC	INTO BHEJANE ROAD, RIGHT INTO NYALA ROAD, LEFT INTO MPUKANE ROAD, RIGHT CESS ROAD, RIGHT INTO M25, INTO BESTER TAXI RANK AND RETURN ALONG THE SAME			
	FROM KWAMASHU TAXI RANK TO BESTER VIA MALANDELA ROAD, INTO BHEJANE ROAD, LEFT INTO SIBISI ROAD, RIGHT INTO NYALA ROAD, RIGHT INTO BUNGEZI ROAD, RIGHT INTO NTUZUMA ACCESS ROAD, TO BESTER RANK AND RETURN SAME ROUTE BACK.					
			BHEJANE ROAD, LEFT INTO MPUNZI ROAD, RIGHT INTO NYALA ROAD, LEFT INTO BONDWE ROAD, LEFT INTO PHITHI ROAD, DIRECT RETURN.			
12.28	2206LN2206LN0	0047587 - KWA-MASHU TO K & J				
		ROAD, LEFT INTO QOPHAMUTHI ROAD, LEF	IT INTO MKHIWANE ROAD, LEFT INTO MCAKA ROAD, RIGHT INTO MPANGELE ROAD, LEFT TINTO SAGWACA ROAD, RIGHT INTO NKONJANE ROAD, LEFT INTO MALANDELA ROAD			

		transport Department: Transport Province of KwaZulu-Natal		GAZETTE LGKZNG20-2024-AUG REGION: ALL
12.29	2206LS21004R00	0048153 - KWA-MASHU SECTIONS TO DUI	RBAN	
	2. FROM KWAMA	ASHU SECTIONS C, D& B, K & J & L & M TO	DURBAN.	
	2.1. C, D & B.			
	ROAD INTO INAN	NDA HIGHWAY, RIGHT INTO N2, INTO WE	SIPINGO ROAD, LEFT TO UMANZIMTOTI ROAD STERN FREEWAY (N3) ALONG WESTERN FREI INTO COMMERCIAL, LEFT INTO FIELD STREET	, LEFT INTO MALANDELA ROAD, INTO INANDA EWAY (N3), LEFT TO BEREA ROAD, OLD DUTCH 'TO SOLDIER'S WAY TAXI RANK.
	ALTERNATIVELY	<i>′</i> .		
	FROM COMMER	CIAL ROAD, RIGHT GARDNER STREET, R	IGHT INTO PINE STREET INTO WESTERN FRE	EWAY.
	ALTERNATIVELY	<i>′</i> .		
	MALANDELA RO	AD, M25, N2, INTO WESTERN FREEWAY (N3).	
	2.2 K & J			
	MKHIWANE ROA INTO N2 INTO W	D, RIGHT INTO NYALA ROAD, INTO UNDL ESTERN FREEWAY (N3) EAST BOUND, AI), INANDA ROAD, INTO INANDA HIGHWAY, RIGHT BEREA ROAD NORTH, INTO OLD DUTCH ROAD,
	ALTERNATIVELY	<i>′</i> .		
	FROM COMMER	CIAL ROAD, RIGHT INTO GARNER STREE	ET, AND RIGHT INTO PINE STREET TO WESTER	RN FREEWAY.
	ALTERNATIVELY	<i>′</i> .		
	MALANDELA RO	AD, M25, N2 INTO WESTERN FREEWAY (I	N3).	
	2.3 L & M.			
	NTOMBELA ROA BOUND, ALONG	D, RIGHT INTO MALANDELA ROAD, INTO	EREA ROAD NORTH, INTO OLD DUTCH ROAD,	T INTO N2 INTO WESTERN FREEWAY (N3) EAST
	ALTERNATIVELY	<i>′</i> .		
	FROM COMMER	CIAL ROAD, RIGHT INTO GARDNER STRE	ET, RIGHT INTO PINE STREET TO WESTERN F	REEWAY.
	ALTERNATIVELY	<u>/.</u>		
	MALANDELA RO	AD, M25, N2, INTO WESTERN FREEWAY (N3).	
	ALTERNATIVELY	<i>′</i> .		
	MLANGENI ROA BOUND, ALONG	D, LEFT INTO NTOMBELA ROAD INTO INA	ALA INTO MBONDWE ROAD, RIGHT INTO SIBIS NDA ROAD, INTO INANDA HIGHWAY, RIGHT IN EREA ROAD NORTH, INTO OLD DUTCH ROAD, SOLDIER'S WAY TAXI RANK.	ITO N2 INTO WESTERN FREEWAY (N3) EAST
	ALTERNATIVELY	<i>.</i>		
	FROM COMMER	CIAL ROAD, RIGHT INTO GARDNER STRE	ET, RIGHT INTO PINE STREET TO WESTERN F	REEWAY.
12.30	FROM WADE RC KWAMAKHUTHA		IS ROAD STRAIGHT TO WOODHOUSE SUPER HLENGENI HOSPITAL, ORIENT PRIMARY SCHO	
12.31	FROM KWAMAK	O MOSS KOLNICK ROAD TURN LEFT TO), TURN TO AMANZIMTOTI ROAD TURN LEFT TO K AUNDE FACTORY AND RETURN ALONG THE
12.32	1. PASSENGERS 2. ENTRY OR BE BE SUPPLIED T 3. WITHOUT HAN ACT 22 OF 2000, BE SUPPLIED T 4. A RANKS, WH RANK, EXCESS ' 5. RANK PERMIT AND CITIES AND GOD FAITH AN CONFLICT DUE ERRORS. IN SUC	INKING ON PRIVATE PROPERTY IS NOT F D THE BOARD. VING ENTERED INTO AN AGREEMENT WI THE PICKING UP OR SETTING DOWN OF D THE BOARD. ETHER ON-STREET OR OFF-STREET, ON VEHICLES MUST HOLD ELSEWHERE. S OR LETTERS OF AUTHORITY MUST BE IN PARTICULAR INTER-PROVINCIAL DES ION OF ANY ROUTE OR PORTION OF A F D THAT SUCH ROUTE WILL BE INVALID S TO IT HAVING BEEN APPROVED BASED O IN INSTANCE THE OPERATING LICENCE	ERMITED WITHOUT THE WRITTEN PERMISSIC IFH OTHER OPERATORS ON A COMMON ROUT PASSENGERS ON SUCH ROUTE IS NOT PERM LY THE TAXIS THAT CAN BE ACCOMODATED I PRODUCED IN RESPECT OF ALL RANKS IN M STINATIONS. OUTE IS SUBJECT TO THE CONDITION THAT I HOULD IT TRANSPIRE THAT THE ROUTE OR F	PORTION THEREOF WILL, OR HAS CAUSED PLIED TO THE BOARD OR AS A RESULT OF AN IRRECTION.

		transport Department: Transport Province of KwaZulu-Natal		GAZETTE LGKZNG20-2024-AUG REGION: ALL
1)	Application Nur	nber: APP0180912	2)	Gazette Number: LGKZNG20-2024-AUG
3)	Applicant: MA M ID NO. 69040358 Association: SV		4)	Applicant Address: 103 FIRST ROAD HANIVILLE PIETERMARITZBURG
5)	Existing Licenc ID NO. NOT APP	e Holder: NOT APPLICABLE PLICABLE	6)	3201 Existing Licence Holder Address: NOT APPLICABLE
7)	Type of application	tion: NEW OPERATING LICENCE	8)	Operating Licence Number: LGKZN0403001133
9)	Vehicle Type: M	INIBUS TAXI	10)	1 X 9-16 (SEATED) + 0 (STANDING)
11)	Region: UMGUN	IGUNDLOVU		
12.1	2100M92100H31	0049479 - WARTBURG TO PIETERMARITZBURG		
	CHURCH ST, LE TO CHURCH ST	FT INTO MARKET ST RANK DROP OFF AT MARKET RAN	IK, LEFT INTO	EFT INTO R614, LEFT INTO R33 INTO OLD GREYTOWN RD, INTO D LONG MARKET ST, LEFT INTO RETIEF ST, RIGHT INTO BERG ST RANK NO 5 INTO EAST ST, INTO CHURCH ST, INTO GREYTOWN RD,
12.2	2100M921004R1	0049475 - SWAYIMANE TO DURBAN VIA HAMMERSDALE	AND PINET	DWN.
	APPROVED TAX AT M13 TAKE PI APPROVED TAX INTO N3, LEFT II RD RANK. INBOUND FROM 103, LEFT INTO	I RANK AT HAMMERSDALE DROP OFF PASSENGERS, N NETOWN / WESTMEAD OFF RAMP, LEFT INTO OLD MAII I RANK AT PINETOWN. DROP OFF ONLY NO PICKING U NTO M4, RIGHT INTO MARKET RD, RIGHT INTO UNIVER: I: LANCERS RD RANK DURBAN, LEFT INTO WARWICK A NAGEL DAM RD, RIGHT INTO P423 TO APPROVED TAXI	IO PICKING U N RD, RIGHT P AT PINETO SITY AVE, RIG VE, LEFT ON	ITO NAGEL DAM RD (MR1-3), RIGHT INTO R 103 INTO KELLY RD TO IP AT HAMMERSDALE. RETURN TO R 103 RIGHT ONTO N3, LEFT INTO MODDIE ST, RIGHT INTO HILL ST, LEFT INTO LINK RD TO WN, INTO CHAPEL ST, RIGHT INTO CROMPTON ST, LEFT INTO M13, 3HT INTO LANCERS RD TO APPROVED RANK IN DURBAN, LANCERS TO N3 NORTHBOUND, TAKE CATO RIDGE OFF RAMP, RIGHT INTO R AYIMANE. DROP OFF ON ROADS D1017, D457, D 1019 AND D1013 IN
	SWAYIMANE PE	NBOUND ROUTE:		
		S RD RANK DURBAN, LEFT INTO WARWICK AVE INTO N 9 R614 RIGHT INTO WINDYHILL RD LEFT INTO D599 TO /		ND, TAKE OFF RAMP AT GREYTOWN RD PIETERMARITZBURG INTO AXI RANK AT SWAYIMANE.
12.3	2100M921006S1	0049477 - WARTBURG TO GREYTOWN.		
		DM: APPROVED TAXI RANK IN WARTBURG INTO MILL RI 9, RIGHT ONTO SERGEANT ST, TO APPROVED TAXI RAM		O R614, RIGHT INTO NOODSBURG RD, LEFT INTO KHAMANZI RD, OWN.
		I: APPROVED TAXI RANK IN GREYTOWN, INTO SERGEA . RD TO APPROVED TAXI RANK IN WARTBURG.	NT ST INTO F	R 33 INTO KHAMANZI RD, INTO NOODSBURG RD, INTO D681, INTO
12.4	2202L32100H310	0049474 - SWAYIMANE TO PIETERMARITZBURG.		
		UTE: FROM APPROVED TAXI RANK AT SWAYIMANE INT RIGHT INTO RETIEF ST, RIGHT INTO BERG ST TO CHUI		INTO R614, LEFT INTO R33 INTO GREYTOWN RD, INTO CHURCH (NO.5.
		E: FROM CHURCH ST RANK NO 5 INTO EAST ST, INTO (I RANK AT SWAYIMANE.	CHURCH ST,	INTO GREYTOWN RD, INTO R33 RIGHT INTO R614 INTO P423 TO
12.5	2100M92100H31	0049478 - WARTBURG TO NEW HANOVER		
	OUTBOUND RO LEFT TO APPRO	UTE: FROM APPROVED TAXI RANK AT WARTBURG INTO IVED TAXI RANK AT NEW HANOVER.) MILL RD, LE	FT INTO R 614, RIGHT INTO SCHROEDER'S RD, LEFT INTO R 33
	INBOUND ROUT RANK AT WART		O R 33 INTO	SCHROEDER RD INTO R 614, INTO MILL RD TO APPROVED TAXI
12.6	2100M92100H31	0049476 - WARTBURG TO DALTON.		
		ED TAXI RANK IN WARTBURG INTO MILL RD, RIGHT INTO I RANK AT DALTON.	O R 614, LEF	I INTO D681 INTO NOODSBURG RD LEFT INTO DALTON TO
	INBOUND ROUT	E.		
	FROM APPROVI	ED TAXI RANK AT DALTON, INTO NOODSBURG RD INTO	D681INTO R	614 INTO MILL RD TO APPROVED TAXI RANK AT WARTBURG.

		transport Department: Transport Province of KwaZulu-Natal		GAZETTE LGKZNG20-2024-AUG REGION: ALL
1)	Application Nun	nber: APP0180920	2)	Gazette Number: LGKZNG20-2024-AUG
3)	Applicant: MI SI ID NO. 79032057 Association: ES		4)	Applicant Address: P.O BOX 1129 ESTCOURT 3310
5)	Existing Licence ID NO. 83031213	e Holder: B MBHELE 340087	6)	Existing Licence Holder Address: P.O BOX 793 ESTCOURT 3310
7)	Type of applicat	ion: NORMAL TRANSFER	8)	Operating Licence Number: LGKZN0303002092
9)	Vehicle Type: M	INIBUS	10)	1 X 15 (SEATED) + 0 (STANDING)
11)	Region: UTHUK	ELA		
12.1	PASSENGERS E	N ROUTE.	NT WITH	N THE PROVINCE KZN ONLY. NO PICKING OR SETTING DOWN OF
12.2	FROM APPROVE ALEXANDRA ST RESTRICTION N ALTERNATIVE R FROM APPROVE APPROVED TAX SETTING DOWN 1. BACON FACTI 2. NARROWTEX 3. MASONITE IN 4. MASONITE IN 5. MOSAIC INTO	REET TO APPROVED TAXI RANK IN ALEXANDRA STREET / UMBER 5, PICKING UP AND SETTING DOWN ENROUTE). OUTE. 50 TAXI RANK IN FRERE, TURN RIGHT INTO R103, INTO LC I RANK IN ALEXANDRA STREET AND RETURN ALONG FOF AND PICKING UP PASSENGERS. DRY ROAD R103 INTO CONNOR STREET INTO ALEXANDR/ INTO LOSKOP ROAD. TO BANK ROAD. BANK ROAD.	ND RETU RNE STR WARD RO	
12.3	2202EN2202EN00050182 - DUTCH GOODHOME - ESTCOURT FROM APPROVED TAXI RANK IN D1246, DUTCH GOODHOME TURN RIGHT TO P29 LOADING TOWARDS ESCOURT PASS UMTSHEZI HIGH SCHOOL, PROCEED ALONG P29 OFFLOADING, PASS SHAYAMOYA, NEWLANDS, LOCKSLOY, WEMBEZI TOWNSHIP ALONG P29 INTO MARTIN ROAD, HELLET ROAD, RICHMOND ROAD, CONNOR STREET, TURN LEFT TO ALEXANDRA STREET INTO TAXI RANK OFFLOAD AND LOAD AND RETURN ALONG FORWARD ROUTE IN REVERSE. ALTERNATIVE ROUTE FROM P29 INTO HARRY MILLER ROAD, ALBERT STREET, INTO PHILLIP STREET AND ALONG ALEXANDRA STREET, INTO TAXI RANK.			
12.4		0050198 - HLATHIKHULU TO ESCOURT		
	FROM APPROVE POLICE STATIOI ROAD, RICHMOI IN REVERSE. OR FROM APPROVE	ED TAXI RANK IN HLATHIKHULU INTO C1326, INTO P391, AI N, TURN TO P29 LOADING ALONG THE ROUTE UP DUTCH ND ROAD, CONNOR STREET, TURN LET INTO ALEXANDRA	GOODHO STREET	240, PROCEED ALONG P28-9 VIA NHLALAKAHLE NTABAMHLOPHE ME, OFFLOADING ONLY ALONG P29 INTO MARTIN ROAD, HELLET INTO TAXI RANK ESCOURT AND RETURN ALONG FORWARD ROUTE ROAD, INTO ALBERT STREET INTO HARDING STREET, INTO
	FROM APPROVE ALONG ALEXAN OR	DRA STREET INTO TAXI RANK ESCOURT AND RETURN.		MILLER ROAD, SUBWAY ROAD, ALBERT STREET, PHILLIP STREET,
				DLAMINI, KWANDABA, JOIN P29, PROCEED TO HARRY MILLER ET, INTO TAXI RANK ESCOURT. OFFLOADING, LOADING AND
	SETTING DOWN	AND PICKING UP PASSENGERS:		
	2. NARROWTEX 3. MASONITE IN	DRY ROAD R103 INTO CONNOR STREET INTO ALEXANDR/ INTO LOSKOP ROAD; TO BROOMCLIFFE ROAD; TO BANK ROAD; AND BANK ROAD.	A STREET	INTO TAXI RANK.
12.5	FROM APPROVE SCHOOL, INTO HELLET ROAD, I	P29, NTABAMHLOPHE ROAD, OFFLOADING ONLY PASS SH	IAYAMOY	., A 1416, LOADING AND OFFLOADING INTO EMTSHEZI HIGH A, NEWLANDS, LOCKSLOY, WEMBEZI INTO A MARTIN ROAD, IDRA STREET INTO THE TAXI RANK, OFFLOADING AND LOADING
		HARRY MILLER ROAD, SUBWAY ROAD, ALBERT STREET	ALONG AL	EXANDRA STREET, INTO THE TAXI RANK, OFFLOADING, LOADING
12.6	FROM MHUBHEI AND TURN RIGH TURN LEFT INTO FROM MHUBHEI	IT INTO P29 NTABAMHLOPHE ROAD, OFFLOADING, INTO N D ALEXANDRA STREET INTO TAXI RANK AND RETURN ALC NI ALONG P17, DALTON, LOADING AND OFFLOADING ALOI	IARTIN R NG THE I NG THE W	WAY. PASS GREYSTONE, HILTON FARM, WEMBEZI OFFLOADING DAD, HELLET ROAD, RICHMOND ROAD, CONNOR STREET, AND FORWARD ROUTE IN REVERSE. (AY, PASS GREYSTONE, BLUE HAZE, INTO P29 NTABAMHLOPHE O ALEXANDRA STREET, INTO TAXI RANK, OFFLOADING, LOADING
	STREET, INTO T	HE TAXI RANK AND RETURN.		BERT STREET, LEFT INTO PHILLIP STREET, INTO ALEXANDRA
	FROM P29. INTO AND RETURN.	HARY MILLER ROAD, INTO SUBWAY ROAD,INTO ALBERT	STREET	INTO PHILLIPS STREET INTO ALEXANDRA STREET INTO TAXI RANK

		transport		GAZETTE
02		Department:		LGKZNG20-2024-AUG
	NAL.	Transport		
100	ANTIALINE SALIFE	Province of KwaZulu-Nata	l	REGION: ALL
12.7	2202EN2202EN0	0050197 - GCINUSIZI TO ESCOURT		
	SCHOOL, PROC		N RIGHT INTO P29, LOADING AND OFFLOADING ' INTO HELLET ROAD, INTO CONNOR STREET, LE RSE.	
	ALTERNATIVE R	OUTE.		
		INTO HARRY MILLER ROAD, RIGHT IN ANK AND RETURN ALONG FORWARD		T, LEFT INTO PHILLIP STREET INTO ALEXANDRA
	SETTING DOWN	AND PICKING UP PASSENGERS:		
	2. NARROWTEX	INTO LOSKOP ROAD; TO BROOMCLIFFE ROAD;	ET INTO ALEXANDRA STREET INTO TAXI RANK.	
12.8	2202EN2202EN0	0050201 - ESCOURT HOSTEL TO ESC	JURT	
	DRUMMOND RO		ET, RIGHT INTO HARDING STREET, LEFT INTO AL R103, LEFT INTO KEMPS ROAD AND PROCEED T	BERT STREET, INTO EXTENSION ROAD, INTO TO THE HOSTEL TAXI RANK AND RETURN ALONG
12.9	FROM APPROVE		RT R17, INTO AND ALONG R103, INTO LORNE STRE ALONG FORWARD ROUTE IN REVERSE.	ET, INTO HARDING STREET, INTO ALEXANDRA
12.10	FROM APPROVE NTABAMHLOPH	E ROAD, OFFLOADING ONLY, PASS SI	NI '379 LOADING AND OFFLOADING INTO EMTSHEZ HAYAMOYA, NEWLANDS, LOCKSLOY AND WEMB O ALEXANDRA STREET INTO TAXI RANK AND RE	EZI, INTO MARTIN ROAD, HELLET ROAD,
		HARRY MILLER ROAD, SUBWAY ROA OADING AND RETURN.	D, ALBERT STREET, PHILLIP STREET, ALONG AL	EXANDRA STREET INTO TAXI RANK
		HARRY MILLER ROAD, SUBWAY ROA OADING AND RETURN.	D, ALBERT STREET, PHILLIP STREET, ALONG AL	EXANDRA STREET INTO TAXI RANK
12.11	FROM APPROVE WAY. UP TO WE		ON AND TURN LEFT INTO P29 NTABAMHLOPHE R MARTIN ROAD, HELLET ROAD, RICHMOND ROAD ORWARD ROUTE IN REVERSE.	
12.12	FROM APPROVE		NI AND ALONG R103, INTO DRUMMOND ROAD, LEF A STREET TAXI RANK AND RETURN ALONG THE	
12.13	2202EN2202EN0	0050196 - ESTCOURT - WEENEN		
	INTO R103 TURN	RIGHT INTO R74 (WEENEN), ENTER	RA STREET TO HARDING STREET, RIGHT INTO A WEENEN INTO ADRIES PRETORIOUS STREET, IN NG FORWARD ROUTE ON REVERSE.	ALBERT STREET, INTO DRUMMOND STREET, ITO BELL STREET, JOIN VALLEY STREET, ENTER
12.14	2202EN2202EN0	0050205 - MDWEBU TO ESCOURT		
	LOCHSLOY, WE	ED TAXI RANK IN NDWEBU INTO AND A MBEZI, INTO MARTIN ROAD, HELLET F LONG THE FORWARD IN REVERSE.	ALONG D1382, LEFT INTO P29, PASS EMTSHEZI H ROAD, RICHMOND ROAD, CONNOR STREET, LEF	HIGH SCHOOL, SHAYAMOYA, NEWLANDS, T INTO ALEXANDRA STREET, INTO TAXI RANK
12.15	2202EN2202EN0	0050206 - PHAPHAKHULU TO ESCOUR	RT	
	LOADING AND C	FFLOADING AND TURN RIGHT INTO F	D SAGITTARIUS AVENUE, PHAPHAKHULU INTO R 174, INTO R103, INTO LORNE STREET, INTO HARI ING, LOADING AND RETURN ALONG THE FORW/	74, WEENEN ROAD AND LEFT TO ESIGODLWENI, DING STREET AND TURN RIGHT INTO ARD ROUTE IN REVERSE.
12.16	2202EN2202EN0	0050207 - SHAYAMOYA TO ESCOURT		
	LOADING AND C	FFLOADING, PASS SHAYAMOYA, NE	WLANDS, LOCHSLOY, WEMBEZI, OFFLOADING O ROAD, CONNOR STREET, INTO ALEXANDRA ST	
	ALTERNATIVE R	OUTE		
		HARRY MILLER ROAD, SUBWAY ROA THE FORWARD ROUTE IN REVERSE	D, ALBERT STREET, ALONG ALEXANDRA STREE	T INTO THE TAXI RANK AND
	SETTING DOWN	AND PICKING UP PASSENGERS:		
	STREET INTO 1 2.NARROWTEX	INTO LOSKOP ROAD. O BROOMCLIFFE ROAD. O BANK ROAD.	ET INTO ALEXANDRA	

		transport Department: Transport Province of KwaZulu-Nata	I	GAZETTE LGKZNG20-2024-AUG REGION: ALL
12.17	2202EN2202EN0	0050210 - SOBABILI TO ESCOURT		
	EMTSHEZI HIGH	SCHOOL, SHAYAMOYA, NEWLANDS,	ALONG D1241, LEFT INTO P29 NTABAMHLOPHE I LOCHSLOY, WEMBEZI INTO MARTIN ROAD, HELL IFT INTO ALEXANDRA STREET INTO THE TAXI RA	
	ALTRERANTIVE	ROUTE		
	FROM P29 INTO RETURN.	HARRY MILLER ROAD, SUBWAY ROA	D, ALBERT STREET, PHILLIP STREET ALONG ALE	EXANDRA STREET INTO THE TAXI RANK AND
	SETTING DOWN	AND PICKING UP PASSENGERS:		
	STREET INTO 1 2.NARROWTEX	NTO LOSKOP ROAD. O BROOMCLIFFE ROAD. O BANK ROAD.	ET INTO ALEXANDRA	
12.18	2202EK2202EN0	0050211 - WEMBEZI TO ESCOURT		
	Q. DEPO, FIVE R OFFLOADING TU STREET INTO TA	OOM, NKWEZELA, TURN LEFT TO LOO JRN RIGHT INTO P29 NTABAMHLOPHE AXI RANK, OFFLOADING AND LOADING	CKSLOY, NEWLANDS, LOADING AND OFFLOADIN	INOR STREET AND TURN LEFT INTO ALEXANDRA
	ALTERNATIVE R	OUTE		
			ER ROAD, SUBWAY ROAD, ALBERT STREET, PHI LOADING AND RETURN THE FORWARD ROUTE I	
	SETTING DOWN	AND PICKING UP PASSENGERS:		
	2. NARROWTEX	INTO LOSKOP ROAD. TO BROOMCLIFFE ROAD. TO BANK ROAD.	ET INTO ALEXANDRA STREET INTO TAXI RANK.	
12.19	FROM APPROVE STREET, LEFT IN ROAD, PROCEEN REVERSE ROUT ALTERNATIVE B	NTO ALBERT STREET DROP/PICK ALO D STRAIGHT THEN RIGHT UNNAMED I ES TO ESTCOURT TAXI RANK. ACKWARD ROUTE:	NG LEFT LORNE STREET CROSSING THE BRIDG ROAD TO KHWEZI DROPPING OFF PASSENGERS	EET CROSSING ROBOTS TURN RIGHT PATERSON IE DROP/PICK PROCEED, TURN LEFT KEMPS AND PICKING UP PASSENGERS ALONG ROAD IN ROSSING THE BRIDGE BECOMES LORNE STREET
	STRAIGHT TILL		ET RIGHT PHILIP STREET THEN RIGHT INTO API	

		transport Department: Transport Province of KwaZulu-Natal			GAZETTE LGKZNG20-2024-AUG REGION: ALL
1)	Application Nun	iber: APP0180466	2)	Gazette Number	: LGKZNG20-2024-AUG
3)	Applicant: MS M ID NO. 93111164 Association: HL		4) ASS.	Applicant Addre PO BOX 90 HLUHLUWE 3960	ss:
5)	Existing Licence ID NO. NOT APP	• Holder: NOT APPLICABLE LICABLE	6)	Existing Licence NOT APPLICABL	e Holder Address: E
7)		ion: NEW OPERATING LICENCE	8)		ce Number: NOTAVAILABLE
9)	Vehicle Type: M		10)	1 X 14 (SEATED)) + 0 (STANDING)
11)	Region: UMKHA				
12.1	2207TM21007X1	0146456 - HLUHLUWE TAXI RANK TO HLABIS	Α.		
	AND TURN RIGH	T ONTO P475 ROAD PASS ZIEUNDENI SCHO	OL NGOODINI AREA, E ASS SOKESIMBONE ST	ZIBAYENI TRIBAL, PA	SS N2 ROAD PASS TREE LODGE KWASIMOLO SS KWESAMATHONGA, KWATEBA AND TURN IVER AND INZIMANENI RIVER PROCEED PASS
12.2		146457 - HLUHLUWE TAXI RANK TO NONGON			
	ZIFUNDENI NGO		STORE, EVUKANE ARE	EA CROSS IWELA RIV	ODGE TURN RIGHT ONTO P475 ROAD PASS ER AND PROCEED TURN RIGHT ONTO R618 TO THE SAME ROUTE.
12.3	2207TM2207TM0	0146454 - NHLWATHI TO HLUHLUWE TAXI RA	NK.		
	AND PASS ZIFU		ANWINI ONTO R22 RO/	AD PASS SIMOLO ARE	P475 PASS ZIBAYENI TRIBAL, NGODINI AREA EA TREE LODGE UMZINENE RIVER AND CROSS
12.4	2207TM2207TM0	0146462 - MNQOBOKAZI TO HLUHLUWE TAX	IRANK		
					ASA TRIBAL, PROCEED AND PASS ISIBHIAYI
12.5	,	S FARM, FALSE BAY TO HLUHLUWE TOWN A 0146463 - NOMPONDO TO HLUHLUWE TAXI F		SAME ROUTE.	
12.5	FROM NOMPON	DO STORE ONTO D856 PASS NCEMANE TUR DO STORE ONTO D856 PASS NCEMANE TUR D CROSS UM ZINENE RIVER PASS TREE LOD	N ONTO R22 ROAD PR		
12.6	KZNNRCBC601N	S114874 - HLUHLUWE TO MAKHOWE			
	RIGHT INTO P47 ZINTAMBENE SC	/E TAXI RANK TURN RIGHT INTO R22 ROAD F 0 PAS ECHIBINI CHURCH, PASS HLUHLUWE I HOOL, THE ROAD IS LIKE A CIRCLE UNTIL Y 1E TO HLUHLUWE TAXI RANK.	PRIMARY SCHOOL PIC	K AND DROP, TURN F	
12.7		S114905 - HLUHLUWE TO NIBELA			
12.8	RIGHT AND PRO TURN RIGHT INT		UMZINENE RIVER GO	STRAIGHT PICK AND	HE CIRCLE PASS BUILD IT SHOP THEN TURN DROP PASS KASI FARM, PASS BHICAYI RIVER, E ROUTE.
12.0	FROM HLUHLUW TURN RIGHT ON SCHOOL, PASS	/E TAXI RANK TURN LEFT INTO MAIN ROAD A	VGERS PASS ECHIBINI	CHURCH PROCEED	PASS UMZINENE RIVER, HLUHLUWE PRIMARY
12.9		S114967 - HLUHLUWE TO KWAMTHOLE			
	INTO PASS MAC P451 ROAD PICK		AND DROP PASSENG	ERS, PROCEED TO N	NSS N2ROAD PASS TREE LODGE, TURN LEFT GODINI, EZIBAYENI TRIBAL TURN LEFT INTO SIYA SCHOOL TO EMPANZAKAZI AREA PICK
12.10		S114998 - HLUHLUWE TO EMPANZAKAZI			
	FROM HLUHLUW RIGHT INTO P74 TRIBAL TURN LE	/E TAXI RANK PICK UP PASSENGERS TURN I 5 ROAD PASS MACABUXELA RIVER, EZIFUNI	DENI SCHOOL, PICK UI SSENGERS PASS KWA	P AND DROP PASSEN LANGA STORE, PASS	VI, CROSS N2 ROAD, PASS TREE LODGE, TURN GERS, PROCEED TO NGODINI, EZIBAYENI S OPHINDISWENI AREA, MANSIYA SCHOOL TO
12.11	KZNNRCBC601N	S115029 - HLUHLUWE TO KWAJOBE			
	ROAD, KWAKAA PICK AND DROP	S FARM ISIBHAYI RIVER, PASS MDUKU TRIBA	AL, MNQOBOKAZI TRIB	AL, CROSS LOWER M	ON TURN RIGHT ON TO R22 PASS FALSE BAY IKHUZE RIVER, TURN LEFT ON TO DG20 ROAD IND DROP PASSENGERS AND RETURN WITH
12.12		S115060 - HLUHLUWE TO NKUNDUSI			
	AZULU LODGE C MAKE A U-TURN	/E TAXI RANK PICK UP PASSENGERS TURN I ROSS HLUHLUWE RIVER PROCEED TO EQA ON TO P495 ROAD, TURN LEFT ONTO N2 RC ND TURN INTO P27 ROAD PASS UMZINENE F	KWINI SCHOOL ONTO DAD, TURN LEFT INTO	D1922 ROAD PICK AN D1 23 ROAD PASS KW	AMSHENGU FARM PICK AND DROP

		transport Department: Transport Province of KwaZulu-Natal		GAZETTE LGKZNG20-2024-AUG REGION: ALL
1)	Application Nur	nber: APP0180470	2)	Gazette Number: LGKZNG20-2024-AUG
3)	Applicant: M MM ID NO. 85030955 Association: HL		4)	Applicant Address: P O BOX 101 HLUHLUWE 3960
5)	Existing Licence ID NO. NOT APP	e Holder: NOT APPLICABLE PLICABLE	6)	Existing Licence Holder Address: NOT APPLICABLE
7)	Type of applicat	tion: NEW OPERATING LICENCE	8)	Operating Licence Number: NOTAVAILABLE
9)	Vehicle Type: M	INIBUS	10)	1 X 15 (SEATED) + 0 (STANDING)
11)	Region: UMKHA	NYAKUDE		
12.1	2207TM21007X1	0146456 - HLUHLUWE TAXI RANK TO HLABISA.		
	AND TURN RIGH LEFT ONTO P47 HLABISA HOSPI	IT ONTO P475 ROAD PASS ZIEUNDENI SCHOOL N 5 PASS NHLWATHI CLINIC, PROCEED AND PASS : TAL TO HLABISA TAXI RANK AND RETURN THE S,	IGOODINI AREA, EZ SOKESIMBONE ST AME ROUTE.	NGE FARM AND CROSS N2 ROAD PASS TREE LODGE KWASIMOLO ZIBAYENI TRIBAL, PASS KWESAMATHONGA, KWATEBA AND TURN ORE CROSS WELA RIVER AND INZIMANENI RIVER PROCEED PASS
12.2	FROM HLUHLUV ZIFUNDENI NGC		RM AND CROSS N RE, EVUKANE ARE	2 ROAD PASS TREE LODGE TURN RIGHT ONTO P475 ROAD PASS FA CROSS IWELA RIVER AND PROCEED TURN RIGHT ONTO R618 RANK AND RETURN TO THE SAME ROUTE.
12.3		00146454 - NHLWATHI TO HLUHLUWE TAXI RANK.		
	AND PASS ZIFU		INI ONTO R22 ROA	HONGA TURN ONTO P475 PASS ZIBAYENI TRIBAL, NGODINI AREA D PASS SIMOLO AREA TREE LODGE UMZINENE RIVER AND CROSS TURN.
12.4		0146462 - MNQOBOKAZI TO HLUHLUWE TAXI RAI		
	FROM MNQOBO	KAZI INTO R22 ROAD PASS KWAGIBA SCHOOL, E	MADOLWENI KWA	MDUKU AREA, MAKHASA TRIBAL, PROCEED AND PASS ISIBHIAYI
12.5		IS FARM, FALSE BAY TO HLUHLUWE TOWN AND I 10146463 - NOMPONDO TO HLUHLUWE TAXI RANK		AME ROUTE.
12.5	FROM NOMPON	DO STORE ONTO D856 PASS NCEMANE TURN OF	NTO R22 ROAD PRO	DCEED AND PASS MAZINYWENI, KWABHEJANE, MGANWINI, DAD MKONGE FARM TO HLUHLUWE AND RETURN TO THE SAME
12.6	KZNNRCBC601N	IS114874 - HLUHLUWE TO MAKHOWE		
	RIGHT INTO P47 ZINTAMBENE SO	O PAS ECHIBINI CHURCH, PASS HLUHLUWE PRIN	ARY SCHOOL PIC	CROSS N2 PASS THREE LODGE, PASS MZINENE RIVER, TURN K AND DROP, TURN RIGHT INTO D1917 GO STRAIGHT PASS TURN LEFT INTO MAKHOWE PICK AND DROP AND RETURN USING
12.7	KZNNRCBC601N	IS114905 - HLUHLUWE TO NIBELA		
	RIGHT AND PRO		ZINENE RIVER GO	22 TURN LEFT ON THE CIRCLE PASS BUILD IT SHOP THEN TURN STRAIGHT PICK AND DROP PASS KASI FARM, PASS BHICAYI RIVER, JRN USING THE SAME ROUTE.
12.8	KZNNRCBC601N	IS114936 - HLUHLUWE TO GABADELA		
	TURN RIGHT ON SCHOOL, PASS	TOP 470 ROAD PICK UP AND DROP PASSENGE	RS PASS ECHIBINI	R22 PASS MKONGE FARM CROSS N2 ROAD, TREE LODGE AND CHURCH PROCEED PASS UMZINENE RIVER, HLUHLUWE PRIMARY D TO GABADELA PRIMARY SCHOOL AND RETURN TO THE SAME
12.9	KZNNRCBC601N	IS114967 - HLUHLUWE TO KWAMTHOLE		
	INTO PASS MAC P451 ROAD PICK	ABUZELA RIVER, EZIFUNDENI SCHOOL PICK AND	D DROP PASSENGE	MKONGE FARM, CROSS N2ROAD PASS TREE LODGE, TURN LEFT ERS, PROCEED TO NGODINI, EZIBAYENI TRIBAL TURN LEFT INTO DISWENI AREA, MANSIYA SCHOOL TO EMPANZAKAZI AREA PICK
12.10		IS114998 - HLUHLUWE TO EMPANZAKAZI		
	FROM HLUHLUV RIGHT INTO P74 TRIBAL TURN LE	VE TAXI RANK PICK UP PASSENGERS TURN RIGH 5 ROAD PASS MACABUXELA RIVER, EZIFUNDENI	I SCHOOL, PICK UP NGERS PASS KWAI	PASS MKONGE FARM, CROSS N2 ROAD, PASS TREE LODGE, TURN AND DROP PASSENGERS, PROCEED TO NGODINI, EZIBAYENI LANGA STORE, PASS OPHINDISWENI AREA, MANSIYA SCHOOL TO E ROUTE.
12.11	KZNNRCBC601N	IS115029 - HLUHLUWE TO KWAJOBE		
	ROAD, KWAKAA PICK AND DROF	S FARM ISIBHAYI RIVER, PASS MDUKU TRIBAL, M	INQOBOKAZI TRIB/	ASS RAILWAY STATION TURN RIGHT ON TO R22 PASS FALSE BAY AL, CROSS LOWER MKHUZE RIVER, TURN LEFT ON TO DG20 ROAD OBE AREA PICK UP AND DROP PASSENGERS AND RETURN WITH
12.12	KZNNRCBC601N	IS115060 - HLUHLUWE TO NKUNDUSI		
	AZULU LODGE (MAKE A U-TURN	CROSS HLUHLUWE RIVER PROCEED TO EQAKWI	NI SCHOOL ONTO I TURN LEFT INTO I	ND TURN RIGHT ONTO P27 PASS BONAMANZI LODGE, PASS DUM D1922 ROAD PICK AND DROP PASSENGERS TO NKUNDUSI AND D1 23 ROAD PASS KWAMSHENGU FARM PICK AND DROP

	transport Department: Transport Province of KwaZulu-Natal		GAZETTE LGKZNG20-2024-AUG REGION: ALL
1)	Application Number: APP0180554	2)	Gazette Number: LGKZNG20-2024-AUG
3)	Applicant: AP SHABANGO ID NO. 8902106240087 Association: HLUHLUWE L.AND L.DIST. TAXI OWNERS ASS.	4)	Applicant Address: P O BOX 5300 HLUHLUWE 3960
5)	Existing Licence Holder: NOT APPLICABLE ID NO. NOT APPLICABLE	6)	Existing Licence Holder Address: NOT APPLICABLE
7)	Type of application: NEW OPERATING LICENCE	8)	Operating Licence Number: NOTAVAILABLE
9)	Vehicle Type: MINIBUS	0) 10)	1 X 15 (SEATED) + 0 (STANDING)
11)	Region: UMKHANYAKUDE	,	
12.1	2207TM21007X10146456 - HLUHLUWE TAXI RANK TO HLABISA.		
	FROM HLUHLUWE TAXI RANK TURN RIGHT TO PROCEED TO R22 RG AND TURN RIGHT ONTO P475 ROAD PASS ZIEUNDENI SCHOOL NGG LEFT ONTO P475 PASS NHLWATHI CLINIC, PROCEED AND PASS SO HLABISA HOSPITAL TO HLABISA TAXI RANK AND RETURN THE SAM	DODINI AREA, EZ KESIMBONE ST E ROUTE.	ZIBAYENI TRIBAL, PASS KWESAMATHONGA, KWATEBA AND TURN
12.2	2207TM22076I10146457 - HLUHLUWE TAXI RANK TO NONGOMA TAX FROM HLUHLUWE TURN RIGHT TO R22 ROAD PASS MKONGE FARM ZIFUNDENI NGODINI AREA ZIBAYENI TRIBAL, MTHWADLANA STORE ROAD PASS MVULAZI AREA, BHEKUMTHETHWA, IMONA RIVER TO N	I AND CROSS N , EVUKANE ARE	A CROSS IWELA RIVER AND PROCEED TURN RIGHT ONTO R618
12.3	2207TM2207TM00146454 - NHLWATHI TO HLUHLUWE TAXI RANK.		
	FROM NHLWATHI CLINIC P451 ROAD PASS TEBHA, MATSHAMHLOPI AND PASS ZIFUNDENI MACABUZELA AND TURN LEFT AT NGANWINI N2 ROAD PROCEED AND PASS MKONGE FARM TO HLUHLUWE TAX	ONTO R22 ROA	D PASS SIMOLO AREA TREE LODGE UMZINENE RIVER AND CROSS
12.4	2207TM2207TM00146462 - MNQOBOKAZI TO HLUHLUWE TAXI RANK		
	FROM MNQOBOKAZI INTO R22 ROAD PASS KWAGIBA SCHOOL, EMA RIVER, KWAKAAS FARM, FALSE BAY TO HLUHLUWE TOWN AND RE'		MDUKU AREA, MAKHASA TRIBAL, PROCEED AND PASS ISIBHIAYI
12.5	2207TM2207TM00146463 - NOMPONDO TO HLUHLUWE TAXI RANK.	TORN TO THE 3.	RIVE NOUTE.
	FROM NOMPONDO STORE ONTO D856 PASS NCEMANE TURN ONTO KWASIMOLO AND CROSS UM ZINENE RIVER PASS TREE LODGE AN ROUTE.		
12.6	KZNNRCBC601NS114874 - HLUHLUWE TO MAKHOWE		
	FROM HLUHLUWE TAXI RANK TURN RIGHT INTO R22 ROAD PASS M RIGHT INTO P470 PAS ECHIBINI CHURCH, PASS HLUHLUWE PRIMAR ZINTAMBENE SCHOOL, THE ROAD IS LIKE A CIRCLE UNTIL YOU JOI THE SAME ROUTE TO HLUHLUWE TAXI RANK.	RY SCHOOL PIC	K AND DROP, TURN RIGHT INTO D1917 GO STRAIGHT PASS
12.7	KZNNRCBC601NS114905 - HLUHLUWE TO NIBELA		
	FROM HLUHLUWE TAXI RANK TURN LEFT INTO MAIN ROAD AND TU RIGHT AND PROCEED WITH R22, PASS RAILWAY LINE, PASS UMZIN TURN RIGHT INTO D675 PASS MDUKU CLINIC STRAIGHT PICK AND I	ENE RIVER GO	STRAIGHT PICK AND DROP PASS KASI FARM, PASS BHICAYI RIVER,
12.8	KZNNRCBC601NS114936 - HLUHLUWE TO GABADELA		
	FROM HLUHLUWE TAXI RANK TURN LEFT INTO MAIN ROAD AND TU TURN RIGHT ON TOP 470 ROAD PICK UP AND DROP PASSENGERS SCHOOL, PASS EMAKHOWE CLINIC EMAKHOWE STORE, PICK AND ROUTE TO HLUHLUWE TAXI RANK.	PASS ECHIBINI	CHURCH PROCEED PASS UMZINENE RIVER, HLUHLUWE PRIMARY
12.9	KZNNRCBC601NS114967 - HLUHLUWE TO KWAMTHOLE		
	FROM HLUHLUWE TAXI RANK PICK UP PASSENGERS TURN RIGHT I INTO PASS MACABUZELA RIVER, EZIFUNDENI SCHOOL PICK AND D P451 ROAD PICK AND DROP PASSENGERS PASS KWALANGA STOR AND DROP PASSENGERS AND RETURN THE SAME ROUTE.	ROP PASSENGE	ERS, PROCEED TO NGODINI, EZIBAYENI TRIBAL TURN LEFT INTO
12.10			
	FROM HLUHLUWE TAXI RANK PICK UP PASSENGERS TURN RIGHT I RIGHT INTO P745 ROAD PASS MACABUXELA RIVER, EZIFUNDENI SC TRIBAL TURN LEFT INTO P451 ROAD PICK UP AND DROP PASSENG EMPANZAKAZI AREA PICK AND DROP PASSENGERS AND RETURN N	CHOOL, PICK UF ERS PASS KWAI	AND DROP PASSENGERS, PROCEED TO NGODINI, EZIBAYENI LANGA STORE, PASS OPHINDISWENI AREA, MANSIYA SCHOOL TO
12.11	KZNNRCBC601NS115029 - HLUHLUWE TO KWAJOBE		
	FROM HLUHLUWE TAXI RANK PICK UP PASSENGERS TURN LEFT IN ROAD, KWAKAAS FARM ISIBHAYI RIVER, PASS MDUKU TRIBAL, MNC PICK AND DROP PASSENGERS PASS EZINESHE TRIBAL, CEZWANE THE SAME ROUTE TO HLUHLUWE TAXI RANK.	OBOKAZI TRIB	AL, CROSS LOWER MKHUZE RIVER, TURN LEFT ON TO DG20 ROAD
12.12	KZNNRCBC601NS115060 - HLUHLUWE TO NKUNDUSI		
	FROM HLUHLUWE TAXI RANK PICK UP PASSENGERS TURN LEFT IN AZULU LODGE CROSS HLUHLUWE RIVER PROCEED TO EQAKWINI 3 MAKE A U-TURN ON TO P495 ROAD, TURN LEFT ONTO N2 ROAD, TU	SCHOOL ONTO I	

		transport Department: Transport Province of KwaZulu-Natal		GAZETTE LGKZNG20-2024-AUG REGION: ALL
1)	Application Nun	nber: APP0180556	2)	Gazette Number: LGKZNG20-2024-AUG
3)	Applicant: AP S ID NO. 89021062 Association: HL		4)	Applicant Address: P O BOX 5300 HLUHLUWE 3960
5)	Existing Licence ID NO. NOT APF	B Holder: NOT APPLICABLE LICABLE	6)	Existing Licence Holder Address: NOT APPLICABLE
7)	Type of applicat	ion: NEW OPERATING LICENCE	8)	Operating Licence Number: NOTAVAILABLE
9)	Vehicle Type: M	INIBUS	10)	1 X 15 (SEATED) + 0 (STANDING)
11)	Region: UMKHA	NYAKUDE		
12.1	2207TM21007X1	0146456 - HLUHLUWE TAXI RANK TO HLABISA.		
	AND TURN RIGH LEFT ONTO P47 HLABISA HOSPI	IT ONTO P475 ROAD PASS ZIEUNDENI SCHOOL NG 5 PASS NHLWATHI CLINIC, PROCEED AND PASS SO TAL TO HLABISA TAXI RANK AND RETURN THE SAM	OODINI AREA, EZ OKESIMBONE STO ME ROUTE.	NGE FARM AND CROSS N2 ROAD PASS TREE LODGE KWASIMOLO IBAYENI TRIBAL, PASS KWESAMATHONGA, KWATEBA AND TURN DRE CROSS WELA RIVER AND INZIMANENI RIVER PROCEED PASS
12.2	FROM HLUHLUV ZIFUNDENI NGC		M AND CROSS N2 E, EVUKANE ARE	2 ROAD PASS TREE LODGE TURN RIGHT ONTO P475 ROAD PASS A CROSS IWELA RIVER AND PROCEED TURN RIGHT ONTO R618 RANK AND RETURN TO THE SAME ROUTE.
12.3	2207TM2207TM0	0146454 - NHLWATHI TO HLUHLUWE TAXI RANK.		
	AND PASS ZIFUI	HI CLINIC P451 ROAD PASS TEBHA, MATSHAMHLOF NDENI MACABUZELA AND TURN LEFT AT NGANWIN EED AND PASS MKONGE FARM TO HLUHLUWE TA	I ONTO R22 ROA	HONGA TURN ONTO P475 PASS ZIBAYENI TRIBAL, NGODINI AREA D PASS SIMOLO AREA TREE LODGE UMZINENE RIVER AND CROSS TURN.
12.4	2207TM2207TM0	0146462 - MNQOBOKAZI TO HLUHLUWE TAXI RANK	<	
	FROM MNQOBO	KAZI INTO R22 ROAD PASS KWAGIBA SCHOOL, EN	IADOLWENI KWAI	MDUKU AREA, MAKHASA TRIBAL, PROCEED AND PASS ISIBHIAYI
12.5		S FARM, FALSE BAY TO HLUHLUWE TOWN AND RE 0146463 - NOMPONDO TO HLUHLUWE TAXI RANK.	ETURN TO THE S	AME ROUTE.
12.5	FROM NOMPON	DO STORE ONTO D856 PASS NCEMANE TURN ONT		DCEED AND PASS MAZINYWENI, KWABHEJANE, MGANWINI, IAD MKONGE FARM TO HLUHLUWE AND RETURN TO THE SAME
12.6		S114874 - HLUHLUWE TO MAKHOWE		
	RIGHT INTO P47 ZINTAMBENE SC	0 PAS ECHIBINI CHURCH, PASS HLUHLUWE PRIMA	ARY SCHOOL PICI	CROSS N2 PASS THREE LODGE, PASS MZINENE RIVER, TURN < AND DROP, TURN RIGHT INTO D1917 GO STRAIGHT PASS TURN LEFT INTO MAKHOWE PICK AND DROP AND RETURN USING
12.7	KZNNRCBC601N	S114905 - HLUHLUWE TO NIBELA		
	RIGHT AND PRC	VE TAXI RANK TURN LEFT INTO MAIN ROAD AND T CEED WITH R22, PASS RAILWAY LINE, PASS UMZI O D675 PASS MDUKU CLINIC STRAIGHT PICK AND	NENE RIVER GO	22 TURN LEFT ON THE CIRCLE PASS BUILD IT SHOP THEN TURN STRAIGHT PICK AND DROP PASS KASI FARM, PASS BHICAYI RIVER, JRN USING THE SAME ROUTE.
12.8	KZNNRCBC601N	S114936 - HLUHLUWE TO GABADELA		
	TURN RIGHT ON SCHOOL, PASS	TOP 470 ROAD PICK UP AND DROP PASSENGERS	S PASS ECHIBINI	R22 PASS MKONGE FARM CROSS N2 ROAD, TREE LODGE AND CHURCH PROCEED PASS UMZINENE RIVER, HLUHLUWE PRIMARY D TO GABADELA PRIMARY SCHOOL AND RETURN TO THE SAME
12.9	KZNNRCBC601N	S114967 - HLUHLUWE TO KWAMTHOLE		
	INTO PASS MAC P451 ROAD PICK	ABUZELA RIVER, EZIFUNDENI SCHOOL PICK AND I	DROP PASSENGE	MKONGE FARM, CROSS N2ROAD PASS TREE LODGE, TURN LEFT RS, PROCEED TO NGODINI, EZIBAYENI TRIBAL TURN LEFT INTO JISWENI AREA, MANSIYA SCHOOL TO EMPANZAKAZI AREA PICK
12.10		IS114998 - HLUHLUWE TO EMPANZAKAZI		
	RIGHT INTO P74 TRIBAL TURN LE	5 ROAD PASS MACABUXELA RIVER, EZIFUNDENI S	SCHOOL, PICK UP GERS PASS KWAI	PASS MKONGE FARM, CROSS N2 ROAD, PASS TREE LODGE, TURN AND DROP PASSENGERS, PROCEED TO NGODINI, EZIBAYENI ANGA STORE, PASS OPHINDISWENI AREA, MANSIYA SCHOOL TO E ROUTE.
12.11	KZNNRCBC601N	S115029 - HLUHLUWE TO KWAJOBE		
	ROAD, KWAKAA PICK AND DROP	S FARM ISIBHAYI RIVER, PASS MDUKU TRIBAL, MN	QOBOKAZI TRIBA	ASS RAILWAY STATION TURN RIGHT ON TO R22 PASS FALSE BAY NL, CROSS LOWER MKHUZE RIVER, TURN LEFT ON TO DG20 ROAD DBE AREA PICK UP AND DROP PASSENGERS AND RETURN WITH
12.12	KZNNRCBC601N	IS115060 - HLUHLUWE TO NKUNDUSI		
	AZULU LODGE C MAKE A U-TURN		SCHOOL ONTO I	ND TURN RIGHT ONTO P27 PASS BONAMANZI LODGE, PASS DUM D1922 ROAD PICK AND DROP PASSENGERS TO NKUNDUSI AND D1 23 ROAD PASS KWAMSHENGU FARM PICK AND DROP

2	transport Department: Transport Province of KwaZulu-Natal		GAZETTE LGKZNG20-2024-AUG REGION: ALL
1)	Application Number: APP0180558	2)	Gazette Number: LGKZNG20-2024-AUG
3)	Applicant: LE MATHENJWA ID NO. 6207315663083 Association: HLUHLUWE L.AND L.DIST. TAXI OWNERS ASS.	4)	Applicant Address: PO BOX 434 HLUHLUWE 3960
5)	Existing Licence Holder: NOT APPLICABLE ID NO. NOT APPLICABLE	6)	Existing Licence Holder Address: NOT APPLICABLE
7)	Type of application: NEW OPERATING LICENCE	8)	Operating Licence Number: NOTAVAILABLE
ý 9)	Vehicle Type: MINIBUS	10)	1 X 15 (SEATED) + 0 (STANDING)
11)	Region: UMKHANYAKUDE		
12.1	2207TM21007X10146456 - HLUHLUWE TAXI RANK TO HLABISA.		
	FROM HLUHLUWE TAXI RANK TURN RIGHT TO PROCEED TO R22 ROAD AND TURN RIGHT ONTO P475 ROAD PASS ZIEUNDENI SCHOOL NGOOD LEFT ONTO P475 PASS NHLWATHI CLINIC, PROCEED AND PASS SOKES HLABISA HOSPITAL TO HLABISA TAXI RANK AND RETURN THE SAME RC	INI AREA, E SIMBONE ST OUTE.	ZIBAYENI TRIBAL, PASS KWESAMATHONGA, KWATEBA AND TURN
12.2	2207TM22076I10146457 - HLUHLUWE TAXI RANK TO NONGOMA TAXI RAU FROM HLUHLUWE TURN RIGHT TO R22 ROAD PASS MKONGE FARM AN ZIFUNDENI NGODINI AREA ZIBAYENI TRIBAL, MTHWADLANA STORE, EV ROAD PASS MVULAZI AREA, BHEKUMTHETHWA, IMONA RIVER TO NON	D CROSS N UKANE ARE	A CROSS IWELA RIVER AND PROCEED TURN RIGHT ONTO R618
12.3	2207TM2207TM00146454 - NHLWATHI TO HLUHLUWE TAXI RANK.		
	FROM NHLWATHI CLINIC P451 ROAD PASS TEBHA, MATSHAMHLOPHE, AND PASS ZIFUNDENI MACABUZELA AND TURN LEFT AT NGANWINI ON N2 ROAD PROCEED AND PASS MKONGE FARM TO HLUHLUWE TAXI RA	TO R22 ROA	D PASS SIMOLO AREA TREE LODGE UMZINENE RIVER AND CROSS
12.4	2207TM2207TM00146462 - MNQOBOKAZI TO HLUHLUWE TAXI RANK		
	FROM MNQOBOKAZI INTO R22 ROAD PASS KWAGIBA SCHOOL, EMADO		
12.5	RIVER, KWAKAAS FARM, FALSE BAY TO HLUHLUWE TOWN AND RETUR 2207TM2207TM00146463 - NOMPONDO TO HLUHLUWE TAXI RANK.	N TO THE S	AME ROUTE.
12.5	FROM NOMPONDO STORE ONTO D856 PASS NCEMANE TURN ONTO R2 KWASIMOLO AND CROSS UM ZINENE RIVER PASS TREE LODGE AND CI ROUTE.		
12.6	KZNNRCBC601NS114874 - HLUHLUWE TO MAKHOWE		
	FROM HLUHLUWE TAXI RANK TURN RIGHT INTO R22 ROAD PASS MKHC RIGHT INTO P470 PAS ECHIBINI CHURCH, PASS HLUHLUWE PRIMARY S ZINTAMBENE SCHOOL, THE ROAD IS LIKE A CIRCLE UNTIL YOU JOINT F THE SAME ROUTE TO HLUHLUWE TAXI RANK.	CHOOL PIC	K AND DROP, TURN RIGHT INTO D1917 GO STRAIGHT PASS
12.7	KZNNRCBC601NS114905 - HLUHLUWE TO NIBELA		
	FROM HLUHLUWE TAXI RANK TURN LEFT INTO MAIN ROAD AND TURN I RIGHT AND PROCEED WITH R22, PASS RAILWAY LINE, PASS UMZINENE TURN RIGHT INTO D675 PASS MDUKU CLINIC STRAIGHT PICK AND DRO	RIVER GO	STRAIGHT PICK AND DROP PASS KASI FARM, PASS BHICAYI RIVER,
12.8	KZNNRCBC601NS114936 - HLUHLUWE TO GABADELA		
	FROM HLUHLUWE TAXI RANK TURN LEFT INTO MAIN ROAD AND TURN I TURN RIGHT ON TOP 470 ROAD PICK UP AND DROP PASSENGERS PAS SCHOOL, PASS EMAKHOWE CLINIC EMAKHOWE STORE, PICK AND DRC ROUTE TO HLUHLUWE TAXI RANK.	SS ECHIBINI	CHURCH PROCEED PASS UMZINENE RIVER, HLUHLUWE PRIMARY
	KZNNRCBC601NS114967 - HLUHLUWE TO KWAMTHOLE		
12.9			
12.9	FROM HLUHLUWE TAXI RANK PICK UP PASSENGERS TURN RIGHT INTO INTO PASS MACABUZELA RIVER, EZIFUNDENI SCHOOL PICK AND DROF P451 ROAD PICK AND DROP PASSENGERS PASS KWALANGA STORE, P AND DROP PASSENGERS AND BETLIRN THE SAME BOLITE	P PASSENGE	RS, PROCEED TO NGODINI, EZIBAYENI TRIBAL TURN LEFT INTO
12.9	INTO PASS MACABUZELA RIVER, EZIFUNDENI SCHOOL PICK AND DROF	P PASSENGE	RS, PROCEED TO NGODINI, EZIBAYENI TRIBAL TURN LEFT INTO
	INTO PASS MACABUZELA RIVER, EZIFUNDENI SCHOOL PICK AND DROF P451 ROAD PICK AND DROP PASSENGERS PASS KWALANGA STORE, P AND DROP PASSENGERS AND RETURN THE SAME ROUTE.	P PASSENGE ASS OPHINI O R22 ROAD OL, PICK UF PASS KWA	IRS, PROCEED TO NGODINI, EZIBAYENI TRIBAL TURN LEFT INTO DISWENI AREA, MANSIYA SCHOOL TO EMPANZAKAZI AREA PICK PASS MKONGE FARM, CROSS N2 ROAD, PASS TREE LODGE, TURN AND DROP PASSENGERS, PROCEED TO NGODINI, EZIBAYENI LANGA STORE, PASS OPHINDISWENI AREA, MANSIYA SCHOOL TO
	INTO PASS MACABUZELA RIVER, EZIFUNDENI SCHOOL PICK AND DROF P451 ROAD PICK AND DROP PASSENGERS PASS KWALANGA STORE, P AND DROP PASSENGERS AND RETURN THE SAME ROUTE. KZNNRCBC601NS114998 - HLUHLUWE TO EMPANZAKAZI FROM HLUHLUWE TAXI RANK PICK UP PASSENGERS TURN RIGHT INTC RIGHT INTO P745 ROAD PASS MACABUXELA RIVER, EZIFUNDENI SCHO TRIBAL TURN LEFT INTO P451 ROAD PICK UP AND DROP PASSENGERS	P PASSENGE ASS OPHINI O R22 ROAD OL, PICK UF PASS KWA	IRS, PROCEED TO NGODINI, EZIBAYENI TRIBAL TURN LEFT INTO DISWENI AREA, MANSIYA SCHOOL TO EMPANZAKAZI AREA PICK PASS MKONGE FARM, CROSS N2 ROAD, PASS TREE LODGE, TURN AND DROP PASSENGERS, PROCEED TO NGODINI, EZIBAYENI LANGA STORE, PASS OPHINDISWENI AREA, MANSIYA SCHOOL TO
12.10	INTO PASS MACABUZELA RIVER, EZIFUNDENI SCHOOL PICK AND DROP P451 ROAD PICK AND DROP PASSENGERS PASS KWALANGA STORE, P AND DROP PASSENGERS AND RETURN THE SAME ROUTE. KZNNRCBC601NS114998 - HLUHLUWE TO EMPANZAKAZI FROM HLUHLUWE TAXI RANK PICK UP PASSENGERS TURN RIGHT INTO RIGHT INTO P745 ROAD PASS MACABUXELA RIVER, EZIFUNDENI SCHO TRIBAL TURN LEFT INTO P451 ROAD PICK UP AND DROP PASSENGERS EMPANZAKAZI AREA PICK AND DROP PASSENGERS AND RETURN USIN	 PASSENGE ASS OPHINI R22 ROAD OL, PICK UF PASS KWA IG THE SAM R22 ROAD F OKAZI TRIB. 	ERS, PROCEED TO NGODINI, EZIBAYENI TRIBAL TURN LEFT INTO DISWENI AREA, MANSIYA SCHOOL TO EMPANZAKAZI AREA PICK PASS MKONGE FARM, CROSS N2 ROAD, PASS TREE LODGE, TURN AND DROP PASSENGERS, PROCEED TO NGODINI, EZIBAYENI LANGA STORE, PASS OPHINDISWENI AREA, MANSIYA SCHOOL TO E ROUTE. ASS RAILWAY STATION TURN RIGHT ON TO R22 PASS FALSE BAY AL, CROSS LOWER MKHUZE RIVER, TURN LEFT ON TO DG20 ROAD
12.10	INTO PASS MACABUZELA RIVER, EZIFUNDENI SCHOOL PICK AND DROP P451 ROAD PICK AND DROP PASSENGERS PASS KWALANGA STORE, P AND DROP PASSENGERS AND RETURN THE SAME ROUTE. KZNNRCBC601NS114998 - HLUHLUWE TO EMPANZAKAZI FROM HLUHLUWE TAXI RANK PICK UP PASSENGERS TURN RIGHT INTO RIBAL TURN LEFT INTO P451 ROAD PICK UP AND DROP PASSENGERS EMPANZAKAZI AREA PICK AND DROP PASSENGERS AND RETURN USIN KZNNRCBC601NS115029 - HLUHLUWE TO KWAJOBE FROM HLUHLUWE TAXI RANK PICK UP PASSENGERS TURN LEFT INTO I ROAD, KWAKAAS FARM ISIBHAYI RIVER, PASSENDUKU TIRIBAL, MAQOBE PICK AND DROP PASSENGERS PASS EZINESHE TRIBAL, CEZWANA ARE	 PASSENGE ASS OPHINI R22 ROAD OL, PICK UF PASS KWA IG THE SAM R22 ROAD F OKAZI TRIB. 	ERS, PROCEED TO NGODINI, EZIBAYENI TRIBAL TURN LEFT INTO DISWENI AREA, MANSIYA SCHOOL TO EMPANZAKAZI AREA PICK PASS MKONGE FARM, CROSS N2 ROAD, PASS TREE LODGE, TURN AND DROP PASSENGERS, PROCEED TO NGODINI, EZIBAYENI LANGA STORE, PASS OPHINDISWENI AREA, MANSIYA SCHOOL TO E ROUTE. ASS RAILWAY STATION TURN RIGHT ON TO R22 PASS FALSE BAY AL, CROSS LOWER MKHUZE RIVER, TURN LEFT ON TO DG20 ROAD

		transport Department: Transport Province of KwaZulu-Natal		GAZETTE LGKZNG20-2024-AUG REGION: ALL
1)	Application Nur	nber: APP0180594	2)	Gazette Number: LGKZNG20-2024-AUG
3)	Applicant: LV N ID NO. 74122754 Association: HL		4)	Applicant Address: P.O. BOX 497 HLUHLUWE
5)	Existing Licenc ID NO. NOT APP	e Holder: NOT APPLICABLE PLICABLE	6)	3960 Existing Licence Holder Address: NOT APPLICABLE
7) 9) 11)	Type of applicative vehicle Type: M Region: UMKHA		8) 10)	Operating Licence Number: NOTAVAILABLE 1 X 15 (SEATED) + 0 (STANDING)
12.1	2207TM21007X1	0146456 - HLUHLUWE TAXI RANK TO HLABISA.		
	AND TURN RIGH	IT ONTO P475 ROAD PASS ZIEUNDENI SCHOOL NG	DODINI AREA, EZ DKESIMBONE STO	IGE FARM AND CROSS N2 ROAD PASS TREE LODGE KWASIMOLO IBAYENI TRIBAL, PASS KWESAMATHONGA, KWATEBA AND TURN DRE CROSS WELA RIVER AND INZIMANENI RIVER PROCEED PASS
12.2	FROM HLUHLUN ZIFUNDENI NGO		AND CROSS N2 E, EVUKANE ARE	ROAD PASS TREE LODGE TURN RIGHT ONTO P475 ROAD PASS A CROSS IWELA RIVER AND PROCEED TURN RIGHT ONTO R618 RANK AND RETURN TO THE SAME ROUTE.
12.3	FROM NHLWATI	NDENI MACABUZELA AND TURN LEFT AT NGANWIN	I ONTO R22 ROA	HONGA TURN ONTO P475 PASS ZIBAYENI TRIBAL, NGODINI AREA D PASS SIMOLO AREA TREE LODGE UMZINENE RIVER AND CROSS TURAL
12.4		EED AND PASS MKONGE FARM TO HLUHLUWE TA) 10146462 - MNQOBOKAZI TO HLUHLUWE TAXI RANK		UMIN.
	FROM MNQOBC	KAZI INTO R22 ROAD PASS KWAGIBA SCHOOL, EM	ADOLWENI KWAN	MDUKU AREA, MAKHASA TRIBAL, PROCEED AND PASS ISIBHIAYI
12.5		S FARM, FALSE BAY TO HLUHLUWE TOWN AND RE 0146463 - NOMPONDO TO HLUHLUWE TAXI RANK.	TURN TO THE SA	AME ROUTE.
	FROM NOMPON	DO STORE ONTO D856 PASS NCEMANE TURN ONT	o R22 Road Pro Id Cross N2 RC	DCEED AND PASS MAZINYWENI, KWABHEJANE, MGANWINI, IAD MKONGE FARM TO HLUHLUWE AND RETURN TO THE SAME
12.6	KZNNRCBC601N	IS114874 - HLUHLUWE TO MAKHOWE		
	RIGHT INTO P47 ZINTAMBENE SO	O PAS ECHIBINI CHURCH, PASS HLUHLUWE PRIMA	RY SCHOOL PICH	CROSS N2 PASS THREE LODGE, PASS MZINENE RIVER, TURN (AND DROP, TURN RIGHT INTO D1917 GO STRAIGHT PASS TURN LEFT INTO MAKHOWE PICK AND DROP AND RETURN USING
12.7	KZNNRCBC601N	IS114905 - HLUHLUWE TO NIBELA		
12.8	RIGHT AND PRO TURN RIGHT IN		IENE RIVER GO	22 TURN LEFT ON THE CIRCLE PASS BUILD IT SHOP THEN TURN STRAIGHT PICK AND DROP PASS KASI FARM, PASS BHICAYI RIVER, JRN USING THE SAME ROUTE.
	TURN RIGHT ON SCHOOL, PASS	I TOP 470 ROAD PICK UP AND DROP PASSENGERS	PASS ECHIBINI	R22 PASS MKONGE FARM CROSS N2 ROAD, TREE LODGE AND CHURCH PROCEED PASS UMZINENE RIVER, HLUHLUWE PRIMARY TO GABADELA PRIMARY SCHOOL AND RETURN TO THE SAME
12.9		IS114967 - HLUHLUWE TO KWAMTHOLE		
	INTO PASS MAC P451 ROAD PIC	ABUZELA RIVER, EZIFUNDENI SCHOOL PICK AND D	ROP PASSENGE	MKONGE FARM, CROSS N2ROAD PASS TREE LODGE, TURN LEFT IRS, PROCEED TO NGODINI, EZIBAYENI TRIBAL TURN LEFT INTO NSWENI AREA, MANSIYA SCHOOL TO EMPANZAKAZI AREA PICK
12.10		IS114998 - HLUHLUWE TO EMPANZAKAZI		
	RIGHT INTO P74 TRIBAL TURN LI	5 ROAD PASS MACABUXELA RIVER, EZIFUNDENI S	CHOOL, PICK UP ERS PASS KWAL	PASS MKONGE FARM, CROSS N2 ROAD, PASS TREE LODGE, TURN AND DROP PASSENGERS, PROCEED TO NGODINI, EZIBAYENI ANGA STORE, PASS OPHINDISWENI AREA, MANSIYA SCHOOL TO E ROUTE.
12.11	KZNNRCBC601N	IS115029 - HLUHLUWE TO KWAJOBE		
	ROAD, KWAKAA PICK AND DROF	S FARM ISIBHAYI RIVER, PASS MDUKU TRIBAL, MN	QOBOKAZI TRIBA	ASS RAILWAY STATION TURN RIGHT ON TO R22 PASS FALSE BAY N, CROSS LOWER MKHUZE RIVER, TURN LEFT ON TO DG20 ROAD DBE AREA PICK UP AND DROP PASSENGERS AND RETURN WITH
12.12	KZNNRCBC601N	IS115060 - HLUHLUWE TO NKUNDUSI		
	AZULU LODGE (MAKE A U-TURN	CROSS HLUHLUWE RIVER PROCEED TO EQAKWINI	SCHOOL ONTO E JRN LEFT INTO E	ND TURN RIGHT ONTO P27 PASS BONAMANZI LODGE, PASS DUM D1922 ROAD PICK AND DROP PASSENGERS TO NKUNDUSI AND D1 23 ROAD PASS KWAMSHENGU FARM PICK AND DROP ROUTE TO HLUHLUWE TAXI RANK.

	transport Department: Transport Province of KwaZulu-Natal		GAZETTE LGKZNG20-2024-AUG REGION: ALL
1)	Application Number: APP0180665	2)	Gazette Number: LGKZNG20-2024-AUG
3)	Applicant: TA NGWENYA ID NO. 5302245503086 Association: M.N.R (UMLAZI WEST) TAXI ASSOCIATION	4)	Applicant Address: ROOM 425 TAFTA DUILDING 15 PRINCE STREET SOUTH BEACH 4001
5)	Existing Licence Holder: GS KUNENE ID NO. 6604125320088	6)	Existing Licence Holder Address: P O BOX1605 BROMHOF 2154
7)	Type of application: NORMAL TRANSFER	8)	Operating Licence Number: LGKZN1203001675
9)	Vehicle Type: MINIBUS	10)	1 X 15 (SEATED) + 0 (STANDING)
11)	Region: NINGIZMU 2		
12.1	2202IR2202IR00049126 - FROM THE CORNER OF NGQWELE ROAD AND NO.1103, LEFT INTO ROAD NO.1204 AND PROCEED TO EZINDONGENI.		
12.2	2202IR2202IR00049128 - FROM CORNER OF NGQWELE ROAD AND UKH MANGOSUTHU HIGHWAY, RIGHT INTO ROAD NO. 1204, LEFT INTO ROA MANGOSUTHU HIGHWAY AND PROCEED TO EZINDONGENI.		
12.3	2202IR2202IR00049129 - FROM THE CORNER OF NGQWELE ROAD AND NO.1103, RIGHT INTO MABHUDU ROAD, LEFT INTO MQANGALA ROAD, INTO MQANGALA ROAD, RIGHT INTO MAPHITHA ROAD, AND RETURN / ROAD, RIGHT INTO ROAD NO.1103, LEFT INTO ROAD NO.1204 AND PRO	RIGHT INTO N ALONG MAPH	IAPHUTHA ROAD, AND RETURN ALONG MAPHITHA ROAD, LEFT JTHA ROAD, LEFT INTO MQANGALA ROAD, RIGHT INTO MABHUDA
12.4	CLAIRWOOD - KZNBRCDBN001710, ROUTE 10A (IV) DALTON TAXI RAM. SOUTH COAST ROAD, INTO EDWIN SWALES VC DRIVE, INTO UMBILO F ROAD TO DALTON TAXI RANK. ALTERNATIVELY SOUTH COAST ROAD, ROAD / SYDNEY ROAD, INTO DALTON TAXI RANK. (V) CLAIRWOOD (A) COAST, LEFT INTO DEPNIDLEBURY ROAD, RIGHT INTO LEISCESTER RO RIGHT INTO WOOD ROAD, INTO ROLAND CHAPMAN DRIVE, RIGHT INT UMLAZI (B) CLAIRWOOD MANGOSUTHU HIGHWAY, OLD SOUTH COAST SOUTH COAST ROAD, RIGHT INTO MANGOSUTHU HIGHWAY, OLD SOUTH COAST FROM ENTERING PENDLEBURY ROAD UNTIL REACHING SOUTH COAST HIMALAYAS OFF: RAMP INTO SERVICES ROAD RIGHT INTO DURANTA INTO TARA ROAD, INTO RICHARDSON ROAD INTO WESELEY ROAD LE SOUTH COAST ROAD LEFT INTO SOUTH COAST ROAD RIGHT INTO MANGOSUTHU HIGHWAY UNLAZI.	ROAD, GALE S WESLEY ROAD CLAIRWOOD AD, LEFT INTCO O BLAMEY RCO T ROAD, SOUT RESTRICTION ST ROAD, (VII) ROAD LEFT IN FT INTO LIGH NNGOSUTHU H	TREET, MOORE ROAD, RIGHT INTO SYDNEY ROAD / WILLIAMS D, MAYDON ROAD, LEFT INTO MOORE ROAD, INTO WILLIAMS VIA MONTCLAIR - MANGOSUTHU HIGHWAY, LEFT OLD SOUTH DP KENYON HOWDEN ROAD, RIGHT INTO MONTCLAIR ROAD, JAD, RIGHT INTO SOUTH HIGHWAY H COAST ROAD, RIGHT INTO SIRDAR ROAD, AND RETURN ALONG I: NO PICKING UP OF PASSENGERS WITHIN THE MONTCLAIR ARE BLUFF MANGOSUTHU HIGHWAY, WA (SOUTHERN FREEWAY), ITO TARA ROAD INTO GRAYS INN ROAD AND PROCEED RIGHT THOUSE ROAD LEFT INTO BLUFF ROAD (M16) AND PROCEED TO IGCHWAY AND PROCEED TO STARTING POINT AS PER THE
12.5	220BG92206LS00192412 - CORNER OF NGQWELE ROAD AND UKHOZI F	ROAD UMLAZI	STATION? DURBAN (ALTERNATIVE).
	FROM THE CORNER OF NGWELE ROAD AND UKHOZI ROAD (UMLAZI S INTO ROAD 1403, INTO ROAD 1203, RIGHT INTO ROAD NO 1204 AND P HIGHWAY INTO M4 INTO WEST STREET RIGHT INTO TO POINT ROAD, STREET TO PINE STREET OR UNIVERSITY AVENUE TAXI RANK, LOAD	ROCEED TO E RIGHT INTO B	ZINDONGENI OFF LOAD AND LOAD LEFT INTO MANGOSUTHU AY TERRACE, RIGHT INTO SHEPTONE STREET, LEFT INTO PINE
12.6	220BG92202JH00192415 - CORNER OF NQWELE ROAD AND UKHOZI RO	DAD UMLAZI S	TATION - CLAIRWOOD.
	FROM THE CORNER OF NGWELE ROAD AND UKHOZI ROAD (UMLAZI S ROAD INTO MUGABE ROAD, RIGHT INTO SOUTH SPINAL ROAD PROCE	ED TO ÚMLAZ	zi cc.
	RETURN ALONG SOUTH SPINAL ROAD, LEFT INTO MUGABE ROAD INT INTO ROAD 1204 AND PROCEED TO EZINDONGENI OFF LOAD AND LO. INTO PENDLEBURY ROAD, RIGHT INTO LEICHESTER ROAD, LEFT INTO ROAD, INTO ROLAND CHAMPAN DRIVE, RETURN IN REVERSE.	AD. INTO MAN	GOSUTHU HIGHWAY, LEFT INTO OLD SOUTH COAST ROAD, LEFT
12.7	220BG9220BGC00192418 - CORNER OF NGQWELE ROAD AND UKHOZI	ROAD UMLAZ	I STATION - BLUFF.
	FROM THE CORNER OF NGWELE ROAD AND UKHOZI ROAD (UMLAZI S INTO ROAD NO 403 RIGHT INTO VENI YENI ROAD, RIGHT INTO SOLOM HIGHWAY M4(SOUTHERN FREEWAY), HIMALAYS OFF RAMP INTO SER INN ROAD AND PROCEED RIGHT INTO TARA ROAD INTO WESLEY ROA PROCEED TO SOUTH COAST ROAD, LEFT INTO SOUTH COAST ROAD I PER FORWARD ROUTE IN REVERSE.CONDITION: NO PICKING UP OF F	ON MAHLANG VICES ROAD I AD, LEFT INTO RIGHT INTO M	U ROAD, LEFT INTO MANGOSUTHU HIGHWAY, MANGOSUTHU RIGHT INTO DURANTA ROAD, LEFT INTO TARA ROAD, INTO GRAY'S LIGHT HOUSE ROAD, LEFT INTO BLUFF ROAD (M16), AND ANGOSUTHU HIGHWAY AND PROCEED TO THE STARING POINT AS
12.8	220BG92202JB00192419 - CORNER OF NQWELE ROAD AND UKHOZI RO	DAD UMLAZI S	TATION – JACOBS.
	FROM THE CORNER OF NGWELE ROAD AND UKHOZI ROAD (UMLAZI S ROAD, RIGHT INTO UKHOZI ROAD, LEFT INTO MANGOSUTHU HIGHWA (EZINDONGENI) OFFLOAD AND LOAD, INTO MANGOSUTHU HIGHWAY, ROAD, LEFT INTO LANSDOWNE ROAD, RIGHT INTO LERWICK ROAD, LI COAST ROAD AND RETURN ALONG THE SAME ROUTE. 11.B. JACOBS VIA WEMA: MANGOSUTHU HIGHWAY, SOUTH COASTS R	Y AND PROCE M4(SOUTHER EFT INTO CHA	ED TO CORNER OF ROAD NO 1202 AND MANGOSUTHU HIGHWAY N FREEWA'), HIMALAYAS ROAD OFF RAMP, RIGHT INTO DURANTA MBERLAIN ROAD, LEFT INTO BLUFF ROAD, LEFT INTO SOUTH
12.9	220BG92206RK00192420 - CORNER OF NQWELE ROAD AND UKHOZI RO	- , -	
	FROM THE CORNER OF NGWELE ROAD AND UKHOZI ROAD (UMLAZI S PROCEED TO CORNER OF ROAD 1202 AND MANGOSUTHU HIGHWAY(N3 (WESTERN FREEWAY), M13, LEFT INTO EDEN ROAD OFF RAMP, RI ROAD, LEFT INTO SHEPSTONE ROAD, RIGHT INTO CROMPTON ROAD, THE SAME ROUTE IN REVERSE.	EZINDOŃGENI GHT INTO STA) OFF LOAD AND LOAD, MANGOSUTHU HIGHWAY, N2 FREEWAY, PLETON ROAD, LEFT INTO OLD MAIN ROAD, RIGHT INTO ESCOM

1		transport		0 A 7FTTF	
2		transport Department:		GAZETTE LGKZNG20-2024-AL	IG
		Transport Province of KwaZulu-N	latal	REGION: ALL	
1	Sign Sign				1
12.10					
	INTO JOSIAH DLA OFFLOAD AND LA AREA, DROPPING SEACOW LAKE T UMLAZI ALONG T	AMINI ROAD, INTO ROAD 1102, LI OAD PROCEED FROM MANGOSL G OFF PASSENGERS AND PICKIN 'O INANDA ROAD (M21) AT ROCH I'HE SAME ROUTE IN REVERSE. D PASSENGER MAY BE PICKED U	EFT INTO ROAD 1103, RIGHT INTO MANGO ITHU HIGHWAY INTO ANS ALONG N2, RIG IG UP AT DESIGNATED TAXI STOPS AND DALE PARK INTERSECTION TURN RIGHT	QWELE ROAD, RIGHT INTO MANGOSUTHU JSUTHU HIGHWAY AND PROCEED TO EZIN HT INTO INANDA ROAD (M21) TO SPRINGFI TURN LEFT INTO SEACOW LAKE ROAD AN INTO INANDA ROAD, LEFT ONTO N2 AND R NDA ROAD AND SEACOW LAKE ROAD OTHI	DONGENI, IELD INDUSTERIAL ID RETURN ALONG RETURN TO
12.11	220BG92206RK0	0192422 - CORNER OF NGQWELE	ROAD AND UKHOZI ROAD UMLAZI STATI	ON - ALTERNATIVE PINETOWN.	
	JASIAH DLAMINI INTO SINQANDU INTO ROAD 1103 FREEWAY), M13, INTO HILL STREE	ROAD, RIGHT INTO MPEVU ROAI ROAD AND RETURN ALONG ISIN , RIGHT INTO MANGOSUTHU HIG LEFT EDEN ROAD OFF RAMP, R ET AND PROCEED TO THE TAXI F	D, LEFT INTO ROAD 108075 AND RETURN QANDU ROAD INTO SOQALABA AVENUE, IHWAY AND PROCEED TO EZINDONGENI, IGHT INTO STAPLETON ROAD, LEFT INTO AANK AND RETURN ALONG THE SAME RO		OALABA AVENUE OAD 1002, LEFT ESTERN
12.12			ROAD AND UKHOZI ROAD UMLAZI STATI		
	PROCEED TO EZ ROAD, RIGHT IN ROAD, INTO OLD	INDONGENI OFFLOAD AND LOAI TO ALBERT ROAD. LEFT INTO AL). N2 FREEWAY, N3 (WESTERN FREEWAY EXANDRA ROAD, LEFT INTO TRAFFORD F PTON STREET, RIGHT INTO HILL STREET	QWELE ROAD INTO ROAD 1103, LEFT INTO), RIGHT INTO RICHMOND ROAD, LEFT INT ROAD, RIGHT INTO GILLITS ROAD, LEFT INT AND PROCEED TO TAXI RANK AND PROCE	O WESTMEAD
12.13			ROAD AND UKHOZI ROAD UMLAZI STATI		
	RIGHT INTO UKH	IOZI ROAD LEFT INTO MANGOSU OFF LOAD AND LOAD TURN LEFT	THU HIGHWAY AND PROCEED TO CORNE	IELE ROAD LEFT INTO ROAD 804 INTO ZIHL ER OF ROAD 1202 AND MANGOSUTHU HIGH EMAWELENI AND RETURN TO UMLAZI STA	HWAY
12.14	220BG9220BGA0	0192408 - CORNER OF NQWELE	ROAD AND UKHOZI ROAD UMLAZI STATIC	DN - EMSHIYENI HOSPITAL.	
	PROCEED TO CO	ORNER OF ROAD NO 1202 AND M	ANGOSUTHU HIGHWAY (EZINDONGENI)	HOZI ROAD TURN LEFT INTO MANGOSUTH DFF LOAD AND LOADTURN LEFT INTO THE UMLAZI STATION ALONG ANY OF THE ROU	ROAD LEADING
12.15	220BG9220BG60	0192409 - CORNER OF NGQWELE	ROAD AND UKHOZI ROAD UMLAZI STATI	ON - EZIMBUZINI.	
	INTO JOSAIH DLA OFF LOAD AND L	AMINI ROAD, INTO ROAD NO 110 LOAD TURN RIGHT INTO VENI YE	2 LEFT INTO ROAD NO 1103 RIGHT INTO N	QWELE ROAD RIGHT INTO MANGOSUTHU I MANGOSUTHU HIGHWAY AND PROCEED TO UTH COAST ROAD TO REUNION STATION T DCEED TO EZIMBUZINI TAXI RANK.) EZINDONGENI
12.16	220BG921004R00	0192410 - CORNER OF NQWELE F	ROAD AND UKHOZI ROAD UMLAZI STATIO	N - DURBAN (PINE STREET TAXI RANK).	
	JOSIAH DLAMINI INTO SIQANDU F ROAD 1103 RIGH	ROAD RIGHT INTO MPEVU ROAD ROAD AND RETURN ALONG SINQ) LEFT INTO ROAD NO 108075 AND RETUR ANDU INTO SOQALABA AVENUE RIGHT IN	HOZI ROAD RIGHT INTO MANGOSUTHU HIG RN LEFT TO MPEVU ROAD LEFT INTO SOQ ITO MPEVU ROAD RIGHT INTO ROAD NO 10 DAD AND LOAD TURN INTO THE M4 RIGHT	ALABA AVENUE 002 LEFT INTO
12.17	220BG921004R00)192411 - CORNER OF NGQWELE	ROAD AND UKHOZI ROAD UMLAZI STATI	ON - DURBAN (UNIVERSITY AVENUE TAXI F	RANK)
	EZINDONGENI O	FFLOAD AND LOAD TURN INTO M		QWELE ROAD LEFT INTO ROAD NO 1204 AI /ENUE, ALICE STREET RIGHT INTO GREY S FAXI RANK.	
12.18	2202IR2202IR000 HIGHWAY, AND F	49123 - 2. FROM CORNER NGQW PROCEED TO CORNER OF ROAD	ELE ROAD AND UKHOZI ROAD (UMLAZI S 1202 AND MANGOSUTHU HIGHWAY (EZIN	TATION), ALONG UKHOZI ROAD, LEFT INTO NDONGENI).	D MANGOSUTHU
12.19	MANGOSUTHU H			LAZI STATION), ALONG NGQWELE ROAD, R ITO ROAD NO.1103, RIGHT INTO MANGOSU	
12.20	MANGOSUTHU H ROAD, LEFT INTO	IGHWAY, LEFT INTO JOSIAH DLA	MINI ROAD, RIGHT INTO MPEVU ROAD, L	LAZI STATION), ALONG UKHOZI ROAD, RIGI EFT INTOROAD NO. 108075 AND RETURN, L 1002, LEFT INTO ROAD NO.1103, RIGHT INT	EFT INTO MPEVU
12.21				LAZI STATION), ALONG NGQWELE ROAD, L OAD NO.1204 AND PROCEED TO EZINDON	
12.22		IGHWAY, LEFT INTO ROAD NO. 4		STATION), ALONG NGQWELE ROAD, LEFT I INTO SOLOMON MAHLANGU ROAD, LEFT I	
12.23	(A) EMAWELENI		(1-) ABOVE INTO MANGOSUTHU HIGHWA ALWENI AND RETURN TO UMLAZI STATIC		
	(B) UMSHIYENI H LEFT INTO ROAD OF THE ROUTES	LEADING TO EMSHIYENI HOSPI	TAL DROPPING OFF AND PICKING UP PA	SSENGERS AND RETURN TO UMLAZI STAT	ION ALONG ANY
		II YENI ROAD, INTO ROAD NO 12,	INTO OLD SOUTH COAST ROAD, TO REU D 12 AND PROCEED TO EZIMBUZINI TAXI	NION STATION TO DROP OFF PASSENGER RANK.	S AND RETURN
	RETURN: FROM EZIMBUZI	NI TAXI RANK, INTO ROAD NO 12	INTO VENI YENI, MANGOSUTHU HIGHWA	Y AND PROCEED ALONG ANY ROUTES (1-9	9) ABOVE.

		transport Department: Transport Province of KwaZulu-Natal	GAZETTE LGKZNG20-2024-AUG REGION: ALL
12.24	2202IR2206RK00	0049134 - UMLAZI TO PINETOWN.	
	11.1- VIA NEW G	JERMANY.	
		HIGHWAY, N2 FREEWAY, N3 (WESTERN FREEWAY), M13, LEFT INTO EDEN ROAD ROAD, RIGHT INTO ESKIM ROAD, LEFT INTO SHEPSTONE ROAD, RIGHT INTO CF AXI RANK.	
	11.2- OLD MAIN	ROAD.	
		HIGHWAY, N2 FREEWAY, N3 WESTERN FREEWAY, M13 LEFT INTO EDEN ROAD, (D, LEFT INTO CROMPTON STREET, RIGHT INTO HILL STREET AND PROCEED TO	
	11.3- WESTMEA	D.	
	ROAD, LEFT INT	HIGHWAY, N2 FREEWAY, N3 WESTERN FREEWAY, RIGHT INTO RICHMOND ROAD TO ALEXANDER ROAD, LEFT INTO TRAFFORD ROAD, RIGHT INTO GILLITS ROAD, OMPTON STREET, RIGHT INTO HILL STREET AND PROCEED TO THE TAXI RANK.	
12.25	2202JH2202IR00	0049480 - DALTON TAXI RANK	
		THERN FREEWAY), LEFT EDWIN SWALES OFF-RAMP, RIGHT INTO SOUTH COAST REET, MOORE ROAD, RIGHT INTO SYDNEY ROAD / WILLIAMS ROAD TO DALTON	
	ALTERNATIVELY DALTON TAXI R	Y SOUTH COAST ROAD, WESLEY ROAD, MAYDON ROAD, LEFT INTO MOORE ROA ANK.	AD, INTO WILLIAMS ROAD / SYDNEY ROAD, INTO
	RÓAD, LEFT INT):) VIA MONTCLAIR - MANGOSUTHU HIGHWAY, LEFT OLD SOUTH COAST, LEFT INT TOP KENYON HOWDEN ROAD, RIGHT INTO MONTCLAIR ROAD, RIGHT INTO WOOI RIGHT INTO SOUTH COAST ROAD, MANGOSUTHU HIGHWAY UMLAZI	
) HIGHWAY, OLD SOUTH COAST ROAD, SOUTH COAST ROAD, RIGHT INTO SIRDAF NGOSUTHU HIGHWAY UMLAZI.	ROAD, AND RETURN ALONG SOUTH COAST ROAD,
	RESTRICTION : COAST ROAD.	NO PICKING UP OF PASSENGERS WITHIN THE MONTCLAIR ARE FROM ENTERING	G PENDLEBURY ROAD UNTIL REACHING SOUTH
	(VII) BLUFF		
	TARA ROAD INT ROAD LEFT INT	SUTHU HIGHWAY, M4 (SOUTHERN FREEWAY), HIMALAYAS OFF- RAMP INTO SERV TO GRAYS INN ROAD AND PROCEED RIGHT INTO TARA ROAD, INTO RICHARDSOI O BLUFF ROAD (M16) AND PROCEED TO SOUTH COAST ROAD LEFT INTO SOUTH TO STARTING POINT AS PER THE FORWARD ROUTE IN REVERSE.	N ROAD INTO WESELEY ROAD LEFT INTO LIGHTHOUSE
	CONDITIONS: N	O PICKING UP OF PASSENGERS ALONG THE ROUTE OTHER THAT THOSE DESTI	NATED FOR UMLAZI.

		transport Department: Transport Province of KwaZulu-Natal		GAZETTE LGKZNG20-2024-AUG REGION: ALL
12	.26 22021R2206LS0	00049481 - FROM ALL THE ROUTES (1 – 9) /	ABOVE INTO MANGOSUTHU HIGHWAY THEN.	
		· · · ·	DCEED TO EMAWELENI AND RETURN TO UMLAZ	ZI STATION ALONG ANY OF THE ROUTES
		YENI HOSPITAL: LEFT INTO A ROAD LEADIN ON ALONG ANY OF THE ROUTES ABOVE.	NG TO EMSHIYENI HOSPITAL DROPPING OFF A	ND PICKING UP PASSENGERS AND RETURN TO
			OAD, INTO ROAD NO. 12, INTO OLD SOUTH COA NAST ROAD, INTO ROAD NO. 12 AND PROCEED	
	RETURN.			
	FROM EZIMBU	ZINI TAXI RANK, INTO ROAD NO. 12 INTO V	'ENI YENI, MANGOSUTHU HIGHWAY AND PROC	EED ALONG ANY OF ROUTES (1-9) ABOVE.
		T NORTH TAXI RANK: INTO THE M4, RIGHT	INTO WEST STREET, FIELD STREET, PINE STF	
	RÚSSEL, LEOP	POLD ROAD, MARKET, SERVICE ROAD, UNI		
		AD: WEST STREET, RIGHT INTO POINT ROA ET OR UNIVERSITY AVENUE TAXI RANK.	AD, RIGHT INTO BAY TERRACE, RIGHT INTO SH	IEPSTONE STREET, LEFT INTO PINE STREET
	DRIVE, INTO U	MBILO ROAD, GALE STREET, MOORE ROAL	T EDWIN SWALES OFF-RAMP, RIGHT INTO SOL D, RIGHT INTO SYDNEY ROAD / WILLIAMS ROAD FFT INTO MOORE ROAD, INTOWILLIAMS ROAD /	D TO DALTON TAXI RANK. ALTERNATIVELY
	LÉISCESTER R	DD VIA MONTCLAIR – MANGOSUTHU HIGHV	NAY, LEFT OLD SOUTH COAST ROAD, LEFT INT , RIGHT INTO MONTCLAIR ROAD, RIGHT INTO V ROAD, MANGOSUTHU HIGHWAY UMLAZI.	
		DD – MANGOSUTHU HIGHWAY, OLD SOUTH F ROAD, RIGHT INTO MANGOSUTHU HIGHW	H COAST ROAD, SOUTH COAST ROAD, RIGHT IN VAY UMLAZI.	NTO SIRDAR ROAD, AND RETURN ALONG
	RESTRICTION COAST ROAD.		N THE MONTCLAIR AREA FROM ENTERING PEN	IDLEBURY ROAD UNTIL REACHING SOUTH
	(VI) JACOBS:			
	ROAD, RIGHT I SOME ROUTE (B).JACOBS VI	INTO LERWICK ROAD, LEFT INTO CHAMBEI TO UMLAZI.	(), HIMALAYAS ROAD OFF-RAMP, RIGHT INTO D RLAIN ROAD, LEFT INTO BLUFF ROAD, LEFT IN TH COAST ROAD, RIGHT INTO HIMALAYAS ROAI	TO SOUTH COAST ROAD OR RETURN ALONG
12.	.27 2202IR2202IR0	0049122 - M.N.R. UMLAZI WEST TAXI ASSO	CIATION.	
	DURBAN METF	RO-DURBAN METRO.		
	ROAD, RIGHT I (EZINDONGEN	INTO UKHOZI ROAD, LEFT INTO MANGOSU I).	OAD (UMLAZI STATION) ALONG NGQWELE ROA THU HIGHWAY AND PROCEED TO CNR RD 1202	
12.		00049133 - UMLAZI TO DURBAN.	NTO WEAT ATREET FIELD ATREET DIVE ATR	
	(II)UNIVERSITY STREET, LEOP (III)POINT ROA TERRACE, STA (IV) DALTON T/ DRIVE, INTO U SOUTH COAST RANK. (V)CLAIRWOOI	(AVENUE TAXI RANK INTO M4, LEFT INTO I YOLD ROAD, MARKET ROAD, SERVICE ROA D INTO WEST STREET, RIGHT INTO POINT NIGER STREET, PINE STREET TO UNIVERS AXI RANK: M4 (SOUTHERN FREEWAY), LEF MBILO ROAD, GALE STREET, MOORE ROAI (ROAD, WISELY ROAD, MAYDON ROAD, LE D	ROAD, WATERFRONT, RETURN ALONG POINT SITY AVENUE OR PINE STREET. TEDWIN SWALES OFF-RAMP, RIGHT INTO SOI D, RIGHT INTO SYDNEY ROAD/ WILLIAMS ROAD/ SFT INTO MOORE ROAD, INTO WILLIAMS ROAD/	EET, SOLDIERS WAY, PINE STREET, RUSSELL ROAD, INTO SHEPSTONE STREET, BAY UTH COAST ROAD, INTO EDWIN SWALES VC J TO DALTON TAXI RANK. ALTERNATIVELY
	BLAMEY ROAD (B) CLAIRWOO), RIGHT INTO SOUTH COAST ROAD, MANG	I COAST ROAD, SOUTH COAST ROAD, RIGHT IN	
	COAST ROAD. (VI) JACOBS: (A). MANGOSL DURANTA ROA ROAD, LEFT IN (B). JACOBS V	JTHU HIGHWAY, M4 (SOUTHERN FREEWAY AD, LEFT INTO LANSDOWNE ROAD, RIGHT I ITO BLUFF ROAD, LEFT INTO SOUTH COAS	N THE MONTCLAIR AREA FROM ENTERING PEN (), HIMALAYAS ROAD OFF-RAMP, RIGHT INTO INTO LERWICK ROAD, LEFT INTO CHAMBERLAI IST ROAD OR RETURN ALONG SOME ROUTE TO ITH COAST ROAD, RIGHT INTO HIMALAYAS RO/	N UMLAZI.
	ROAD, INTO GI ROAD, LEFT IN AND PROCEEL	RAYS INN ROAD, AND PROCEED RIGHT IN ITO BLUFF ROAD (M16), AND PROCEED TO D TO STARTING POINT AS PER THE FORWA	ARD ROUTE IN REVERSE.	
1	CONDITIONS	NO PICKING UP OF PASSENGERS ALONG 1	THE BOUTE OTHER THAN THOSE D	

		transport Department: Transport Province of KwaZulu-Natal		GAZETTE LGKZNG20-2024-AUG REGION: ALL
1)	Application Nur	nber: APP0180718	2)	Gazette Number: LGKZNG20-2024-AUG
3)	Applicant: SC ID NO. 2006/126 Association: NC		4)	Applicant Address: PO BOX 51392 ESTCOURT KWAZULU-NATAL 3310
5)	I D NO. NOT APF		6)	Existing Licence Holder Address: NOT APPLICABLE
7)		tion: NEW OPERATING LICENCE	8)	Operating Licence Number: NOTAVAILABLE
9)	Vehicle Type: M		10)	1 X 15 (SEATED) + 0 (STANDING)
11)	Region: UTHUK	ELA		
12.1	NUMBER 19-3RI THE STOP STRE HIBISCUS ABOL CANNA AVENUE RIGHT INTO AS' ROBOT TURN R SUPERAMA SUF ABOUT 500 M TI NTABAMHLOPH IN WEMBEZI GC JOIN LOSKOP R MAIN ROAD PAS GORTON TO MC	D AVENUE. ABOUT 500M ALONG 3RD AVENUE TURN RI ET AND JOIN CANNA AVENUE ABOUT 50M TURN RI IT 100M TURN RIGHT INTO CARNATION CRESCENT I E. DRIVE ABOUT 2 KM ALONG CANNA AVENUE PASS TER ROAD PICK UP AT 8 ASTER ROAD. MAKE A U T IGHT TO GO INTO HARDING STREET. CROSS ALEXA PERMARKET. DRIVE ALONG ALBERT STREET ABOUT JRN RIGHT INTO ALOE STREET PASS FIRE FIGHTIN E ROAD PASS GERRYS MOTORS GARAGE ABOUT 1 JOIN NTABAMHLOPHE ROAD AND ON THE OTHER : OAD VIA THE N3 FREEWAY OFFRAMP OR VIA ENNE SE DIPHINI YO KWA LOMOTHA ABD BACK TO LOSK	I RIGHT AND JOIN GHT AN JOIN HIB PICK UP AT NO54 THE FORDEVILL JRN TO GO AND J. MDER STREET R T 2.5 KM PASS MC G STATION AND F SIDE OF WEMBEZ RSDALE ROAD. (OF MAIN ROAD. (CFT TO GO TO D	AT 24TH -4TH AVENUE AND TURN LEFT INTO 3RD AVENUE PICK AT 12ND AVENUE. ABOUT 50 M ALONG 2ND AVENUE TURN LEFT AT ISCUS AVENUE PICK UP A 37 HIBISCUS AVENUE. DRIVE ALONG 14 CARNATION CRESCENT, GO BACK HIBISCUS AVENUE BACK TO 15 CARNATION CRESCENT, GO BACK HIBISCUS AVENUE BACK TO 16 HALL THEN TURN RIGHT TO OUTSPAN ROAD ABOUT 2M, TURN 10 IN OUTSPAN ROAD TURN RIGHT ABOUT 1.5KM GET TO THE 10 BOTS AT ALBERT STREET ROBOT TURN RIGHT AND PICK UP AT 10 RTIMER TOYOTA DEALER AND TURN LEFT INTO SUBWAY ROAD 10 CK UP ATNOS5 ALOE STREET. TURN BACK TO JOIN 10 COURT TO WEMBEZI TOWNSHIP. PICK UP ALONG THE MAIN ROAD 21 PICK UP ATSS C SECTION COMING TOWARDS ESTCOURT TO 30 TO DRAYCOTT PICK UP AT CORTINA ROAD INSIBE DRAYCOTT 30 INSIDE LOSKOP PICK UP AT MOTEL ALSO AT CANTEEN PASS RAKENSBURG SUN RESORT. THROUGH MOYEN OR VIA

	transport		GAZETTE
- 4	Department:		LGKZNG20-2024-AUG
4	Transport Province of KwaZulu-Natal		REGION: ALL
1)	Application Number: APP0155561	2)	Gazette Number: LGKZNG20-2024-AUG
3)	Applicant: NS SINAMA ID NO. 7008260310087 Association: THUTHUKANI TAXI ASSOCIATION (HARDING)	4)	Applicant Address: DEMOUNT STORE PO BOX 22039 HARDING 4680
5)	Existing Licence Holder: NOT APPLICABLE ID NO. NOT APPLICABLE	6)	Existing Licence Holder Address: NOT APPLICABLE
7)	Type of application: NEW OPERATING LICENCE	8)	Operating Licence Number: NOTAVAILABLE
9)	Vehicle Type: MINIBUS	10)	1 X 15 (SEATED) + 0 (STANDING)
11)	Region: UGU-OGWINI		
12.1	22026D22026D00052010 - HARDING TAXI RANK TO EGUGWINI.		
	FROM APPROVED TAXI RANK IN HARDING TURN LEFT TO FIELD STREE STREET UNTIL APPROACHING THE LIVINGSTONE / HAWKINS STREET II PROCEED ALONG N2 AND TURN TO THE RIGHT, PROCEED UNTIL YOU TAXI RANK IN GUGWINI. OFFLOAD, LOAD AND RETURN ALONG THE FO	NTERSECTIC	N; TURN RIGHT INTO HAWKINS STREET LEADING TO N2. E LEFT TO UMZIMKULU ROAD AND PROCEED INTO APPROVED
12.2	22026D22026D00052011 - HARDING TO KWA-JALI		
	FROM APPROVED TAXI RANK IN HARDING TURN LEFT TO FIELD STREE STREET UNTIL APPROACHING THE LIVINGSTONE / HAWKINS STREET II PROCEED ALONG NZ AND TURN LEFT (WEST), PROCEED UNTIL TURNI IN KWA-JALI (D862). OFFLOAD, LOAD AND RETURN ALONG THE FORWA	NTERSECTIC	N; AND TURN RIGHT INTO HAWKINS STREET LEADING TO N2. EFT (WEZA ROAD), PROCEED AGAIN INTO APPROVED TAXI RANK
12.3	22026D22026D00052012 - HARDING TO EKHWEZI FROM APPROVED TAXI RANK IN HARDING TURN LEFT TO FIELD STREE STREET UNTIL APPROACHING THE LIVINGSTONE / HAWKINS STREET II ALONG N2 AND TURN LEFT (WEST) PROCEEDS INTO APPROVED TAXI FORWARD ROUTE IN REVERSE.	NTERSECTIC	N; TURN RIGHT INTO HAWKINS STREET LEADING TO N2. PROCEED
12.4	22026D22026D00052013 - HARDING TAXI RANK TO WEZA SAWMILL.		
	FROM APPROVED TAXI RANK IN HARDING TURN LEFT TO FIELD STREE STREET UNTIL YOU APPROACH THE LIVINGSTONE / HAWKINS STREET PROCEED ALONG N2 AND TURN LEFT (WEZA ROAD) INTO APPROVED T ROUTE IN REVERSE.	INTERSECTI	ON; TURN RIGHT INTO HAWKINS STREET LEADING TO N2.
12.5	22026D22026D00052014 - HARDING TAXI RANK TO KWA MBOTHO.		
	FROM APPROVED TAXI RANK IN HARDING TURN LEFT TO FIELD STREE STREET UNTIL APPROACHING THE LIVINGSTONE / HAWKINS STREET II ALONG NZ AND TURN RIGHT (EAST), PROCEED INTO APPROVED TAXI F ROUTE IN REVERSE.	NTERSECTIC	N, TURN RIGHT INTO HAWKINS STREET LEADING TO N2. PROCEED
12.6	22026D22026D00052015 - HARDING TO SANTOMBE		
	FROM APPROVED TAXI RANK IN HARDING TURN LEFT TO FIELD STREE STREET UNTIL APPROACHING LIVINGSTONE / HAWKINS STREET INTEF ALONG N2 AND TURN RIGHT (EAST), PROCEED INTO APPROVED TAXI F ROUTE IN REVERSE.	RSECTION, T	JRN RIGHT INTO HAWKINS STREET LEADING TO N2. PROCEED
12.7	22026D22026D00052016 - HARDING TAXI RANK TO NYUSWA.		
	FROM APPROVED TAXI RANK IN HARDING TURN LEFT TO FIELD STREE STREET UNTIL YOU APPROACH THE LIVINGSTONE / HAWKINS STREET PROCEED ALONG N2 AND TURN RIGHT (EAST), PROCEED INTO APPRO FORWARD ROUTE IN REVERSE.	INTERSECTI	ON; TURN RIGHT INTO HAWKINS STREET LEADING TO N2.
12.8	22026D22026D00052017 - HARDING TO RIETVLEI		
	FROM APPROVED TAXI RANK IN HARDING TURN LEFT TO FIELD STREE STREET UNTIL APPROACHING THE LIVINGSTONE/HAWKINS STREET IN ALONG N2 AND TURN LEFT (WEZA) PROCEED UNTIL YOU JOIN R56 (MA RIETVLEI. OFFLOAD, LOAD AND RETURN ALONG THE FORWARD ROUT	TERSECTION NUBER) AND	I; TURN RIGHT INTO HAWKINS STREET LEADING TO N2. PROCEED TURN RIGHT AND PROCEED INTO APPROVED TAXI RANK IN
12.9	22026D22026D00052019 - HARDING TO KWA-GQIGQA		
	FROM APPROVED TAXI RANK IN HARDING TURN LEFT TO FIELD STREE UNTIL APPROACHING THE LIVINGSTONE / HAWKINS STREET INTERSEC STREET TURN LEFT AND PROCEED ALONG BIZANA ROAD UNTIL YOU APPROVED TAXI RANK. OFFLOAD, LOAD AND RETURN ALONG THE FOR	CTION, TURN TURN TO THI	RIGHT INTO HAWKINS STREET LEADING TO N2. AT HAWKINS E LEFT TO KWA-GQIGQA ROAD P327 AND PROCEED INTO
12.10	22026D22026D00052020 - HARDING TO KWAMACHI		
	FROM APPROVED TAXI RANK IN HARDING TURN TO FIELD STREET UPO LEFT INTO LIVINGSTONE STREET UNTIL YOU APPROACH THE LIVINGS' ROAD UNTIL YOU TURN TO THE LEFT TO KWAMACHI ROAD P58 AND PF THE FORWARD ROUTE IN REVERSE.	TONE / HAW	KINS STREET YOU TURN TO THE LEFT AND PROCEED WITH BIZANA

ð		transport Department:		GAZETTE LGKZNG20-2024-AUG
4		Transport Province of KwaZulu-Natal		REGION: ALL
)	Application Nur	nber: APP0155910	2)	Gazette Number: LGKZNG20-2024-AUG
3)	Applicant: SY G ID NO. 73112804 Association: TH		4)	Applicant Address: P O BOX 157 HARDING KWA ZULU NATAL
5)	Existing Licenc ID NO. NOT APP	e Holder: NOT APPLICABLE PLICABLE	6)	4680 Existing Licence Holder Address: NOT APPLICABLE
7) 9) 11)	Type of application Vehicle Type: M Region: UGU-O		8) 10)	Operating Licence Number: NOTAVAILABLE 1 X 15 (SEATED) + 0 (STANDING)
2.1	-	0150038 - HARDING TO MATATIELE		
12.2	FROM AN APPR LIVINGSTONE S AT N2 TURN TO AND USE THE S 2100HE61002P1 FROM APPROVI LIVINGSTONE S	OVED TAXI RANK IN HARDING EXIT AND TURN LEF TREET UNTIL YOU APPROACH LIVINGSTONE HAW LEFT (WEST), PROCEED VIA KOKSTAD (OFF LOAD) AME ROUTE ON RETURN. 0150056 - HARDING TO CARLETONVILLE (NW) ED TAXI RANK IN HARDING EXIT AND TURN LEFT TO TREET UNTIL YOU APPROACH LIVINGSTONE /HAW	KINS STREET INT), CEDARVILLE (C) D FIELD STREET, KINS STREET IN	ET, UPON REACHING THE INTERSECTION TURN LEFT INTO ERSECTION, TURN RIGHT INTO HAWKINS STREET LEADING TO N2 OFF – LOAD) PROCEED UNTIL YOU REACH MATATIELE TAXI RANK UPON REACHING THE INTERSECTION TURN LEFT INTO TERSECTION, TURN RIGHT INTO HAWKINS STREET LEADING TO N2 LERS, VEREENINING (DROP & PASS), JOIN M2 TO CARTONVILLE
	TAXI RANK (DRO	OP & PASS) JOIN M2 TO CARLETON TAXI RANK AND	ON RETURN US	E THE SAME ROUTE.
2.3	21. FROM APPR AND JOIN ALEX VILLIERS, HEIDE	ANDRA ROAD INTO COMMERCIAL STREET IN PIETE ELBERG, BOKSBURG, SPRUIT, ALBERTON AND JOIN	RMARITZBURG, NING M2 TO RISS	TO N2, JOIN R56, PASS UMZIMKHULU, RICHMOND, THORNVILLE, JOIN N3 AND PASS HOWICK, MOOI RIVER, HARRISMITH, WARDEN IK STREET AND TURN RIGHT INTO DE VILLIERS IN JOHANNESBUF JRG. OFFLOAD, LOAD AND RETURN ALONG THE FORWARD ROUT
2.4	22026D21004R1	0052004 - HARDING TAXI RANK TO DURBAN.		
	UNTIL APPROAC AND TURN TO T ROAD, TURN RI (OFFLOAD & LO YOU JOIN SMITI	CHING LIVINGSTONE / HAWKINS STREET INTERSEC HE RIGHT (EAST) PROCEED AND TURN LEFT INTO GHT TO OLD MAIN ROAD (TE HUIS), TURN RIGHT TO AD), (SWINTON ROAD), PROCEED TO N2 UNTIL YO	CTION, TURN RIG JOYNER ROAD, ⁻ O MOBENI ROAD U JOIN SMITH ST	IG THE INTERSECTION, TURN LEFT INTO LIVINGSTONE STREET HT INTO HAWKINS STREET LEADING TO N2. PROCEED ALONG N2 FURN LEFT INTO PROSPECTON ROAD, TURN RIGHT TO WILCOX JOIN HIMALAYAS ROAD (PENDLEBURY ROAD), TO RANK 59A 'REET, WARWICK AVENUE, OLD DUTCH ROAD, CENTENARY UNTIL TIL YOU REACH RANK B. OFFLOAD, LOAD AND RETURN ALONG TH
2.5	22026D22024E1	0052009 - HARDING TAXI RANK TO KOKSTAD.		
	STREET UNTIL	YOU APPROACH THE LIVINGSTONE / HAWKINS STR	REET INTERSECT	EACHING THE INTERSECTION, TURN LEFT INTO LIVINGSTONE ION TURN RIGHT INTO HAWKINS STREET LEADING TO N2. OVED TAXI RANK IN KOKSTAD TAXI RANK OFFLOAD, LOAD AND
2.6	22026D22026D0	0052007 - HARDING TAXI RANK TO IZINGOLWENI.		
	STREET UNTIL	YOU APPROACH THE LIVINGSTONE / HAWKINS STR	REET INTERSECT	REACHING THE INTERSECTION YOU TURN LEFT INTO LIVINGSTON ION; TURN RIGHT INTO HAWKINS STREET LEADING TO N2. TO THE RIGHT INTO APPROVED TAXI RANK IN IZINGOLWENI.
12.7	FROM APPROVI STREET UNTIL	APPROACHING THE LIVINGSTONE / HAWKINS STRE	ET INTERSECTION	ACHING THE INTERSECTION, TURN LEFT INTO LIVINGSTONE DN; TURN RIGHT INTO HAWKINS STREET LEADING TO N2. E LEFT TO UMZIMKULU ROAD AND PROCEED INTO APPROVED JTE IN REVERSE.
2.8		0052011 - HARDING TO KWA-JALI		
	STREET UNTIL A	APPROACHING THE LIVINGSTONE / HAWKINS STRE	ET INTERSECTION	ACHING THE INTERSECTION, TURN LEFT INTO LIVINGSTONE)N; AND TURN RIGHT INTO HAWKINS STREET LEADING TO N2. .EFT (WEZA ROAD), PROCEED AGAIN INTO APPROVED TAXI RANK N REVERSE.
12.9	FROM APPROVI STREET UNTIL ALONG N2 AND	APPROACHING THE LIVINGSTONE / HAWKINS STRE	ET INTERSECTIO	ACHING THE INTERSECTION, YOU TURN LEFT INTO LIVINGSTONE DN; TURN RIGHT INTO HAWKINS STREET LEADING TO N2. PROCES WEZI (WEZA ROAD). OFFLOAD, LOAD AND RETURN ALONG THE
2.10	22026D22026D0	0052013 - HARDING TAXI RANK TO WEZA SAWMILL.		
	STREET UNTIL '	YOU APPROACH THE LIVINGSTONE / HAWKINS STR IG N2 AND TURN LEFT (WEZA ROAD) INTO APPROV	REET INTERSECT	ACHING THE INTERSECTION, TURN LEFT INTO LIVINGSTONE ION; TURN RIGHT INTO HAWKINS STREET LEADING TO N2. I SAWMILL. OFFLOAD, LOAD AND RETURN ALONG THE FORWARD

-	1			
		transport		GAZETTE
Q'		Department:		LGKZNG20-2024-AUG
		Transport Province of KwaZulu-N	latal	REGION: ALL
	Styles Styles	Province of Kwazulu-r	Natai	
12.11		0052014 - HARDING TAXI RANK TO		
	STREET UNTIL /	APPROACHING THE LIVINGSTONI TURN RIGHT (EAST), PROCEED I	LEFT TO FIELD STREET UPON REACHING THE INTE E / HAWKINS STREET INTERSECTION, TURN RIGHT II NTO APPROVED TAXI RANK IN KWAMBOTHO. OFFLC	NTO HAWKINS STREET LEADING TO N2. PROCEED
12.12	22026D22026D0	0052015 - HARDING TO SANTOME	3E	
	STREET UNTIL /	APPROACHING LIVINGSTONE / H/ TURN RIGHT (EAST), PROCEED I	LEFT TO FIELD STREET UPON REACHING THE INTE WWKINS STREET INTERSECTION, TURN RIGHT INTO NTO APPROVED TAXI RANK IN SANTOMBE. OFFLOAI	HAWKINS STREET LEADING TO N2. PROCEED
12.13	22026D22026D0	0052016 - HARDING TAXI RANK TO	O NYUSWA.	
	STREET UNTIL Y PROCEED ALON	YOU APPROACH THE LIVINGSTOP	LEFT TO FIELD STREET UPON REACHING THE INTE VE / HAWKINS STREET INTERSECTION; TURN RIGHT PROCEED INTO APPROVED TAXI RANK IN NYUSWA.	INTO HAWKINS STREET LEADING TO N2.
12.14	22026D22026D0	0052017 - HARDING TO RIETVLEI		
	STREET UNTIL ALONG N2 AND	APPROACHING THE LIVINGSTONI TURN LEFT (WEZA) PROCEED UM	LEFT TO FIELD STREET UPON REACHING THE INTE E/HAWKINS STREET INTERSECTION; TURN RIGHT IN VTIL YOU JOIN R56 (MANUBER) AND TURN RIGHT AN THE FORWARD ROUTE IN REVERSE.	ITO HAWKINS STREET LEADING TO N2. PROCEED
12.15	22026D22026D0	0052019 - HARDING TO KWA-GQI	GQA	
	UNTIL APPROAD	CHING THE LIVINGSTONE / HAWK LEFT AND PROCEED ALONG BIZA	LEFT TO FIELD STREET UPON REACHING THE INTE INS STREET INTERSECTION, TURN RIGHT INTO HAV NAR ROAD UNTIL YOU TURN TO THE LEFT TO KWA-G TURN ALONG THE FORWARD ROUTE IN REVERSE.	VKINS STREET LEADING TO N2. AT HAWKINS
12.16	22026D22026D0	0052020 - HARDING TO KWAMACI	HI	
	LEFT INTO LIVIN ROAD UNTIL YO	IGSTONE STREET UNTIL YOU AP	TO FIELD STREET UPON REACHING THE LIVINGSTO PROACH THE LIVINGSTONE / HAWKINS STREET YOU ACHI ROAD P58 AND PROCEED INTO APPROVED TAX	U TURN TO THE LEFT AND PROCEED WITH BIZANA
12.17	22026D22026D0	0052021 - HARDING TO UMZIMKH	ULU.	
		ED TAXI RANK IN HARDING PROC) AND RETURN ALONG THE FOR\	EED ALONG HAWKINS STREET INTO N2, JOIN R56 TO WARD ROUTE IN REVERSE.	O APPROVED TAXI RANK UMZIMKHULU.
12.18	22026D22026D0	0052022 - HARDING TO BIZANA.		
		PROVED TAXI RANK IN BIZANA IN	ED ALONG HAWKINS STREET INTO N2, PROCEED UN N THE EASTERN CAPE. OFFLOAD, LOAD AND RETUR	
12.19	THEN TURN LEF	0052024 - FROM APPROVED TAXI FT INTO N2 TOWARDS UMTATA, T) AND RETURN ALONG THE FORV	RANK IN HARDING PROCEED ALONG HAWKINS STF 'URN LEFT INTO R61 (PHAKADE) PROCEED INTO APP WARD ROUTE IN REVERSE.	REET INTO N2, PROCEED TOWARDS KOKSTAD PROVED TAXI RANK IN FLAGSTAFF.
	ALTERNATIVEL' HARDING.	Y: TURN AT MAGUSHENI (R61) TO	WARDS BIZANA, TURN LEFT AND JOIN HARDING RO	OAD AT THE NOMLACU TURN OFF PROCEED TO
12.20	AND TURN LEFT FLAGSTAFF (DF	TOWARDS UMTATA AND TURN I ROP OFF), PROCEED ALONG R61	RANK IN HARDING PROCEED ALONG HAWKINS STF LEFT INTO R61 (PHAKADE) PROCEDD AND TURN RIG TO LUSIKISIKI TAXI RANK. OFFLOAD, LOAD AND RET WARDS BIZANA, TURN LEFT AND JOIN HARDING RO,	AHT AT MAGUSHENI AND PROCEED TO FURN ALONG THE FORWARD ROUTE IN REVERSE.
12.21	22026D22067A1	0052006 - HARDING TO PORT SHE	EPSTONE	
	UNTIL APPROAG ALONG N2, TUR FORWARD ROU	CHING THE LIVINGSTONE / HAWK N TO THE RIGHT (EAST) AND PRO TE IN REVERSE.	T TO FIELD STREET UPON REACHING THE INTERSECTION, AND TURN RIGHT INTO INS STREET INTERSECTION, AND TURN RIGHT INTO OCEED TO APPROVED TAXI RANK IN PORT SHEPSTO	HAWKINS STREET LEADING TO N2. PROCEED
12.22		0052008 - HARDING TAXI RANK TO		
	APPROACHING LEFT (WEST) PF PIETERMARITZE	THE LIVINGSTONE / HAWKINS ST ROCEED UNTIL TURNING RIGHT T BURG EITHER TURN LEFT INTO C	D STREET, UPON REACHING THE INTERSECTION, TI REET INTERSECTION AND TURN RIGHT INTO HAWK O R56. PROCEED ALONG R56 AND PASS UMZIMKUL OLLEGE ROAD OR TURN LEFT INTO COMMERCIAL F OFFLOAD, LOAD AND RETURN ALONG THE FORWAF	INS STREET LEADING TO N2. AT N2, TURN TO THE .U, IXOPO, RICHMOND, AND AT ROAD UNTIL JOINING LONGMARKET STREET INTO
10.00		F AT MZIMKHULU, IXOPO AND RIG		
12.23		0052027 - HARDING TO WELKOM	EED ALONG HAWKINS STREET INTO N2, JOIN R56, F	
	AND JOIN ALEX	ANDRA ROAD INTO COMMERCIAL ILEHEM, SENEKAL, WINBURG, JC	ETREET IN PIETERMARITZBURG, JOIN N3 AND PAS DIN R73 TO VIRGINIA INTO WELKOM TAXI RANK. OFF	S HOWICK, MOOI RIVER, HARRISMITH, JOIN N5

		transport Department: Transport Province of KwaZulu-Natal		GAZETTE LGKZNG20-2024-AUG REGION: ALL
1)	Application Num	ber: APP0173262	2)	Gazette Number: LGKZNG20-2024-AUG
3)	Applicant: OP ID NO. 2021/1168 Association: NO		4)	Applicant Address: 37 PRIMROSE ROAD NORTHDALE PIETERMARITZBURG 3201
5)	Existing Licence ID NO. NOT APP	Holder: NOT APPLICABLE LICABLE	6)	Existing Licence Holder Address: NOT APPLICABLE
7)	Type of applicati	ion: NEW OPERATING LICENCE	8)	Operating Licence Number: NOTAVAILABLE
9)	Vehicle Type: MI	NIBUS	10)	1 X 15 (SEATED) + 0 (STANDING)
11)	Region: UMGUN	GUNDLOVU		
12.1	HOUSE NO.37 PF FROM HOUSE NO ROAD WHERE IT PROCEED ON BC PICK UP 1 CHILD BY CIVI CENTRE AND PROCEED F AND SECOND RI BANGALORE RO CHILDREN AT 60 DR CHOTA MOT/ CONTINUE STRA RETURN TRIP-DI	TURN RIGHT, I PICK UP 1 SCHOLAR AT 4 THULSI ROAD, I C DMBAY ROAD AND TURN RIGHT AT JHANSI ROAD TO PICK AT 35 JAIPUR ROAD AND 1 CHILD AT 40 JAIPUR ROAD, I P I TURN LEFT ONTO BOMBAY ROAD AND TURN RIGHT INT GHT IOWARDS THE BOMBAY AND BALHAMBRA WAY INT GHT INTO WANDA ROAD TO PICK UP 1 CHILD AT HOUSE N AD AND TURN LEFT TO PICK UP 2 CHILDREN AT 161 BANG 1 ISDA FLATS (AT DAYMED FLATS) I REJOIN BALHAMBRA 1 JEDA FLATS (AT DAYMED FLATS) I REJOIN BALHAMBRA 1 AD AD, I CROSS OVER INTO NAIDOO ROAD AND AT TH GHT UNTI. I REACH OF DESTINATION OF ALLANDALE PRI GHT UNTI. I REACH OF DESTINATION OF ALLANDALE PRI	ROSS OV UP 1 CHI PROCEED D ROAD T ERSECTI IO.9, I REA BALORE R WAY AND E ALLANI MARY SC	OAD AND PROCEED ONTO RAMDEEN ROAD AND PICK UP 3 PROCEED TOWARDS THE INTERSECTION OF BALHAMBRA AND DALE DRIVE T-JUNCTION, I TURN RIGHT INTO KHAN ROAD AND HOOL TO DROP OFF 12 LEARNERS AT 07H25AM.

and the second

5		transport		GAZETTE
2		Department: Transport		LGKZNG20-2024-AUG
	AUDITURE SUIT	Province of KwaZulu-Natal		REGION: ALL
1)		nber: APP0173787	2)	Gazette Number: LGKZNG20-2024-AUG
3)	Applicant: HI DI ID NO. 5610190 Association: B-		4)	Applicant Address: P O BOX 7722 EMPANGENI 3880
5)	Existing Licenc ID NO. NOT APP	e Holder: NOT APPLICABLE PLICABLE	6)	Existing Licence Holder Address: NOT APPLICABLE
7)	Type of applica	tion: NEW OPERATING LICENCE	8)	Operating Licence Number: LGKZN0703000026
9)	Vehicle Type: N		10)	1 X 15 (SEATED) + 0 (STANDING)
11) 12.1	Region: KING C			NGENI TURN LEFT INTO TANNER ROAD AND PROCEED TO JOIN
12.1				AGE, AND RETURN WITH THE SAME ROUTES TO B-RANK.
12.2	FROM B-RANK) LEFT TO JOIN R34 TO CENTRAL PARK, LOFTHEIM AND TURN ID RETURN ALONG THE SAME ROUTE TO B-RANK.
12.3		0049006 - B-RANK TO MTUBATUBA	PROCEED TO LOT 03 AN	D REIONN ALONG THE SAME ROUTE TO BRANK.
	R102, JOIN N2 F	FAXI RANK IN EMPANGENI, TURN RIGHT TO ROM THE SOUTH AND TURN RIGHT TO R61 RETURN ALONG THE SAME ROUTE TO B-R	5 TO MTUBA, TURN RIGH	DCEED AND TURN LEFT TO JOIN R34 AT THE ROBOT, TURN RIGHT IT TO INKOSI MTUBATUBA ROAD AND PROCEED TO MTUBATUBA
12.4		0049013 - B-RANK TO PONGOLA		
	TO R102 PROCE		D PROCEED TO GOGELA	CEED AND TURN LEFT TO JOIN R34 AT THE ROBOT, TURN RIGHT A, TURN AROUND AND PROCEED ALONG THE N2, RIGHT INTO R29
12.5		0049014 - B-RANK TO HLABISA		
	RIGHT AND JOII	N N2 NORTH AND TURN LEFT AT NKOBIDE) PROCEED AND TURN LEFT TO JOIN R34 AT THE ROBOT TURN A TAXI RANK, AND RETURN WITH THE SAME ROUTE.
12.6		0048996 - B-RANK TO STANGER		
	TURN RIGHT TO	R102, TURN RIGHT WITH R74 AND TURN LE	EFT TO KING SHAKA RO	02 UNTIL REACHING GINGINDLOVU, TURN LEFT INTO R66 AND AD, TURN LEFT INTO LINK ROAD, TURN RIGHT TO BALCOMB ROAD, LCOMB ROAD AND TURN RIGHT TO R102 AND RETURN WITH THE
12.7	2207XJ2206WA1	0048997 - B-RANK TO MANDINI		
	TURN RIGHT IN	TO SITHEBE AND PROCEED TO MANDINI. TU ANK TURN RIGHT TO JOIN WHITE STREET A	JRN INTO WHITE STREE	O R102 AND TURN INTO R66 AND TURN RIGHT TO JOIN R102 AGAIN T PASS SUNDUMBILI AND PROCEED TO MANDINI TAXI RANK. FROM 558 TO R102, TURN LEFT AT R102 AND RETURN ALONG THE SAME
12.8	2207XJ2206WA1	0049002 - B-RANK TO GINGINDLOVU		
		TAXI RANK IN EMPANGENI TO AND ALONG T IT TO GINGINDLOVU TAXI RANK RETURN W		CEED TO R102 TURN LEFT AT R66 AND TURN RIGHT TO R102 AGAIN O B-RANK.
12.9	2207XJ22079A1	0049007 - B-RANK TO MBAZWANA		
		TO HLUHLUWE OFF-RAMP AND JOIN R22 TO		DIN R34 AT ROBOT, TURN RIGHT TO R102, JOIN N2 FROM SOUTH I RIGHT TO MBAZWANA TAXI RANK RETURN ALONG THE SAME
12.10		0049008 - B-RANK TO MKHUZE		
				CEED AND TURN LEFT TO JOIN R34 AT THE ROBOT TURN RIGHT ETURN ALONG THE SAME ROUTE TO B-RANK.
12.11	2207XJ22076I10	049015 - B-RANK TO NONGOMA		
	PROCEED AND	JOIN N2 NORTH, AT NKADIBE TURN LEFT AI	ND JOIN R618 THROUGH	TURN LEFT TO JOIN R34 AT THE ROBOTS TURN RIGHT JOIN R102 HLABISA STRAIGHT TO NONGOMA, PROCEED ALONG R66 TO .EFT AT NKWALINE CONTINUE WITH R34 AND PROCEED TO B-RANK
12.12	2207XJ2100I700	049016 - B-RANK TO RICHARDS BAY		
	TURN LEFT TO		OME BACK JOINING BULL	R ROAD STRAIGHT TO R34, TURN RIGHT INTO R34 AND PROCEED, ION BOULEVARD STRAIGHT AND TURN LEFT TO GO TOWARDS THE THE SAME ROUTES TO B-RANK
12.13	2207XJ2207W20	0049017 - B-RANK TO MEERENSEE		
) TURN RIGHT TO R34 STRAIGHT TO RICHARDS BAY TAXI RANK JCEED STRAIGHT TO B-RANK AT EMPANGENI ALONG THE SAME

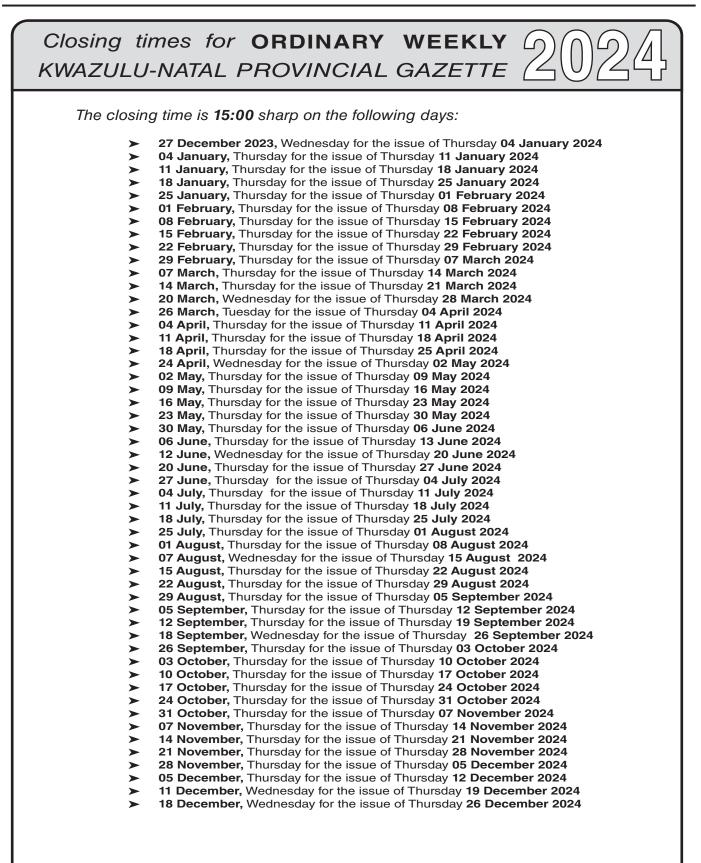


ð		transport		GAZETTE LGKZNG20-2024-AUG
Z		Transport Province of KwaZulu-Natal		REGION: ALL
1)	Application Nur	nber: APP0179628	2)	Gazette Number: LGKZNG20-2024-AUG
3)	Applicant: MW I ID NO. 75072453 Association: NO		4)	Applicant Address: P.O BOX 959 HILLCREST 3610
5)	Existing Licence ID NO. 63091754	e Holder: MA MBAMBO 469088	6)	Existing Licence Holder Address: P O BOX 12944 KWANDENGEZI KWAZULU NATAL KWA-ZULU NATAL 3602
7)	Type of applicat LICENCE	tion: DECEASED TRANSFER AND NEW OPERATING	8)	Operating Licence Number: LGKZN1503000115
9)	Vehicle Type: M	IINIBUS TAXI	10)	1 X 9-16 (SEATED) + 0 (STANDING)
11)	Region: DURBA	N WEST		
12.1	2206RK2206RK0	00052162 - TWIN TO PINETOWN.		
	R103 OLD MAIN		, KLOOF	D TOWARDS HILLCREST TAXI RANK AND DROP, TURN LEFT TO , LEFT INTO OLD MAIN ROAD, TURN RIGHT TO ANDERSON ROAD
12.2	2206RK2206RK00052163 - KWANGCOLOSI TO DURBAN			
	LEFT TO R103 C	DLD MAIN ROAD, LEFT INTO M13,LEFT INTO N3, LEFT INTO SI ITRE, BACK INTO N3, LEFT INTO BEREA ROAD NORTH, INTO	PINE RO	INANDA ROAD TOWARDS HILLCREST TAXI RANK AND DROP, TURN AD,DROP OFF ONLY AT CALTEX GARAGE OPPOSITE PAVILLION TCH ROAD DROP AND PICK UP, AND RETURN ALONG THE SAME
	CONDITION/RES	STRICTION:-RANK PERMITS FOR THE ABOVE ROUTE TO BE	SUBMIT	TED BY EACH MEMBER.
12.3	2206RK2206RK0	00052164 - KWANGCOLOSI/NQETHO TO DURBAN.		
	TURN LEFT TO I	R103 OLD MAIN LEFT INTO M13,LEFT INTO N3, LEFT INTO SP ITRE, BACK INTO N3, LEFT INTO BEREA ROAD NORTH, INTO	INE ROA	O INANDA ROAD TOWARDS HILLCREST TAXI RANK AND DROP, ND, DROP OFF ONLY AT CALTEX GARAGE OPPOSITE PAVILLION TCH ROAD, DROP AND PICK UP, AND RETURN ALONG THE SAME
	CONDITION/RES	STRICTION:-RANK PERMITS FOR THE ABOVE ROUTE TO BE	SUBMIT	FED BY EACH MEMBER.
12.4	21004R2206RK0	0049725 - KWANGCOLISI/NQETHO TO PINETOWN		
	R103 OLD MAIN	ROAD BECOMING FISCHER ROAD, THEN TURN RIGHT TO IN ROAD, LEFT INTO M13 PASS EMBERTON, GILLITTS, MAYTIN TOWN AND RETURN ALONG THE SAME ROUTE IN REVRSE.	ianda f 1e, klo	OAD TOWARDS HILLCREST TAXI RANK AND DROP, TURN LEFT TO DF, LEFT INTO OLD MAIN ROAD, TURN RIGHT TO ANDERSON ROAD
12.5		00052165 - KWANGCOLISI/NQETHO TO DURRBAN VIA INANDA	1	
		ROAD TAXI RANK, INTO P259,RIGHT INTO P100,RIGHT INTO H ROAD, DROP AND PICK UP, AND RETURN ALONG THE SA		T INTO P93/M25,INTO NORTH COAST, JOINING UMGENI ROAD, TE IN REVERSE
12.6	2206NE22068T1	0052784 - HILLCREST TO PIETERMARITZBURG		
		ST TAXI RANK TURN TO N3 R103 TO LEFT MPUMALANGA RO RN TO N3 TO PIETERMARITZBURG AND RETURN.	AD THE	N TURN RIGHT INCHANGA ROAD TO JOIN OLD MAIN REDMOR
12.7	FROM NGWELE	0049726 - NQETHO TO WATERFALL ROAD BECOMING FISHER ROAD, TURN RIGHT INTO BRAKE XI RANK ON INANDA ROAD, DROP AND PICK UP, AND RETUR	NHILL R IN ALON	OAD PICK AND DROP, TURN RIGHT AGAIN INTO INANDA ROAD TO IG THE SAME ROUTE IN REVERSE.

		transport Department: Transport Province of KwaZulu-Natal		GAZETTE LGKZNG20-2024-AUG REGION: ALL	
1)	Application Nur	nber: APP0180373	2)	Gazette Number: LGKZNG20-2024-AUG	
3)	Applicant: BN M ID NO. 73040204 Association: IM		4)	Applicant Address: 681 MTHATHI ROAD IMBALI UNUT 1 PIETERMARITZBURG 3201	
5)	Existing Licence ID NO. 46011804	e Holder: KB MAMANE 439086	6)	Existing Licence Holder Address: 681 MTHATHI ROAD IMBALI 1 PMBURG 3201	
7)	Type of applicat	tion: NORMAL TRANSFER	8)	Operating Licence Number: LGKZN0403001302	
9)	Vehicle Type: M Region: UMGUN		10)	1 X 15 (SEATED) + 0 (STANDING)	
11)					
12.1	PHASE 1	1052428 - IMBALI 13 & 15 TO PIETERMARITZBURG M EKUTHULENI ROAD TERMINUS (KPE0195) TO SLATTEF	STREET TA	AXI TERMINAL (KPC0023)	
	FROM: EKUTHU		NI, ROUTE9	, WILLOWFONTEIN, F.J. SITHOLE, SUTHERLAND, MOSES MABHIDA	
		OM SLATTER STREET TAXI TERMINAL (KPC0023) TO EK			
		IARITZ, PINE, MOSES MABHIDA (EDENDALE), SUTHERLA			
	ALTERNATE RO		,		
	OUTBOUND:				
	SITHOLE, WILLC B. FROM .PIETE WILLOWFONTEI C. FROM PIETER	DWFONTEIN ROUTE 9, EKUTHULENI. RMARITZ, WEST STREET BUS / TAXI STATION, WEST, BI IN, ROUTE 9, EKUTHULENI.	JRGER, MOS	(LOOP), MOSES MABHIDA (EDENDALE), SUTHERLAND, F.J. SES MABHIDA (EDENDALE), SUTHERLAND, F.J. SITHOLE, ED, CAMPSDRIFT, MOSES MABHIDA (EDENDALE), SUTHERLAND, F.J.	
12.2	22069J22068T00	052426 - IMBALI TO PIETERMARITZBURG			
	PHASE 4 INBOUND. PHEZULU / NOZ	ULU ROAD TERMINUS (KPE0006) TO SLATTER STREET	TAXI TERMIN	JAL (KPC0023).	
		J, N30, UNNAMED ROAD, N20, RETURN N30, PHEZULU, N INGALIBALELE (LONGMARKET), RETIEF, PIETERMARITZ		LOWFONTEIN, F.J. SITHOLE, SUTHERLAND, MOSES MABHIDA STREET TAXI TERMINAL.	
	OUTBOUND. SLATTER STREE	ET TAXI TERMINAL (KPC0023) TO PHEZULU / NOZULU RO	DAD TERMIN	IUS. (KPE0006)	
	FROM SLATTER	STREET, PIETERMARITZ, PINE, MOSES MABHIDA (EDEI	NDALE), SUT	HERLAND, F.J. SITHOLE, WILLOWFONTEIN, NOZULU, PHEZULU	
	ALTERNATE RO	UTINGS.			
	OUTBOUND.				
	WILLOWFONTEI	IN, ROUTE 9, ROUTE 6, N30, UNNAMED, N30, PHEZULU.), MOSES MABHIDA (EDENDALE), SUTHERLAND, F.J. SITHOLE,	
	ROUTE 9, ROUT	E 6, N30, UNNAMED, PHEZULU.		BHIDA (EDENDALE), SUTHERLAND, F.J. SITHOLE, WILLOWFONTEIN,	
		TZ, WEST STREET BUS / TAXI STATION, WEST, PRINCE / WFONTEIN, ROUTE 9, ROUTE 6, N30, UNNAMED, N30, P		MPSDRIFT, MOSES MABHIDA (EDENDALE), SUTHERLAND, F.J.	
12.3	22069J22068T00	052427 - IMBALI 13 & 15 TO PIETERMARITZBURG			
	STOCKS PHASE	: 2,3 & 4 /I PHEZULU / NOZULU ROAD TERMINUS (KPE0006) TO SI	ATTER STR	EET TAXI TERMINAL (KPC0023).	
		U, N42, UNNAMED ROAD, UNNAMED ROAD, RETURN UN MOSES MABHIDA (EDENDALE), LANGALIBALELE (LONGM		DAD, N43, PHEZULU, NOZULU, WILLOFONTEIN F.J. SITHOLE, TIEF, PIETERMARITZ, SLATTER STREET.	
	OUTBOUND: FR	OM SLATTER STREET TAXI TERMINAL (KPC0023) TO PH	EZULU / NOZ	ZULU ROAD TERMINUS(KPE0006).	
	FROM: PIETERM	IARITZ, PINE, MOSES MABHIDA (EDENDALE), SUTHERLA	ND, F.J. SIT	HOLE, WILLOWFONTEIN, NOZULU, PHEZULU.	
	ALTERNATE RO	UTINGS			
		ROM: PIETERMARITZ, WEST STREET BUS / TAXI STRAT F.J. SITHOLE, WILLOWFONTEIN, NOZULU.	ION, WEST,	JABU NDLOVU (LOOP), MOSES MABHIDA (EDENDALE),	
	NOZULU.			BHIDA (EDENDALE), SUTHERLAND, F. J. SITHOLE, WILLOWFONTEIN,	
		RMARITZ, WEST STREET BUS/TAXI STATION, WEST, PR DWFONTEIN, NOZULU.	INCE ALFRE	D, CAMPSDRIFT, MOSES MABHIDA (EDENDALE), SUTHERLAND, F.J.	

		transport Department: Transport Province of KwaZulu-Natal	GAZETTE LGKZNG20-2024-AUG REGION: ALL
12.4	22069J22068T000	052429 - IMBALI 13 & 15 TO PIETERMARITZBURG	
	ROUTE: EKUTHU WILLOFONTEIN, OUTBOUND: FRO	I EKUTHULENI ROAD TERMINUS (KPE0195) TO SLATTER STREET TAXI TERMINAL (KP ILENI, NGCWE, HLOMUKA, NGCWE, EKUTHULENI, ROUTE 9, Q7,Q5,Q4, CEDAR, RETU F.J. SITHOLE, SUTHERLAND, MOSES MABHIDA (EDENDALE), LANGALIBALELE (LONC DM SLATTER STREET TAXI TERMINAL (KPC0023) TO EKUTHULENI ROAD TERMINUS (MARITZ, PINE, MOSES MABHIDA (EDENDALE), SUTHERLAND, F.J. SITHOLE, WILLOWE	RN CEDAR, YELLOWOOD, CEDAR, Q7, ROUTE 9, MARKET), RETIEF, PIETERMARITZ, SLATTER KPE0195)
	WILLOWFONTEIN B. PIETERMARIT. ROUTE 9, EKUTH	Z, WEST STREET BUS / TAXI STATION, WEST, JABU NDLOVU (LOOP), MOSES MABHIE N, ROUTE 9, EKUTHULENI. Z, WEST STREET BUS/TAXI STATION, WEST, BURGER, MOSES MABHIDA (EDENDALE), SUTHERLAND, F.J. SITHOLE, WILLOWFONTEIN,
	, -	WFONTEIN, ROUTE9, EKUTHULENI.	
	5. SHAYAMOYA INBOUND: FROM ROUTE: PHEZUL PIETERMARITZ, 1 OUTBOUND: FRO ROUTE: PIETERM ALTERNATE ROU OUTBOUND. A. PIETERMARIT WILLOFONTEIN, B. PIETERMARIT SITHOLE, WILLO	OM SLATTER STREET TAXI TERMINAL (KPC0023) TO PHEZULU / NOZULU ROAD TERM MARITZ, PINE, MOSES MABHIDA (EDENDALE), SUTHERLAND, F.J. SITHOLE, WILLOWF JTINGS. Z, WEST STREET BUS / TAXI STATION, WEST, JABU NDLOVU (LOOP), MOSES MABHID	ERLÀND, EDÉNDALE, LONGMARKET, RETIEF, INUS (KPE0006). ONTEIN, NOZULU. DA (EDENDALE), SUTHERLAND, F.J. SITHOLE, S MABHIDA (EDENDALE), SUTHERLAND, F.J.

This gazette is also available free online at www.gpwonline.co.za



Printed by and obtainable from the Government Printer, Bosman Street, Private Bag X85, Pretoria, 0001. Contact Centre Tel: 012-748 6200. eMail: info.egazette@gpw.gov.za Publications: Tel: (012) 748 6053, 748 6061, 748 6065